HERITAGE RESOURCES Department Of Planning And Zoning

PLANNING COMMISSION Land Use Process Review Committee October 17, 2018

LEANNA O'DONNELL LAURA ARSENEAU DENICE DRESSEL

AGENDA: PROGRAM OVERVIEW


STRATEGIES

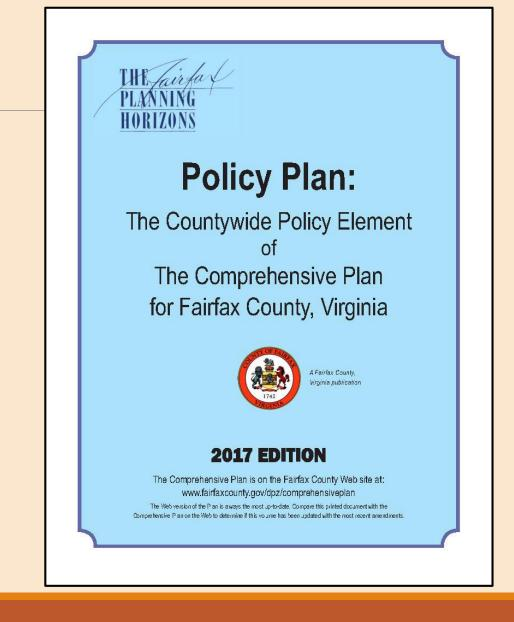
- IDENTIFICATION
- EVALUATION
- TREATMENT
- EDUCATION/OUTREACH

TOOLS

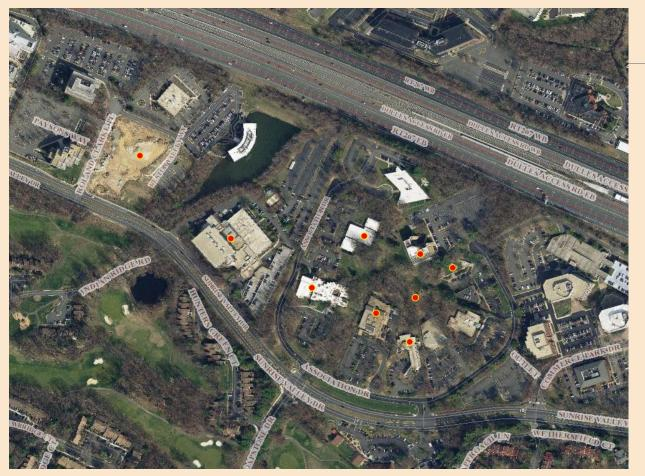
- SURVEY
- INVENTORY
- HODs
- COMPREHENSIVE PLAN
- TAX CREDITS
- EASEMENTS
- PROGRAMS

HERITAGE RESOURCES GUIDING DOCUMENTS





IDENTIFICATION: SURVEY







Merrifield Survey

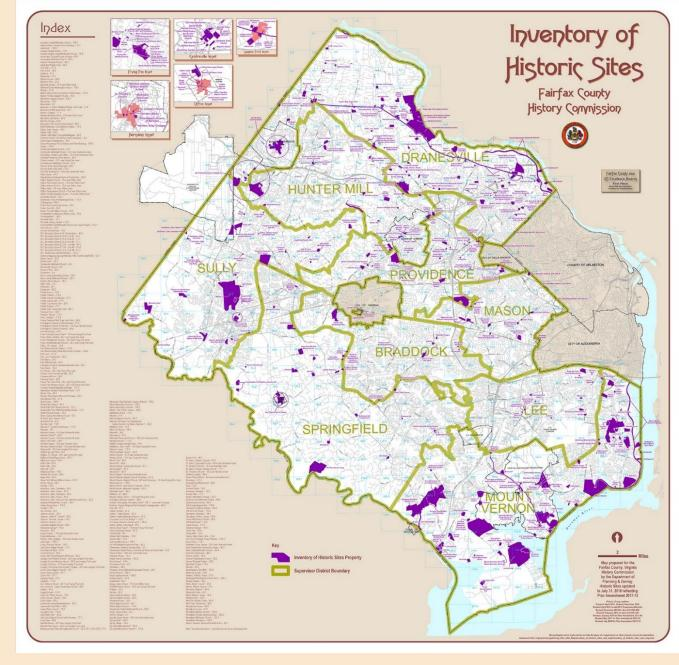
EVALUATION/TREATMENT: INVENTORY LISTING & History Commission

FAIRFAX COUNTY COMPREHENSIVE PLAN, 2017

FIGURE 4 MOUNT VERNON PLANNING DISTRICT INVENTORY OF HISTORIC SITES (Inventory as of February 7, 2018)

Name	Location	Planning		Parcel
		Sector	Number	Date
Mount Vernon High School, Original, N	8333 Richmond Hwy Alexandria ,V	MV7	101-4 ((1)) 5A	1939

N National Register of Historic Places V Virginia Landmarks Register



TREATMENT: COMPREHENSIVE PLAN

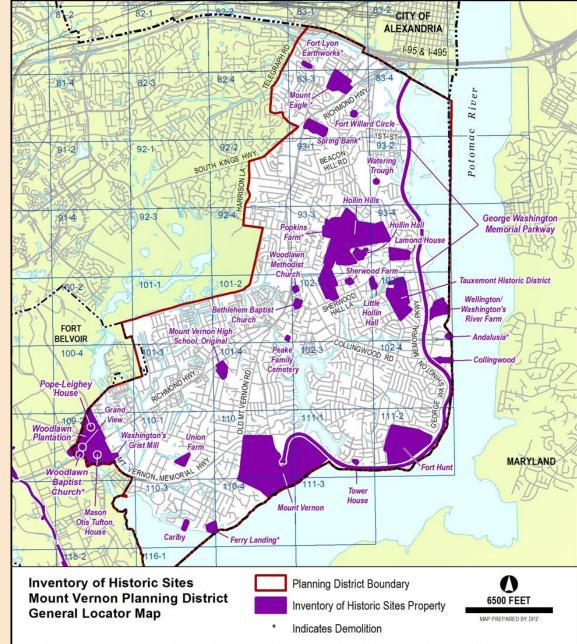
FAIRFAX COUNTY COMPREHENSIVE PLAN, 2017 Edition AREA IV Mount Vernon Planning District, Amended through 7-31-2018 Overview

"In those areas where significant heritage resources have been recorded, an effort should be made to preserve them for the benefit of present and future generations. If preservation is not feasible then the threatened resources should be thoroughly recorded and, in the case of archaeological resources, the data recovered in accordance with countywide policies."

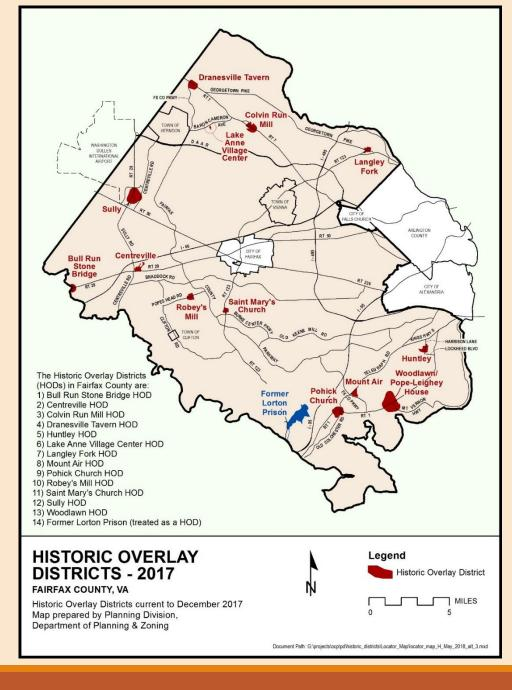
FAIRFAX COUNTY COMPREHENSIVE PLAN, 2017 Edition AREA IV Richmond Highway Corridor Area, Amended through 5-1-2018 Community Business Centers Page 66

Overall Vision

"Numerous historical sites are located within or in proximity to the Richmond Highway Corridor. Notable sites include...the **Gum Springs Community** (emphasis added), and the **Pride of Fairfax** (emphasis added).... The vision unites the historical resources and ecological attributes of the corridor by establishing a cohesive series of vibrant, well-connected places that embrace the corridor's legacy, celebrate its environmental features, and strengthen the greater Richmond Highway community."



Document Path: G:\projects\ocp\pd\Comp_Plan_Text_Graphics\-Area_IV/MV-Mount_Vernon_Planning_District\Mt_Vernon_PD\Mt_Vernon_PD_Hist_Inventory.mxd



TREATMENT: Historic Overlay Districts (HOD) & Architectural Review Board (ARB)

- Have historic, architectural, archaeological, or cultural significance
- The ARB is a regulatory authority that reviews building permits, site plans and rezoning actions on properties in the Historic Overlay Districts

14 Historic Overlay Districts

- 1. Bull Run Stone Bridge
- 2. Centreville
- 3. Colvin Run Mill
- 4. Dranesville Tavern
- 5. Huntley
- 6. Lake Anne Village Center

- 7. Langley Fork
- 8. Mount Air
- 9. Pohick Church
- 10. Robey's Mill
- 11. Saint Mary's Church
- 12. Sully
- 13. Woodlawn
- 14. Former Lorton Prison (under MOA)

HERITAGE RESOURCES REVIEW PROCESSES

PLANNING STUDIES

- □ Review area for previously identified heritage resources and provide comment on existing conditions
- Conduct windshield survey to identify any potential heritage resources not previously recorded
- □ Conduct preliminary research to evaluate surveyed sites for their potential significance
- □ May add language to Plan text

PLAN AMENDMENTS, REZONINGS, SPECIAL PERMITS, OR SPECIAL EXCEPTIONS

- Consult GIS data layer for potential heritage resources:
 - \checkmark Inventory properties
 - ✓ Properties in HODs
 - ✓ Surveyed sites
- □ If identified heritage resources are impacted then staff reviews and provides comment on the case may lead to a Plan language, proffers, or development conditions.

BY-RIGHT DEMOLITION INVENTORY PROPERTIES (NOT IN HOD)

- □ Permit Review branch contacts heritage resource staff
- \square Consultation with property owner regarding the history of the property
- □ Photo-documentation requested

CASE STUDY – TREATMENT: DOCUMENTATION BOYD'S PIANO SHOP (c. 1910) Merrifield Suburban Center

- **IDENTIFY**
- EVALUATE
- TREATMENT
- EDUCATION/OUTREACH






TREATMENT: NATIONAL REGISTER LISTING FEDERAL AND STATE REHABILITATION TAX CREDITS



TREATMENT: EASEMENTS





CASE STUDY – TREATMENT: PRESERVATION SILAS BURKE HOUSE

- IDENTIFY
- EVALUATE
- TREATMENT
- EDUCATION/OUTREACH



- Presentations to county staff, Boards, Authorities, and Commissions
- Enrichment of online visual presence through GIS layer
- Increased visibility through presentations to the community
- Video with Channel 16 -Inventory nomination process
- Mailing to Inventory property owners for 50th Anniversary
 - Inventory brochure
 - NVCT information
 - Possible plaque program

EDUCATION/OUTREACH



Thank You Questions/Discussion