Virtual Community Information Meeting

Columbia Pike Complete Streets Phase I Backlick Road to Tom Davis Drive

Project No.: 1400159-21

TPP ID No.: 21005

January 23, 2023, 7:00 PM

Presented by:

Latesa Turner, PE
Fairfax County Department of Transportation



Project Team

- Mason District Supervisor's Office
- Department of Transportation
 - Transportation Design Division (TDD)
 - Capital Projects (CPTED)
 - Kimley Horn & Associates (KHA)
- Department of Public Works
 - Land Acquisition Division (LAD)
 - Construction Division (UDCD)





<u>Agenda</u>

- Project Overview
 - **Project Background**
 - **Existing Conditions**
 - **Proposed Design**
 - Right-of-Way Impacts/Needs
 - **Potential Utility Conflicts**
- Land Acquisition Process
- Construction
- Preliminary Schedule
- Comments/Questions

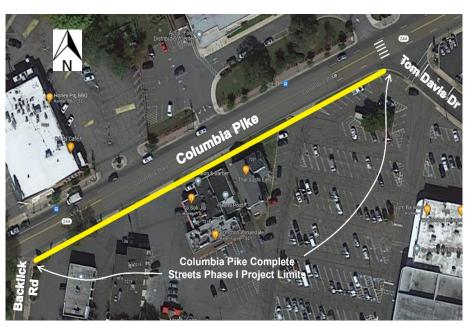


How to Participate in the Q & A Session

- ✓ Please hold verbal questions and comments to the end so that everyone can participate. Instructions will be provided at the end of the presentation.
- ✓ Phone participants can press * (star) 5 to raise and lower hands, will be called upon by the host and the caller will press * (star) 6 to unmute and mute themselves.
- ✓ Unanswered questions will be addressed following the meeting.



Project Background:



Project Limits from Backlick Road to Tom Davis Drive

- The Project is located in Annandale's Central Business and Community Revitalization Overlay District.
- The project was created as a result of the <u>Columbia Pike</u>
 <u>Pedestrian and Bicycle</u>
 <u>Study</u> (May 2018), which indicated the need for updating pedestrian and bicycle access along the corridor.
- This project will complete a missing sidewalk gap within the project limits and provide connectivity between commercial areas on the north and south sides of Columbia Pike.

Existing Conditions:



South side of Columbia Pike looking east from Backlick Road



South side of Columbia Pike looking east between Backlick Road and Tom Davis Drive



Existing Conditions:



South side of Columbia Pike Looking east toward Tom Davis Drive

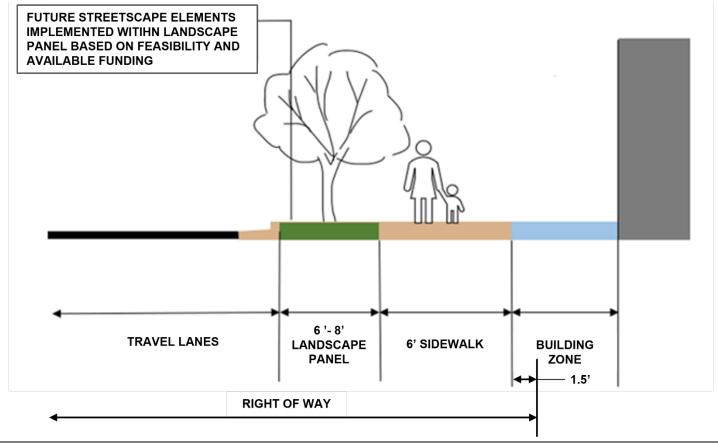


Tom Davis Drive Intersection



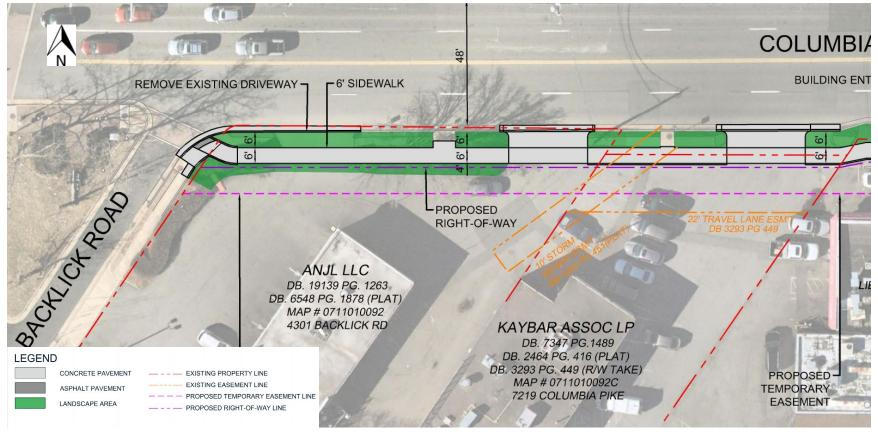


Proposed Design: Sidewalk Typical Section



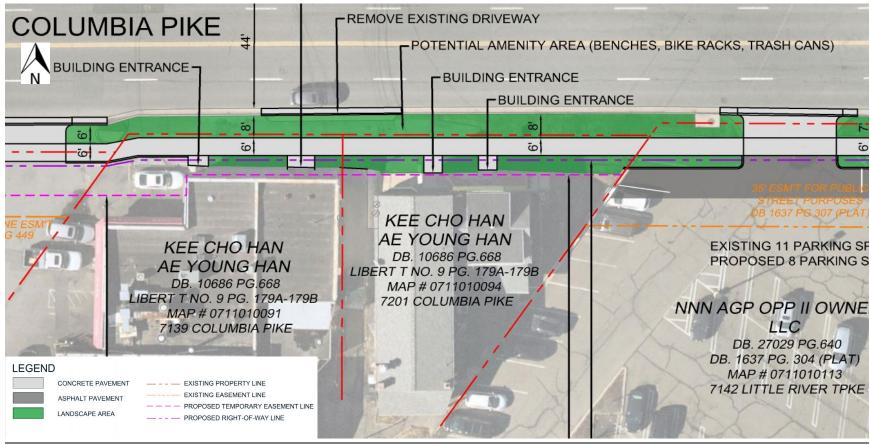




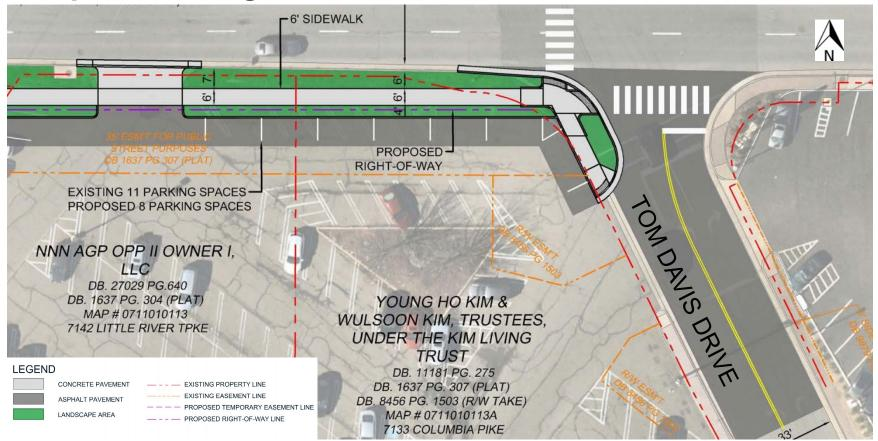






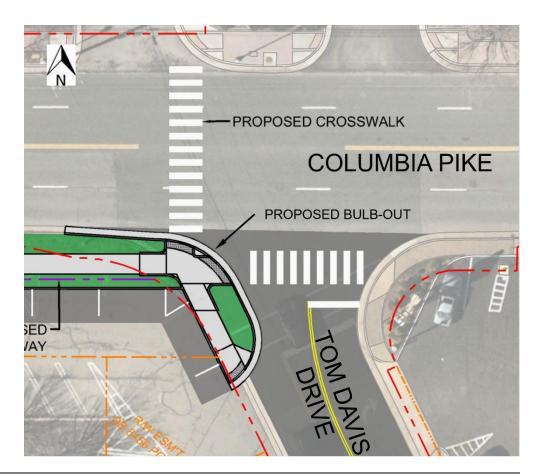








- New Pedestrian Crosswalk at Tom Davis Drive Intersection
- Install High Visibility Crosswalk Markings
- Construct Bulb-out and Re-align Tom Davis Drive Connection
- Upgrade Existing ADA Curb Ramps
- New Pedestrian Crosswalk Requires VDOT Approval



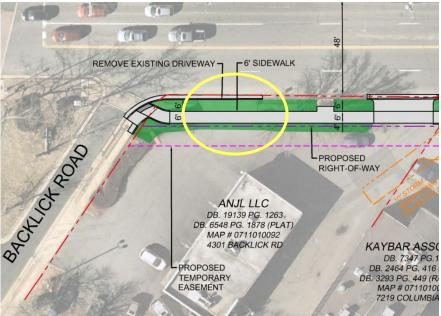




Proposed Design:

Remove Existing Driveway Entrance






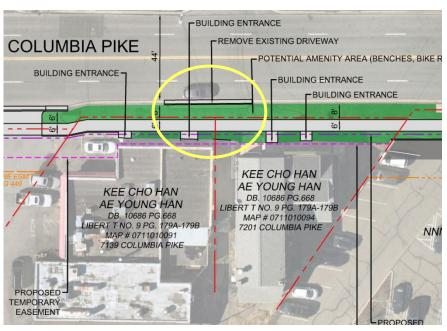
4301 Backlick Road (Jiffy Lube)



Proposed Design:

Remove Existing Driveway Entrance

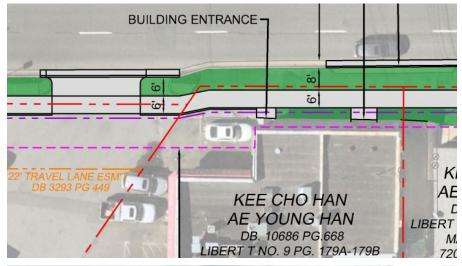




7139 & 7201 Columbia Pike



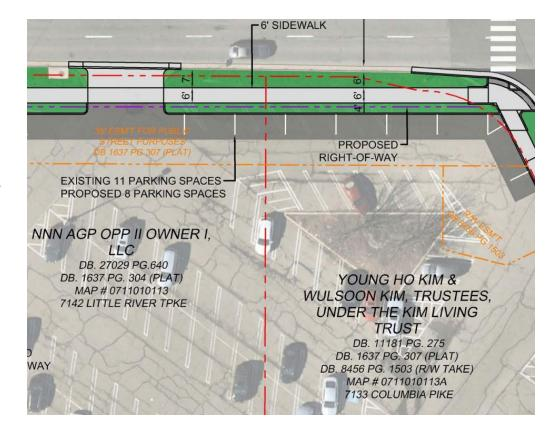
- Remove existing pavement
- Re-grade area between proposed sidewalk and building frontage to address drainage
- Connect building entrances to new sidewalk







- Parking Impacts
 - 3 Parking SpacesEliminated
 - Zoning parking reduction requests may be required and will be coordinated, if necessary, during Land Acquisition





- Streetscape Elements
 - Implementation of streetscape elements (<u>Annandale District Design Guidelines</u>), including street trees, pedestrian lighting, benches, trash receptacles and landscaping dependent upon feasibility and funding availability
 - Potential amenity area locations will be determined in coordination with the Fairfax County Department of Planning and Development





Right of Way Impacts/Needs

DESIGN ELEMENT	RIGHT-OF-WAY DEDICATION (Number of Parcels)	TEMPORARY GRADING EASEMENT (Number of Parcels)
6' Concrete Sidewalk with 6' - 8' Landscape Panel	6	4

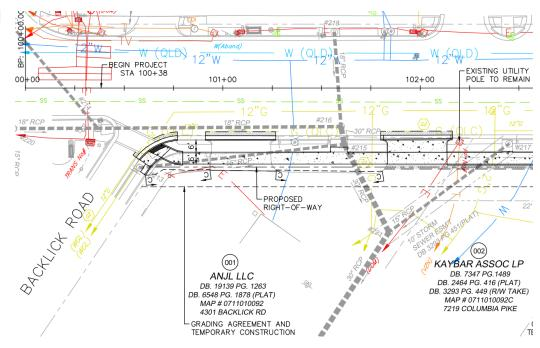
Based upon preliminary design, 6 parcels are impacted within the project limits.

Note: Additional utility easements may be necessary/required.



Potential Utility Conflicts:

- Possible impacts to existing overhead and underground utilities
 - Dominion Electric
 - Washington Gas
 - Fairfax Water
 - Verizon
- Relocation and/or adjustment of utilities may be required





Land Acquisition Process

- Plats will be developed for each impacted property depicting right-of-way and/or easements needed.
- Title searches and appraisals will be completed for each impacted property.
 - Appraisal not required for estimated value less than \$10,000
 - All appraisals reviewed and approved by a Certified Appraiser
- Land Acquisition Division Staff will contact impacted property Owner/Owners to start the land acquisition process.



Construction

- County will coordinate with property owners well in advance of construction start.
- Work hours are set by VDOT.
- Contractor must maintain access to all businesses during construction.
- No lane closures will be allowed during peak travel hours.



Tentative Project Schedule*

Preliminary (30%) Design

➤ Intermediate (60%) Design

Pre-Final (90%) Design

Land Acquisition

> Final (100%) Design

Utility Relocation Completion

Bid Advertisement/Award

Construction

Current

Summer 2023

Early 2024

Spring 2024 –

Spring 2025

Summer 2025

Late 2025

Early 2026

2026 - 2027

^{*}Schedule is Preliminary and Subject to Change

Comments/Questions

- ✓ Raise your hand (located at the top of your screen next to the three dots). The moderator will enable your microphone and call on you. When your name is called, please unmute yourself and ask your question or provide your comment. When you are finished with your question/comment, please lower your hand and mute yourself.
- ✓ Questions will be answered by the project team. Korean Translation will be available during the Q&A.
- ✓ If calling in via telephone, press *5 to raise your hand to be added to the queue, and press *6 to unmute when you are called upon to ask your question.



Comments

- FCDOT is requesting comments related to this meeting to be submitted by February 10, 2023.
- Submit Comments/Concerns:
 - □ Email via Project Website: https://www.fairfaxcounty.gov/transportation/projects/columb ia-pike-phase1
 - □ Contact Project Manager, Latesa Turner: <u>Latesa.Turner@fairfaxcounty.gov</u> (703) 877-5834
 - Mail Comments:

Latesa Turner

Fairfax County Department of Transportation 4050 Legato Road, Suite 400 Fairfax, VA 22033

