## Rental Housing Complex Analysis 2020

## County of Fairfax, Virginia

Economic, Demographic and Statistical Research Department of Management and Budget

## **Fairfax County Board of Supervisors**



Jeffrey C. McKay Chairman

James R. Walkinshaw

Braddock District

Rodney L. Lusk Lee District Dalia A. Palchik Providence District

John W. Foust Dranesville District Penelope A. Gross Mason District Pat Herrity Springfield District

Walter L. Alcorn Hunter Mill District Daniel G. Storck Mount Vernon District Kathy L. Smith Sully District

Bryan Hill County Executive Christina Jackson Director Department of Management and Budget

# Rental Housing Complex Analysis 2020

Prepared by:

## **Economic, Demographic and Statistical Research**

Xuemei Han



Economic, Demographic and Statistical Research Department of Management and Budget 12000 Government Center Parkway, Suite 561 Fairfax, Virginia 22035 DMBInfo@fairfaxcounty.gov https://www.fairfaxcounty.gov/demographics/

Publication Date: July 2021

## CONTENTS

I.	RENTAL HOUSING COMPLEX ANALYSIS SUMMARY1
II.	RENTAL HOUSING INVENTORY2
	TABLE 1. Rental Housing Complex Analysis: Inventory ofTotal Units, Fairfax County, 2006 to 20202
III.	VACANCY RATES3
	TABLE 2. Rental Housing Complex Analysis: Total Units and Vacancy Rate, Fairfax County, 2006 to 2020
	TABLE 6. Rental Housing Complex Analysis: VacancyRates by Unit Type, Fairfax County, 2020TABLE 7. Rental Housing Complex Analysis: VacancyRates by Structure Type, Fairfax County, 2020Structure Type, Fairfax County, 2020
IV.	COST OF RENTAL HOUSING6
	TABLE 8. Rental Housing Complex Analysis: Average Monthly Rent by Year, Fairfax County, 2007 to 20206 TABLE 9. Rental Housing Complex Analysis: Average Monthly Rent by Age of Complex, Fairfax County, 2019 and 20206 TABLE 10. Rental Housing Complex Analysis: Average Monthly Rent by Planning District, Fairfax County, 20207 TABLE 11. Rental Housing Complex Analysis: Average Monthly Rent by Supervisor District, Fairfax County, 20207

TABLE 12. Rental Housing Complex Analysis: Average Monthly Rent by Unit Type, Fairfax County, 2019 and 2020
8 TABLE 13. Rental Housing Complex Analysis: Average Monthly Rent by Structure Type, Fairfax County, 2019 and 20208
V. SQUARE FOOTAGE9
TABLE 14. Rental Housing Complex Analysis: AverageSquare Footage by Unit Type, Fairfax County, 2020
<b>APPENDIX A:</b> Market Rate Rental Housing Data by Project Name, Fairfax County, Virginia, January 2020 <b>11</b>
APPENDIX B: Rental Housing Data by Project Name - Subsidized Complexes, Fairfax County, Virginia, January 2020
<b>APPENDIX C:</b> Map of Market Rate Rental Housing: Number of Units by Supervisor District, Fairfax County, Virginia, January 2020
APPENDIX D: Map of Subsidized Rental Housing: Number of Units by Supervisor District, Fairfax County, Virginia, January 2020

## I. Rental Housing Complex Analysis Summary

This report presents the results of the 2020 Fairfax County Rental Housing Complex Analysis. The Rental Housing Analysis covers the number of rental units, vacancy rates, square footage, and rental costs including all privately owned rental complexes and subsidized rental complexes in Fairfax County with five or more units. The inventory of rental units also includes condominiums where more than 90 percent of the total number of units are leased. These condominiums, however, are not included in the rent cost and vacancy analyses. The analysis provides rental inventory and number of units' data as of January 2020. Other data are an annual average of 2020.

Data from the 2020 Rental Housing Complex Analysis indicate that the total number of rental complex apartments and townhouses in Fairfax County was 83,077 units in January 2020. There were 1,576 more rental complex units in January 2020 than there were in January 2019, representing a 1.9 percent increase. Of the total units, 10,800 units were located in subsidized complexes.

The Workforce Dwelling Units (WDUs) and Affordable Dwelling Units (ADUs) rental program provides qualified households the opportunity to live at a reduced rent in some privately-owned and operated market rate apartments. There were 1,950 WDUs and ADUs in January 2020. About 47 percent of these ADUs and WDUs were one-bedroom units and 34 percent were twobedroom units.

Average monthly rent in the county for complexes without rent subsidies was \$1,787 in 2020. This is \$90 lower than that reported in 2019, representing a 4.8 percent negative change.<sup>1</sup> The rents of these units are considered fair market rents.<sup>2</sup> The average fair market rent excludes subsidized units, affordable dwelling units, workforce housing units and senior units where rent includes meals. Average monthly rent for fair market rate rental housing units in Fairfax County ranges from \$1,434 for studio/efficiency units to a high of \$2,251 for threebedroom units.

The vacancy rate for all rental complexes, those with and without subsidies, was estimated to be 5.5 percent in 2020. The 2020 vacancy rate was 0.5 percentage points lower than that in 2019 (6.0 percent).

<sup>&</sup>lt;sup>1</sup> Rental costs were reported for 99.5 percent of the non-subsidized Fairfax County rental units. Square footage was provided by 99.9 percent of all Fairfax County rental units. This report uses the supervisor boundaries approved April 26, 2011.

<sup>&</sup>lt;sup>2</sup> Affordable Dwelling Units (ADUs) and Workforce Dwelling Units (WDUs) are excluded from the fair market rent calculation.

## II. Rental Housing Inventory

As of January 1, 2020 there were a total of 83,077 rental complex housing units in Fairfax County. There was an increase of 1,576 rental units on the market between January 2019 and January 2020. This equates to a 1.9 percent increase of rental complex units during 2019.



## TABLE 1Rental Housing Complex AnalysisInventory of Total UnitsFairfax County, 2006 to 2020

Year	Units	Net Change	Percent Change
2006	62,156	n/a	n/a
2007	62,182	26	0.0%
2008	64,316	2,134	3.4%
2009	65,571	1,255	2.0%
2010	66,327	756	1.2%
2011	67,485 <sup>1</sup>	1,158	1.7%
2012	68,396	911	1.3%
2013	69,547	1,151	1.7%
2014	71,670	2,123	3.1%
2015	74,091	2,421	3.4%
2016	77,403	3,312	4.5%
2017	79,638	2,235	2.9%
2018	79,521	-117	-0.1%
2019	81,501	1,980	2.5%
2020	83,077	1,576	1.9%

Source: Fairfax County Department of Management and Budget.

Note: Figures do not include units leased by individual owners.

<sup>1</sup> Starting in 2011, units from condominiums where 90% or more of their units are leased are included.

## III. Vacancy Rates

## TABLE 2 Rental Housing Complex Analysis: Total Units and Vacancy Rate Fairfax County, 2006 to 2020

Units	Vacancy Rate
62,156	6.0%
62,182	5.9%
64,316	6.8%
65,571	8.2%
66,327	6.2%
67,485	5.0%
68,396	5.5%
69,547	5.6%
71,670	7.6%
74,091	7.6%
77,403	8.1%
79,638	5.3%
79,521	5.8%
81,501	6.0%
83,077	5.5%
	62,156 62,182 64,316 65,571 66,327 67,485 68,396 69,547 71,670 74,091 77,403 79,638 79,521 81,501

Source: Fairfax County Department of Management and Budget.

**Note**: Figures do not include units leased by individual owners. Not all complexes provide information on vacancies. Vacancy rates are calculated using information from those complexes that provide vacancy information.

## TABLE 3Rental Housing Complex Analysis:Vacancy Rates by Age of ComplexFairfax County, 2020

Age of Complex	Units	Vacancy Rate
Less than 6 Years	12,522	9.9%
6 to 10 Years	4,408	4.3%
11 to 15 Years	5,275	4.6%
16 to 20 Years	6,800	3.0%
Over 20 Years	54,072	5.2%
Fairfax County	83,077	5.5%

Source: Fairfax County Department of Management and Budget.

**Note**: Figures do not include units leased by individual owners. Vacancy rates are calculated on all complexes, with or without subsidies. Not all complexes provide information on vacancies. Vacancy rates are calculated using information from those complexes that provide vacancy information.

## TABLE 4 Rental Housing Complex Analysis: Total Units and Vacancy Rate by Planning District Fairfax County, 2020

Planning District	Units	Vacancy Rate
Annandale	4,005	3.7%
Baileys	5,880	4.5%
Bull Run	6,691	6.4%
Fairfax	8,283	5.7%
Jefferson	9,035	5.6%
Lincolnia	2,944	3.7%
Lower Potomac	2,443	4.9%
McLean	7,114	8.0%
Mount Vernon	11,213	4.9%
Pohick	954	5.5%
Rose Hill	2,610	4.9%
Springfield	1,730	1.5%
Upper Potomac	16,952	6.5%
Vienna	3,223	8.7%
Fairfax County	83,077	5.5%

Source: Fairfax County Department of Management and Budget.

**Note:** Figures do not include units leased by individual owners. Vacancy rates are calculated on all complexes, with or without subsidies, which provided vacancy information.

# TABLE 5Rental Housing Complex Analysis:Total Units and Vacancy Rateby Supervisor DistrictFairfax County, 2020

Supervisor District	Units	Vacancy Rate
Braddock	5,348	4.7%
Dranesville <sup>1</sup>	7,041	4.6%
Hunter Mill <sup>2</sup>	11,138	7.6%
Lee	9,029	5.2%
Mason	12,043	3.8%
Mount Vernon	9,117	4.2%
Providence	19,681	6.7%
Springfield	4,869	7.1%
Sully	4,811	6.0%
Fairfax County	83,077	5.5%

Source: Fairfax County Department of Management and Budget.

**Note:** Figures do not include units leased by individual owners. Vacancy rates are calculated on all complexes, with or without subsidies, which provided vacancy information.

<sup>1</sup> Includes the Town of Herndon.

<sup>2</sup> Includes the Town of Vienna.

## TABLE 6 Rental Housing Complex Analysis: Vacancy Rates by Unit Type Fairfax County, 2020

Unit Type	Units	Vacancy Rate
Studio/Efficiency	2,493	6.7%
1 Bedroom	30,110	5.5%
1 Bedroom/Den	4,647	5.5%
2 Bedrooms	34,403	5.6%
2 Bedrooms/Den	4,503	6.0%
3 Bedrooms	6,100	5.1%
3 Bedrooms/Den	516	4.7%
4 Bedrooms	305	2.0%
Fairfax County	83,077	5.5%

Source: Fairfax County Department of Management and Budget.

**Note:** Figures do not include units leased by individual owners. Vacancy rates are calculated on all complexes, with or without subsidies, which provided vacancy information. Vacancy rates are provided by complex. Vacancy rates are assumed to be the same for each unit type per complex.

## TABLE 7Rental Housing Complex Analysis:Vacancy Rates by Structure TypeFairfax County, 2020

Structure Type	Units	Vacancy Rate
Low-Rise	58,368	4.9%
Mid-Rise	9,706	7.0%
High-Rise	11,531	9.1%
Townhouse	3,472	4.2%
Fairfax County	83,077	5.5%

Source: Fairfax County Department of Management and Budget.

**Note:** Figures do not include units leased by individual owners. Vacancy rates are calculated on all complexes, with or without subsidies, which provided vacancy information.

Definitions: Low-rise or garden structure is 1 to 4 stories. Mid-rise structure is 5 to 8 stories. High-rise structure is 9 or more stories. Townhouse is usually a multi-story, single-family dwelling attached structure containing a common wall.

## IV. Cost of Rental Housing

## TABLE 8 Rental Housing Complex Analysis: Average Monthly Rent by Year Fairfax County, 2007 to 2020

Year	Average Monthly Rent	Percent Change
2007	\$1,311	n/a¹
2008	\$1,341	2.3%
2009	\$1,375	2.5%
2010	\$1,383	0.6%
2011	\$1,433	3.6%
2012	\$1,546 <sup>2</sup>	7.9% <sup>1</sup>
2013	\$1,590	2.8%
2014	\$1,640	3.1%
2015	\$1,687	2.9%
2016	\$1,750	3.7%
2017	\$1,788	2.2%
2018	\$1,798	0.6%
2019	\$1,877	4.4%
2020	\$1,787	-4.8%

Source: Fairfax County Department of Management and Budget.

**Note:** Average monthly rents are based on units located in major rental housing complexes having five or more units. Units leased by individual owners are not included. Privately owned subsidized housing units as well as publicly owned rental units are excluded from the rent calculations.

<sup>1</sup> Due to a change in methodology, the percent change from the prior year is not comparable.

<sup>2</sup> Starting in 2012, the market rate rental calculation does not include Affordable Dwelling Units (ADUs) or Workforce Dwelling Units (WDUs).

## TABLE 9 Rental Housing Complex Analysis: Average Monthly Rent by Age of Complex Fairfax County, 2019 and 2020

	Average Monthly Rent		
Age of Complex	2019	2020	Percent Change
Less than One Year	\$2,736	\$2,466	-9.9%
1 to 5 Years	\$2,321	\$2,158	-7.0%
6 to 10 Years	\$2,076	\$1,949	-6.1%
11 to 15 Years	\$2,001	\$1,977	-1.2%
16 to 20 Years	\$1,911	\$1,838	-3.8%
Over 20 Years	\$1,710	\$1,645	-3.8%
Fairfax County	\$1,877	\$1,787	-4.8%

Source: Fairfax County Department of Management and Budget.

**Note:** Figures do not include units leased by individual owners, public housing units, and privately owned subsidized housing complexes.

## TABLE 10 Rental Housing Complex Analysis: Average Monthly Rent by Planning District Fairfax County, 2020

Planning District	Units	Average Monthly Rent
Annandale	4,005	\$1,643
Baileys	5,880	\$1,643
Bull Run	6,691	\$1,704
Fairfax	8,283	\$1,763
Jefferson	9,035	\$1,790
Lincolnia	2,944	\$1,785
Lower Potomac	2,443	\$1,662
McLean	7,114	\$2,192
Mount Vernon	11,213	\$1,545
Pohick	954	\$1,822
Rose Hill	2,610	\$1,832
Springfield	1,730	\$1,673
Upper Potomac	16,952	\$1,892
Vienna	3,223	\$1,794
Fairfax County	83,077	\$1,787

Source: Fairfax County Department of Management and Budget.

**Note:** Figures do not include units leased by individual owners. Rental costs were reported for 99.5 percent of the non-subsidized Fairfax County rental units. Not all complexes provided information.

## TABLE 11 Rental Housing Complex Analysis: Average Monthly Rent by Supervisor District Fairfax County, 2020

Supervisor District	Units	Average Monthly Rent
Braddock	5,348	\$1,727
Dranesville <sup>1</sup>	7,041	\$1,816
Hunter Mill <sup>2</sup>	11,138	\$1,917
Lee	9,029	\$1,636
Mason	12,043	\$1,702
Mount Vernon	9,117	\$1,603
Providence	19,681	\$1,933
Springfield	4,869	\$1,723
Sully	4,811	\$1,755
Fairfax County	83,077	\$1,787

Source: Fairfax County Department of Management and Budget.

**Note:** Figures do not include units leased by individual owners. Rental costs were reported for 99.5 percent of the non-subsidized Fairfax County rental units. Not all complexes provided information.

<sup>1</sup> Includes the Town of Herndon.

<sup>2</sup> Includes the Town of Vienna.

## TABLE 12Rental Housing Complex Analysis:Average Monthly Rent by Unit TypeFairfax County, 2019 and 2020

	Average Rent						
Unit Type	/pe 2019		Percent Change				
Studio/Efficiency	\$1,513	\$1,434	-5.2%				
1 Bedroom	\$1,675	\$1,583	-5.5%				
1 Bedroom/Den	\$1,758	\$1,688	-4.0%				
2 Bedrooms	\$1,996	\$1,909	-4.4%				
2 Bedrooms/Den	\$2,061	\$1,958	-5.0%				
3 Bedrooms	\$2,329	\$2,251	-3.3%				
3 Bedrooms/Den	\$2,262	\$2,187	-3.3%				
4 Bedrooms	\$2,311	\$2,111	-8.7%				
Fairfax County	\$1,877	\$1,787	-4.8%				

Source: Fairfax County Department of Management and Budget.

**Note:** Figures do not include units leased by individual owners, public housing units, and privately owned subsidized housing complexes.

## TABLE 13Rental Housing Complex Analysis:Average Monthly Rent by Structure TypeFairfax County, 2019 and 2020

	Average Rent					
Structure Type	2019	2020	Percent Change			
Low-Rise	\$1,754	\$1,688	-3.8%			
Mid-Rise	\$2,159	\$1,988	-7.9%			
High-Rise	\$2,192	\$2,023	-7.7%			
Townhouse	\$2,141	\$2,066	-3.5%			
Fairfax County	\$1,877	\$1,787	-4.8%			

Source: Fairfax County Department of Management and Budget.

**Note:** Figures do not include units leased by individual owners, public housing units, and privately owned subsidized housing complexes.

#### Definitions:

Low-rise or garden structure is 1 to 4 stories.

Mid-rise structure is 5 to 8 stories.

High-rise structure is 9 or more stories.

**Townhouse** is usually a multi-story, single-family dwelling attached structure containing a common wall.

## V. Square Footage

## TABLE 14Rental Housing Complex Analysis:Average Square Footage by Unit TypeFairfax County, 2020

Unit Type	Units	Average Square Footage
Studio/Efficiency	2,493	549
1 Bedroom	30,110	736
1 Bedroom/Den	4,647	873
2 Bedrooms	34,403	1,023
2 Bedrooms/Den	4,503	1,127
3 Bedrooms	6,100	1,231
3 Bedrooms/Den	516	1,341
4 Bedrooms	305	1,226
Fairfax County	83,077	920

Source: Fairfax County Department of Management and Budget.

**Note:** Figures do not include units leased by individual owners. Square footage is calculated on all complexes, with or without subsidies.

## TABLE 15Rental Housing Complex Analysis:Average Square Footage by Structure TypeFairfax County, 2020

Structure Type	Units	Average Square Footage
Low-Rise	58,343	915
Mid-Rise	9,706	868
High-Rise	11,531	913
Townhouse	3,472	1,176
Fairfax County	83,077	920

Source: Fairfax County Department of Management and Budget.

**Note:** Figures do not include units leased by individual owners. Square footage is calculated on all complexes, with or without subsidies.

Definitions:

Low-rise or garden structure is 1 to 4 stories. Mid-rise structure is 5 to 8 stories. High-rise structure is 9 or more stories. Townhouse is usually a multi-story, single-family dwelling attached structure containing a common wall.

TABLE 16Rental Housing Complex Analysis:Average Square Footage by Age of ComplexFairfax County, 2020						
Age of Complex Units Square Foota						
Less than 6 Years	12,522	913				
6 to 10 Years	4,408	904				
11 to 15 Years	5,275	956				
16 to 20 Years	6,800	1,026				
Over 20 Years	54,072	906				
Fairfax County	83,077	920				

Source: Fairfax County Department of Management and Budget.

**Note:** Figures do not include units leased by individual owners. Square footage calculated on all complexes, with or without subsidies.

Project Name	Map Reference Number		Structure Type	Supervisor District	Planning District	Total Units
2243 HUNTINGTON AV	0831 08 0080A	1950	Low-Rise	MOUNT VERNON	MOUNT VERNON	11
8 APTS	0502 01 0040	1958	Low-Rise	PROVIDENCE	JEFFERSON	8
ABBOTTS RUN	1004 01 0002	1988	Low-Rise	MOUNT VERNON	MOUNT VERNON	248
ADAIRE APARTMENTS	0293 35 C	2015	High-Rise	PROVIDENCE	MCLEAN	400
ADARA HERNDON	0163 11 0003	2000	Low-Rise	DRANESVILLE	UPPER POTOMAC	392
ALISTER FALLS CHURCH APTS	0401 01 0044A	1966	Low-Rise	PROVIDENCE	JEFFERSON	176
AMBERLEIGH APARTMENTS	0494 01 0057B	1968	Low-Rise	PROVIDENCE	FAIRFAX	481
AMBERLEIGH APARTMENTS	0494 01 0057B	1968	Townhouse	PROVIDENCE	FAIRFAX	270
APERTURE APARTMENTS	0174 19 A	2017	Mid-Rise	HUNTER MILL	UPPER POTOMAC	421
ARBOR PARK NORTH	0721 01 0044A	1966	Low-Rise	MASON	LINCOLNIA	241
ARBOR PARK NORTH	0721 01 0044A	1966	Townhouse	MASON	LINCOLNIA	170
ARBOR PARK SOUTH	0721 01 0044	1965	Low-Rise	MASON	LINCOLNIA	258
ARBOR PARK SOUTH	0721 01 0044	1965	Townhouse	MASON	LINCOLNIA	182
ARBOR TERRACE AT HERNDON	0063 01 0011	2006	Low-Rise	DRANESVILLE	UPPER POTOMAC	80
ARBORS @ FAIR LAKES	0561 08 0002A	1987	Low-Rise	SPRINGFIELD	BULL RUN	282
ARROWOOD PARC	0383 01 0049	1966	Low-Rise	HUNTER MILL	VIENNA	300
ASHFORD MEADOWS	0251 01 0003J	1997	Low-Rise	HUNTER MILL	UPPER POTOMAC	440
ASHTON @ DULLES CORNER APTS	0154 01 0013F1	2007	Low-Rise	DRANESVILLE	UPPER POTOMAC	171
ASHTON @ DULLES CORNER APTS	0154 01 0013F2	2007	Low-Rise	DRANESVILLE	UPPER POTOMAC	283
ASSEMBLY DULLES (POINT DULLES)	0154 01 0022E	2000	Low-Rise	DRANESVILLE	UPPER POTOMAC	236
ASSEMBLY DULLES (POINT DULLES)	0154 01 0022E	2000	Townhouse	DRANESVILLE	UPPER POTOMAC	92
ASSEMBLY HERNDON	0163 01 0023B	1990	Low-Rise	HUNTER MILL	UPPER POTOMAC	283
AVALON @ PARK CREST	0294 07 E	2012	Mid-Rise	PROVIDENCE	MCLEAN	354
AVALON MOSAIC APTS	0493 38030003A	2013	Mid-Rise	PROVIDENCE	JEFFERSON	531

Project Name	Map Re	eference Number		Structure Type	Supervisor District	Planning District	Total Units
AVALON RESTON LANDING	0171 12	0008	1999	Low-Rise	HUNTER MILL	UPPER POTOMAC	403
AVALON TYSONS CORNER GARDENS	0294 07	В	1997	Low-Rise	PROVIDENCE	MCLEAN	384
AVALON TYSONS CORNER THS	0294 07	В	1997	Townhouse	PROVIDENCE	MCLEAN	174
AVANT AT RESTON TOWN CTR APTS	0173 20	0300	2014	High-Rise	HUNTER MILL	UPPER POTOMAC	359
BAILEY HOUSE	0612 01	0070	1965	Mid-Rise	MASON	BAILEYS	49
BAILEYS CROSSING APTS	0623 01	0014A	2010	Mid-Rise	MASON	BAILEYS	414
BARCROFT PLAZA APTS	0614 01	0158	1966	Low-Rise	MASON	BAILEYS	196
BARCROFT VIEW APTS	0614 01	0021	1963	Low-Rise	MASON	BAILEYS	370
BEACON AT GROVETON APTS/RETAIL	0931 380	010001A	2012	Mid-Rise	LEE	MOUNT VERNON	290
BEACON HILL APT I	0922 01	0016A	1966	Low-Rise	LEE	MOUNT VERNON	506
BEACON HILL APT II	0922 01	0016E	1973	Low-Rise	LEE	MOUNT VERNON	221
BELL FAIR OAKS APTS	0561 01	0015A	1989	Low-Rise	SPRINGFIELD	FAIRFAX	246
BELVOIR PLAZA APTS	1092 02	0005	1963	Low-Rise	MOUNT VERNON	MOUNT VERNON	45
BELVOIR SQUARE APARTMENTS	1091 01	0016A	2017	Mid-Rise	MOUNT VERNON	LOWER POTOMAC	282
BENT TREE APTS	0544 01	0114	1988	Low-Rise	SULLY	BULL RUN	584
BENT TREE APTS	0544 01	0115	1989	Low-Rise	SULLY	BULL RUN	164
BERKDALE APTS	0161 02	0011B	1972	Low-Rise	DRANESVILLE	UPPER POTOMAC	184
BREN MAR APTS	0811 01	0007B	1960	Low-Rise	MASON	LINCOLNIA	134
BURKESHIRE COMMONS	0772 01	0060A	1986	Low-Rise	BRADDOCK	POHICK	360
CAMDEN @ DULLES STATION APTS	0154 05	0007A1	2007	Low-Rise	DRANESVILLE	UPPER POTOMAC	382
CAMDEN @ FAIRFAX CORNER-MANOR	0562 01	0075A	2005	Low-Rise	BRADDOCK	FAIRFAX	203
CAMDEN @ FAIRFAX CORNER-MANOR	0562 01	0075A	2005	Townhouse	BRADDOCK	FAIRFAX	22
CAMDEN @ FFX CRNR-COURTYARD	0561 01	0047E	2006	Low-Rise	BRADDOCK	FAIRFAX	248
CAMDEN @ FFX CRNR-COURTYARD	0561 01	0047E	2006	Townhouse	BRADDOCK	FAIRFAX	10

Project Name	Map Reference Number		Structure Type	Supervisor District	Planning District	Total Units
CAMDEN FAIR LAKES APTS	0454 01 0024F	1998	Low-Rise	SPRINGFIELD	BULL RUN	494
CAMDEN FAIR LAKES APTS	0454 01 0024F	1998	Townhouse	SPRINGFIELD	BULL RUN	36
CAMDEN MONUMENT PLACE	0463 01 0036E	2007	Low-Rise	SPRINGFIELD	FAIRFAX	368
CANTERBURY SQUARE	1091 01 0002	1964	Low-Rise	MOUNT VERNON	LOWER POTOMAC	76
CARLYN HILL APTS	0621 01 0003	1962	Low-Rise	MASON	BAILEYS	74
CARYDALE VILLAGE TH/GARDEN MIX	1012 01 0010B	1966	Townhouse	LEE	MOUNT VERNON	104
CAVALIER CLUB APTS W ARL LAND	0513 01 0043	1965	High-Rise	MASON	BAILEYS	220
CHARTER OAK 1A1	0172 22 0001A1	1970	Low-Rise	HUNTER MILL	UPPER POTOMAC	60
CHARTER OAK 1A2	0172 22 0001A2	1970	Low-Rise	HUNTER MILL	UPPER POTOMAC	202
CHELSEA SQUARE APTS	0802 01 0020A	1964	Low-Rise	LEE	SPRINGFIELD	166
CHERRY ARMS APTS	0933 01 0001	1965	Low-Rise	MOUNT VERNON	MOUNT VERNON	168
CHURCHILL APTS	0501 01 0038	1966	Low-Rise	PROVIDENCE	JEFFERSON	150
CIMMARON OAKS	0474 25	1989	Townhouse	PROVIDENCE	FAIRFAX	32
CITYSIDE AT HUNTINGTONTOWER I	0833 01 0090B	1964	High-Rise	MOUNT VERNON	MOUNT VERNON	345
CITYSIDE AT HUNTINGTONTOWER II	0833 01 0090	1974	High-Rise	MOUNT VERNON	MOUNT VERNON	224
COLUMBIA VIEW APTS	0612 01 0066	1962	Low-Rise	MASON	BAILEYS	53
COLVIN WOODS APTS PH 1	0181 01 0009A	1979	Low-Rise	HUNTER MILL	UPPER POTOMAC	74
COLVIN WOODS APTS PH II	0181 01 0008A	1980	Low-Rise	HUNTER MILL	UPPER POTOMAC	185
COMSTOCK BLVD RESTON APTS	0174 01 0017L1	2015	Mid-Rise	HUNTER MILL	UPPER POTOMAC	448
COSMOPOLITAN AT LORTON STATION	1072 01 0043C1	2006	Low-Rise	MOUNT VERNON	LOWER POTOMAC	250
COSMOPOLITAN AT RESTON TOWN CE	0171 16 0018B4	2006	High-Rise	HUNTER MILL	UPPER POTOMAC	289
COURTS @ FAIROAKS	0561 01 0024A	1989	Low-Rise	SPRINGFIELD	FAIRFAX	364
COURTS AT DULLES	0154 01 0022J	2000	Low-Rise	DRANESVILLE	UPPER POTOMAC	411
COURTS AT HUNTINGTON STA PH 1	0833 41 C1	2009	Low-Rise	MOUNT VERNON	MOUNT VERNON	202

Project Name	Map Reference Number		Structure Type	Supervisor District	Planning District	Total Units
COURTS AT HUNTINGTON STA PH 2	0833 42 C1	2011	Low-Rise	MOUNT VERNON	MOUNT VERNON	219
COURTS OF MT VERNON	1014 06 0016A	1967	Low-Rise	MOUNT VERNON	MOUNT VERNON	168
CRYSTAL WOODS APTS	0723 01 0054	1966	Low-Rise	MASON	LINCOLNIA	344
DEVONSHIRE SQUARE APTS	0392 01 0050	1967	Low-Rise	PROVIDENCE	JEFFERSON	85
DISCOVERY SQUARE APARTMENTS	0244 01 0006H	2015	Mid-Rise	SULLY	UPPER POTOMAC	342
DOLLEY MADISON EAST & IV	0392 01 0072	1968	Low-Rise	PROVIDENCE	MCLEAN	372
DOLLEY MADISON WEST	0392 01 0067	1966	Low-Rise	PROVIDENCE	MCLEAN	209
DULLES GREENE-PHASE I	0161 01 0005B	2000	Low-Rise	DRANESVILLE	UPPER POTOMAC	270
DULLES GREENE-PHASE I	0161 01 0005B	2000	Townhouse	DRANESVILLE	UPPER POTOMAC	120
DULLES GREENE-PHASE II	0161 01 0010	2001	Low-Rise	DRANESVILLE	UPPER POTOMAC	416
DUNN LORING METRO APTS	0492 01 0041	2009	Low-Rise	PROVIDENCE	JEFFERSON	30
DWELL VIENNA METRO APTS	0484 01 0058	2007	Low-Rise	PROVIDENCE	VIENNA	251
EAST MEADOW APTS	0452 01 0037	1971	Low-Rise	SPRINGFIELD	BULL RUN	150
EAVES FAIR LAKES	0551 01 0030	1989	Low-Rise	SPRINGFIELD	BULL RUN	420
EAVES FAIRFAX TOWERS	0403 01 0004	1978	High-Rise	PROVIDENCE	JEFFERSON	415
EAVES TYSONS CORNER	0293 01 0035	1980	Low-Rise	HUNTER MILL	VIENNA	217
EDSALL GARDENS	0811 06 0003	1964	Low-Rise	MASON	LINCOLNIA	176
ELMS @ CENTREVILLE	0544 01 0083B	1988	Low-Rise	SULLY	BULL RUN	268
ELMS @ KINGSTOWNE	0913 01 0063C	1987	Low-Rise	LEE	ROSE HILL	294
ELMS @ OAKTON	0473 01 0029C	1987	Low-Rise	PROVIDENCE	FAIRFAX	313
EQR ELLIPSE	0561 15 0003	1990	Low-Rise	BRADDOCK	FAIRFAX	404
EQR WATERSIDE APTS	0171 01 0010	1985	Low-Rise	HUNTER MILL	UPPER POTOMAC	276
EXO (EXCELSIOR PARC) APTS	0174 01 0007B	2018	High-Rise	HUNTER MILL	UPPER POTOMAC	457
FAIRCHASE APTS	0561 22 M	2006	Low-Rise	BRADDOCK	FAIRFAX	392

Project Name	Map Reference Number	Year Structure Built Type	Supervisor District	Planning District	Total Units
FAIRFAX CIRCLE VILLA	0483 01 0028	1974 Low-Rise	PROVIDENCE	FAIRFAX	330
FAIRFAX VILLAGE APTS	0474 01 0019	1973 Low-Rise	PROVIDENCE	FAIRFAX	174
FAIRFIELD CROSSING	0494 01 0056D	1966 Low-Rise	PROVIDENCE	JEFFERSON	493
FAIRMONT GARDENS	0711 03 0001	1962 Low-Rise	MASON	ANNANDALE	388
FAIRWAY WEST II 214 UNITS	0172 19 0002A	1969 Low-Rise	HUNTER MILL	UPPER POTOMAC	214
FAIRWAYS EAST I 132 UNITS	0172 18 0001	1969 Low-Rise	HUNTER MILL	UPPER POTOMAC	132
FALLS@FLINT HILL APTS	0474 01 0001B1	2008 Low-Rise	PROVIDENCE	FAIRFAX	246
GABLES CENTREPOINTE	0463 26 A	2011 Low-Rise	SPRINGFIELD	FAIRFAX	120
GOLDEN GATE APTS	0623 01 0012	1961 Low-Rise	MASON	BAILEYS	184
GOODWIN PARK APT	0502 02 B1	1949 Low-Rise	PROVIDENCE	JEFFERSON	25
HADEN APARTMENTS BLDG A	0303 01 0006A	2015 High-Rise	PROVIDENCE	MCLEAN	222
HADEN APARTMENTS BLDG B	0303 01 0006A	2016 High-Rise	PROVIDENCE	MCLEAN	203
HALSTEAD SQ (ROCKWELL) BLDG 4	0492 01 0019A	2011 Mid-Rise	PROVIDENCE	JEFFERSON	242
HALSTEAD SQ BLDG 3 (THE LANES)	0492 01 0018A	2015 Mid-Rise	PROVIDENCE	JEFFERSON	198
HALSTEAD SQ(LOTUS & LOFT) 1, 2	0491 16 0014A	2012 Mid-Rise	PROVIDENCE	JEFFERSON	438
HARBOR PARK APTS	0114 22 0003	1996 Low-Rise	HUNTER MILL	UPPER POTOMAC	190
HARRISON AT RESTON	0172 01 0024	2015 High-Rise	HUNTER MILL	UPPER POTOMAC	360
HARTLAND MANOR APTS	0492 01 0037	1967 Low-Rise	PROVIDENCE	JEFFERSON	60
HAVEN MT VERNON	1004 01 0011	1986 Low-Rise	MOUNT VERNON	MOUNT VERNON	216
HENLEY AT KINGSTOWNE APTS	0913 01 0063D	1989 Low-Rise	LEE	ROSE HILL	358
HIGHGATE AT THE MILE	0294 07010006A	2017 Mid-Rise	PROVIDENCE	MCLEAN	395
HILLWOOD MANOR APTS	0612 11 0001	1951 Low-Rise	MASON	BAILEYS	171
HILLWOOD SQUARE BY AVALON	0504 01 0044A	2015 Low-Rise	PROVIDENCE	JEFFERSON	330
HILLWOOD SQUARE BY AVALON	0504 01 0044A	2015 Townhouse	PROVIDENCE	JEFFERSON	54

Project Name	Map Re	eference Number		Structure Type	Supervisor District	Planning District	Total Units
HOLLY COURT APTS	0924 01	0021	1966	Low-Rise	LEE	MOUNT VERNON	89
HOLLY COURT APTS	0924 01	0021	1966	Townhouse	LEE	MOUNT VERNON	20
HOMESTEAD AT RESTON	0261 10	0010	1974	Low-Rise	HUNTER MILL	UPPER POTOMAC	200
HUNTINGTON GATEWAY APTS	0833 01	0076	1990	High-Rise	MOUNT VERNON	MOUNT VERNON	417
HUNTINGTON GATEWAY APTS	0833 01	0076	1990	Townhouse	MOUNT VERNON	MOUNT VERNON	26
ICON AT DULLES BUILDING I	0154 05	0002B	2014	Low-Rise	DRANESVILLE	UPPER POTOMAC	200
ICON AT DULLES BUILDING K	0154 05	0003A	2013	Low-Rise	DRANESVILLE	UPPER POTOMAC	257
IDYLWOOD VILLAGE WEST	0403 01	0002	1971	Low-Rise	PROVIDENCE	JEFFERSON	396
INTERNATIONAL APTS	0162 02	0121	1962	Low-Rise	DRANESVILLE	UPPER POTOMAC	90
JEFFERSON @ FAIR OAKS	0463 01	0036B	1995	Low-Rise	SPRINGFIELD	FAIRFAX	181
JEFFERSON GARDENS	0833 03	В	1950	Low-Rise	LEE	MOUNT VERNON	67
KINGS GARDENS APTS SEC 2	0824 01	0021	1969	Low-Rise	LEE	MOUNT VERNON	223
KINGS GARDENS APTS SEC I	0833 01	0007A	1965	Low-Rise	LEE	MOUNT VERNON	219
KINGSLEY COMMONS THS	0503 12	0001	1949	Townhouse	PROVIDENCE	JEFFERSON	404
LAKESIDE APTS I	0651 01	0003C	1988	Low-Rise	SULLY	BULL RUN	290
LAKESIDE APTS II	0651 01	0003D	1990	Low-Rise	SULLY	BULL RUN	396
LEE VALLEY APTS	0901 01	0029A	1968	Low-Rise	LEE	SPRINGFIELD	242
LIBERTY CREST APT LEASEHOLD	1071 09	L1	1910	Low-Rise	MOUNT VERNON	LOWER POTOMAC	165
LINCOLN @ FAIR OAKS APTS	0561 01	0013	1997	Low-Rise	SPRINGFIELD	FAIRFAX	282
LINCOLN AT WIEHLE STATION APTS	0174 12	0011B1	2020	Mid-Rise	HUNTER MILL	UPPER POTOMAC	260
LOFTS @ PARK CREST RES UNITS	0294 14	C1	2008	Mid-Rise	PROVIDENCE	MCLEAN	131
LOREN APARTMENTS	0513 01	0001D	2017	Mid-Rise	PROVIDENCE	JEFFERSON	171
LOREN APARTMENTS	0513 01	0001D	2017	Townhouse	PROVIDENCE	JEFFERSON	14
LUMEN APTS AT TYSONS	0293 01	0076B	2019	High-Rise	PROVIDENCE	MCLEAN	398

Project Name	Map Reference Number	Year Built	Structure Type	Supervisor District	Planning District	Total Units
MALLARD COURTS	1013 01 0005	1973	Low-Rise	LEE	MOUNT VERNON	180
MARGATE MANOR APTS (PH 1)	0584 01 0052	1965	Low-Rise	PROVIDENCE	FAIRFAX	117
MARGATE MANOR APTS (PH 2)	0584 01 0051	1971	Low-Rise	PROVIDENCE	FAIRFAX	72
MARK AT DULLES STATION APTS	0154 05 0002A	2006	Mid-Rise	DRANESVILLE	UPPER POTOMAC	169
MAYFAIR HOUSE APTS	0504 01 0041	1965	Low-Rise	PROVIDENCE	JEFFERSON	208
MEADOW WOODS APT-NEW	0924 01 0020	1973	Low-Rise	LEE	MOUNT VERNON	231
MEADOW WOODS APT-OLD	0924 01 0019B	1964	Low-Rise	LEE	MOUNT VERNON	481
MERRIFIELD AT DUNN LORING	0492 01 0039	1968	Low-Rise	PROVIDENCE	JEFFERSON	706
MODERA FAIRFAX RIDGE 150 UNITS	0562 01 0018A	2015	Low-Rise	PROVIDENCE	FAIRFAX	150
MODERA FAIRFAX RIDGE 63 UNITS	0562 01 0019	2015	Low-Rise	PROVIDENCE	FAIRFAX	63
MODERA MOSAIC BY MILLCREEK	0493 38040003	2015	Mid-Rise	PROVIDENCE	JEFFERSON	251
MODERA MOSAIC MF BLDG F	0493 38050003	2018	Mid-Rise	PROVIDENCE	JEFFERSON	120
MODERA MOSAIC MF BLDG G	0493 38060002	2018	Mid-Rise	PROVIDENCE	JEFFERSON	101
MONROE PLACE APARTMENTS	0164 23 R	2007	Low-Rise	HUNTER MILL	UPPER POTOMAC	202
MONTICELLO FALLS CHURCH APTS	0503 01 0005B	1964	Low-Rise	MASON	JEFFERSON	794
MORNINGSIDE APTS	0724 01 0011	1968	Low-Rise	MASON	LINCOLNIA	505
MORNINGSIDE TOWERS	0724 01 0011	1969	Low-Rise	MASON	LINCOLNIA	173
MOUNT VERNON SQUARE	0933 01 0030	1966	Low-Rise	MOUNT VERNON	MOUNT VERNON	1,387
MT VERNON APTS	1014 01 0009	1964	Low-Rise	LEE	MOUNT VERNON	184
MUNSON HILL TOWERS	0611 01 0011	1963	High-Rise	MASON	BAILEYS	279
NOUVELLE APARTMENTS	0294 07 0001B	2015	High-Rise	PROVIDENCE	MCLEAN	461
OAK LODGE APTS	1132 01 0069	1900	Low-Rise	MOUNT VERNON	LOWER POTOMAC	13
OAKS OF WOODLAWN	1092 01 0012	1985	Low-Rise	MOUNT VERNON	MOUNT VERNON	175
OAKTON PARK APTS	0474 01 0020	1972	Low-Rise	PROVIDENCE	FAIRFAX	418

Project Name	Map Reference Number		Structure Type	Supervisor District	Planning District	Total Units
OLDE SALEM VILLAGE ONE	0612 01 0122	1948	Low-Rise	MASON	BAILEYS	222
OLDE SALEM VILLAGE ONE	0612 01 0122	1948	Townhouse	MASON	BAILEYS	36
OLDE SALEM VILLAGE TWO	0612 01 0121	1948	Low-Rise	MASON	BAILEYS	190
OVATION APTS/PARK CREST II	0294 07 F1	2014	High-Rise	PROVIDENCE	MCLEAN	300
OVERTURE FAIR RIDGE APTS 62+	0463 01 0014C	2018	Mid-Rise	SULLY	UPPER POTOMAC	200
PARK AVENUE APTS	0104 02 0014D	1964	Low-Rise	DRANESVILLE	UPPER POTOMAC	44
PARK PLACE @ VAN DORN	0812 01 0012D	2002	Low-Rise	LEE	ROSE HILL	285
PARKER AT HUNTINGTON METRO	0831 01 0034D	2015	Mid-Rise	MOUNT VERNON	MOUNT VERNON	361
PARKRIDGE GARDENS	0162 02 0123A	1989	Low-Rise	DRANESVILLE	UPPER POTOMAC	48
PARKRIDGE GARDENS	0162 02 0123	1964	Low-Rise	DRANESVILLE	UPPER POTOMAC	84
PARKRIDGE GARDENS	0162 02 0123	1964	Townhouse	DRANESVILLE	UPPER POTOMAC	12
PARLIAMENT VILLAGE-GARDEN	0711 01 0077	1971	Low-Rise	MASON	ANNANDALE	498
PARLIAMENT VILLAGE-HIGHRISE	0711 01 0077	1971	High-Rise	MASON	ANNANDALE	252
PEACHTREE OF MCLEAN	0401 01 0034	1973	Mid-Rise	DRANESVILLE	MCLEAN	340
PINE SPRINGS GARDENS	0503 1905 A	1954	Low-Rise	PROVIDENCE	JEFFERSON	58
PINE SPRINGS GARDENS	0503 1905 A	1954	Townhouse	PROVIDENCE	JEFFERSON	42
PINEWOOD PLAZA	0584 01 0048	1964	Low-Rise	PROVIDENCE	FAIRFAX	199
POINT AT DUNN LORING APTS PH 3	0491 32 0003	2015	Mid-Rise	PROVIDENCE	JEFFERSON	379
POINT AT DUNN LORING PH 1,2	0491 32 0001	2014	Mid-Rise	PROVIDENCE	JEFFERSON	249
POINT AT HERNDON	0163 03 C4	2004	Low-Rise	HUNTER MILL	UPPER POTOMAC	244
POINT AT RIDGELINE	0163 01 0029D1	2019	Mid-Rise	DRANESVILLE	UPPER POTOMAC	294
POST CORNERS @ TRINITY	0544 01 0003C	1995	Low-Rise	SULLY	BULL RUN	336
POST TYSONS CORNER	0293 22 0001	1989	Low-Rise	PROVIDENCE	MCLEAN	500
PROSPERITY FLATS APTS	0491 13 0013A	2013	High-Rise	PROVIDENCE	JEFFERSON	327

Project Name	Map Reference Numbe		Structure Type	Supervisor District	Planning District	Total Units
PROVIDENCE HALL APTS	0484 01 0012C	1974	Low-Rise	PROVIDENCE	VIENNA	196
RAVENSWORTH TOWERS	0711 09 0004C	1973	High-Rise	MASON	ANNANDALE	219
REGENTS PARK @ METRO	0484 01 0001K2	1997	Low-Rise	PROVIDENCE	VIENNA	352
REGENTS PARK II @ METRO	0484 01 0059	2000	Low-Rise	PROVIDENCE	VIENNA	200
RESERVE AT FAIRFAX CORNER	0562 01 0001C	2001	Low-Rise	BRADDOCK	FAIRFAX	652
RESERVE AT REGENCY PARK	0543 01 0008B	1988	Low-Rise	SULLY	BULL RUN	252
RESERVE AT TYSONS PH 2	0392 01 0013A5	2008	Low-Rise	PROVIDENCE	VIENNA	268
RESERVE AT TYSONS PH1 +PKGAR	0392 01 0013A6	2008	Low-Rise	PROVIDENCE	VIENNA	210
RESTON SIGNATURE APTS	0171 37 0004	2018	High-Rise	HUNTER MILL	UPPER POTOMAC	508
RIDGELEIGH@VANDORN METRO APTS	0814 25 0006A	1995	Low-Rise	LEE	ROSE HILL	360
RIDGEWOOD BY WINDSOR APTS	0562 01 0037E	2010	Low-Rise	BRADDOCK	FAIRFAX	292
RIDGEWOOD II BY WINDSOR	0562 01 0037F	2012	Mid-Rise	BRADDOCK	FAIRFAX	191
RIVERSIDE PARK	0833 01 0101	1971	High-Rise	MOUNT VERNON	MOUNT VERNON	1,222
ROLLING HILLS APTS	1012 01 0008	1967	Low-Rise	LEE	MOUNT VERNON	157
ROSE HILL APTS	0823 01 0040A	1962	Low-Rise	LEE	ROSE HILL	181
ROSE HILL APTS II	0823 01 0040	1964	Low-Rise	LEE	ROSE HILL	264
SARATOGA SQUARE	0982 01 0013A	1986	Low-Rise	MOUNT VERNON	POHICK	100
SEVEN CORNERS APTS	051318 D	1952	Low-Rise	MASON	BAILEYS	284
SHENANDOAH CROSSING APTS	0451 01 0014	1985	Low-Rise	SPRINGFIELD	BULL RUN	640
SKYLINE TOWERS	0623 01 0031	1971	High-Rise	MASON	BAILEYS	939
SKYVIEW APARTMENTS	1013 01 0038	1965	Low-Rise	MOUNT VERNON	MOUNT VERNON	119
SPRING HILL ST - ASCENT APART.	0293 33 C	2014	High-Rise	PROVIDENCE	MCLEAN	404
SPRINGFIELD GARDENS (1951)	0803 01 0003	1951	Low-Rise	LEE	SPRINGFIELD	90
SPRINGFIELD GARDENS (1964)	0803 01 0007	1964	Low-Rise	LEE	SPRINGFIELD	130

Project Name	Map Reference Number	Year Built		Supervisor District	Planning District	Total Units
SPRINGFIELD SQUARE APTS	0802 01 0019B	1968	Low-Rise	BRADDOCK	ANNANDALE	411
SPRINGFIELD STATION APTS	0902 01 0062A	1998	Low-Rise	LEE	SPRINGFIELD	440
SPRINGFIELD STATION APTS	0902 01 0062A	1999	Low-Rise	LEE	SPRINGFIELD	191
ST JOHNS WOODS	0114 01 0012	1990	Low-Rise	HUNTER MILL	UPPER POTOMAC	250
STATION ON SILVER APTS	0154 05 0005A1	2017	Mid-Rise	DRANESVILLE	UPPER POTOMAC	400
STUART WOODS APT II	0171 02 0005D	1975	Low-Rise	DRANESVILLE	UPPER POTOMAC	210
STUART WOODS APTS I	0171 02 0005C	1974	Low-Rise	DRANESVILLE	UPPER POTOMAC	240
SULLIVAN PLACE APTS	0811 01 0007H1	2006	Low-Rise	MASON	LINCOLNIA	498
SUSSEX AT KINGSTOWNE	0914 01 0001B	1991	Low-Rise	LEE	ROSE HILL	424
SUSSEX AT KINGSTOWNE	0914 01 0001N	1989	Low-Rise	LEE	ROSE HILL	132
THE ASHBY	0302 01 0030B	1982	High-Rise	DRANESVILLE	MCLEAN	256
THE BOLDEN AT BORO	0293 37 0003	2019	High-Rise	PROVIDENCE	MCLEAN	133
THE COMMONS 18 TH	0303 28010002	1968	Townhouse	PROVIDENCE	MCLEAN	18
THE COMMONS PH 1 THRU 3	0303 28 0006	1968	Low-Rise	PROVIDENCE	MCLEAN	186
THE EMERSON	0544 15 0012A	2019	Low-Rise	SULLY	BULL RUN	355
THE FINLEY AT FAIRFAX CORNER	0562 01 0069B	2001	Low-Rise	BRADDOCK	FAIRFAX	460
THE GLEN APTS	0501 01 0042A	1978	Low-Rise	PROVIDENCE	JEFFERSON	152
THE JEFFERSON	0513 01 0024	1962	Mid-Rise	MASON	BAILEYS	310
THE JULIAN AT FAIR LAKES	0552 01 0018	2014	Mid-Rise	SPRINGFIELD	BULL RUN	150
THE KINGSTON APARTMENTS	0303 28010001A	2018	High-Rise	PROVIDENCE	MCLEAN	319
THE RISE AT BORO	0293 37 0001	2020	High-Rise	PROVIDENCE	MCLEAN	404
THE SHELBY APARTMENTS	0833 43 A	2014	Low-Rise	LEE	MOUNT VERNON	240
THE SPRINGS @ RESTON	0261 09 0001	1973	Low-Rise	HUNTER MILL	UPPER POTOMAC	362
THE SYCAMORES APTS	0172 01 0011B	1980	Low-Rise	HUNTER MILL	UPPER POTOMAC	185

Project Name	Map Re	ference Number	Year Built	Structure Type	Supervisor District	Planning District	Total Units
THE VY RESTON APARTMENTS	0173 21	0001A	2018	Mid-Rise	HUNTER MILL	UPPER POTOMAC	385
TOWNES @ HERNDON CENTER	0162 02	0315	2001	Townhouse	DRANESVILLE	UPPER POTOMAC	216
TREVORS RUN AT DULLES CENTER	0154 01	0003C	1999	Low-Rise	DRANESVILLE	UPPER POTOMAC	170
TRILLIUM AKA CIRCLE TOWERS	0484 01	0003	1973	High-Rise	PROVIDENCE	VIENNA	546
TRILLIUM AKA CIRCLE TOWERS	0484 01	0003	1973	Townhouse	PROVIDENCE	VIENNA	59
TYSONS GLEN GARDEN APTS	0394 01	0184A	1966	Low-Rise	PROVIDENCE	JEFFERSON	246
TYSONS GLEN RENTAL TH	0394 01	0184A	1966	Townhouse	PROVIDENCE	JEFFERSON	97
TYSONS VIEW	0403 01	0003	1966	Low-Rise	PROVIDENCE	JEFFERSON	312
VAN METRE DULLES GLEN	0161 02	0016B	1972	Low-Rise	DRANESVILLE	UPPER POTOMAC	180
VANTAGE AT MERRIFIELD TOWN CENTER CONDO	0494 17		2007	Mid-Rise	PROVIDENCE	JEFFERSON	270
VIENNA PARK NORTH	0491 02	0006	1963	Low-Rise	HUNTER MILL	VIENNA	126
VIENNA PARK SOUTH	0491 02	0007	1963	Low-Rise	HUNTER MILL	VIENNA	174
VILLAGE APTS	1091 01	0031	1957	Low-Rise	MOUNT VERNON	LOWER POTOMAC	12
VISTA GARDENS APTS	0612 14	0009	1949	Low-Rise	MASON	BAILEYS	296
VISTA LAUREL HIGHLANDS	1072 12	G	2011	Low-Rise	MOUNT VERNON	LOWER POTOMAC	289
VISTA LAUREL HIGHLANDS TH	1072 12		2012	Townhouse	MOUNT VERNON	LOWER POTOMAC	11
VISTAS OF ANNANDALE	0702 01	0023	1973	Low-Rise	BRADDOCK	ANNANDALE	317
VISTAS OF ANNANDALE	0702 01	0023	1973	Townhouse	BRADDOCK	ANNANDALE	36
VISTAS OF ANNANDALE	0702 01	0026	1976	Low-Rise	BRADDOCK	ANNANDALE	304
VISTAS OF ANNANDALE	0702 01	0026	1977	Low-Rise	BRADDOCK	ANNANDALE	408
VITA, KETTLER APT (PH 1)	0294 01	0035D	2015	High-Rise	PROVIDENCE	MCLEAN	429
WASHINGTON AVE APTS	1014 081	0003	1962	Low-Rise	MOUNT VERNON	MOUNT VERNON	23
WASHINGTON SQUARE APTS	1013 090	02 A	1968	Low-Rise	MOUNT VERNON	MOUNT VERNON	219
WEST SPRINGFIELD TERRACE	0793 05	0007A	1978	Low-Rise	SPRINGFIELD	POHICK	244

Project Name	Map Reference Nu		Structure Type	Supervisor District	Planning District	Total Units
WESTERLY AT WORLDGATE	0163 02 0002B	1995	Low-Rise	DRANESVILLE	UPPER POTOMAC	320
WESTFIELD VILLAGE APTS	0443 07 H1	1988	Low-Rise	SULLY	BULL RUN	229
WHEELHOUSE APTS AT FAIR OAKS	0463 01 0036C	1987	Low-Rise	SPRINGFIELD	FAIRFAX	491
WINDSOR AT FAIRLAKES	0454 01 0032	1988	Low-Rise	SPRINGFIELD	BULL RUN	250
WINTERTHUR APTS	0261 09 0002	1973	Low-Rise	HUNTER MILL	UPPER POTOMAC	299
WOODLAND PARK PHASE I	0163 01 0025D1	2001	Low-Rise	HUNTER MILL	UPPER POTOMAC	281
WOODLAND PARK PHASE I	0163 01 0025D1	2001	Townhouse	HUNTER MILL	UPPER POTOMAC	92
WOODLAND PARK PHASE II	0163 01 0025D3	2003	Low-Rise	HUNTER MILL	UPPER POTOMAC	212
WOODLAND PARK PHASE II	0163 01 0025D3	2003	Townhouse	HUNTER MILL	UPPER POTOMAC	57
WOODLAND PARK PHASE III	0163 01 0025D2	2011	Low-Rise	HUNTER MILL	UPPER POTOMAC	102
WOODLAND PARK PHASE III	0163 01 0025D2	2011	Townhouse	HUNTER MILL	UPPER POTOMAC	9
WOODLAWN GARDEN APTS	1013 01 0008	1963	Low-Rise	LEE	MOUNT VERNON	240
WOODLEY ARMS APTS	0831 20 0001B	1963	Low-Rise	MOUNT VERNON	MOUNT VERNON	42
WOODS OF FAIRFAX I	1083 01 0006	1979	Low-Rise	MOUNT VERNON	LOWER POTOMAC	312
WOODS OF FAIRFAX II	1083 01 0001A	1985	Low-Rise	MOUNT VERNON	LOWER POTOMAC	296
WOODSIDE APTS	1083 01 0015	1987	Low-Rise	MOUNT VERNON	LOWER POTOMAC	252
WOODWAY @ TRINITY CENTRE	0544 01 0001B	1997	Low-Rise	SULLY	BULL RUN	504
						72,277

Source: Fairfax County Department of Management and Budget, 2020

Note: Some rental complexes are comprised of multiple land parcels and have more than one map reference number. The map reference number shown in this table may or may not refer to the primary parcel associated with the rental complex.

Project Name	Map Reference Number	Year Built	Structure Type	Supervisor District	Planning District	Total Units
ATRIUM APTS-FCRHA	0924 01 0026	1976	Low-Rise	LEE	MOUNT VERNON	37
AUDUBON APTS-FCRHA	1012 01 0014A	1971	Low-Rise	LEE	MOUNT VERNON	46
BARROS CI TH-FCRHA	0543 12 N	1983	Townhouse	SULLY	BULL RUN	44
BRIARCLIFF II THS-FCRHA	0393 01 0089	1985	Townhouse	PROVIDENCE	VIENNA	20
BRIARCLIFF RENTAL TOWNHOUSES	0392 01 0030E	1981	Townhouse	PROVIDENCE	VIENNA	30
BURKE LAKE GARDENS	0881 01 0011	1984	Low-Rise	SPRINGFIELD	POHICK	100
CAROUSEL COURT APTS	0614 17 B	1962	Low-Rise	MASON	BAILEYS	90
CASTELLANI MEADOWS THS-FCRHA	0544 01 0073C	1999	Townhouse	SULLY	BULL RUN	24
CEDAR RIDGE APTS-FCRHA	0181 04 0013	1970	Low-Rise	HUNTER MILL	UPPER POTOMAC	198
CHANTILLY MEWS THS	0344 07 0002A	1982	Townhouse	SULLY	BULL RUN	50
COAN POND (UNITS IN OFF BLDG)	0473 01 0059B	1984	Low-Rise	PROVIDENCE	FAIRFAX	19
COPPERMINE PL-PH I - ACCESSIB	0163 01 0035H2	2005	Low-Rise	HUNTER MILL	UPPER POTOMAC	22
COPPERMINE PLACE-PHASE II	0163 01 0035H1	2005	Low-Rise	HUNTER MILL	UPPER POTOMAC	66
COPPERMINE RUN	0163 01 0037A	1996	Low-Rise	HUNTER MILL	UPPER POTOMAC	152
COPPERMINE RUN	0163 01 0037B	1997	Low-Rise	HUNTER MILL	UPPER POTOMAC	136
CORALAIN APTS	0503 01 0003	1963	Low-Rise	MASON	JEFFERSON	106
CREEKSIDE VILLAGE	1012 20	1976	Low-Rise	LEE	MOUNT VERNON	319
CRESCENT APTS	0172 14010002G	1967	Low-Rise	HUNTER MILL	UPPER POTOMAC	181
CREVENNA OAK TH-FCRHA LAND LEA	0771 01 0005C	1979	Townhouse	BRADDOCK	POHICK	50
DULLES TOWN CENTER PH 1	0154 01 0003D	1996	Low-Rise	DRANESVILLE	UPPER POTOMAC	144
DULLES TOWN CENTER PH II	0154 01 0003B	1997	Low-Rise	DRANESVILLE	UPPER POTOMAC	128
EAST FALLS AKA FIELDS WESTOVER	0513 18 B	1952	Low-Rise	MASON	BAILEYS	305
EDSALL STATION APTS	0724 01 0031	1981	Low-Rise	MASON	LINCOLNIA	135
ELMWOOD HOUSE	0514 01 0003A	1995	Mid-Rise	MASON	BAILEYS	50

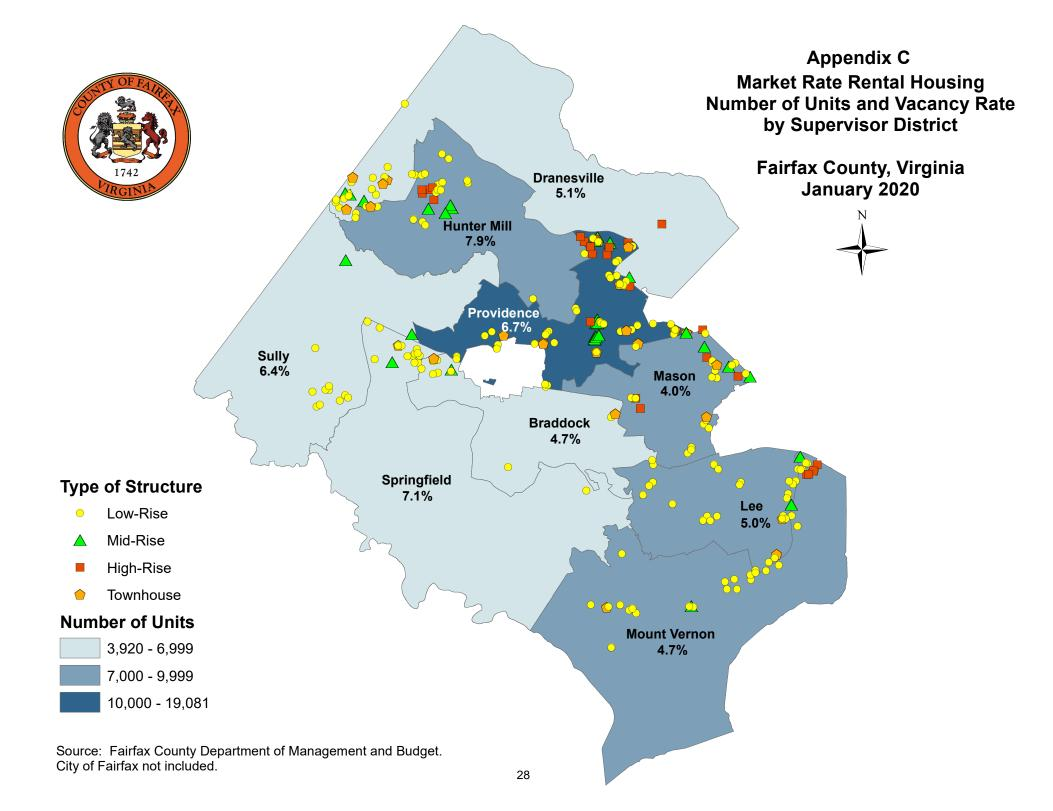
Project Name	Map Reference Number		Structure Type	Supervisor District	Planning District	Total Units
EVERGREEN HOUSE APTS	0604 01 0021	1977	Mid-Rise	MASON	ANNANDALE	246
FIELDS AT LORTON STATION	1074 01 0017B2	2000	Low-Rise	MOUNT VERNON	LOWER POTOMAC	248
FOREST GLEN PHASE II	0443 07 E	1997	Low-Rise	SULLY	BULL RUN	119
GRANDVIEW APTS B 1-5	0621 01 0008A	1962	Low-Rise	MASON	BAILEYS	266
GREEN HILL RENTAL THS	0991 01 0002B	1980	Townhouse	MOUNT VERNON	SPRINGFIELD	100
GREENWOOD APTS-FCRHA	0513 18 J	1952	Low-Rise	MASON	BAILEYS	138
GUM SPRINGS GLEN APTS	1012 23 0004	2003	Low-Rise	MOUNT VERNON	MOUNT VERNON	60
HARBOR HOUSE	0104 02 0014G1	1998	Low-Rise	DRANESVILLE	UPPER POTOMAC	60
HERNDON HARBOR PHASE II	0104 35 0002	1998	Low-Rise	DRANESVILLE	UPPER POTOMAC	60
HOPKINS GLEN-TAX-EXEMPT	0501 01 0018	1969	Low-Rise	PROVIDENCE	JEFFERSON	25
HOPKINS GLEN-TAXABLE 11 UNITS	0501 01 0017	1969	Low-Rise	PROVIDENCE	JEFFERSON	11
HOPKINS GLEN-TAXABLE 55 UNITS	0501 01 0019	1969	Low-Rise	PROVIDENCE	JEFFERSON	55
HUNTERS WOODS FELLOWSHIP HOUSE	0261 07 0003B	1980	High-Rise	HUNTER MILL	UPPER POTOMAC	224
HUNTING CREEK RENTAL THS	1012 12 0018	1982	Townhouse	MOUNT VERNON	MOUNT VERNON	35
HUNTINGTON GARDENS	0833 0207 A	1950	Low-Rise	LEE	MOUNT VERNON	113
ISLAND WALK TOWNHOUSES	0172 15 0041	1977	Townhouse	HUNTER MILL	UPPER POTOMAC	102
KENDRICK COURT-SENIOR APTS 62+	0163 01 0038D	1999	Low-Rise	HUNTER MILL	UPPER POTOMAC	139
KINGSLEY PARK THS-FCRHA	0503 12 0002	1949	Townhouse	PROVIDENCE	JEFFERSON	108
LAFAYETTE APTS	0924 01 0013	1966	Low-Rise	LEE	MOUNT VERNON	340
LEE OVERLOOK APTS	0642 01 0005B	1994	Low-Rise	SULLY	BULL RUN	196
LINDSAY HILL SENIOR APTS	1071 07 B	1910	Low-Rise	MOUNT VERNON	LOWER POTOMAC	55
LITTLE RVR GL I & ADULT DAYCAR	0584 01 0041A	1990	Low-Rise	BRADDOCK	ANNANDALE	120
LOCKWOOD HOUSE	0514 01 0003B	1986	Low-Rise	MASON	BAILEYS	100
MADISON RIDGE-98 RENTAL UNITS	0642 01 0038	1987	Low-Rise	SULLY	BULL RUN	98

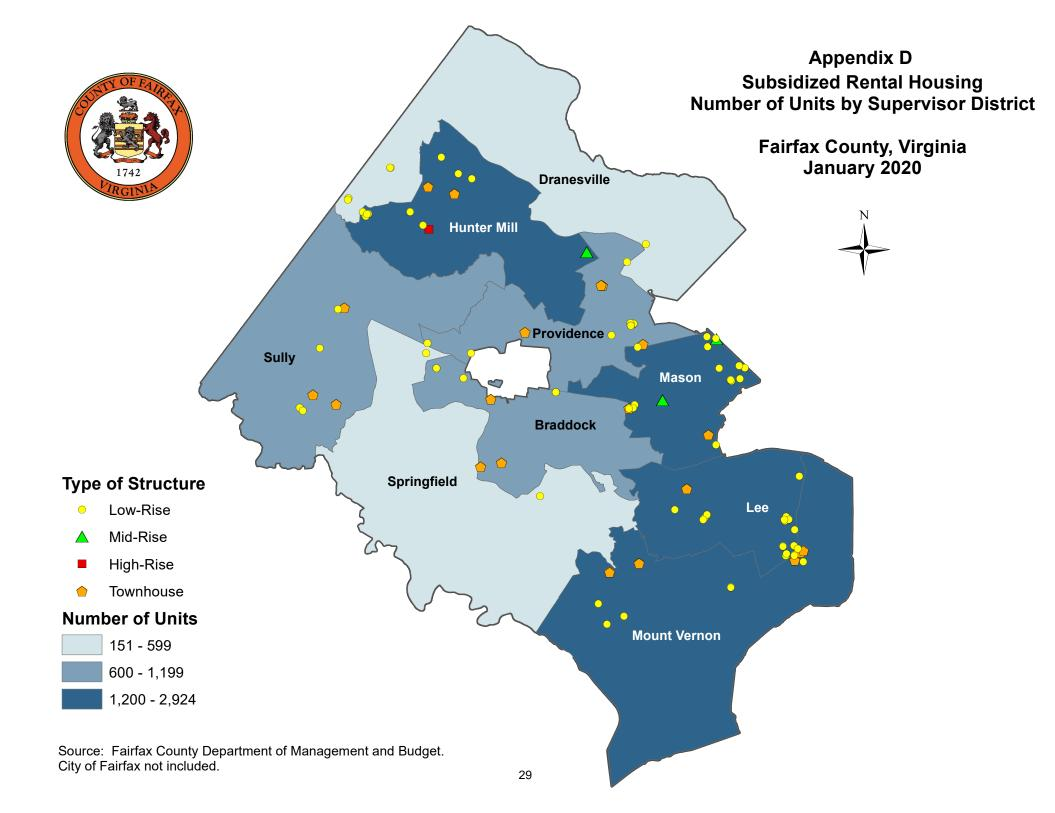
Project Name	Map Reference Number		Structure Type	Supervisor District	Planning District	Total Units
MANCHESTER LAKES-PH I	0913 18 0006	1999	Low-Rise	LEE	ROSE HILL	136
MANCHESTER LAKES-PH II	0913 18 0007	2001	Low-Rise	LEE	ROSE HILL	116
MORRIS GLEN-FCRHA	0911 12 J	1995	Low-Rise	LEE	ROSE HILL	60
MT VERNON GARDEN APT	0924 01 0069A	1962	Low-Rise	LEE	MOUNT VERNON	34
MT VERNON HOUSE IND LIVING	1023 01 0046C	1983	Low-Rise	MOUNT VERNON	MOUNT VERNON	130
MURRAYGATE VILLAGE-FCRHA	1012 06 0507A	1971	Low-Rise	LEE	MOUNT VERNON	200
OAK CREEK RENTAL THS	0481 22 0001	1981	Townhouse	PROVIDENCE	FAIRFAX	46
OAK VIEW GARDENS APTS SEC.1	0614 01 0091A	1964	Low-Rise	MASON	BAILEYS	166
OAK VIEW GARDENS APTS SEC.2	0614 01 0091	1964	Low-Rise	MASON	BAILEYS	161
OLD MILL GARDENS-FCRHA	1092 01 0005A	1995	Low-Rise	MOUNT VERNON	MOUNT VERNON	48
OLLEY GLEN IND LIVTAXABLE	0584 01 0047L	2010	Low-Rise	BRADDOCK	ANNANDALE	90
PARK RENTAL TH-FCRHA	0804 01 0030	1980	Townhouse	LEE	SPRINGFIELD	24
PARKWOOD APARTMENTS	0612 14 0001	1949	Low-Rise	MASON	BAILEYS	221
PENDERBROOK APTS II-FCRHA	0463 01 0071D	1988	Low-Rise	PROVIDENCE	FAIRFAX	48
RAGAN OAKS-FCRHA	0463 01 0043B	1994	Low-Rise	SPRINGFIELD	FAIRFAX	51
RESIDENCES AT MONDLOCH	0924 01 0011	2000	Low-Rise	LEE	MOUNT VERNON	20
RESIDENCES AT THE GOVT CTR (A)	0561 15 0014L	2015	Low-Rise	BRADDOCK	FAIRFAX	150
RESIDENCES AT THE GOVT CTR (B)	0561 15 0014L1	2015	Low-Rise	BRADDOCK	FAIRFAX	120
RESTON TH-FCRHA	0171 01 0003E	1989	Townhouse	HUNTER MILL	UPPER POTOMAC	30
ROBINSON SQ TH-FCRHA (FUT MF)	0573 01 0011A	1982	Townhouse	BRADDOCK	FAIRFAX	46
ROSEDALE MANOR-FCRHA	0612 01 0085	1961	Low-Rise	MASON	BAILEYS	96
SANGER PLACE	1074 01 0085A	1999	Low-Rise	MOUNT VERNON	LOWER POTOMAC	182
SPRING GARDENS APT	1012 01 0045	1967	Low-Rise	MOUNT VERNON	MOUNT VERNON	209
SPRINGFIELD CROSSING	0902 01 0056B	2001	Low-Rise	LEE	SPRINGFIELD	347

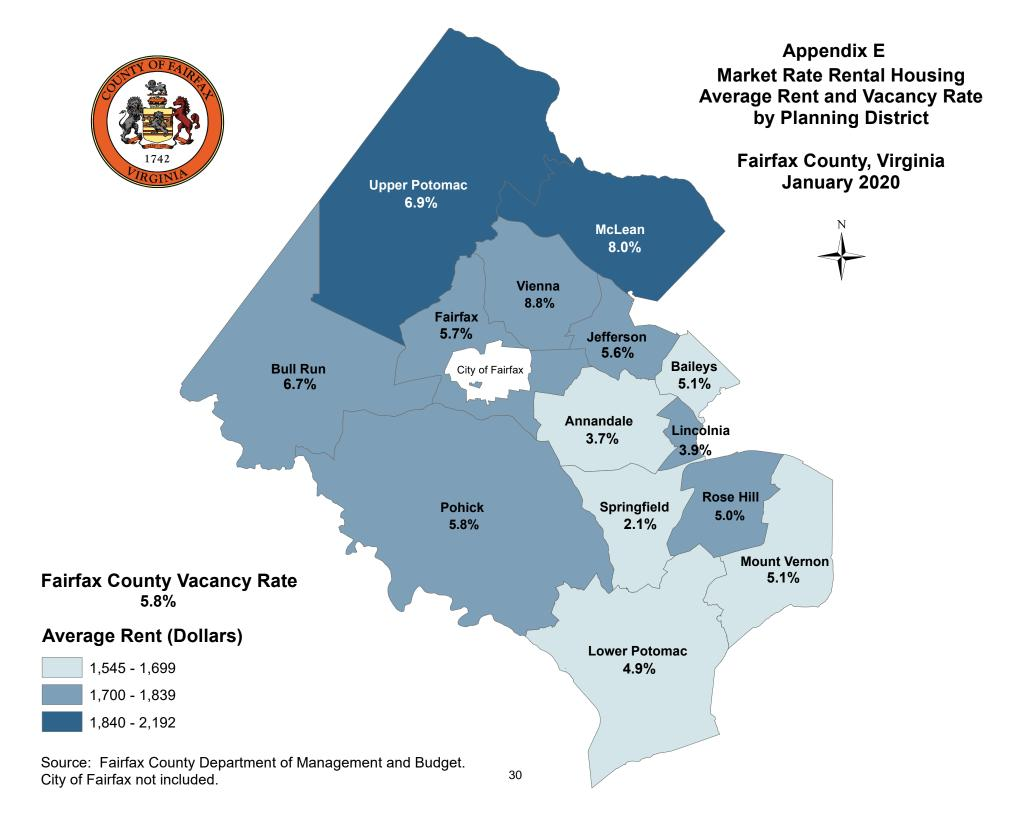
Project Name	Map Reference Number	Year Built	Structure Type	Supervisor District	Planning District	Total Units
STONEGATE VILLAGE-FCRHA	0261 08 0002	1972	Low-Rise	HUNTER MILL	UPPER POTOMAC	234
STONY BROOK APARTMENTS	1012 01 0019	1973	Low-Rise	LEE	MOUNT VERNON	204
STRAWBRIDGE SQ THS	0723 01 0040	1980	Townhouse	MASON	LINCOLNIA	128
SUMMIT OAK TH-FCRHA	0772 01 0044A	1981	Townhouse	BRADDOCK	POHICK	50
TAVENNER LANE APTS-FCRHA	0924 01 0022	1996	Low-Rise	LEE	MOUNT VERNON	24
THE APARTMENTS AT NORTH POINT	0114 12 0004B2	1998	Low-Rise	HUNTER MILL	UPPER POTOMAC	48
THE FALLSTEAD LEASEHOLD 62+	0303 01 0042L	2018	Low-Rise	DRANESVILLE	MCLEAN	82
THE FIELDS AT MERRIFIELD	0494 01 0044D	1997	Low-Rise	PROVIDENCE	JEFFERSON	124
TYSONS LANDING	0392 01 0071	1981	Low-Rise	PROVIDENCE	MCLEAN	40
TYSONS TOWERS AGE RESTR 62+	0293 01 0016	1976	Mid-Rise	HUNTER MILL	VIENNA	274
WEDGEWOOD EAST APTS	0711 01 0072B	1967	Low-Rise	MASON	ANNANDALE	159
WEDGEWOOD MANOR	0711 01 0072A	1963	Low-Rise	MASON	ANNANDALE	133
WEDGEWOOD WEST	0702 01 0008	1967	Low-Rise	MASON	ANNANDALE	409
WEDGEWOOD WEST	0702 01 0008	1967	Townhouse	MASON	ANNANDALE	15
WESLEY AGAPE HOUSE	0562 01 0051A	1999	Low-Rise	BRADDOCK	FAIRFAX	12
WEST GLADE APTS-FCRHA	0164 05 0004	1974	Low-Rise	HUNTER MILL	UPPER POTOMAC	74
WESTFORD 1 THS-FCRHA	1021 01 0001B	1984	Townhouse	MOUNT VERNON	MOUNT VERNON	24
WESTFORD 2 THS-FCRHA	1021 01 0055A	1984	Townhouse	MOUNT VERNON	MOUNT VERNON	22
WESTFORD 3 THS-FCRHA	1021 01 0062A	1984	Townhouse	MOUNT VERNON	MOUNT VERNON	59
WESTGATE APTS LP	0344 06 0075	2001	Low-Rise	SULLY	BULL RUN	360
WESTMINISTER OAKS TH	0984 01 0001A	1982	Townhouse	MOUNT VERNON	POHICK	50
WEXFORD MANOR APTS A 38 UNITS	0501 30 0001	1970	Low-Rise	PROVIDENCE	JEFFERSON	38
WEXFORD MANOR APTS B 36 UNITS	0501 30 0002	1970	Low-Rise	PROVIDENCE	JEFFERSON	36
						10,800

Source: Fairfax County Department of Management and Budget, 2020

Note: Some rental complexes are comprised of multiple land parcels and have more than one map reference number. The map reference number shown in this table may or may not refer to the primary parcel associated with the rental complex.









A Fairfax County, Va., publication



Fairfax County is committed to nondiscrimination in all county programs, services and activities. To request reasonable accommodations or to receive this information in an alternate format, call (703) 324-4600, TTY 711. https://www.fairfaxcounty.gov/demographics/