

#### FAIRFAX COUNTY PARK AUTHORITY

#### M E M O R A N D U M

**TO:** Chairman and Members

Park Authority Board

Chairman and Members

**Environmental Quality Advisory Council** 

**FROM:** Kirk W. Kincannon, Executive Director

**DATE:** July 3, 2019

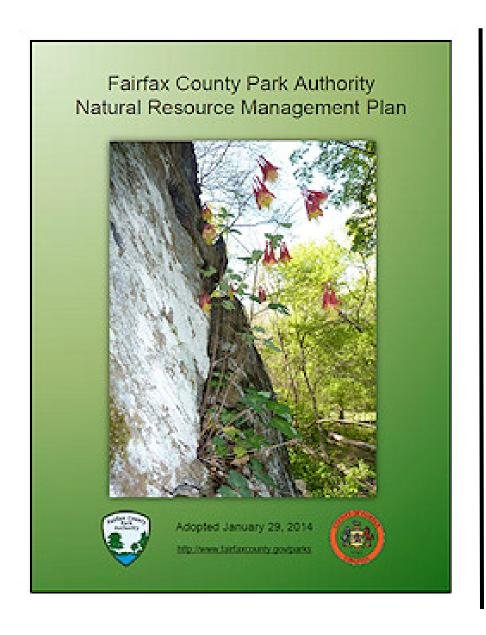
#### Agenda

Joint Meeting Fairfax County Park Authority Board and

Environmental Quality Advisory Council Wednesday, July 10, 2019 – 6 p.m. Rooms 106/107 – Herrity Building FCPA Chairman: William G. Bouie EQAC Chairman: Stella Koch

- 1. Natural Resource Management Plan
- 2. Deer Management Plan





Natural Resource
Management Plan –
FY 2019
Accomplishments and
FY 2020 Implementation
Plan

Park Authority Board/EQAC Joint Meeting July 10, 2019

#### FY2019 Activities Accomplished

Continued to populate geodatabase model

Continued to implement ecological restoration projects

Completed Natural
Resources Management
Plan for Huntley Meadows
and started West Area

Finalized invasive vegetation management contract renewal

Started development of agency-wide list of potential mitigation sites

Conducted 5-year NRMP review

#### **Inventory and Planning**

3,302 acres surveyed for invasive species

14 parks assessed for deer browse impacts and estimate deer densities at 22 parks

322 invasive treatment plans prepared and 118 completed





"Knowing what we have"

#### **Inventory and Planning**


1,777 acres of natural vegetation communities classified and mapped

9 Resource ProtectionZones designated


Continued surveying for selected rare, threatened, and endangered species

Huntley Meadows and West Area NRMPs





"Knowing what we have"



#### **Protecting Natural Capital**

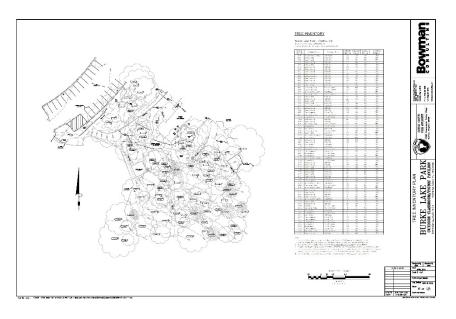
196 development plans reviewed

45 park project teams served

3 encroachments where technical assistance was provided

60 easement actions where technical assistance was provided

"Do no harm"





#### **Protecting Natural Capital**

25 DPWES projects where technical assistance was provided

8 land acquisition reviews conducted

40 permit requests reviewed for restricted natural area activities

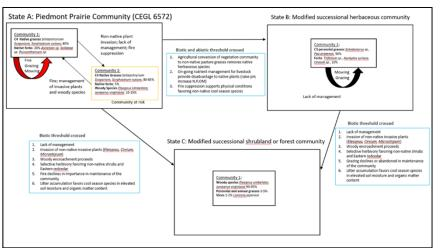
"Do no harm"

## Managing Wild Populations and Restoring Ecosystems

782 acres treated for invasive, non-native vegetation

781 white-tailed deer harvested from 94 parks

106 Canada goose nests oiled at lake front parks, golf courses, and other parks





"Helping our land heal"

## Managing Wild Populations and Restoring Ecosystems

82 acres of prescribed fire implemented

9 ecosystem restoration projects in progress:
Old Colchester Park
Riverbend Park
Fitzhugh Park
Elklick Preserve
Laurel Hill Park
Ellanor C. Lawrence Park
Huntley Meadows Park





"Helping our land heal"





### Fostering Stewardship and **Expanding Natural Capital**

6,539 volunteer hours removing non-native, invasive vegetation

42,732 FCPD volunteer hours harvesting white-tailed deer

602 (estimated) customer inquiries addressed

"Spreading the word"





### Fostering Stewardship and **Expanding Natural Capital**

20 partnerships fostered with federal, state, regional, private, non-profit, and county organizations

Stakeholder Advisory Committee for state's Wildlife Viewing Plan

DCR-NH Memorandum of Understanding

"Spreading the word"

#### FY2020 Planned Activities

Continue to populate geodatabase model

Continue to implement ecological restoration projects

Continue Natural Resources
Management Plan for West
Area

Complete agency-wide list of potential mitigation sites

Start implementation of Huntley Meadows Natural Area Preserve

Start long-term bird banding study at Huntley Meadows

#### FY2020 Planned Funding Strategy

General Fund

**Bond Fund** 

Vulcan Fund

Environmental Improvement Program

Telecom Fund

Partnerships and Shared Resources

#### **Acknowledgements**





- · Park Authority Board
- Environmental Quality Advisory Council
- Fairfax County Police Department
- Virginia Departments of Forestry, Game and Inland Fisheries, and Conservation and Recreation
- Northern Virginia Soil and Water Conservation District
- Earth Sangha
- Fairfax Releaf
- Fairfax County Departments of Public Works and Environmental Services, Health, Planning and Zoning, and Fire and Rescue
- Fairfax County Park Foundation
- Friends Groups
- Volunteers and Citizen Stewards
- Northern Virginia Audubon Society
- Fairfax County Tree Commission
- Forts Belvoir and AP Hill
- Quantico Marine Corps Base
- Patrick Whitehouse

# FAIRFAX COUNTY DEER MANAGEMENT

#### FY 2020 Program Update

Park Authority Board/EQAC Joint Meeting July 10, 2019

Kristen Sinclair, Ecologist III
Resource Management Division
Fairfax County Park Authority





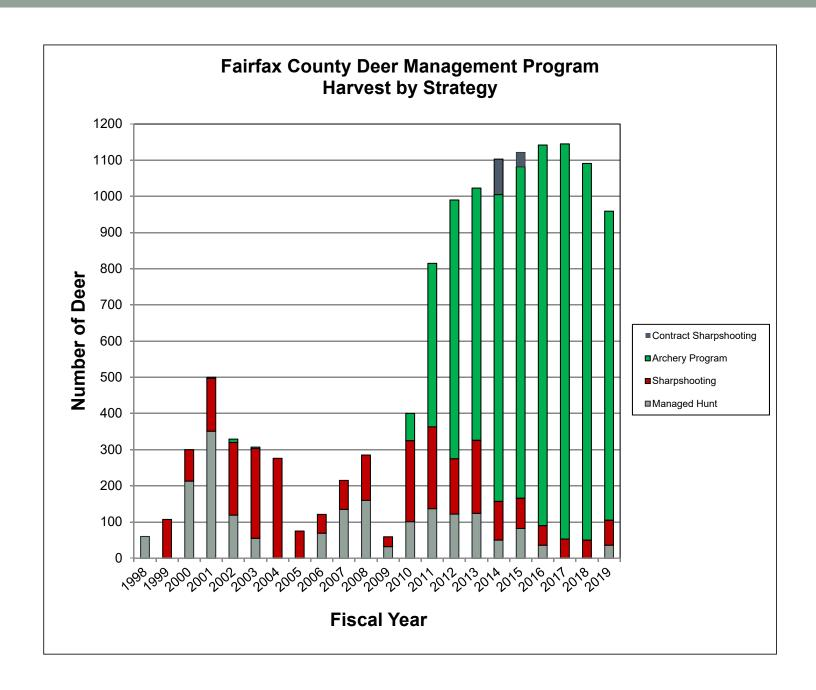
#### DEER MANAGEMENT PROGRAM

- Approved by the Fairfax County Board of Supervisors in 1998
- Implemented by the Fairfax County Police Department in collaboration with the Fairfax County Park Authority and Northern Virginia Regional Park Authority
- Safety Concerns
- Health Concerns
- Ecological Damage









## Archery Program Comparison (2015-2019)

	2015	2016	2017	2018	2019
Total Volunteers	568	594	627	588	<mark>578</mark>
Total Volunteer Hours	31,329	37,071	44,881	43,688	42,735
Average Hours Per Volunteer	55	62	71	74	<mark>74</mark>
Deer Harvested	916	1,052	1,092	1,041	854
% Female Deer Harvested	75.2%	70.5%	65.3%	65.2%	68%
Average Hours Per Deer	34	29	41	38	45
Total Archery Clusters	24	22	18	18	18
Total Parks	56	81	97	98	99
Total Acres	13,680	16,084	19,125	19,359	19,385
Deer per sq. mile harvest	43	42	37	34	28

### FY19 Program Summary

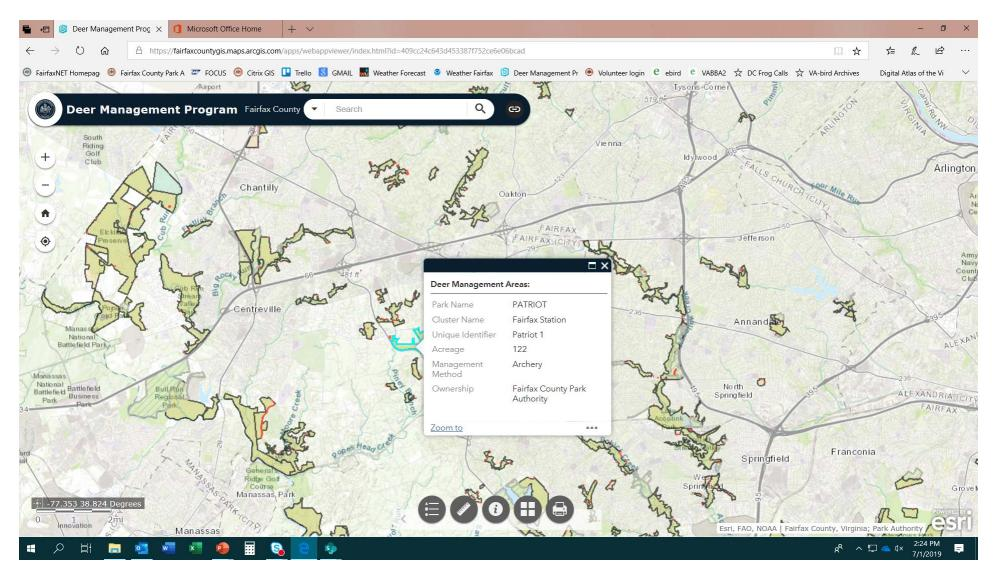
		Percent Total
Harvest Method	Harvest	Harvest
Archery	854	<mark>89.05%</mark>
Managed Hunt	36	3.75%
Sharpshooting	69	7.19%
FY19 Total Program Harvest	959	100.00%

			Antlered	Antlerless
Sex Ratio Percentage	Doe	BBa	Buck	Buck
Archery	68.03%	8.90%	21.90%	1.17%
Managed Hunt	41.67%	19.44%	38.89%	0.00%
Sharpshooting	47.83%	28.99%	14.49%	8.70%
Sex Ratio Percentage (Total Harvests)	65.59%	10.74%	22.00%	1.67%

#### ARCHERY PROGRAM

- Operated on public lands: Approximately 100 parks and county properties in the program (>80% of county parkland)
- Upcoming FY 2020 Program Dates:
   September 7, 2019 February 22, 2020
- Hunting is allowed Monday through Saturday (no Sunday hunting)
- Legal hunting hours: 30 minutes prior to sunrise and extending until 30 minutes past sunset
- Parks remain fully open to the public
- · Zero safety incidents since program's inception

### Deer Management Program Map



## FY20 Deer Management Program Public Information Meetings

1. Date: August 8, 2019

Time: 7:00 p.m. to 8:00 p.m.

Fairfax County Government Center

12000 Government Center Pkwy. Fairfax, VA 22035

2. Date: August 13, 2019

Time: 7:00 p.m. to 8:00 p.m.

North County Government Center

1801 Cameron Glen Dr., Reston VA 20190

3. Date: August 22, 2019

Time: 7:00 p.m. to 8:00 p.m.

Mount Vernon Governmental Center

2511 Parkers Lane Alexandria, VA 22306

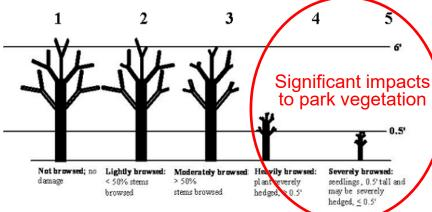
#### **ECOLOGICAL IMPACTS**

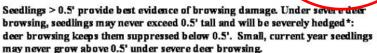
- Consumption of seedlings and saplings hinders forest regeneration
- 2. Forest structure impaired, understory layers removed and overstory simplified
- 3. Forest composition changed for decades
- 4. Loss of Ecosystem Services (clean water, clean air)
- 5. Loss of biodiversity



#### **Browse Impact Surveys**







\* Severely hedged = seedling browsed repeatedly over years; all stems short, thick, with "bonsai" appearance.









#### Deer Density Camera Surveys

- Standardized approach based on Jacobson et al. (1997) using infrared-triggered cameras to estimate deer at a bait station.
- Restrictions on time of year that <u>baited</u> camera surveys can be conducted.
  - Should be conducted post-fawning season but prior to antler drop (May to January)
  - State regulations prohibit feeding deer after Sept 1. and through the end of the hunting season (April in Fairfax County).
- Allows consistency in sampling and comparison among parks over time to establish trends.
  - Does not represent a complete census or exact number of deer.
  - Not used to set harvest limits in individual parks.

#### Deer Density Camera Surveys







Jacobson, H.A., J.C. Kroll, R.W. Browning, B.H. Koerth, and M.H. Conway. 1997. Infrared-triggered cameras for censusing white-tailed deer. Wildlife Society Bulletin 1997, 25(2):547-556.

Active Survey Period: August 17-30, 2016				
Total # Photographs	325			
Individual Branch-Antlered Bucks	10			
Branch-Antlered Buck	226			
Occurrences				
Spike Occurrences	58			
Total Antlered Buck Occurrences	284			
Doe Occurrences	146			
Fawn Occurrences	47			
Doe to Buck Ratio	0.514			
Spike to Buck Ratio	0.257			
Fawn to Buck Ratio	0.165			
Fawn to Doe Ratio	0.322			
Buck Population Estimate	12.566			
Doe Population Estimate	6.460			
Fawn Population Estimate	2.080			
Total Population Estimate	21.106			
Estimated Deer per Square Mile	153.50			

#### Deer Management Data Collection

#### 1. Browse Impact Surveys: 523 permanent plots established

2016: 148 plots in 14 parks

2017: 186 plots in 24 parks

2018: 140 plots in 14 parks (majority were repeats)

2019: 114 plots in 14 parks (all repeats)

#### 2. Deer Density Estimates:

2016: 25 parks surveyed

2017: 21 parks surveyed

2018: 17 parks surveyed

2019: 21 parks are planned to be surveyed

#### **CWD** Update

- During the past hunting season, the VDGIF received 1,600 samples submitted by participating taxidermists and also tested over 1,550 deer harvested from Frederick, Clarke, Warren and Shenandoah counties.
- As of April 2019, a total of 68 deer have tested positive in Virginia since 2009.
- In April 2019, VDGIF confirmed CWD in a male deer legally harvested in Culpeper County in November 2018.
- This deer was harvested more than 40 miles from the nearest CWD-positive deer in Frederick or Shenandoah counties.
- VDGIF is determining next steps
- A new Disease Management Area (DMA) will include Culpeper, Madison and Orange Counties.
- New hunting regulations: https://www.dgif.virginia.gov/hunting/regulations/new/

