



Richmond Highway Bus Rapid Transit

BRT Executive Committee

January 17, 2023

DRAFT – FOR DISCUSSION ONLY





The Richmond Highway BRT project is funded in part by the Northern Virginia Transportation Authority.





Agenda

- Project Status
 - Design Progress
 - Third Party Coordination
 - Right-of-Way Acquisition
- FTA Coordination
 - Risk-Adjusted Cost Estimate & Schedule
 - Request for Rating
- Station Re-Naming
- Community Charm
- 12-Month Outlook











County of Fairfax, Virginia

Project Status







Civil Design Progress

- Advancing towards 80% plan submittal
- Refining easement & right-of-way lines
- Stormwater management & landscaping
- Retaining walls
- Construction phasing & maintenance of traffic
- Utility design coordination

Stand of the second sec

Sample retaining wall progress drawing



Refined King's Highway intersection

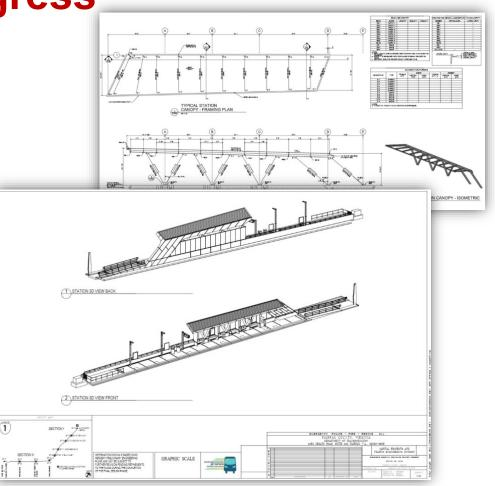






Station Design Progress

- Advancing towards 80% submission
- Current focus includes:
 - Materials selection & Buy America compliance
 - Furnishings
 - Structural framing
 - Electrical & communications equipment
 - Pedestrian access
 - Safety & security
- Details can be shared with Executive Committee at future meeting











Right-of-Way Acquisition



 Demolition of Alexandria Motel complete; preparing for June 2023 demolition of residential structure on Collard Street







County of Fairfax, Virginia

FTA Coordination







FTA Coordination

- Project accepted into "Project Development" stage in March 2020; entry into "Engineering" phase expected Q1 2023
 - ➔ FTA contribution is set at entry to Engineering
- Approval to enter Engineering includes detailed review of:
 - Scope
 - Schedule
 - Costs
- Monthly meetings with FTA staff; weekly meetings with oversight consultant



Federal Transit Administration







FTA Risk Assessment

- Risk assessment required for projects seeking FTA New Starts funding
- BRT risk assessment workshop conducted in Summer 2022
- Top risks featured by FTA
 - 1. Local labor availability
 - 2. Verizon / Dominion relocation delays
 - 3. Buy America compliance (electrical equipment, communications devices, station canopy cladding)
 - 4. VDOT project completion
 - 5. Stormwater management design approval







Outcome of Risk Assessment

- FTA's oversight consultant ("PMOC") prepared quantitative risk assessment recommending additional cost & schedule contingency
- PMOC's estimate generally consistent with FCDOT's; difference is level of contingency
- FCDOT reviewed FTA/PMOC analysis & concurs with recommendation

	Unadjusted	Risk Adjusted
Cost (\$YOE)	\$795M	\$937M
Contingency	23%	35%
Revenue Service Date	December 2030	July 2031

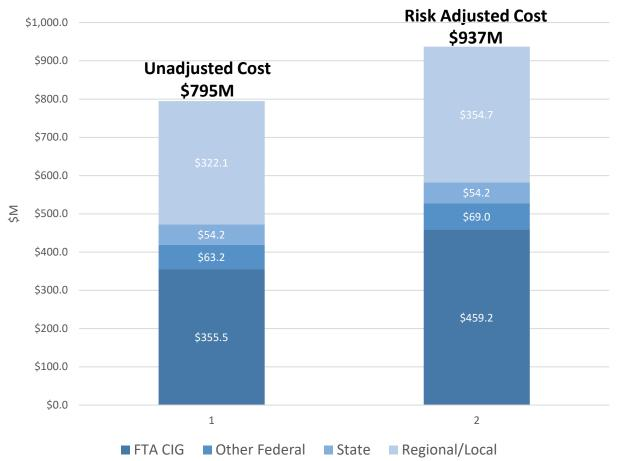








Funding Source Comparison



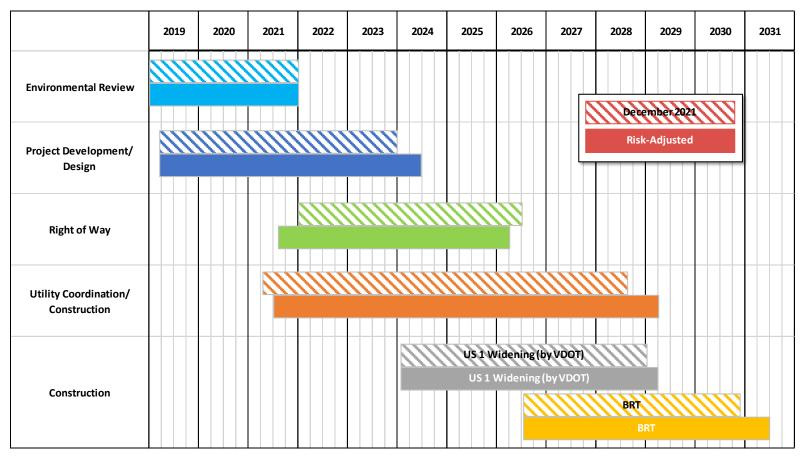
Cost increase funded primarily with FTA funds







Schedule Comparison









Considerations

- Risk-adjusted cost is the "budget" not the "cost"
 - FCDOT & consultants will work to bring project in at or near unadjusted cost & schedule
- Infrastructure project costs subject to unusual inflation effects; extended schedule may reduce inflationary influences
- Many large risks can be retired as VDOT & WMATA agreements are completed & design progresses
 - Staff goal is to retire risks & reduce contingency as quickly as possible
- Next step is to revise financial plan
 - FTA share can remain 49% so federal contribution will increase
 - Remaining increase can be funded with NVTA, state funds & other funds







County of Fairfax, Virginia

Station Re-Naming







Station Re-Naming

- Interest from Supervisors to rename some BRT stations to align with community identity & foster community ownership
- Under reconsideration:
 - Penn Daw
 - Hybla Valley
 - Gum Springs
- At last meeting, Executive Committee directed staff to conduct outreach & provide recommendations







Station Name Survey

- Purpose: Obtain community feedback about potential changes to three station names
- Timeframe: Oct 11 Nov 4
- 170 responses
- Outreach:
 - Pop-up events (3)
 - Open House at Hybla Valley Community Center
 - Presentation at Community Group Meetings (2)
 - The One email list
 - Media release
 - Website updates





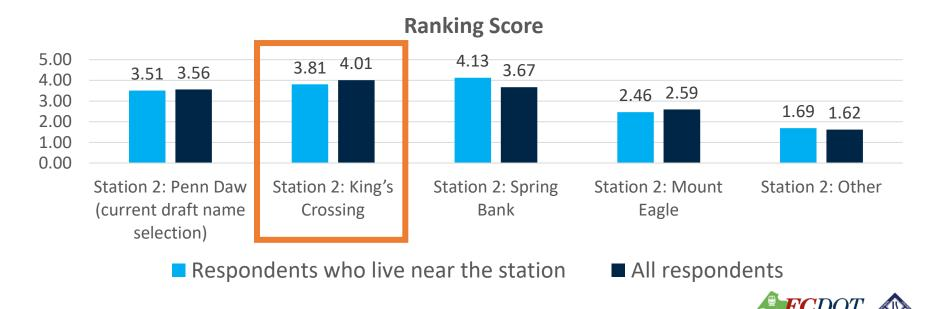






Station 2 (Currently "Penn Daw")

- King's Crossing was the top choice for all respondents
- Those who live closest to this station preferred Spring Bank (with King's Crossing as a second choice)
- Kings Crossing (no apostrophe) was suggested as an alternate spelling

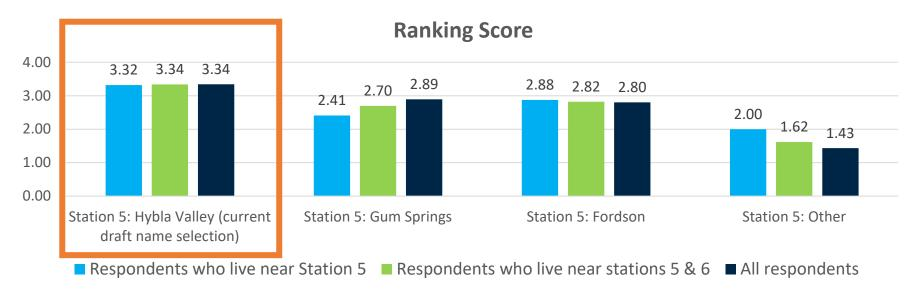






Station 5 (Currently "Hybla Valley")

- Hybla Valley was the top choice for all respondents & for those who live closest to this station & station 6
- Fordson was the second ranked for those who live near station 5 & 6
- Gum Springs was the second ranked for all responses



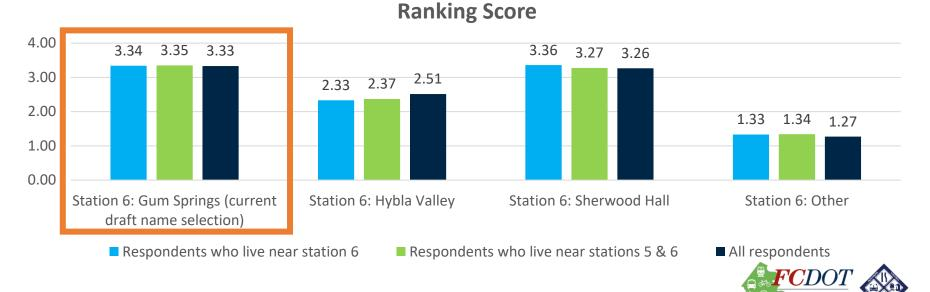






Station 6 (Currently "Gum Springs")

- Gum Springs was the top choice for all responses & those who live closest to stations 5 & 6 (combined)
- Sherwood Hall was the top choice for those who live closest to station 6 & was also a very close second ranked for other respondents

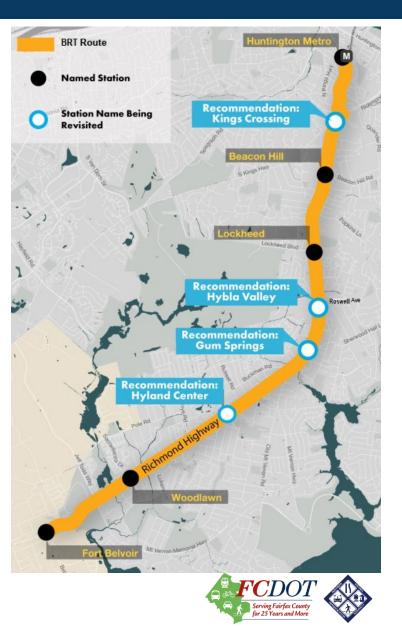






Station Name Recommendations

Station	Staff Recommendation Based on Survey Results
Station 2 (@ North Kings Hwy/South Kings Hwy)	Kings Crossing
Station 5 (@ Boswell Ave/Fordson Rd)	Hybla Valley
Station 6 (@Sherwood Hall Ln)	Gum Springs







BRT Station Names: Recap BRT Route Named Station **Recommendation: Station Name Revision Station Location Final Station Name Modifications Kings Crossing** Proposed Recommendation: Station 1 (@ Huntington **Beacon Hill** Huntington No change Metro Station) Station 2 (@ North Kings Change from Penn Daw Kings Crossing **Recommendation:** Hwy/South Kings Hwy) based on survey Lockheed Station 3 (@ Beacon Hill **Beacon Hill** Eliminate "Rd" Road) **Recommendation:** Hybla Valley Station 4 (@ Lockheed Blvd) Lockheed Eliminate "Blvd" **Recommendation:** Station 5 (@ Boswell No change based on <u>Gu</u>m Springs Hybla Valley Ave/Fordson Rd) survey Recommendation Station 6 (@Sherwood Hall No change based on **Hyland Center** Gum Springs Ln) survey Update to current County Station 7 (@Mohawk Ln) Hyland Center facility name Station 8 (@Sacramento Woodlawn No change Rd/Cooper Drive) Station 9 (@Belvoir Rd) Fort Belvoir No change







Executive Committee Action

Adoption of resolution approving the new names as recommended by staff.

- 1. Station formerly known as Penn Daw will be known as Kings Crossing
- 2. Update South County Center to Hyland Center based on current County naming convention
- 3. Eliminate "Rd" and "Blvd" from station names
- 4. Staff is directed to revise plans, architectural drawings, maps & public documents to reflect new names







County of Fairfax, Virginia

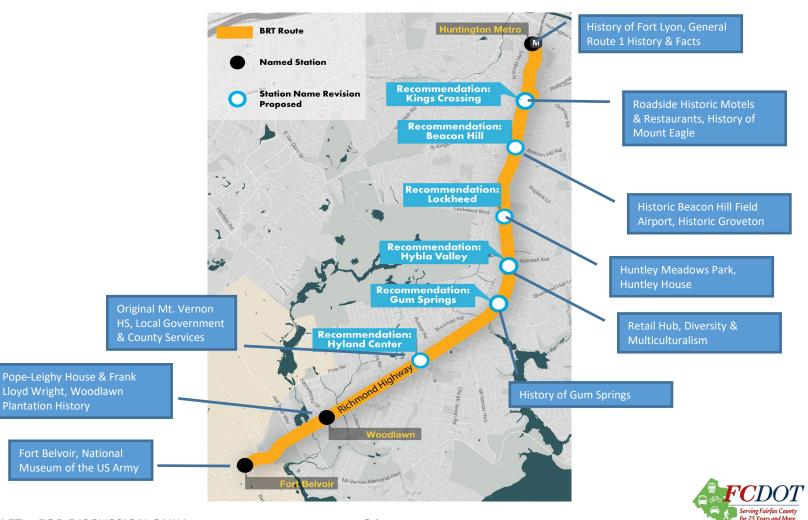
Community Charm







Station Artwork Themes







Collaboration with Student Artists

- Three high schools & two community centers along Richmond Highway are submitting artwork for the BRT station windscreens
- Students & teachers began working on designs in October 2022
- There will be 2-3 design submissions for the artwork at each station; final design will be selected by the Executive Committee with input from a survey conducted Spring 2023









Station Assignments

School	Stations
Hayfield Secondary School	Huntington MetroKings CrossingBeacon Hill
West Potomac High School	LockheedHybla Valley
Gum Springs Community Center	Gum Springs
Mount Vernon High School	WoodlawnFort Belvoir
South County Teen Center	Hyland Center







Outreach Timeline

Effort	Approximate Date
Design Submissions from Students	February-March 2023
Survey & Outreach	March-April 2023
Share Feedback and Results with Supervisor Offices	April 2023
Discuss Results and Feedback with Art Teachers & Students	April 2023
Students Incorporate Feedback	April-May 2023
Final Artwork Submissions	Early June 2023







County of Fairfax, Virginia

12-Month Outlook







12-Month Outlook

- Readiness to Enter FTA Engineering (January 2023)
- FTA Project Rating (March 2023)
- 80% Design Milestone (June 2023)
- Right-Of-Way Acquisition/Demolition (Ongoing)
- Third Party Coordination (Ongoing)
- Utility Coordination (Ongoing)

