2022 PAVING PLAN & PROPOSED STRIPING MODIFICATIONS

Lee, Springfield and Mount Vernon Districts Virtual Public Information Meeting April 19, 2022 7 pm



Presenter: Houda Ali, VDOT and Lauren Delmare, FCDOT











- VDOT: 2022 Paving Plan
- FCDOT: Proposed Striping Modifications

➢ Q&A











Proposed Striping Modifications











A COLLABORATION BETWEEN VDOT & FCDOT

- VDOT & FCDOT collaborate on improving traffic safety for all users as part of the annual paving program:
 - FCDOT reviews draft paving plan and identifies opportunities for improvements potential new crosswalk markings, widening shoulders and medians by shifting lane markings, need for bus stop relocations, and adding bike lanes and turn lanes where appropriate
 - > VDOT develops striping and signing plans and coordinates implementation with contractors
 - FCDOT leads public engagement and coordination with District Supervisors
 - > VDOT identifies and **reconstructs substandard curb ramps** and median roll throughs to improve accessibility
 - > FCDOT installs bike lane, road diet and crosswalk signage









CROSSWALK ENHANCEMENTS

- FCDOT studies busy pedestrian crossing locations without crosswalk markings to determine if crossing meets VDOT warrants for marked crosswalks and if minor parking restrictions are needed to improve crossing safety
- VDOT upgrades existing crosswalk striping from standard to high visibility, near schools and near transit stations
- FCDOT identifies key crosswalks for future enhancements such as pedestrian refuges











REPURPOSING UNDERUTILIZED ROAD SPACE


- Many roads in Fairfax County were built with wider than needed travel lanes or too many travel lanes, leading to road safety issues such as speeding and inattentive driving
- Repaying provides opportunity to "right size" travel lanes and roads and provide new bike lanes and turn lanes to improve safety for all users at very little cost
- > Traffic capacity at signals and legal on-street parking are usually maintained
- > Aids implementation of <u>planned bicycle network</u>











THE TRAFFIC CALMING EFFECT

Annandale Road

BEFORE



Speeding Concerns

AFTER



Top speeds virtually eliminated







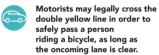




TYPES OF BICYCLE FACILITIES IN FAIRFAX COUNTY



Shared lane markings indicate a shared travel lane for bicycles and cars.



Bike lanes give bicycles and cars their own spaces, making it safer to pass legally.



BUFFERED BIKE LANE

Buffered bike lanes provide additional space between bicycles and cars. The extra space makes both cycling and driving more comfortable.

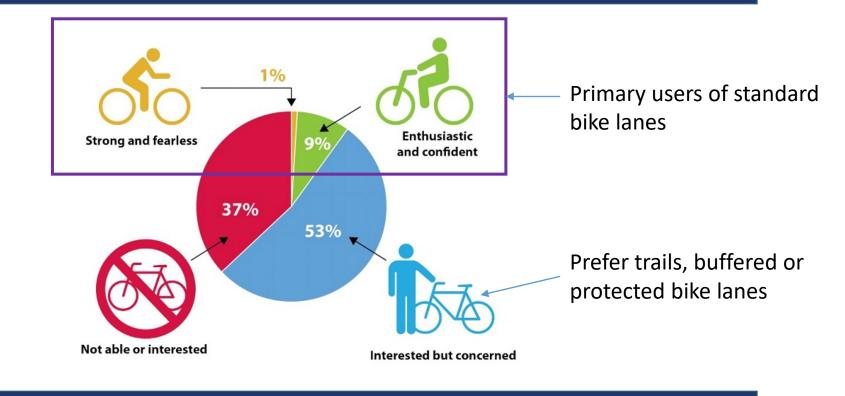








TYPES OF BICYCLE RIDERS IN FAIRFAX COUNTY



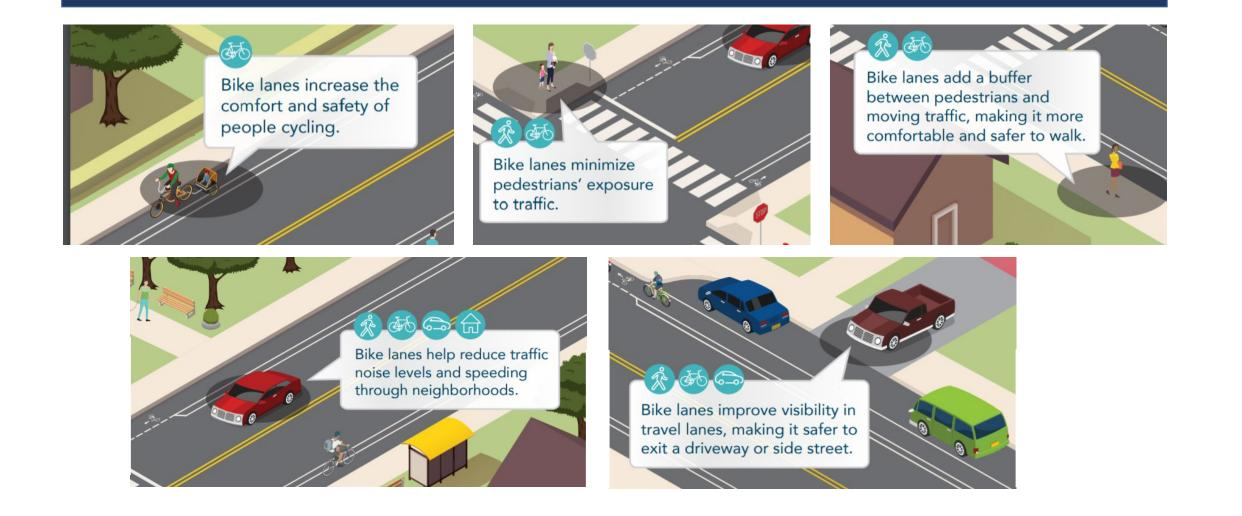




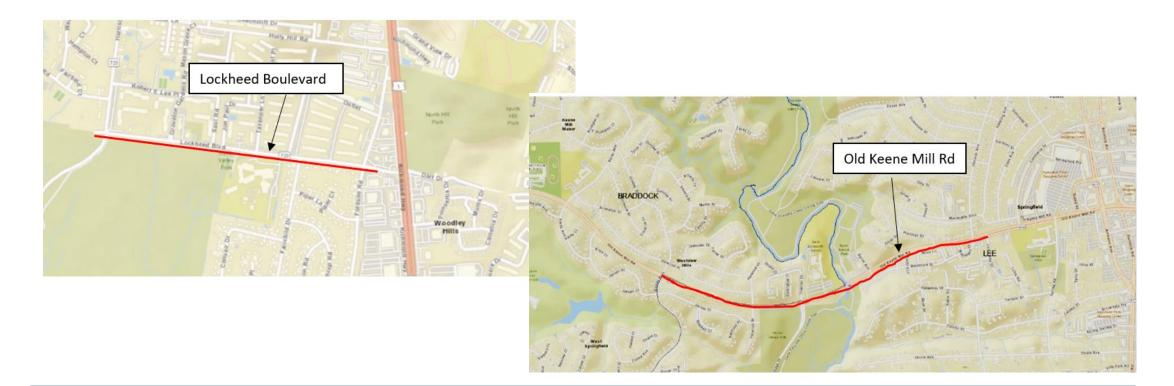




BENEFITS OF BICYCLE INFRASTRUCTURE



LEE DISTRICT PROPOSED BIKE LANES & SHOULDERS









Serving Fairfax County Since 1977



LOCKHEED BOULEVARD - EXISTING

- Between Richmond Highway and Harrison Lane
- > Two travel lanes with varying widths
- \succ Turn lanes at intersections
- > On-street parking in some areas
- Sidewalks with gaps on both sides
- \succ No bike facilities










Since 1977



LOCKHEED BOULEVARD - PROPOSED

- Between Richmond Highway and Harrison Lane
- Add bike lanes by narrowing travel lanes and expanding pavement by 5ft for about 600ft on the southside, near the Huntley Meadows Park entrance
- Legal on-street parking will remain as part of this proposal













OLD KEENE MILL ROAD - EXISTING

- Between Greeley Blvd and Lee Valley Drive
- > Four travel lanes with median and turn lanes
- > Narrow shoulders in sections without curb and gutter
- Sidewalks in some sections, providing limited connectivity
- ➢ No bicycle facilities













OLD KEENE MILL ROAD - PROPOSED

- Between Greeley Blvd and Lee Valley Drive
- > Narrow all travel lanes to 11ft.
- Add the additional space to the shoulder in open sections (no gutter) to provide more space for pedestrians and bicycles
- Add the additional space to the median in sections with curb, gutter and sidewalks to provide space for future pedestrian refuge island













LEE & BRADDOCK DISTRICTS - PROPOSED CROSSWALK

- Greeley Road at Bellamy Avenue
- North of Greeley Road: Braddock District
- South of Greeley Road: Lee District
- Near West Springfield Elementary
 School
- Proposed parking restrictions in marked in bold yellow >











LEE & BRADDOCK DISTRICTS - PROPOSED PARKING RESTRICTION AT EXISTING CROSSWALK

- Greeley Road at Deland Drive
- North of Greeley Road: Braddock District
- South of Greeley Road: Lee District
- Just North of West Springfield
 Elementary School
- Proposed parking restrictions in marked in bold yellow >





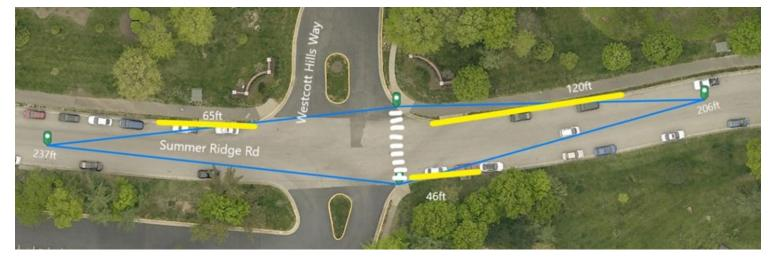






LEE DISTRICT - PROPOSED CROSSWALK

- > Summer Ridge Road at Westcott Hills Way, just east of Kingstowne Village Pkwy
- Proposed parking restrictions marked in yellow











SPRINGFIELD DISTRICT PROPOSED STRIPING CHANGES











OLD KEENE MILL ROAD - EXISTING

- Between Hillside Road and Rolling Road
- > Four travel lanes with median and turn lanes
- Sidewalks or trail with gaps on both sides
- ➢ No bike facilities











OLD KEENE MILL ROAD - PROPOSED

- Between Hillside Road and Rolling Road
- > Narrow all travel lanes to 11ft.
- Add the additional space to the shoulder in open sections (no gutter) to provide more space for pedestrians and bicycles
- Add the additional space to the median in sections with curb, gutter and sidewalks to provide space for future pedestrian refuge island













SPRINGFIELD DISTRICT - PROPOSED CROSSWALK

- Autumn Willow Drive at Stringfellow Park
- > Shared-use path crossing
- Proposed parking restrictions marked in bold yellow >












SPRINGFIELD DISTRICT - PROPOSED CROSSWALK

- Fair Lakes Boulevard at Sedgehurst Drive
- Crossing connects multifamily housing with the Fair Lakes Shopping Center
- Counted 36 people crossing in one hour











MOUNT VERNON DISTRICT PROPOSED STRIPING CHANGES











MOUNT VERNON HIGHWAY - EXISTING

- \succ In front of Mount Vernon High School at Battersea Lane, also serves Riverside Elementary School
- Two travel lanes (very wide southbound travel lane)
- > On-street parking southbound
- Existing crosswalk at Battersea Lane
- \succ No bike facilities









Serving Fairfax County Since 1977



MOUNT VERNON HIGHWAY - PROPOSED

- ➤ Narrow travel lanes
- > At Battersea Lane:
 - Add a short northbound left-turn lane and a short southbound right-turn lane into Mount Vernon High School driveway
 - Add a short parking restriction on west side approaching the existing crosswalk
 - Add striped median at existing crosswalk for potential future pedestrian refuge island













COMMUNITY FEEDBACK

Paving-related comments (e.g., drainage issues, missing signage, signal repair, walkway repair and sight distance issues due to vegetation overgrowth) should be submitted through the myVDOT portal: <u>https://my.vdot.virginia.gov/</u>. If you would like to request road repairs, please follow the "I need a road repaired" link on the VDOT portal or call 1-800-FOR-ROAD (1-800-367-7623).

Unfortunately, no additional roads can be added to the preliminary 2022 paving schedule at this point.

Striping-related comments can be submitted <u>electronically</u> to FCDOT.

Comments due by May 3, 2022









QUESTIONS AND COMMENTS

Website:

https://www.fairfaxcounty.gov/transportation/2022paving-and-restriping/april-19

- Email: DOTInfo@fairfaxcounty.gov
- Send comments/questions by mail to: Fairfax County Department of Transportation, Active Transportation Program, 4050 Legato Road, Fairfax, VA 22033.

To ask a Question Now

Please use the "Reactions" > "Raise your Hand" feature at the top of your screen:



If calling in via telephone: Press *5 to "raise your hand", press *6 to unmute to speak









