HUNTER MILL DISTRICT 2021 PAVING & RESTRIPING

Virtual Public Information Meeting

April 6, 2021 7.00 pm



Presenters: Chris Wells, FCDOT Steve Welch, VDOT



AGENDA

- Proposed Striping Modifications
- ➤ Summary
- ≻ Q&A











Hunter Mill District Proposed Striping Modifications











FAIRFAX COUNTY COMPREHENSIVE PLAN

- Seeks to improve traffic safety and provide transportation options to people around the County
- <u>Bicycle Network Plan</u>: Establishes key bike route network and suggests type of bicycle facility
- Safer/more comfortable facility type can be implemented if space allows
- Routes can be added to connect destinations/origins to the bike network
- Implementation Options (if no road widening needed):
 - ➤ Capital Projects (\$\$\$)
 - Through Paving & Restriping Process (\$)

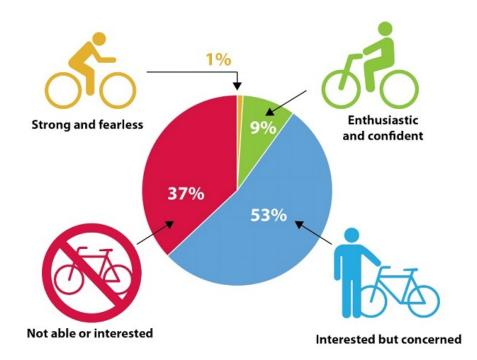








TYPES OF BICYCLE RIDERS IN FAIRFAX COUNTY







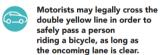




TYPES OF BICYCLE FACILITIES IN FAIRFAX COUNTY



Shared lane markings indicate a shared travel lane for bicycles and cars.



Bike lanes give bicycles and cars their own spaces, making it safer to pass legally. BUFFERED BIKE LANE Buffered bike lanes provide additional

space between bicycles and cars. The extra space makes both cycling and driving more comfortable.

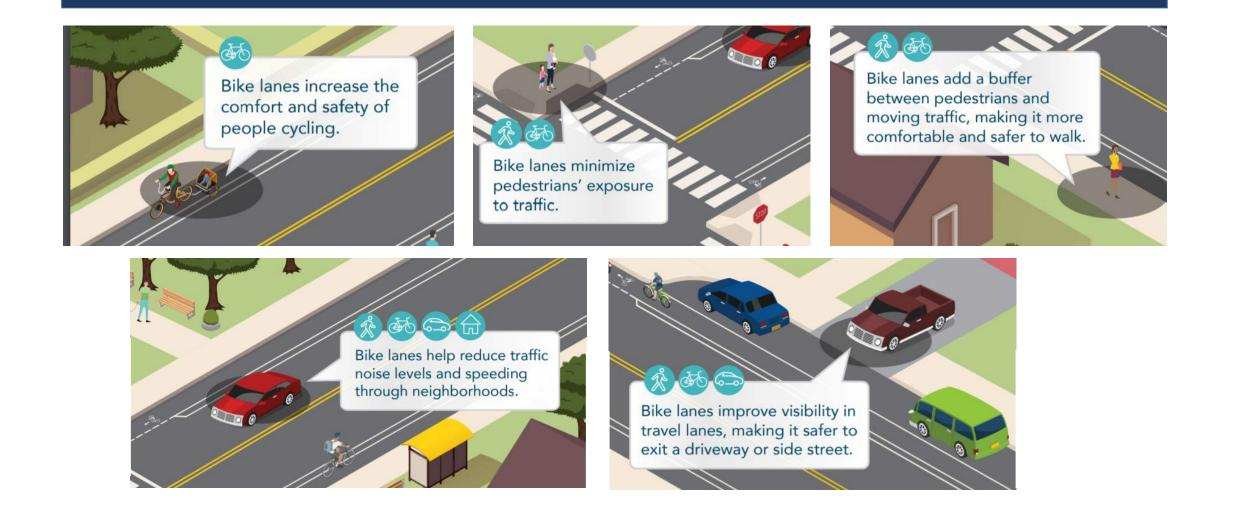








BENEFITS OF BICYCLE INFRASTRUCTURE



THE TRAFFIC CALMING EFFECT

Annandale Road

BEFORE



Speeding Concerns

AFTER



Top speeds virtually eliminated





bike**fairfax**





HUNTER MILL DISTRICT RESTRIPING PROJECTS



bike**fairfax**

kesafe.bikesmar









MONROE STREET - EXISTING

- From Sunrise Valley Drive to Bridge
- \succ 4-6 lanes with median
- Intermittent sidewalk and trail on both sides
- ➢ No on-street bike facilities











MONROE STREET - PROPOSED

- From Sunrise Valley Drive to Bridge
- Add northbound bike lane







oike**fairfax**





SUNSET HILLS ROAD - EXISTING

- From Samuel Morse Drive to Business Center Drive
- Two travel lanes and center turn lane
- Sidewalk on north side, partial sidewalk on south side
- ➢ No on-street bike facilities











SUNSET HILLS ROAD - PROPOSED

- From Samuel Morse Drive to Business Center Drive
- Add bike lanes







bike**fairfax**





PEDESTRIAN SAFETY

Opportunity to review

- Study busy pedestrian crossing locations without crosswalk markings
- Upgrade existing crosswalk striping
- Evaluate for signage and other safety improvements











COMMUNITY FEEDBACK

Paving-related comments (e.g., drainage issues, missing signage, signal repair, walkway repair and sight distance issues due to vegetation overgrowth) should be submitted through the myVDOT portal: <u>https://my.vdot.virginia.gov/</u>. If you would like to request road repairs, please follow the "I need a road repaired" link on the VDOT portal or call 1-800-FOR-ROAD (1-800-367-7623).

Unfortunately, no additional roads can be added to the preliminary 2021 paving schedule at this point.

Striping-related comments (e.g., marked parking lanes, crosswalks, and/or sight distance issues due to parked vehicles) can be submitted <u>electronically</u> to FCDOT.

Comments due by April 20, 2021









QUESTIONS/COMMENTS

Website:

https://www.fairfaxcounty.gov/transportation/2021paving-and-restriping/hunter-mill/feedback

- Email: <u>ActiveFairfax@fairfaxcounty.gov</u>
- Send comments/questions by mail to: Fairfax County Department of Transportation, Active Transportation Program, 4050 Legato Road, Fairfax, VA 22033.

To ask a Question Now

Please use the WebEx "Q&A" feature:

- Open the "Q&A" window.
- Type in your question.

If calling in via telephone:

 Press *3 to "raise your hand" and to be added to the queue.







