

Landscaping & Screening

Proposed Zoning Ordinance Amendment Status Update

Sara Morgan Senior Planner

Board of Supervisors' Land Use Policy Committee May 16, 2023

Scope

Zoning Ordinance Section 5108 Landscaping and Screening

- Review and update
- There are many resources related to this topic

Торіс	Resource	Administrating Agency
Conservation of trees during land development	Code of Virginia 15.2-961.1	LDS, UFMD
Tree Conservation Ordinance	FCC Chapter 122	LDS, UFMD
Tree Conservation	PFM Chapter 12	LDS, UFMD
Health and Safety Menaces	FCC Chapter 46	DCC, HD
Heritage, Specimen, Memorial and Street Trees	FCC Chapter 120	UFMD
Chesapeake Bay Preservation Ordinance	FCC Chapter 118	LDS
Stormwater Management Ordinance	FCC Chapter 124	LDS
Storm Drainage	PFM Chapter 6	LDS
Street Trees	Urban Design Guidelines	DPD

Outreach to date

~

Land Use Committees	
Hunter Mill Land Use Committee Franconia Land Use Committee Providence District Council McLean Citizens Association's Planning and Zoning Committee Braddock District Land Use and Environment Committee Mason District Council	 Joint Sully District Land Use and Transportatio Committee South County Federation Mount Vernon Council of Citizens Springfield District Land Use Committee Great Falls Citizens Association Land Use and Zoning Committee Mason District Land Use Advisory Committee
Stakeholders/Other Committees	
 Environmental Quality Advisory Council (EQAC) Tree Commission 	•G-7 Committee
Development Community	
 Development Process Advisory Committee NVBIA/NAIOP 	• zMOD Land Use Attorneys Work Group
Work Groups	
 Landscaping and Screening Work Group 	Parking Reimagined Work Group

Timeline

September 2022

- Creation of work group
- Shaping amendment

October 2022 to March 2023

- Public Outreach
- Review of Consultant's research and report

April 2023

 Started developing proposal

May 2023

- Board LUPC
- Planning Commission LUPR
- Continue Public Outreach

Possible Changes

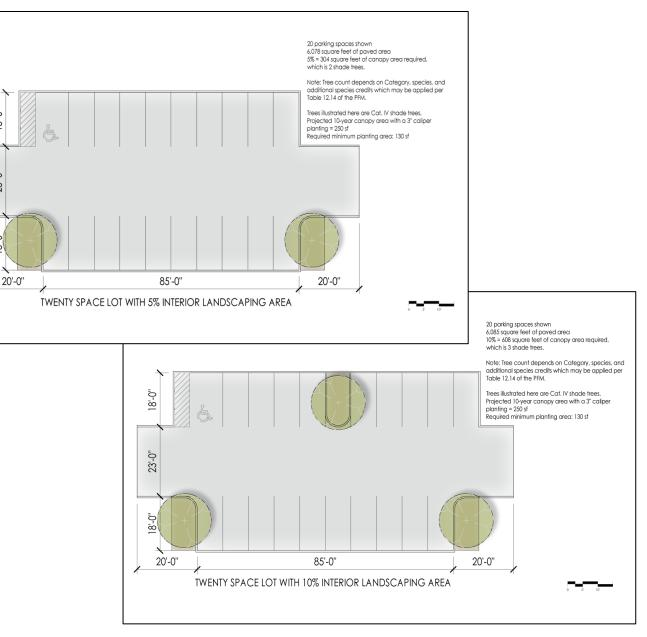
Parking lot landscaping

18'-0"

23'-0"

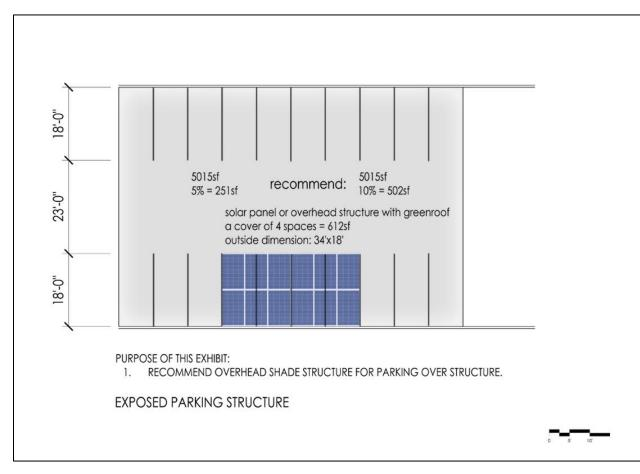
-0 8

- Revise applicability from 20 parking spaces to 10 parking spaces
- Interior Parking Lot Landscaping
 - Increase requirement from 5% to 10%
 - Establish a spatial distribution requirement
 - Applies to surface parking lots only



* Exhibits created by LSG Landscape Architecture

Parking lot landscaping (continued)



* Exhibit created by LSG Landscape Architecture

- Shade Requirements for Parking Decks (NEW!)
 - Shade structure must provide shade to 10% of top level of parking deck
 - Incentivize the use of solar canopies

Parking lot landscaping (continued)

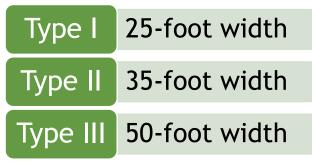
- Parking Lot Lighting (NEW!)
 - Require light poles to be located outside of planting islands
 - Establish distance requirement between light pole and tree planting
- Peripheral Parking Lot Landscaping
 - Add requirement for shrubs within the landscaping strip
 - Add peripheral parking lot requirements for lots not abutting right-of-way back in the Zoning Ordinance



Transitional screening and barriers

- Remove requirement for uses located across the street
- Revise the application of requirements for mixed-use developments within P Districts
- Remove requirement for single-family attached dwellings to provide screening when abutting single-family detached dwellings
- Remove chain link fence as an option ——
- Revise transitional screening and barriers table from individual uses to use classifications or categories

Transitional Screening



Barriers

Туре	Height	Materials
А	42-48 in.	Wall of brick or architectural block
В	42-48 in.	Solid wood or otherwise architecturally solid fence
С	42-48 in.	Evergreen hedge
Ð	42-48 in.	Chain link fence
E	6 ft	Wall of brick or architectural block
F	6 ft	Solid wood or otherwise architecturally solid fence
G	6 ft	Chain link fence
Н	6 ft	Variety of trees

Transitional screening and barriers (continued)

- 18 different use groups
 - Some groupings are no longer suitable
- Lengthy and challenging to navigate

Portion of Existing Table for reference

Table 5108.2: Transitional Screening and Barrier Types by Use Roman numerals in individual cells represent transitional screening type required (I, II, or III) Letters in individual cells represent barrier type required (A through H) * Denotes "as may be required by the Director" See subsection 5108.6.A(1) above for direction on how to read this table.																		
Use #	Use	1	2	3	4	5	6	7	8	9	10	11	12	13	14	15	16	17
1	Dwelling, single-family detached																	
2	Dwelling, single-family attached	І В, А*																
3	Bed and breakfast Dwelling, multifamily Live-work development Manufactured home Stacked townhouse	l D, E or F	I															
4	Adult day care center Adult day support center Child care center Religious assembly Religious assembly with private school, specialized instruction center, or child care center School, private Specialized instruction center	l D, E or F	l D, E or F	н														

Transitional screening and barriers (continued)

Option 1: Redesign table using the Use Classifications

TABLE 5108.2: Transitional Screening and Barrier Types									
	Adjacent Use								
Use Classification (See Article 4 Use Tables)	Single- Family Dwellings	All Other Residential Uses	Public, Institutional, and Community Uses	Commercial Uses	Industrial Uses				
Single-Family Dwellings	None	None	None	None	None				
All Other Residential Uses	Type I Barrier E or F	None	None	None	None				
Public, Institutional, and Community Uses	Type II Barrier E or F	Type II Barrier E or F	None	None	None				
Commercial Uses	Type II Barrier E or F	Type II Barrier E or F	Barrier E or F	None	None				
Industrial Uses	Type III Barrier E or F	Type III Barrier E or F	Type I Barrier E or F	Type I Barrier A, B, or C	None				

* This is for discussion purposes only. The proposed transitional screening and barriers is an ongoing discussion.

Transitional screening and barriers (continued)

<u>Option 2</u>: Redesign table into four separate tables based on Use Classifications. Requirements would be based on Use Categories.

TABLE 5108.#: Transitional Screening and Barrier Types by Use When Adjacent to Residential Uses										
Use Classification (See Article 4 Use Tables)	Adjacent to Residential Uses									
Use	Dwelling, single-family detached	Dwelling, single-family attached	All other Household Living	Group Living						
Residential Uses										
Dwelling, single-family detached	None	None	None	None						
Dwelling, single-family attached	None	None	None	None						
All other Household Living	Type I; Barrier E or F	Type I	None	None						
Group Living	Type II; Barrier E or F	Type II; Barrier E or F	Type II; Barrier E or F	None						
Public, Institutional, and Community L	lses									
All categories would be listed here										
Commercial Uses										
All categories would be listed here										
Industrial Uses										
All categories would be listed here										

* This is for discussion purposes only. The proposed transitional screening and barriers is an ongoing discussion.

Existing vegetation

- Existing provisions allow for use of existing vegetation
 - Waivers and modifications are common
 - Reviewed on a case-by-case basis
- Further encourage use of existing vegetation
 - Allow a variation in the required mix of evergreen and deciduous trees, if a certain amount of existing vegetation in the transitional screening area is retained.



Street frontage landscaping (NEW!)

- Planting strip required parallel to public and private streets
 - Width: at least 10 feet
 - One tree per 30 feet of linear frontage
 - Not required for
 - Internal drive aisles
 - Lots developed with single-family dwellings
 - Not required when peripheral parking lot landscaping is required



/ Street Frontage Landscaping

Street Trees required by Urban Design Guidelines

Other changes

Purpose

Broaden purpose statement to support placemaking, encourage mixed-use developments, as well as enhance ecological and social or recreational spaces.

Utility Easements

(NEW!)

Require new utility easements to be located outside of landscaping, except to cross perpendicularly.

Waivers and Modifications

- Consolidate the waiver and modification provisions into the same subsection.
- Simplify the waivers and modifications into broader options.

Maintenance

Add clarifying language that addresses improper pruning of the required landscaping.

Proposed schedule

May 16, 2023 Board's Land Use Policy Committee

May 25, 2023

Planning Commission's Land Use Process Review Committee

June 2023

Continued Outreach

July 18, 2023

Board's Land Use Policy Committee to present draft text



Visit the Landscaping & Screening webpage:

https://www.fairfaxcounty.gov/planningdevelopment/zoning-ordinance/landscapingscreening

