Fairfax Connector Snow Detour Routes

2023-2024 Updated November 2023







Revision Log



Date	Description of Revisions
11/17/2021	First release
11/18/2021	Added revision log and WMATA takeover routes (703, 715, 803, 834, 835)
12/6/2021	Added Snow Detour Instructions slide and page numbers
8/29/2022	Updated 151, 152, 159, 171, 231, 232, 301, 334, 371, 372, 401, 402 detours based on 2021-2022 season. Updated 551, 552, 553, 554, 558, 574, 926, 929, 937, 950, 951, 983, RIBS1, RIBS3, RIBS4, and RIBS5 detours for Silver Line Phase 2.
11/27/2023	Added 321/322 – Bypass Commercial Drive and Industrial Rd, and Hanover Av, Highland St and Commerce St Updated 334 – Bypass DLA, Museum of the Army (Stay on Cinder Bed Rd) Updated 310 – Bypass Commerce St and Amherst Av/Backlick Rd Updated 350 – NVCC campus from the map Updated 551 – Removed 551 since it has been discontinued Updated 554 - Removed 554 since it has been discontinued Updated 559 – Removed 559 since it has been discontinued Added 642- bypassing Billingsgate, Sully Station, & Wycombe , Newton Patent, Awbrey Patent, Paddington, and Gothwaite Updated 926 – Removed 926 since it has been discontinued Updated 929 –Removed 929 since it has been discontinued Updated all routes to highlighted major primary and secondary roads



Snow Detour Instructions

Direction on the implementation of all, some, or no snow detours will come from FCDOT depending on weather reports and road conditions.

Passengers will be directed to wait at bus stops along snow detour routes. Operators on snow detour routes must watch for passengers at these bus stops.

Schedules will be off, but operators should keep an eye on when to depart timepoints.

Safety first, schedule second.

Full Route Suspensions



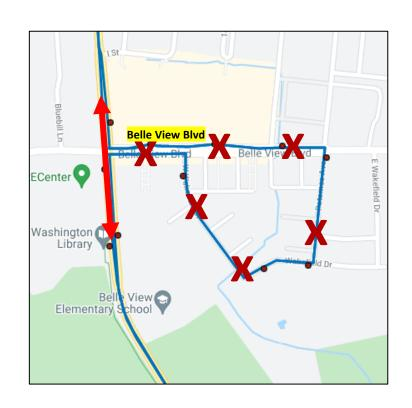
- Upon early road observations, the following routes may not run:
 - 507: if Sunrise Valley Dr, Hunter Mill Rd, and Sunset Hills Rd are not passable, this route will not operate.
 - 715: if conditions advance beyond "light" conditions, this route will not operate.
 - 722: if Langley isn't plowed or passable, or if the facility is closed, this route will not operate.
 - 724: if Lewinsville Rd, Farm Credit Dr, or Tysons West Park are not passable, this route will not operate.

Route 101 NB/SB



Bypass Belle View Blvd, Wakefield Dr, and Potomac Ave.

Both directions: Stay on Fort Hunt Rd.



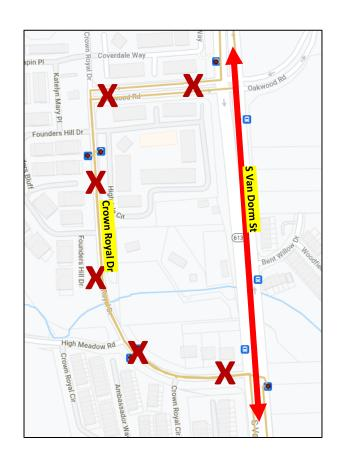
Route 109 NB/SB



Bypass Crown Royal Dr and Oakwood Rd.

Both directions:

- Stay on S Van Dorn St.
- Serve stops along S
 Van Dorn St.



Route 151 NB/SB and 159 NB/SB

Bypass Janna Lee Ave, Tamarind St, and Seven Woods Dr.

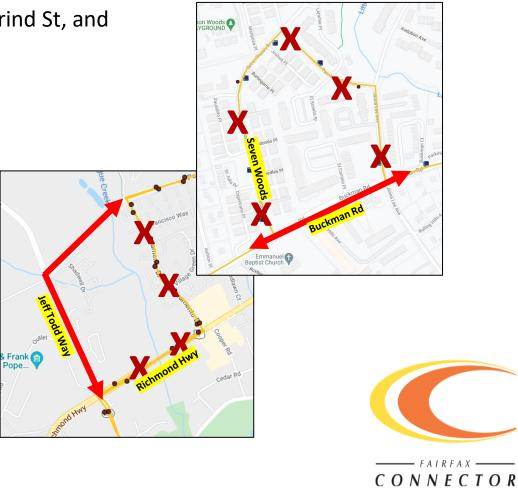
Both directions:

Stay on Buckman Rd

Bypass Sacramento Dr.

NB:

- Continue on Jeff Todd
 Way
- RIGHT on Pole Dr.
- Resume regular route.
- SB:
- Continue on Pole Dr
- LEFT on Jeff Todd Way



Route 152 NB/SB

Bypass Smithway Dr, Mary Baldwin Dr, Radcliffe Dr, Dartmouth Dr, and Quander Rd.

Both directions:

Stay on Belle View Blvd.

Bypass Wakefield Dr and Potomac Ave.

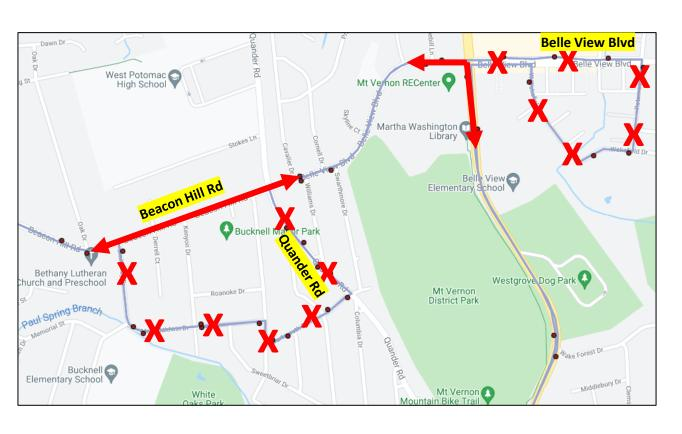
NB: From Fort Hunt Rd

- LEFT onto Belle View Blvd
- Resume regular route.

SB: From Belle View Blvd

- RIGHT onto Fort Hunt Road
- Resume regular route





Route 152 NB/SB



Bypass Memorial St/Lenclair St. NB: From Southgate Dr

- Continue on Southgate Dr
- RIGHT on S Kings Hwy
- Resume regular route

SB: from S Kings Hwy

- RIGHT on Southgate Dr
- Resume regular route

Bypass Smithway Dr, Mary Baldwin Dr, Radcliffe Dr, Dartmouth Dr, and Quander Rd.

Both directions:

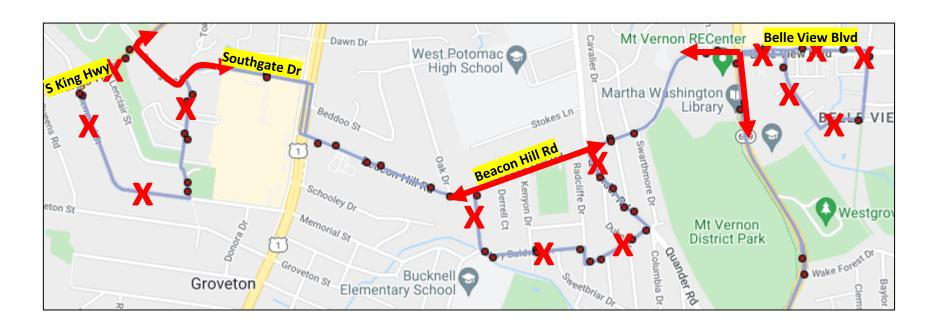
Stay on Belle View Blvd.

Bypass Wakefield Dr and Potomac Ave.

NB: From Fort Hunt Rd LEFT onto Belle View Blvd Resume regular route. SB: From Belle View Blvd

RIGHT onto Fort Hunt Road

Resume regular route

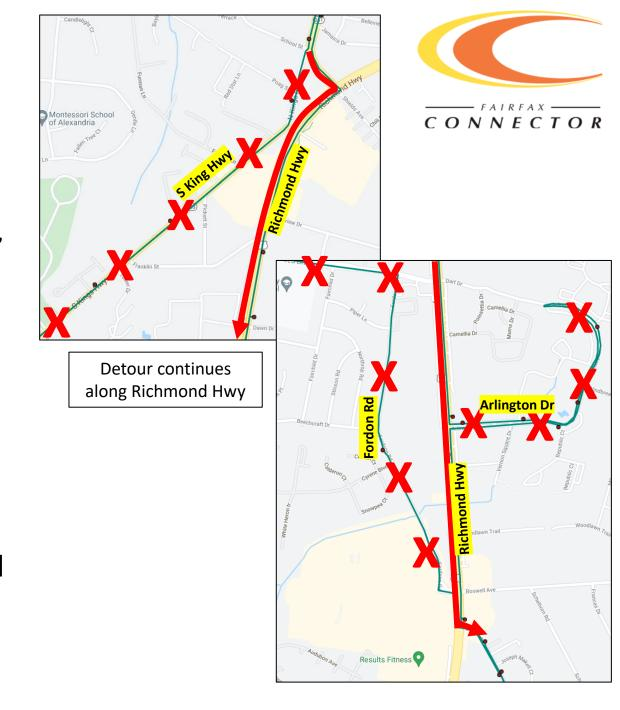


Bypass Harrison Ln, Lockheed Blvd, and Fordson Rd.

- From North Kings Hwy,
- RIGHT onto Richmond Hwy
- Serve bus stops along Richmond Hwy
- LEFT onto Fordson Rd
- Resume regular route.

Bypass Arlington Dr.

 Continue on Richmond Hwy.

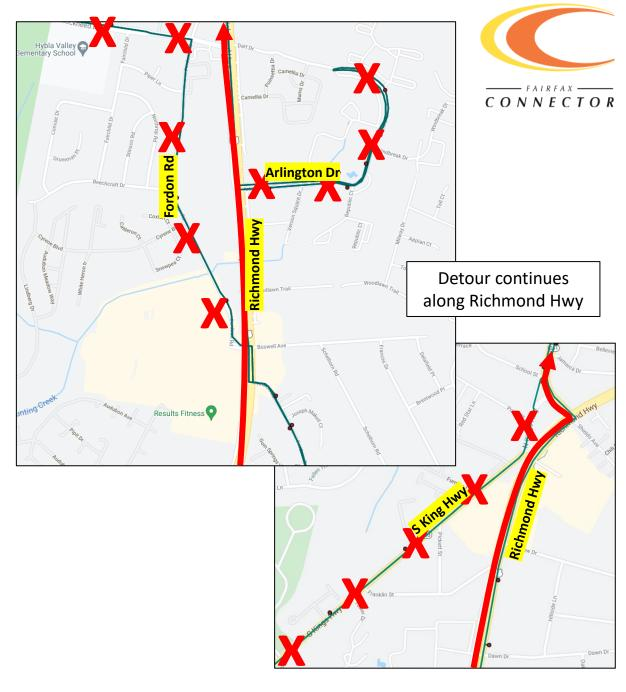


Bypass Harrison Ln, Lockheed Blvd, and Fordson Rd.

- From Fordson Rd (before Richmond Hwy),
- RIGHT on Richmond Hwy
- Serve bus stops along Richmond Hwy
- LEFT onto North Kings Hwy
- Resume regular route.

Bypass Arlington Dr.

 Continue on Richmond Hwy.



Route 171 NB/SB



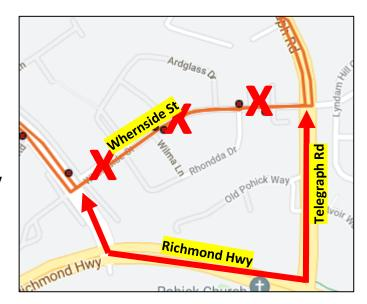
Bypass Whernside St.

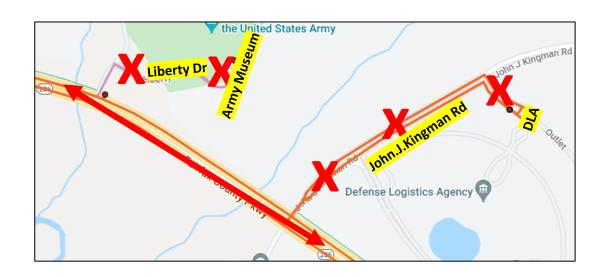
NB: From Pohick Rd,

- LEFT onto Richmond Hwy
- LEFT onto Telegraph Rd
- Resume regular route

SB: From Telegraph Rd,

- RIGHT onto Richmond Hwy
- RIGHT onto Pohick Rd
- Resume regular route





Bypass Museum of the Army (weekend only) and DLA.

Both directions: stay on Fairfax County Parkway.

Bypass Summer Ridge Rd.

Both directions:

Stay on Kingstown Village Pkwy Bypass King Center Dr.

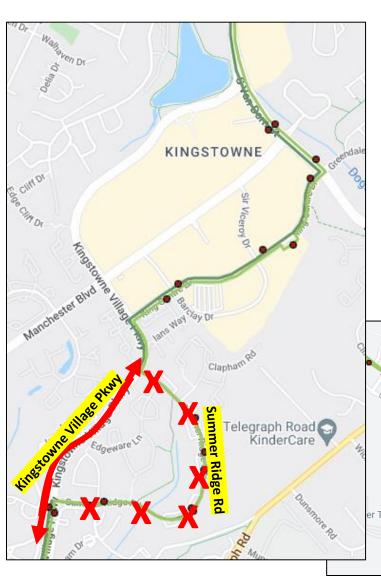
231: Stay on Kingstowne Village Pkwy

- RIGHT on Kingstowne Blvd
- LEFT on S. Van Dorn Street
- Resume regular route.

232: From S. Van Dorn Street

- RIGHT on Kingstown Blvd
- LEFT on Kingstown Village Pkwy
- Resume regular route.





Route 231 and 232

Bypass Crestleigh Way and Birchleigh Way.

Both directions:

 Continue on Beulah St.



Route 231 and 232

Bypass Summer Ridge Rd.

Both directions:

 Stay on Kingstown Village Pkwy

Bypass King Center Dr.

231: Stay on Kingstowne Village Pkwy

- RIGHT on Kingstowne Blvd
- LEFT on S. Van Dorn Street
- Resume regular route.

232: From S. Van Dorn Street,

- RIGHT on Kingstown Blvd
- LEFT on Kingstowne Village Pkwy
- Resume regular route.

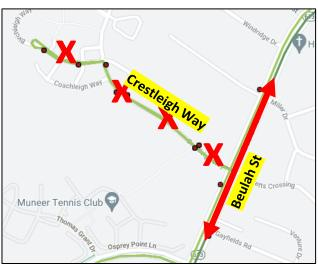




Bypass Crestleigh Way and Birchleigh Way.

Both directions:

 Continue on Beulah St.



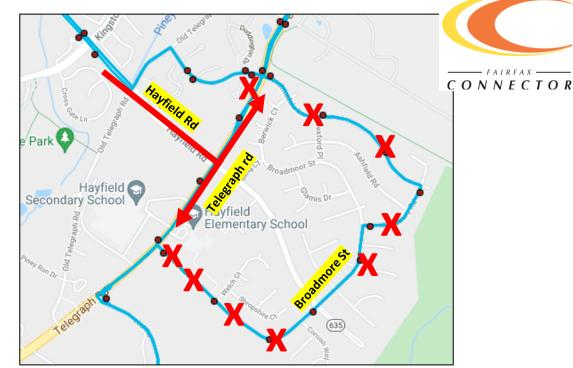
Bypass Broadmoor St, Kingsbury Rd, and Helmsdale Ln.

EB: Continue on Hayfield Rd,

- RIGHT onto Telegraph Rd
- LEFT onto Leaf Rd
- U-TURN at the Kingman Building
- RIGHT onto Telegraph Rd
- CONTINUE on Telegraph Rd (do not turn right onto Broadmoor St)
- Resume regular route.

WB: After serving the Kingman Building,

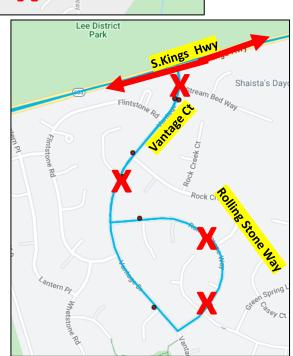
- RIGHT onto Telegraph Rd
- LEFT onto Hayfield Rd
- Resume regular route.



Bypass Vantage Dr, Vantage Ct, and Rolling Stone way.

Both directions:

• Stay on S Kings Hwy.



Route 305 NB/SB



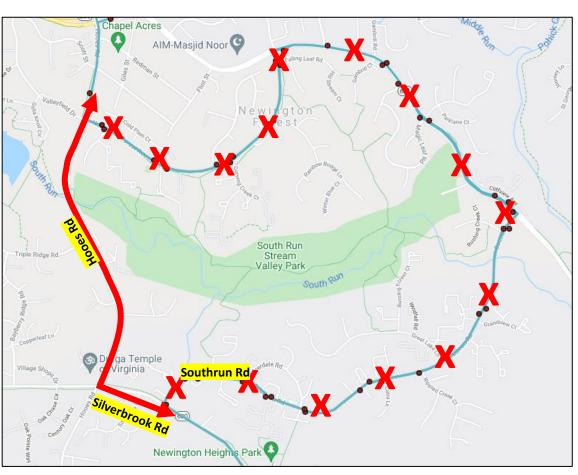
Bypass Southrun Rd, Pohick Rd, and Newington Forest Ave.

NB: From Silverbrook Rd,

- RIGHT onto Hooes Rd
- Resume regular route.

SB: From Hooes Rd

- LEFT onto Silverbrook
 Rd
- Resume regular route.







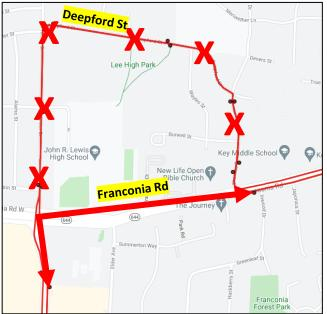
Bypass Thomas Dr, Deepford St, and Frontier Dr (north of Franconia Rd).

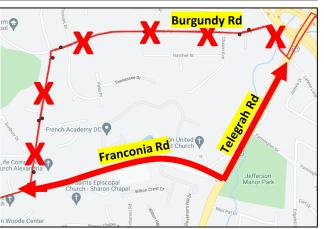
EB: from Frontier Dr (after leaving Franconia-Springfield Metro)

- RIGHT onto Franconia Rd
- Resume regular route.

WB: from Franconia Rd

- EXIT for Frontier Dr
- LEFT onto Frontier Dr
- Resume regular route.





Bypass East Dr, Burgundy Rd, and Norton Rd.

EB: from Franconia Rd

- LEFT onto Telegraph Rd
- Resume regular route.

WB: from Telegraph Rd

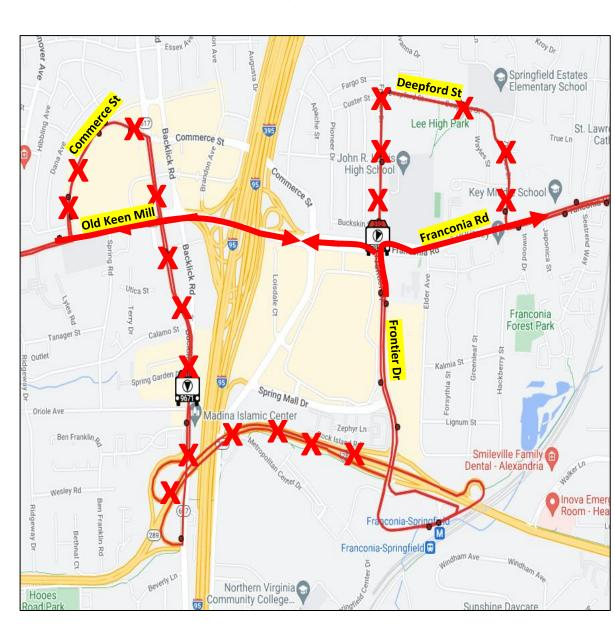
- RIGHT onto Franconia Rd
- Resume regular route.



Route 310 EB/WB

Bypass Commerce St, Amherst Av and Backlick Rd,

- EB: Stay on Old Kenn Mill/Franconia Rd Lower Rd and then turn RIGHT on Frontier Dr
- WB: From Franconia
 Springfield Metro station
 Turn Left on Franconia Rd



Route 321 and 322



Bypass Bren Mar Dr, Sheldon Dr, and Beryl Rd.

Both directions:

Stay on Edsall Rd.

Bypass Manchester Lakes Dr.

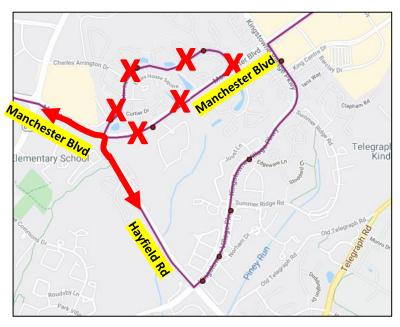
321: from Manchester Blvd,

- RIGHT onto Hayfield Rd
- Resume regular route.

322: from Hayfield Rd,

- LEFT onto Manchester Blvd
- Resume regular route.







Route 321 and 322

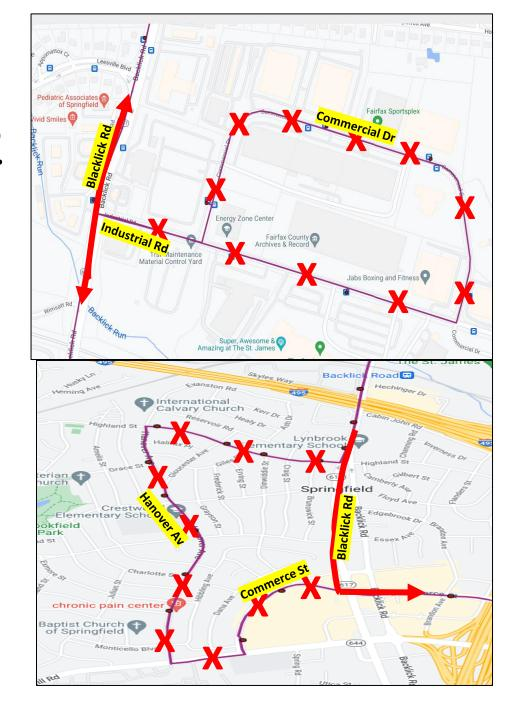
Bypass Commercial Dr and Industrial Rd.

Both directions:

Stay on Blacklick Rd .

Bypass Highland St, Hanover Ave and Commerce St

 Stay on Blacklick Rd and then Turn LEFT on Commerce Street.





- Bypass Metropolitan Center Dr and Springfield Center Dr.
- Both directions:Stay on Loisdale Rd.







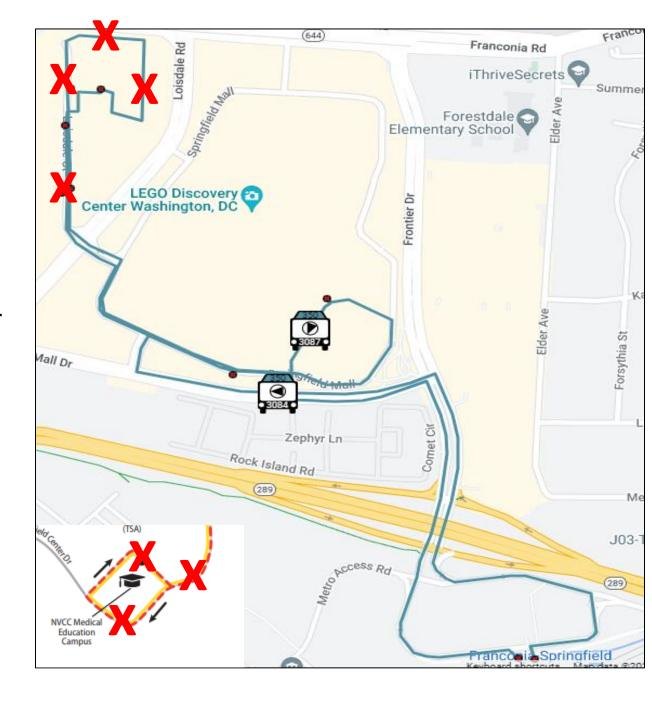
- Bypass DLA and Museum of the Army.
- Both directions: stay on Cinder Bed Rd.



Buses will operate between Franconia-Springfield Metro, Metropark, and Springfield Town Center only.

No service to:

- NVCC Springfield (midday route)
- Metropolitan Center Dr (lunchtime route)
- Loisdale Ct
- Springfield Hilton

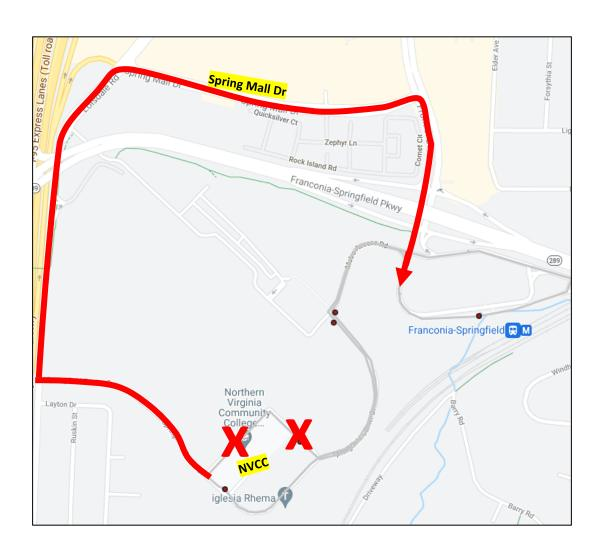




Bypass NVCC Springfield.

After leaving the TSA (heading towards NVCC),

- Continue on Springfield Center Dr
- RIGHT onto Loisdale Rd
- RIGHT onto Spring Mall Dr
- RIGHT onto Frontier Dr
- Resume regular route.



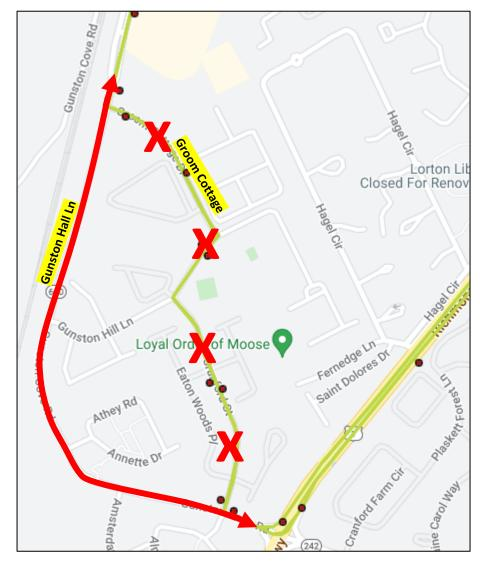


Route 371/372

Bypass Cranford St, Gunston Hall Ln, and Groom Cottage Dr.

Both routes:

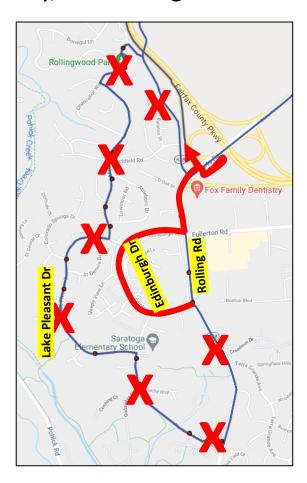
 Stay on Gunston Cove Rd/Lorton Market St.





Route 394 AM

Bypass Northumberland Rd, Lake Pleasant Dr, Mulberry Bottom Ln, Chancellor Way, and Rolling Rd.



AM: From Rolling Road (at Saratoga Shopping Center).

- RIGHT onto Edinburgh Dr
- LEFT onto Rolling Rd
- RIGHT into Saratoga P&R
- Resume regular route.

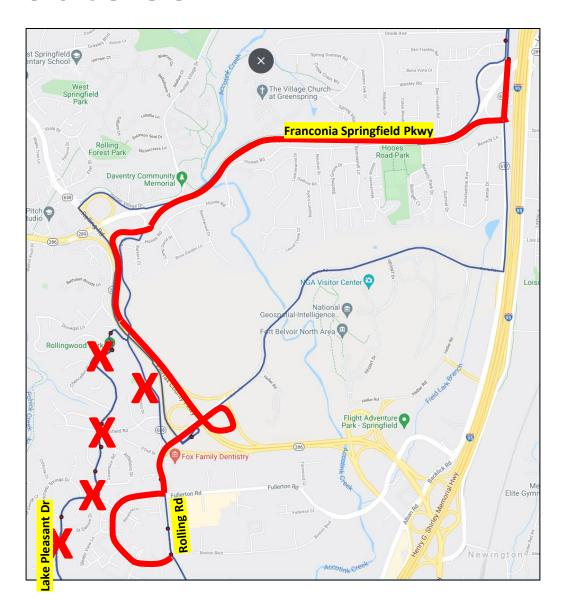


Route 394 PM

Bypass Northumberland Rd, Lake Pleasant Dr, Mulberry Bottom Ln, Chancellor Way, and Rolling Rd.

PM: From Rolling Road (at Saratoga Shopping Center),

- RIGHT onto Edinburgh Dr
- LEFT onto Rolling Rd
- EXIT onto 286 North
- EXIT onto 289 East
- EXIT onto Backlick Road
- LEFT onto Backlick Rd
- END Backlick North P&R.



Bypass John Marr Dr & Columbia Pk.

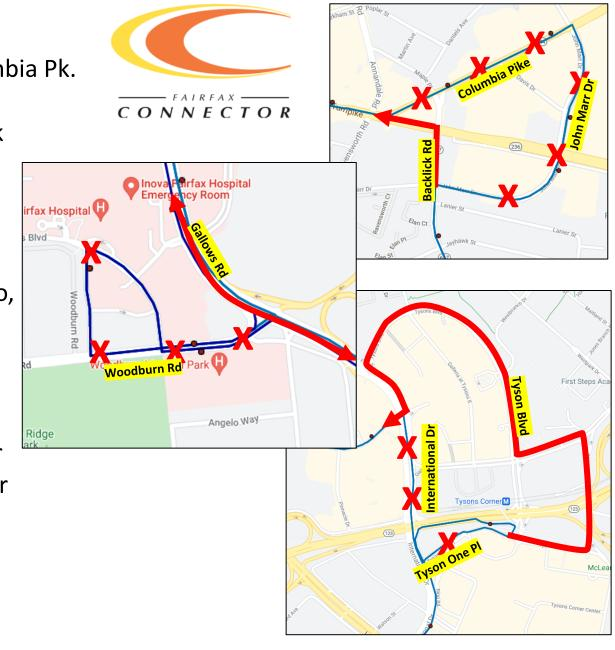
- From Backlick Rd,
- LEFT onto Little River Tnpk
- Resume regular route.

Bypass Tysons One PI (uphill section).

- After leaving Tysons Metro,
- LEFT onto Tysons One Pl
- LEFT onto Westpark Dr
- LEFT onto Galleria Dr
- RIGHT onto Tysons Blvd
- LEFT onto International Dr
- RIGHT onto Greensboro Dr
- Resume regular route.

Bypass Fairfax Hospital

Stay on Gallows Rd.





Bypass Tysons One PI (uphill section).

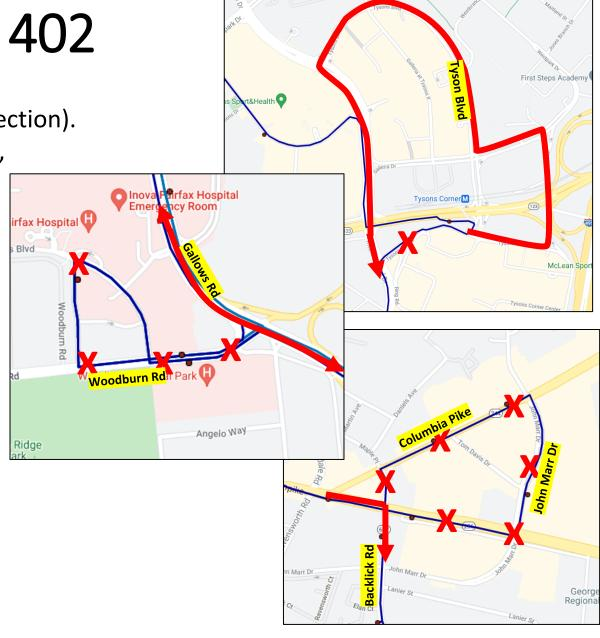
- After leaving Tysons Metro,
- LEFT onto Tysons One Pl
- LEFT onto Westpark Dr
- LEFT onto Galleria Dr
- RIGHT onto Tysons Blvd
- LEFT onto International Dr
- Resume regular route.

Bypass John Marr Dr & Columbia Pk.

- From Little River Tnpk
- RIGHT onto Backlick Rd
- Resume regular route.

Bypass Fairfax Hospital

Stay on Gallows Rd.



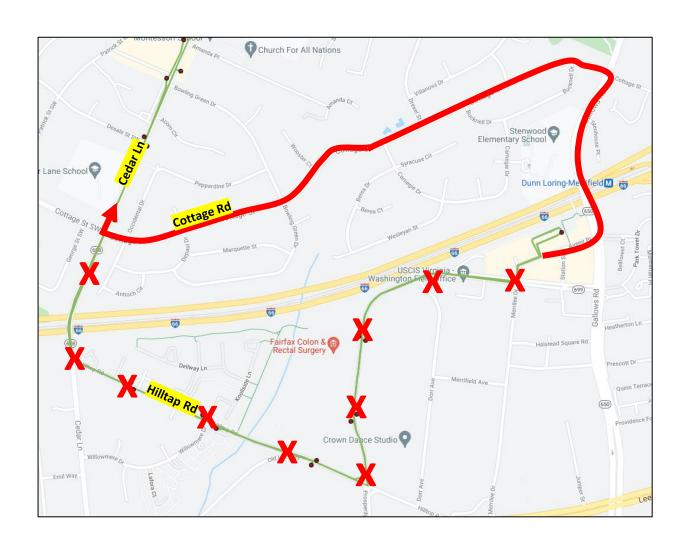


Route 462 NB

Bypass Prosperity Ave and Hilltop Road.

From Dunn Loring Metro Station,

- LEFT on Avenir Pl
- LEFT on Gallows
 Rd
- LEFT on Cottage
 St
- Resume regular route.



Route 462 SB



Bypass Tysons One PI (uphill section).

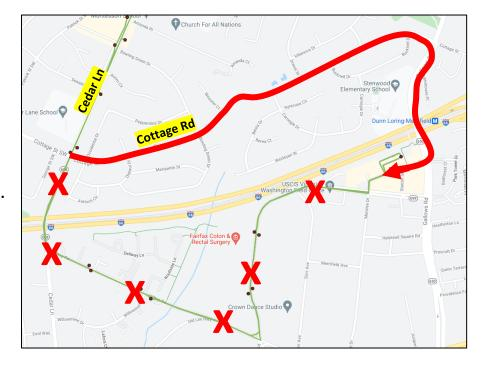
After leaving Tysons Metro,

- LEFT on Tysons One Pl
- LEFT on Westpark Dr
- LEFT on Galleria Dr
- RIGHT on Tysons Blvd
- LEFT on International Dr
- CONTINUE on Gallows Rd
- Resume regular route.



Bypass Prosperity Ave and Hilltop Road. From Bowling Green Dr,

- LEFT on Cottage St
- RIGHT on Gallows Rd
- RIGHT on Avenir Pl
- RIGHT Dunn Loring Metro





Bypass Bushman Dr, Flagpole Ln, and White Granite Dr.

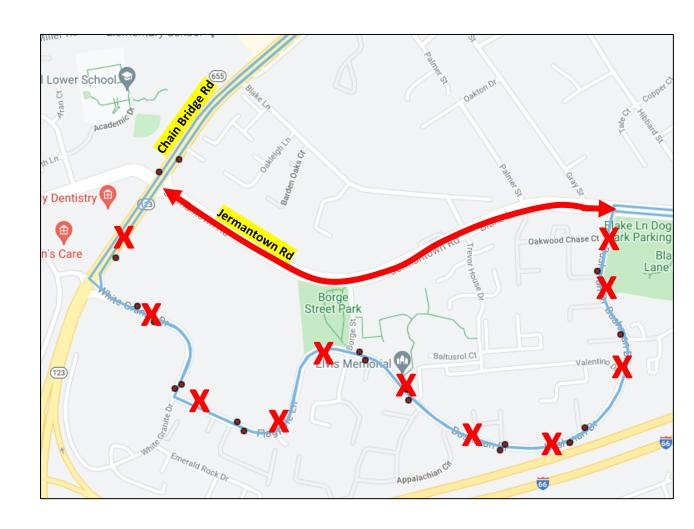
CCW: From Chain Bridge Rd,

- LEFT on Jermantown Rd
- CONTINUE on Blake Ln
- Resume regular route.

CW: From Blake Ln,

- CONTINUE on Jermantown Rd
- RIGHT on Chain Bridge Rd
- Resume regular route.

Route 466



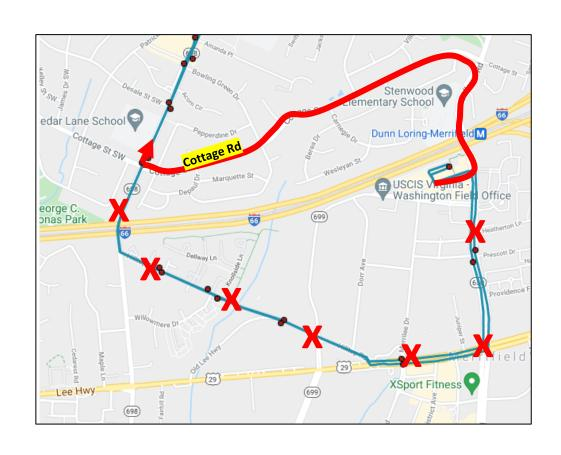


Route 467 NB

Bypass Prosperity Ave and Hilltop Road.

From Dunn Loring Metro Station,

- LEFT on Avenir Pl
- LEFT on Gallows Rd
- LEFT on Cottage St
- Resume regular route.



Route 467 SB



Bypass Hilltop Road and Prosperity Ave.

From Bowling Green Dr,

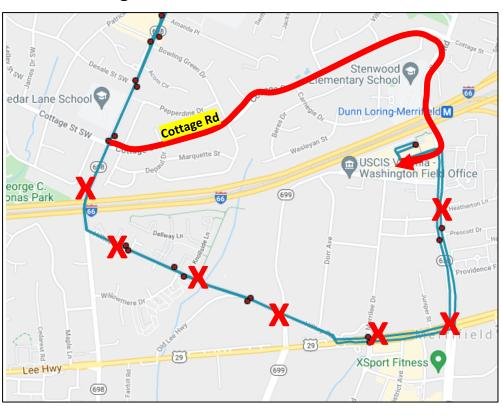
- LEFT on Cottage St
- RIGHT on Gallows Rd
- RIGHT on Avenir Pl
- RIGHT Dunn Loring Metro

Bypass Tysons One PI (uphill section).

After leaving Tysons Metro,

- LEFT on Tysons One Pl
- LEFT on Westpark Dr
- LEFT on Galleria Dr
- RIGHT on Tysons Blvd
- LEFT on International Dr
- CONTINUE on Gallows Rd
- Resume regular route.



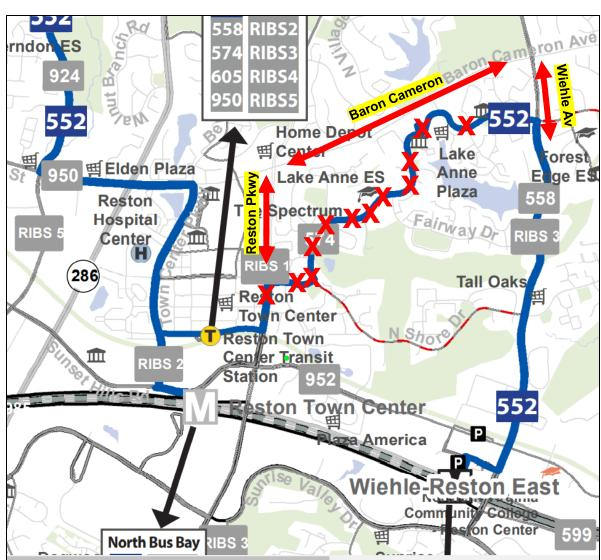




Bypass Temporary Rd and North shore Drive Road Drive.

Alternative: Reston Pkwy,

- EB: From Reston Center Transit
 - Left on Reston Pkwy Sunset Hill Rd
 - Right Baron Cameron Ave
 - Right on Wiehle Av and resume route
- WB: From Wiehle-Reston East Bus Vault
 - Left on Wiehle Av
 - Left on Baron Cameron Av
 - Left on Reston Pkwy and resume route

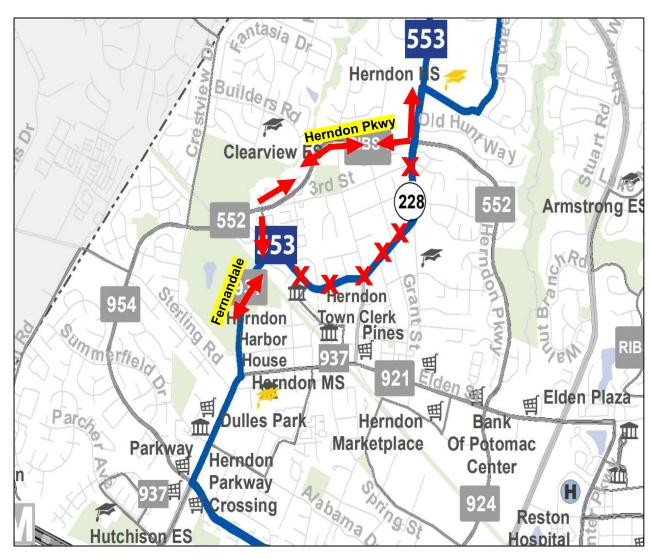




Bypass Park Av and Dranesville Rd.

Alternative : Herndon Pkwy

- SB: Right on Herndon Pkwy
- Left on Ferndale Av and resume route
- NB: Continue Ferndale Av and then make right on Herndon Pkwy
- Left Dranesville Rd and then resume route

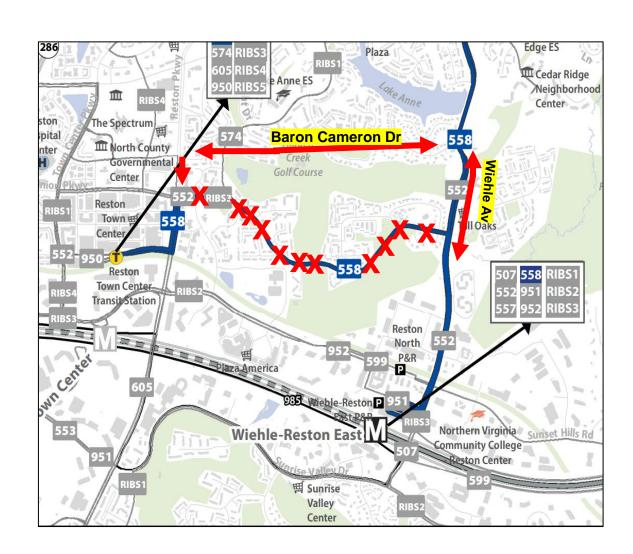




Bypass Temporary Rd and North shore Drive.

Alternative: Sunset Hill Rd

- NB: From Reston Town Center Transit
 - Left Reston Parkway
 - Right Baron Cameron Dr
 - Right on Wiehle Av
- SB: From Wiehle Metro
 - Left on Baron Cameron Dr
 - Left on Reston Parkway and resume route



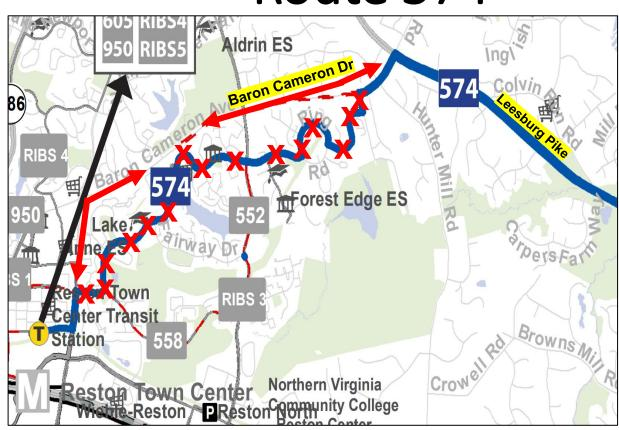


Bypass Temporary Rd, North shore Drive, Ring Rd, Hunt Club Rd and Lake Fairfax Drive

Alternative : Reston Pkw to Baron Cameron

- EB: From Reston Town Center Transit
 - Left Reston Parkway and continue straight
 - Right on Baron Cameron Av and resume route
- WB: From Leesburg Pike
 - Left on Baron
 Cameron and then
 Continued on Baron
 Cameron
 - Left on Reston
 Parkway and resume route

Route 574





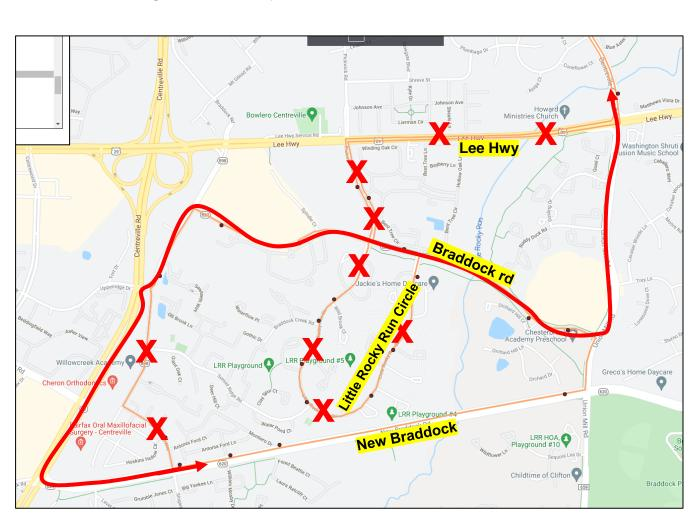
Bypass Little Rocky Run Circle, Singletons Way, and Pickwick Road

AM - From New Braddock Road:

- RIGHT on Centreville Rd
- RIGHT on Old Centreville Rd
- RIGHT on Braddock Rd
- LEFT on Union Mill Rd
- CONTINUE on Centreville Farms Rd
- Resume regular route.

PM – From Centreville Farms Rd:

- CROSS over Lee Hwy/Rt. 29
- CONTINUE on Union Mill Rd
- RIGHT on New Braddock Rd
- RIGHT on Centreville Rd
- RIGHT on Braddock Rd
- CONTINUE on Braddock Rd





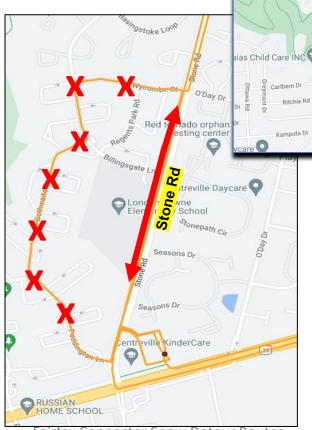
Bypass Sully Station Dr and Braddock Rd

• Stay on Westfields Blvd

Bypass Awbrey / Newton Patent and Braddock

- Stay on Stone Rd to Sully Park Dr
- Left on Sully Park Dr





Bypass Billingsgate, & Wycombe and Gothwaite

Stay on Stone Rd

Ormond Stone Middle School

Flatlick Stream Valley Park



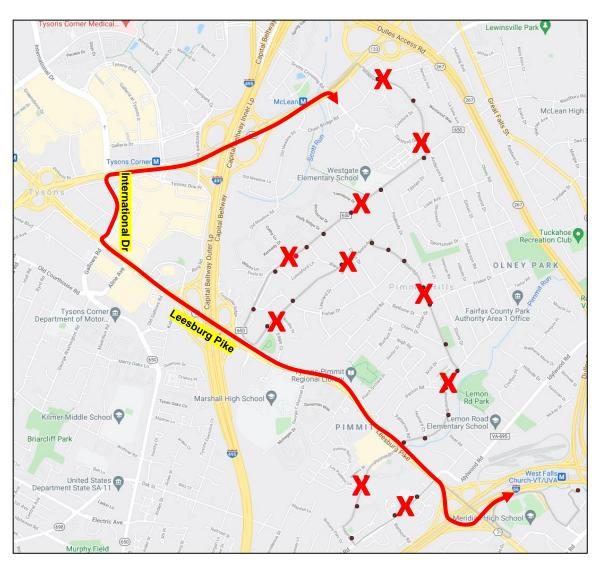
Bypass Idylwood Rd, Pimmit Dr, Griffith Rd, Lisle Ave, Magarity Rd, Anderson Rd.

NB: from Leesburg Pike

- CONTINUE on Leesburg Pk
- RIGHT on International Dr
- RIGHT on Chain Bridge Rd
- CONTINUE on Dolley Madison Blvd
- RIGHT on Colshire Dr

SB: from Colshire Dr

- LEFT on Dolley Madison Blvd
- CONTINUE on Chain Bridge Rd
- LEFT on International Dr
- LEFT on Leesburg Pk
- RIGHT on I-66 ramp
- LEFT on I-66 E / WFC ramp
- RIGHT on WFC ramp





Bypass Whittier Ave.

WB: From Chain Bridge Road,

- LEFT on Elm St
- Resume regular route.

EB: From Fleetwood Road,

- LEFT on Elm St
- RIGHT on Chain Bridge Rd
- Resume regular route.





Bypass Americana Dr, Patriot Dr, and Heritage Dr.

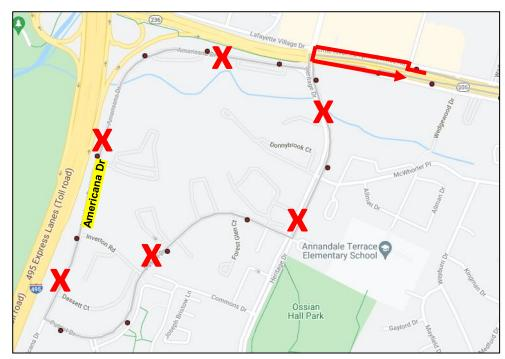
WB - From Little River Turnpike:

- RIGHT on Woodland Dr
- LEFT on Little River Turnpike Service
 Rd
- LEFT on Heritage Dr
- LEFT on Little River Turnpike

Bypass Seven Corners Transit Center (Sat/Sun ONLY):

EB – from Leesburg Pike:

- RIGHT on Sleepy Hollow Rd
- LEFT on Castle Pl
- LEFT on Castle Rd
- LEFT on Leesburg Pk
- RIGHT on Wilson Blvd
- Resume regular route



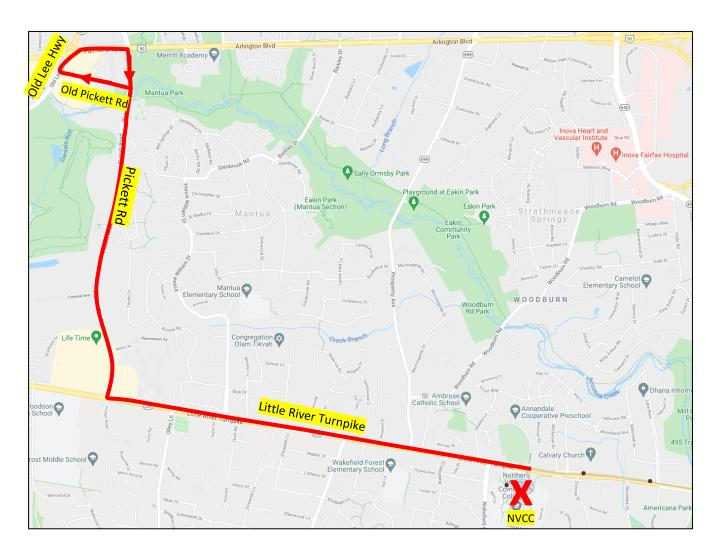




Bypass NVCC – Annandale.

WB - from Little River Turnpike:

- CONTINUE Little River Turnpike
- RIGHT on Pickett Rd
- LEFT on Old Pickett Rd
- RIGHT on Old Lee Hwy
- RIGHT on Fairfax Blvd
- RIGHT on Pickett Rd
- LEFT on Little River
 Tnpk
- CONTINUE on Little River Tnpk
- Resume regular route.

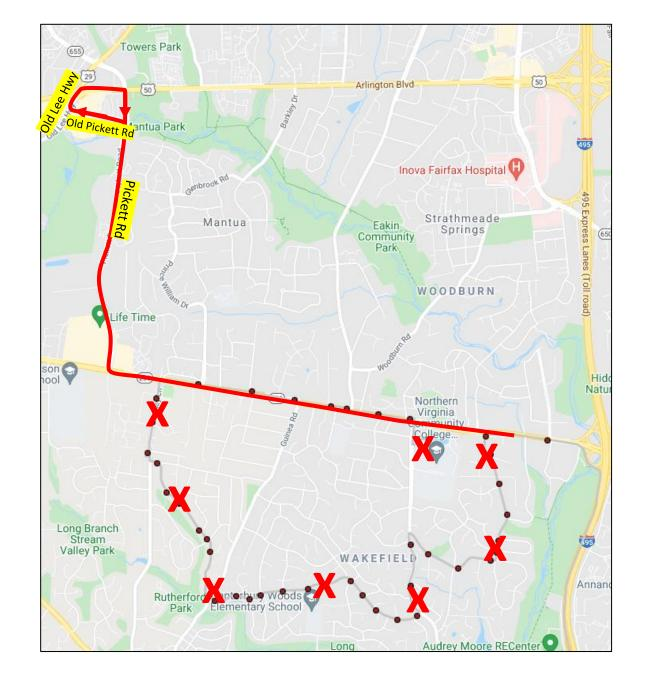




Bypass NVCC – Annandale, Duncan Dr, Toll House Rd, Braeburn Dr, and Olley Ln.

WB - from Little River Turnpike:

- CONTINUE Little River Turnpike
- RIGHT on Pickett Rd
- LEFT on Old Pickett Rd
- RIGHT on Old Lee Hwy
- RIGHT on Fairfax Blvd
- RIGHT on Pickett Rd
- LEFT on Little River Tnpk
- CONTINUE on Little River Tnpk
- Resume regular route.

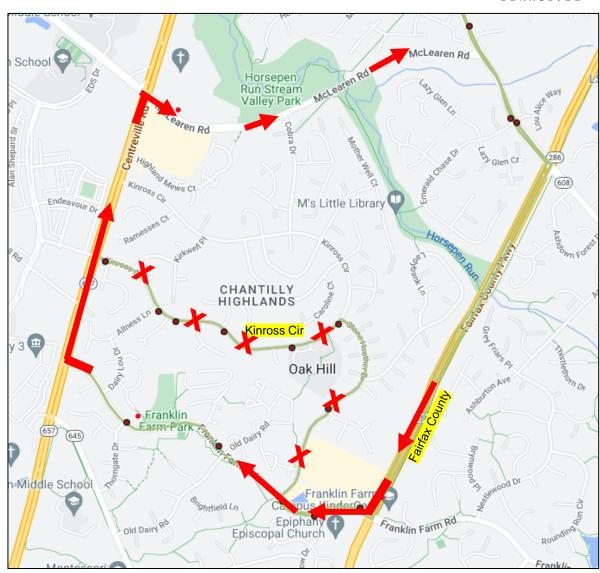




Bypass Kinross Circe and Stone Heather Dr

Alternative : Centreville Rd /McLaren Rd ,

- SB: Continued Franklin Farm Rd to Centreville Rd
 - Right on Centreville Rd
 - Right on McLaren Rd
 - Left on OX rd. and then resume route

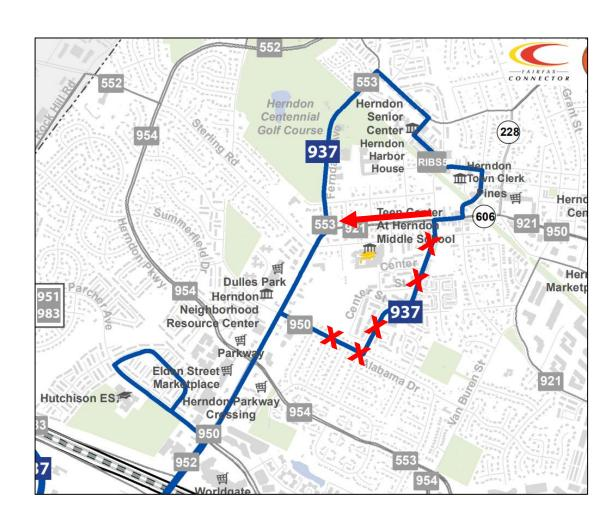




Bypass center Street, Florida Avenue and Alabama Drive

Alternative: Elden Street

 SB: Continued Elden street straight to Parcher Avenue and then resume route

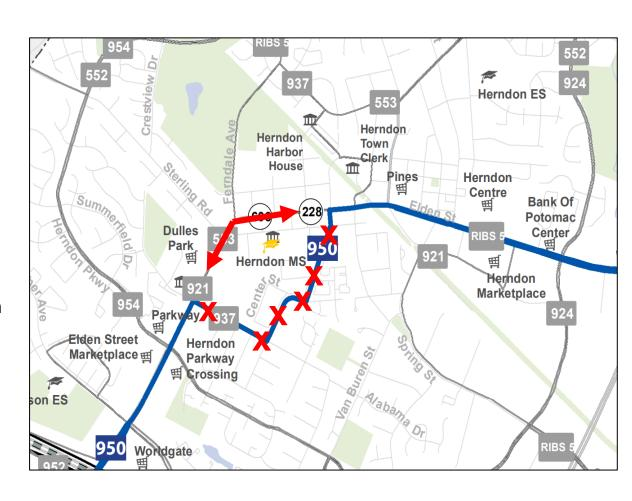




Bypass center Street, Florida Avenue and Alabama Drive

Alternative : Elden Street

 SB: Continued Elden street straight ahead instead and then resume route

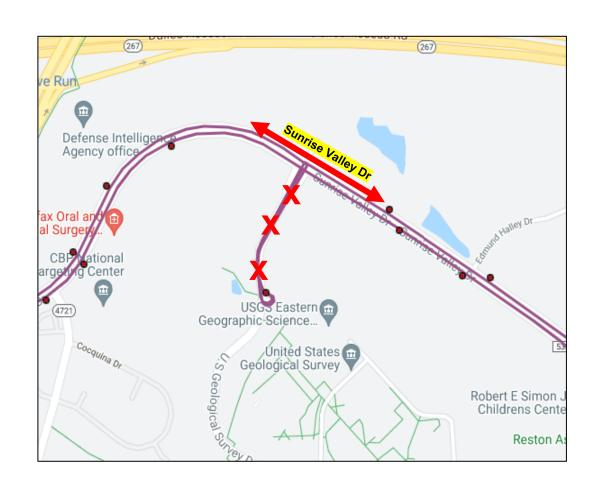




Bypass U.S Geological Survey Dr

Alternative : Sunrise Valley Drive

 SB: Continued Sunrise Valley Drive instead and then resume route

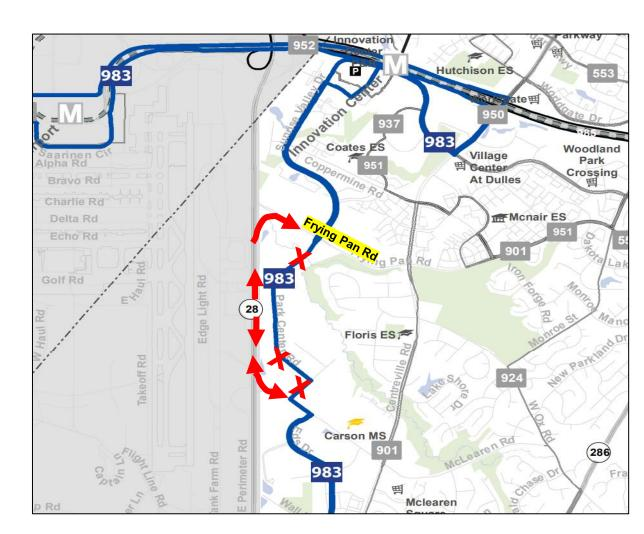




Bypass Towerview Rd and Park Center Rd

Alternative: Route 28

- NB: Continued Mclean Rd to Route 28 North
- Take Exit Frying Pan Rd
- Make left on Sunrise Valley Dr and then resume route
- SB: From Sunrise Valley Drive
- Make Right on Frying Pan Rd
- Take Exit 28 south (Keep left lane)
- Take exit Mclean Rd and then resume route





Bypass Temporary rd., North Shore Drive, Lake Anne Fellowship House and Becontree Ln/ Bypass Cedar Ridge Apt From Reston Town Center, (Clockwise)

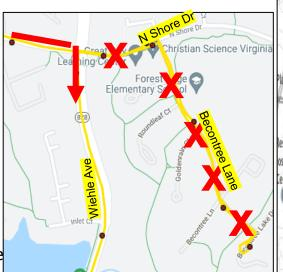
- Left on Reston Parkway
- Right Baron Cameron Av
- Right on Wiehle AV and resume route

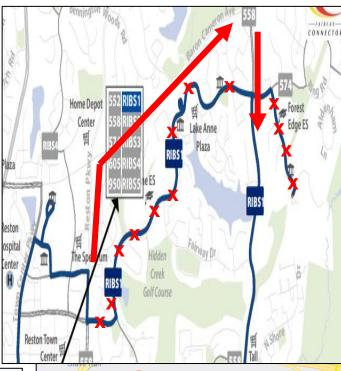
Bypass Hunters Wood Shopping Center.

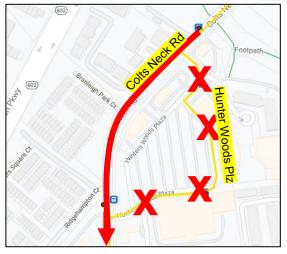
Stay on Colts Neck Rd

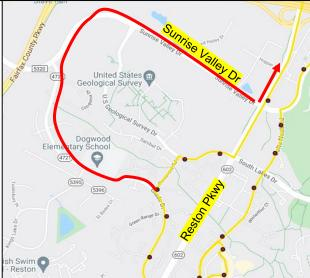
Bypass Pinecrest Road. From Glade Dr,

- Continue Glade Dr
- RIGHT on Sunrise Valley Dr
- LEFT on Reston Pkwy
- Resume regular route











Bypass Lake Anne Fellowship House.

Stay on North Shore Drive

Bypass Cedar Ridge Apts / Becontree Lane.

From Wiehle Avenue,

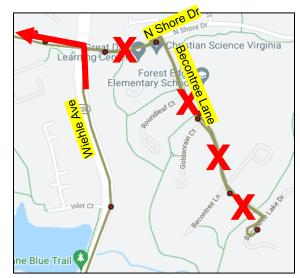
- LEFT on North Shore
- Resume regular route

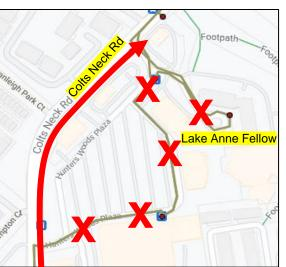
Bypass Hunters Wood Shopping Center.

Stay on Colts Neck Rd

Bypass Pinecrest Road. From Glade Dr,

- Continue Glade Dr
- RIGHT on Sunrise Valley Dr
- LEFT on Reston Pkwy
- Resume regular route









Bypass Northpoint Plaza.

From Lake Newport Dr,

- RIGHT on Reston Pkwy
- Resume regular route.



Bypass Stevenage Dr, Fountain Dr, Bennington Woods Rd, and Walnut Branch Rd.

From Reston Town Center,

- LEFT on Reston Pkwy
- LEFT on New Dominion Pkwy
- RIGHT on Fairfax County Pkwy / Rt 286
- RIGHT on Lake Newport Rd
- Resume regular route.







Bypass Station St, Center St, Fortnightly Boulevard, Grace St From Lake Newport Dr, Park Av

From Reston Town Center Transit Station Bay G,

- Continue Straight on Elden St
- RIGHT on Ferndale Ave
- RIGHT on Herndon Pkwy
- RIGHT on Dranesville Rd
- LEFT on Monroe St and then resume route

