

Fairfax County Board of Supervisors



Jeffrey C. McKay

Chairman

James R. Walkinshaw

Braddock District

Rodney L. Lusk

Lee District

Dalia A. Palchik

Providence District

John W. Foust

Dranesville District

Penelope A. Gross

Mason District

Pat Herrity

Springfield District

Walter L. Alcorn

Hunter Mill District

Daniel G. Storck

Mount Vernon District

Kathy L. Smith

Sully District

Bryan Hill

County Executive

Christina Jackson

Director

Department of Management and Budget

Rental Housing Complex Analysis 2019_®

Prepared by:

Economic, Demographic and Statistical Research

Xuemei Han Fatima Khaja



Economic, Demographic and Statistical Research Department of Management and Budget 12000 Government Center Parkway, Suite 561 Fairfax, Virginia 22035 DMBInfo@fairfaxcounty.gov https://www.fairfaxcounty.gov/demographics/

Publication Date: October 2020

CONTENTS

l.	RENTAL HOUSING COMPLEX ANALYSIS SUMMARY1		TABLE 12. Rental Housing Complex Analysis: Average Monthly Rent by Unit Type, Fairfax County, 2018 and 2019
II.	RENTAL HOUSING INVENTORY2		TARLE 12. Routel Housing Compley Applysics Average
	TABLE 1. Rental Housing Complex Analysis: Inventory of Total Units, Fairfax County, 2006 to 20192		TABLE 13. Rental Housing Complex Analysis: Average Monthly Rent by Structure Type, Fairfax County, 2018 and 2019
III.	VACANCY RATES3	V. :	SQUARE FOOTAGE
	TABLE 2. Rental Housing Complex Analysis: Total Units and Vacancy Rate, Fairfax County, 2006 to 2019		TABLE 14. Rental Housing Complex Analysis: Average Square Footage by Unit Type, Fairfax County, 2019 TABLE 15. Rental Housing Complex Analysis: Average Square Footage by Structure Type, Fairfax County, 2019. TABLE 16. Rental Housing Complex Analysis: Average Square Footage by Age of Complex, Fairfax County, 2019
	TABLE 5. Rental Housing Complex Analysis: Total Units and Vacancy Rate by Supervisor District, Fairfax County,		
	20194 TABLE 6. Rental Housing Complex Analysis: Vacancy		ENDIX A: Market Rate Rental Housing Data by Project e, Fairfax County, Virginia, January 20191
	Rates by Unit Type, Fairfax County, 20195 TABLE 7. Rental Housing Complex Analysis: Vacancy Rates by Structure Type, Fairfax County, 2019	Subs	ENDIX B: Rental Housing Data by Project Name - sidized Complexes, Fairfax County, Virginia, January
IV.	COST OF RENTAL HOUSING6		ENDIX C: Map of Market Rate Rental Housing: Number o
	TABLE 8. Rental Housing Complex Analysis: Average Monthly Rent by Year, Fairfax County, 2007 to 20196	Units	s by Supervisor District, Fairfax County, Virginia, January
	TABLE 9. Rental Housing Complex Analysis: Average Monthly Rent by Age of Complex, Fairfax County, 2018 and 20196	Units	ENDIX D: Map of Subsidized Rental Housing: Number of s by Supervisor District, Fairfax County, Virginia, January
	TABLE 10. Rental Housing Complex Analysis: Average Monthly Rent by Planning District, Fairfax County, 20197 TABLE 11. Rental Housing Complex Analysis: Average Monthly Rent by Supervisor District, Fairfax County, 2019.7	APP Rent	ENDIX E: Map of Market Rate Rental Housing: Average and Vacancy Rate by Planning District, Fairfax County, nia, January 20193

I. Rental Housing Complex Analysis Summary

This report presents the results of the January 2019 Fairfax County Rental Housing Complex Analysis. The Rental Housing Analysis covers the number of rental units, vacancy rates, square footage, and rental costs including all privately owned rental complexes and subsidized rental complexes in Fairfax County with five or more units. The inventory of rental units also includes condominiums where more than 90 percent of the total number of units are leased. These condominiums, however, are not included in the rent cost and vacancy analyses. The analysis supplies data as of January 2019.

Data from the 2019 Rental Housing Complex Analysis indicate that the total number of rental complex apartments and townhouses in Fairfax County was 81,501 units in January 2019. There were 1,980 more rental complex units in January 2019 than there were in January 2018, representing a 2.5 percent increase. Of the total units, 10,733 units were located in subsidized complexes.

The Workforce Dwelling Units (WDUs) and Affordable Dwelling Units (ADUs) rental program provides qualified households the opportunity to live at a reduced rent in some privately-owned and operated market rate apartments. There were 1,613 WDUs and ADUs in January 2019. About 46 percent of these ADUs and WDUs were one-bedroom units and 35 percent were two-bedroom units.

Average monthly rent in the county for complexes without rent subsidies was \$1,877 in January 2019. This is \$79 higher than that reported in January 2018, representing a 4.4 percent change.¹ The rents of these units are considered fair market rents.² The average fair market rent excludes subsidized units, affordable dwelling units, workforce housing units and senior units where rent includes meals. Average monthly rent for fair market rate rental housing units in Fairfax County ranges from \$1,515 for studio/efficiency units to a high of \$2,330 for three-bedroom units.

The vacancy rate for all rental complexes, those with and without subsidies, was estimated to be 6.0 percent as of January 2019. The 2019 vacancy rate was 0.2 percentage points higher than that in 2018 (5.8 percent).

¹ Rental costs were reported for 99.5 percent of the non-subsidized Fairfax County rental units. Square footage was provided by 99.9 percent of all Fairfax County rental units. This report uses the supervisor boundaries approved April 26, 2011.

² Affordable Dwelling Units (ADUs) and Workforce Dwelling Units (WDUs) are excluded from the fair market rent calculation.

II. Rental Housing Inventory

As of January 1, 2019 there were a total of 81,501 rental complex housing units in Fairfax County. There was an increase of 1,980 rental units on the market between January 2018 and January 2019. This equates to a 2.5 percent increase of rental complex units during 2018.



TABLE 1 Rental Housing Complex Analysis Inventory of Total Units Fairfax County, 2006 to 2019

Inventory				
	Units	Net Change	Percent Change	
2006	62,156	n/a	n/a	
2007	62,182	26	0.0%	
2008	64,316	2,134	3.4%	
2009	65,571	1,255	2.0%	
2010	66,327	756	1.2%	
2011	67,485 ¹	1,158	1.7%	
2012	68,396	911	1.3%	
2013	69,547	1,151	1.7%	
2014	71,670	2,123	3.1%	
2015	74,091	2,421	3.4%	
2016	77,403	3,312	4.5%	
2017	79,638	2,235	2.9%	
2018	79,521	-117	-0.15%	
2019	81.501	1.980	2.5%	

Source: Fairfax County Department of Management and Budget.

Note: Figures do not include units leased by individual owners.

¹ Starting in 2011, units from condominiums where 90% or more of their units are leased are included.

III. Vacancy Rates

TABLE 2 Rental Housing Complex Analysis: Total Units and Vacancy Rate Fairfax County, 2006 to 2019

Year	Units	Vacancy Rate
2006	62,156	6.0%
2007	62,182	5.9%
2008	64,316	6.8%
2009	65,571	8.2%
2010	66,327	6.2%
2011	67,485	5.0%
2012	68,396	5.5%
2013	69,547	5.6%
2014	71,670	7.6%
2015	74,091	7.6%
2016	77,403	8.1%
2017	79,638	5.3%
2018	79,521	5.8%
2019	81,501	6.0%

Source: Fairfax County Department of Management and Budget.

Note: Figures do not include units leased by individual owners. Not all complexes provide information on vacancies. Vacancy rates are calculated using information from those complexes that provide vacancy information.

TABLE 3 Rental Housing Complex Analysis: Vacancy Rates by Age of Complex Fairfax County, 2019

Age of Complex	Units	Vacancy Rate
Less than 6 Years	12,191	12.7%
6 to 10 Years	4,144	5.0%
11 to 15 Years	4,692	4.6%
16 to 20 Years	7,609	3.5%
Over 20 Years	52,865	5.0%
Fairfax County	81,501	6.0%

Source: Fairfax County Department of Management and Budget.

Note: Figures do not include units leased by individual owners. Vacancy rates are calculated on all complexes, with or without subsidies. Not all complexes provide information on vacancies. Vacancy rates are calculated using information from those complexes that provide vacancy information.

TABLE 4 Rental Housing Complex Analysis: Total Units and Vacancy Rate by Planning District Fairfax County, 2019

Planning District	Units	Vacancy Rate
Annandale	3,962	5.5%
Baileys	5,880	4.2%
Bull Run	6,336	5.2%
Fairfax	8,283	4.3%
Jefferson	9,030	5.9%
Lincolnia	2,945	3.6%
Lower Potomac	2,444	7.2%
McLean	6,577	6.1%
Mount Vernon	11,212	5.1%
Pohick	954	5.8%
Rose Hill	2,609	5.3%
Springfield	1,730	3.8%
Upper Potomac	16,317	9.5%
Vienna	3,222	3.3%
Fairfax County	81,501	6.0%

Source: Fairfax County Department of Management and Budget.

Note: Figures do not include units leased by individual owners. Vacancy rates are calculated on all complexes, with or without subsidies, which provided vacancy information.

TABLE 5 Rental Housing Complex Analysis: Total Units and Vacancy Rate by Supervisor District Fairfax County, 2019

Supervisor District	Units	Vacancy Rate
Braddock	5,348	4.5%
Dranesville ¹	6,690	5.2%
Hunter Mill ²	10,854	11.3%
Lee	9,029	6.4%
Mason	12,001	4.4%
Mount Vernon	9,116	4.4%
Providence	19,138	5.4%
Springfield	4,869	6.2%
Sully	4,456	4.9%
Fairfax County	81,501	6.0%

Source: Fairfax County Department of Management and Budget.

Note: Figures do not include units leased by individual owners. Vacancy rates are calculated on all complexes, with or without subsidies, which provided vacancy information.

¹ Includes the Town of Herndon.

² Includes the Town of Vienna.

TABLE 6 Rental Housing Complex Analysis: Vacancy Rates by Unit Type Fairfax County, 2019

Unit Type	Units	Vacancy Rate
Studio/Efficiency	2,359	7.8%
1 Bedroom	29,453	6.3%
1 Bedroom/Den	4,527	6.4%
2 Bedrooms	33,665	6.0%
2 Bedrooms/Den	4,489	5.8%
3 Bedrooms	6,142	4.7%
3 Bedrooms/Den	563	4.7%
4 Bedrooms	303	3.3%
Fairfax County	81,501	6.0%

Source: Fairfax County Department of Management and Budget.

Note: Figures do not include units leased by individual owners. Vacancy rates are calculated on all complexes, with or without subsidies, which provided vacancy information. Vacancy rates are provided by complex. Vacancy rates are assumed to be the same for each unit type per complex.

TABLE 7 Rental Housing Complex Analysis: Vacancy Rates by Structure Type Fairfax County, 2019

Structure Type	Units	Vacancy Rate
Low-Rise	58,343	4.9%
Mid-Rise	8,694	10.7%
High-Rise	10,999	8.8%
Townhouse	3,465	3.8%
Fairfax County	81,501	6.0%

Source: Fairfax County Department of Management and Budget.

Note: Figures do not include units leased by individual owners. Vacancy rates are calculated on all complexes, with or without subsidies, which provided vacancy information.

Definitions:

Low-rise or garden structure is 1 to 4 stories.

Mid-rise structure is 5 to 8 stories.

High-rise structure is 9 or more stories.

Townhouse is usually a multi-story, single-family dwelling attached structure containing a common wall.

IV. Cost of Rental Housing

TABLE 8 Rental Housing Complex Analysis: Average Monthly Rent by Year Fairfax County, 2007 to 2019

Year	Average Monthly Rent	Percent Change
2007	\$1,311	n/a¹
2008	\$1,341	2.3%
2009	\$1,375	2.5%
2010	\$1,383	0.6%
2011	\$1,433	3.6%
2012	\$1,546 ²	7.9% ¹
2013	\$1,590	2.8%
2014	\$1,640	3.1%
2015	\$1,687	2.9%
2016	\$1,750	3.7%
2017	\$1,788	2.2%
2018	\$1,798	0.6%
2019	\$1,877	4.4%

Source: Fairfax County Department of Management and Budget.

Note: Average monthly rents are based on units located in major rental housing complexes having five or more units. Units leased by individual owners are not included. Privately owned subsidized housing units as well as publicly owned rental units are excluded from the rent calculations.

TABLE 9 Rental Housing Complex Analysis: Average Monthly Rent by Age of Complex Fairfax County, 2018 and 2019

	Average Monthly Rent			
Age of Complex	2018	2019	Percent Change	
Less than One Year	\$2,263	\$2,736	20.9%	
1 to 5 Years	\$2,292	\$2,321	1.3%	
6 to 10 Years	\$1,997	\$2,076	4.0%	
11 to 15 Years	\$1,992	\$2,001	0.5%	
16 to 20 Years	\$1,836	\$1,911	4.1%	
Over 20 Years	\$1,642	\$1,710	4.1%	
Fairfax County	\$1,798	\$1,877	4.4%	

Source: Fairfax County Department of Management and Budget.

Note: Figures do not include units leased by individual owners, public housing units, and privately owned subsidized housing complexes.

¹ Due to a change in methodology, the percent change from the prior year is not comparable.

² Starting in 2012, the market rate rental calculation does not include Affordable Dwelling Units (ADUs) or Workforce Dwelling Units (WDUs).

TABLE 10 Rental Housing Complex Analysis: Average Monthly Rent by Planning District Fairfax County, 2019

Planning District	Units	Average Monthly Rent
Annandale	3,962	\$1,763
Baileys	5,880	\$1,702
Bull Run	6,336	\$1,744
Fairfax	8,283	\$1,837
Jefferson	9,030	\$1,911
Lincolnia	2,945	\$1,805
Lower Potomac	2,444	\$1,727
McLean	6,577	\$2,329
Mount Vernon	11,212	\$1,610
Pohick	954	\$1,857
Rose Hill	2,609	\$1,892
Springfield	1,730	\$1,654
Upper Potomac	16,317	\$2,043
Vienna	3,222	\$1,866
Fairfax County	81,501	\$1,877

Source: Fairfax County Department of Management and Budget.

Note: Figures do not include units leased by individual owners. Rental costs were reported for 99.5 percent of the non-subsidized Fairfax County rental units. Not all complexes provided information.

TABLE 11 Rental Housing Complex Analysis: Average Monthly Rent by Supervisor District Fairfax County, 2019

Supervisor District	Units	Average Monthly Rent
Braddock	5,348	\$1,841
Dranesville ¹	6,690	\$1,894
Hunter Mill ²	10,854	\$2,116
Lee	9,029	\$1,684
Mason	12,001	\$1,746
Mount Vernon	9,116	\$1,667
Providence	19,138	\$2,040
Springfield	4,869	\$1,794
Sully	4,456	\$1,789
Fairfax County	81,501	\$1,877

Source: Fairfax County Department of Management and Budget.

Note: Figures do not include units leased by individual owners. Rental costs were reported for 99.5 percent of the non-subsidized Fairfax County rental units. Not all complexes provided information.

¹ Includes the Town of Herndon.

² Includes the Town of Vienna.

TABLE 12
Rental Housing Complex Analysis:
Average Monthly Rent by Unit Type
Fairfax County, 2018 and 2019

11.14.7	P	nt	
Unit Type	2018	2019	Percent Change
Studio/Efficiency	\$1,456	\$1,513	3.9%
1 Bedroom	\$1,608	\$1,675	4.2%
1 Bedroom/Den	\$1,718	\$1,758	2.3%
2 Bedrooms	\$1,906	\$1,996	4.7%
2 Bedrooms/Den	\$1,949	\$2,061	5.7%
3 Bedrooms	\$2,227	\$2,329	4.6%
3 Bedrooms/Den	\$2,124	\$2,262	6.5%
4 Bedrooms	\$2,113	\$2,311	9.4%
Fairfax County	\$1,798	\$1,877	4.4%

Source: Fairfax County Department of Management and Budget.

Note: Figures do not include units leased by individual owners, public housing units, and privately owned subsidized housing complexes.

TABLE 13 Rental Housing Complex Analysis: Average Monthly Rent by Structure Type Fairfax County, 2018 and 2019

Structure		nt	
Туре	2018	2019	Percent Change
Low-Rise	\$1,699	\$1,754	3.2%
Mid-Rise	\$2,160	\$2,159	0.0%
High-Rise	\$1,998	\$2,192	9.7%
Townhouse	\$2,064	\$2,141	3.7%
Fairfax County	\$1,798	\$1,877	4.4%

Source: Fairfax County Department of Management and Budget.

Note: Figures do not include units leased by individual owners, public housing units, and privately owned subsidized housing complexes.

Definitions:

Low-rise or garden structure is 1 to 4 stories.

Mid-rise structure is 5 to 8 stories.

High-rise structure is 9 or more stories.

Townhouse is usually a multi-story, single-family dwelling attached structure containing a common wall.

V. Square Footage

TABLE 14
Rental Housing Complex Analysis:
Average Square Footage by Unit Type
Fairfax County, 2019

Unit Type	Units	Average Square Footage
Studio/Efficiency	2,359	543
1 Bedroom	29,453	736
1 Bedroom/Den	4,527	874
2 Bedrooms	33,665	1,021
2 Bedrooms/Den	4,489	1,123
3 Bedrooms	6,142	1,230
3 Bedrooms/Den	563	1,339
4 Bedrooms	303	1,220
Fairfax County	81,501	920

Source: Fairfax County Department of Management and Budget.

Note: Figures do not include units leased by individual owners. Square footage is calculated on all complexes, with or without subsidies.

TABLE 15 Rental Housing Complex Analysis: Average Square Footage by Structure Type Fairfax County, 2019

Structure Type	Units	Average Square Footage
Low-Rise	58,343	914
Mid-Rise	8,694	868
High-Rise	10,999	914
Townhouse	3,465	1,177
Fairfax County	81,501	920

Source: Fairfax County Department of Management and Budget.

Note: Figures do not include units leased by individual owners. Square footage is calculated on all complexes, with or without subsidies.

Definitions:

Low-rise or garden structure is 1 to 4 stories.

Mid-rise structure is 5 to 8 stories.

High-rise structure is 9 or more stories.

Townhouse is usually a multi-story, single-family dwelling attached structure containing a common wall.

TABLE 16
Rental Housing Complex Analysis:
Average Square Footage by Age of Complex
Fairfax County, 2019

Age of Complex	Units	Average Square Footage
Less than 6 Years	12,191	911
6 to 10 Years	4,144	932
11 to 15 Years	4,692	954
16 to 20 Years	7,609	1,020
Over 20 Years	52,865	904
Fairfax County	81,501	920

Source: Fairfax County Department of Management and Budget.

Note: Figures do not include units leased by individual owners. Square footage calculated on all complexes, with or without subsidies.

Project Name	Map Re	ference Number		Structure Type	Supervisor District	Planning District	Total Units
2243 HUNTINGTON AV	0831 08			Low-Rise	MOUNT VERNON	MOUNT VERNON	11
8 APTS	0502 01	0040	1958	Low-Rise	PROVIDENCE	JEFFERSON	8
ABBOTTS RUN	1004 01	0002	1988	Low-Rise	MOUNT VERNON	MOUNT VERNON	248
ADAIRE APARTMENTS	0293 35	С	2015	High-Rise	PROVIDENCE	MCLEAN	400
ADARA HERNDON	0163 11	0003	2000	Low-Rise	DRANESVILLE	UPPER POTOMAC	392
ALISTER FALLS CHURCH APTS	0401 01	0044A	1966	Low-Rise	PROVIDENCE	JEFFERSON	176
AMBERLEIGH APARTMENTS	0494 01	0057B	1968	Low-Rise	PROVIDENCE	FAIRFAX	481
AMBERLEIGH APARTMENTS	0494 01	0057B	1968	Townhouse	PROVIDENCE	FAIRFAX	270
APERTURE APARTMENTS	0174 19	A	2017	Mid-Rise	HUNTER MILL	UPPER POTOMAC	421
ARBOR PARK NORTH	0721 01	0044A	1966	Low-Rise	MASON	LINCOLNIA	241
ARBOR PARK NORTH	0721 01	0044A	1966	Townhouse	MASON	LINCOLNIA	170
ARBOR PARK SOUTH	0721 01	0044	1965	Low-Rise	MASON	LINCOLNIA	258
ARBOR PARK SOUTH	0721 01	0044	1965	Townhouse	MASON	LINCOLNIA	182
ARBOR TERRACE AT HERNDON	0063 01	0011	2006	Low-Rise	DRANESVILLE	UPPER POTOMAC	80
ARBORS @ FAIR LAKES	0561 08	0002A	1987	Low-Rise	SPRINGFIELD	BULL RUN	282
ARROWOOD PARC	0383 01	0049	1966	Low-Rise	HUNTER MILL	VIENNA	300
ASHFORD MEADOWS	0251 01	0003J	1997	Low-Rise	HUNTER MILL	UPPER POTOMAC	440
ASHTON @ DULLES CORNER APTS	0154 01	0013F1	2007	Low-Rise	DRANESVILLE	UPPER POTOMAC	171
ASHTON @ DULLES CORNER APTS	0154 01	0013F2	2007	Low-Rise	DRANESVILLE	UPPER POTOMAC	282
ASSEMBLY DULLES (POINT DULLES)	0154 01	0022E	2000	Low-Rise	DRANESVILLE	UPPER POTOMAC	236
ASSEMBLY DULLES (POINT DULLES)	0154 01	0022E	2000	Townhouse	DRANESVILLE	UPPER POTOMAC	92
ASSEMBLY HERNDON	0163 01	0023B	1990	Low-Rise	HUNTER MILL	UPPER POTOMAC	283
AVALON @ PARK CREST	0294 07	Е	2012	Mid-Rise	PROVIDENCE	MCLEAN	354
AVALON CRESCENT GARDENS	0294 07	В	1997	Low-Rise	PROVIDENCE	MCLEAN	384

Project Name	Map Reference Number	Year S Built T	Structure Type	Supervisor District	Planning District	Total Units
AVALON CRESCENT THS	0294 07 B		Townhouse	PROVIDENCE	MCLEAN	174
AVALON MOSAIC APTS	0493 38030003A	2013 N	Mid-Rise	PROVIDENCE	JEFFERSON	531
AVALON RESTON LANDING	0171 12 0008	1999 L	Low-Rise	HUNTER MILL	UPPER POTOMAC	403
AVANT AT RESTON TOWN CTR APTS	0173 20 0300	2014 H	High-Rise	HUNTER MILL	UPPER POTOMAC	359
AVENIR PLACE APTS PH 1 & 2	0491 32 0001	2014 N	Mid-Rise	PROVIDENCE	JEFFERSON	249
AVENIR PLACE APTS PH 3	0491 32 0003	2015 N	Mid-Rise	PROVIDENCE	JEFFERSON	379
BAILEY HOUSE	0612 01 0070	1965 N	Mid-Rise	MASON	BAILEYS	49
BAILEYS CROSSING APTS	0623 01 0014A	2010 N	Mid-Rise	MASON	BAILEYS	414
BARCROFT PLAZA APTS	0614 01 0158	1966 L	Low-Rise	MASON	BAILEYS	196
BARCROFT VIEW APTS	0614 01 0021	1963 L	Low-Rise	MASON	BAILEYS	370
BEACON AT GROVETON APTS/RETAIL	0931 38010001A	2012 N	Mid-Rise	LEE	MOUNT VERNON	290
BEACON HILL APT I	0922 01 0016A	1966 L	Low-Rise	LEE	MOUNT VERNON	506
BEACON HILL APT II	0922 01 0016E	1973 L	Low-Rise	LEE	MOUNT VERNON	221
BELL FAIR OAKS APTS	0561 01 0015A	1989 L	Low-Rise	SPRINGFIELD	FAIRFAX	246
BELVOIR PLAZA APTS	1092 02 0005	1963 L	Low-Rise	MOUNT VERNON	MOUNT VERNON	45
BELVOIR SQUARE APARTMENTS	1091 01 0016A	2017 N	Mid-Rise	MOUNT VERNON	LOWER POTOMAC	282
BENT TREE APTS	0544 01 0114	1988 L	Low-Rise	SULLY	BULL RUN	584
BENT TREE APTS	0544 01 0115	1989 L	Low-Rise	SULLY	BULL RUN	164
BERKDALE APTS	0161 02 0011B	1972 I	Low-Rise	DRANESVILLE	UPPER POTOMAC	184
BREN MAR APTS	0811 01 0007B	1960 L	Low-Rise	MASON	LINCOLNIA	134
BURKESHIRE COMMONS	0772 01 0060A	1986 L	Low-Rise	BRADDOCK	POHICK	360
CAMDEN @ DULLES STATION APTS	0154 05 0007A1	2007 L	Low-Rise	DRANESVILLE	UPPER POTOMAC	382
CAMDEN @ FAIRFAX CORNER-MANOR	0562 01 0075A	2005 L	Low-Rise	BRADDOCK	FAIRFAX	203
CAMDEN @ FAIRFAX CORNER-MANOR	0562 01 0075A	2005 T	Townhouse	BRADDOCK	FAIRFAX	22

Project Name	Map Reference Number	Year Structure Built Type	e Supervisor District	Planning District	Total Units
CAMDEN @ FFX CRNR-COURTYARD	0561 01 0047E	2006 Low-Rise	BRADDOCK	FAIRFAX	248
CAMDEN @ FFX CRNR-COURTYARD	0561 01 0047E	2006 Townhous	e BRADDOCK	FAIRFAX	10
CAMDEN FAIR LAKES APTS	0454 01 0024F	1998 Low-Rise	SPRINGFIELD	BULL RUN	494
CAMDEN FAIR LAKES APTS	0454 01 0024F	1998 Townhous	e SPRINGFIELD	BULL RUN	36
CAMDEN MONUMENT PLACE	0463 01 0036E	2007 Low-Rise	SPRINGFIELD	FAIRFAX	368
CANTERBURY SQUARE	1091 01 0002	1964 Low-Rise	MOUNT VERNON	LOWER POTOMAC	76
CARLYN HILL APTS	0621 01 0003	1962 Low-Rise	MASON	BAILEYS	74
CARYDALE VILLAGE TH/GARDEN MIX	1012 01 0010B	1966 Townhous	e LEE	MOUNT VERNON	104
CAVALIER CLUB APTS W ARL LAND	0513 01 0043	1965 High-Rise	MASON	BAILEYS	220
CHARTER OAK 1A1	0172 22 0001A1	1970 Low-Rise	HUNTER MILL	UPPER POTOMAC	60
CHARTER OAK 1A2	0172 22 0001A2	1970 Low-Rise	HUNTER MILL	UPPER POTOMAC	202
CHELSEA SQUARE APTS	0802 01 0020A	1964 Low-Rise	LEE	SPRINGFIELD	166
CHERRY ARMS APTS	0933 01 0001	1965 Low-Rise	MOUNT VERNON	MOUNT VERNON	168
CHURCHILL APTS	0501 01 0038	1966 Low-Rise	PROVIDENCE	JEFFERSON	150
CIMMARON OAKS	0474 25	1989 Townhous	e PROVIDENCE	FAIRFAX	32
CIRCLE TOWERS	0484 01 0003	1973 High-Rise	PROVIDENCE	VIENNA	552
CIRCLE TOWERS	0484 01 0003	1973 Townhous	e PROVIDENCE	VIENNA	52
CITYSIDE AT HUNTINGTONTOWER I	0833 01 0090B	1964 High-Rise	MOUNT VERNON	MOUNT VERNON	345
CITYSIDE AT HUNTINGTONTOWER II	0833 01 0090	1974 High-Rise	MOUNT VERNON	MOUNT VERNON	223
COLUMBIA VIEW APTS	0612 01 0066	1962 Low-Rise	MASON	BAILEYS	53
COLVIN WOODS APTS PH 1	0181 01 0009A	1979 Low-Rise	HUNTER MILL	UPPER POTOMAC	74
COLVIN WOODS APTS PH II	0181 01 0008A	1980 Low-Rise	HUNTER MILL	UPPER POTOMAC	185
COMSTOCK BLVD RESTON APTS	0174 01 0017L1	2015 Mid-Rise	HUNTER MILL	UPPER POTOMAC	448
COSMOPOLITAN AT LORTON STATION	1072 01 0043C1	2006 Low-Rise	MOUNT VERNON	LOWER POTOMAC	251

Project Name	Map Reference Number	Year Structure Built Type	Supervisor District	Planning District	Total Units
COSMOPOLITAN AT RESTON TOWN CE	0171 16 0018B4	2006 High-Rise	HUNTER MILL	UPPER POTOMAC	289
COURTS @ FAIROAKS	0561 01 0024A	1989 Low-Rise	SPRINGFIELD	FAIRFAX	364
COURTS AT DULLES	0154 01 0022J	2000 Low-Rise	DRANESVILLE	UPPER POTOMAC	411
COURTS AT HUNTINGTON STA PH 1	0833 41 C1	2009 Low-Rise	MOUNT VERNON	MOUNT VERNON	202
COURTS AT HUNTINGTON STA PH 2	0833 42 C1	2011 Low-Rise	MOUNT VERNON	MOUNT VERNON	219
COURTS OF MT VERNON	1014 06 0016A	1967 Low-Rise	MOUNT VERNON	MOUNT VERNON	168
CRYSTAL WOODS APTS	0723 01 0054	1966 Low-Rise	MASON	LINCOLNIA	344
DEVONSHIRE SQUARE APTS	0392 01 0050	1967 Low-Rise	PROVIDENCE	JEFFERSON	83
DISCOVERY SQUARE APARTMENTS	0244 01 0006Н	2015 Mid-Rise	SULLY	UPPER POTOMAC	342
DOLLEY MADISON EAST & IV	0392 01 0072	1968 Low-Rise	PROVIDENCE	MCLEAN	372
DOLLEY MADISON WEST	0392 01 0067	1966 Low-Rise	PROVIDENCE	MCLEAN	209
DULLES GREENE-PHASE I	0161 01 0005B	2000 Low-Rise	DRANESVILLE	UPPER POTOMAC	270
DULLES GREENE-PHASE I	0161 01 0005B	2000 Townhous	e DRANESVILLE	UPPER POTOMAC	120
DULLES GREENE-PHASE II	0161 01 0010	2001 Low-Rise	DRANESVILLE	UPPER POTOMAC	416
DUNN LORING METRO APTS	0492 01 0041	2009 Low-Rise	PROVIDENCE	JEFFERSON	28
DWELL VIENNA METRO APTS	0484 01 0058	2007 Low-Rise	PROVIDENCE	VIENNA	251
EAST MEADOW APTS	0452 01 0037	1971 Low-Rise	SPRINGFIELD	BULL RUN	150
EAVES FAIR LAKES	0551 01 0030	1989 Low-Rise	SPRINGFIELD	BULL RUN	420
EAVES FAIRFAX TOWERS	0403 01 0004	1978 High-Rise	PROVIDENCE	JEFFERSON	415
EAVES TYSONS CORNER	0293 01 0035	1980 Low-Rise	HUNTER MILL	VIENNA	217
EDSALL GARDENS	0811 06 0003	1964 Low-Rise	MASON	LINCOLNIA	176
ELMS @ CENTREVILLE	0544 01 0083B	1988 Low-Rise	SULLY	BULL RUN	268
ELMS @ KINGSTOWNE	0913 01 0063C	1987 Low-Rise	LEE	ROSE HILL	294
ELMS @ OAKTON	0473 01 0029C	1987 Low-Rise	PROVIDENCE	FAIRFAX	313

Project Name	Map Reference Number	Year Structure Built Type	Supervisor District	Planning District	Total Units
EQR ELLIPSE	0561 15 0003	1990 Low-Rise	BRADDOCK	FAIRFAX	404
EQR WATERSIDE APTS	0171 01 0010	1985 Low-Rise	HUNTER MILL	UPPER POTOMAC	276
EXO (EXCELSIOR PARC) APTS	0174 01 0007B	2018 High-Rise	HUNTER MILL	UPPER POTOMAC	457
FAIRCHASE APTS	0561 22 M	2006 Low-Rise	BRADDOCK	FAIRFAX	392
FAIRFAX CIRCLE VILLA	0483 01 0028	1974 Low-Rise	PROVIDENCE	FAIRFAX	330
FAIRFAX VILLAGE APTS	0474 01 0019	1973 Low-Rise	PROVIDENCE	FAIRFAX	174
FAIRFIELD CROSSING	0494 01 0056D	1966 Low-Rise	PROVIDENCE	JEFFERSON	493
FAIRMONT GARDENS	0711 03 0001	1962 Low-Rise	MASON	ANNANDALE	389
FAIRWAY WEST II 214 UNITS	0172 19 0002A	1969 Low-Rise	HUNTER MILL	UPPER POTOMAC	214
FAIRWAYS EAST I 132 UNITS	0172 18 0001	1969 Low-Rise	HUNTER MILL	UPPER POTOMAC	132
FALLS@FLINT HILL APTS	0474 01 0001B1	2008 Low-Rise	PROVIDENCE	FAIRFAX	246
GABLES CENTREPOINTE	0463 26 A	2011 Low-Rise	SPRINGFIELD	FAIRFAX	120
GOLDEN GATE APTS	0623 01 0012	1961 Low-Rise	MASON	BAILEYS	184
GOODWIN PARK APT	0502 02 B1	1949 Low-Rise	PROVIDENCE	JEFFERSON	25
HADEN APARTMENTS BLDG A	0303 01 0006A	2015 High-Rise	PROVIDENCE	MCLEAN	222
HADEN APARTMENTS BLDG B	0303 01 0006A	2016 High-Rise	PROVIDENCE	MCLEAN	203
HALSTEAD SQ (ROCKWELL) BLDG 4	0492 01 0019A	2011 Mid-Rise	PROVIDENCE	JEFFERSON	242
HALSTEAD SQ BLDG 3 (THE LANES)	0492 01 0018A	2015 Mid-Rise	PROVIDENCE	JEFFERSON	198
HALSTEAD SQ(LOTUS & LOFT) 1, 2	0491 16 0014A	2012 Mid-Rise	PROVIDENCE	JEFFERSON	436
HARBOR PARK APTS	0114 22 0003	1996 Low-Rise	HUNTER MILL	UPPER POTOMAC	190
HARTLAND MANOR APTS	0492 01 0037	1967 Low-Rise	PROVIDENCE	JEFFERSON	60
HAVEN MT VERNON	1004 01 0011	1986 Low-Rise	MOUNT VERNON	MOUNT VERNON	216
HENLEY AT KINGSTOWNE APTS	0913 01 0063D	1989 Low-Rise	LEE	ROSE HILL	358
HIGHGATE AT THE MILE	0294 07010006A	2017 Mid-Rise	PROVIDENCE	MCLEAN	395

Project Name	Map Re	eference Number		Structure Type	Supervisor District	Planning District	Total Units
HILLWOOD MANOR APTS	0612 11			Low-Rise	MASON	BAILEYS	171
HILLWOOD SQUARE BY AVALON	0504 01	0044A	2015	Low-Rise	PROVIDENCE	JEFFERSON	330
HILLWOOD SQUARE BY AVALON	0504 01	0044A	2015	Townhouse	PROVIDENCE	JEFFERSON	54
HOLLY COURT APTS	0924 01	0021	1966	Low-Rise	LEE	MOUNT VERNON	89
HOLLY COURT APTS	0924 01	0021	1966	Townhouse	LEE	MOUNT VERNON	20
HOMESTEAD AT RESTON	0261 10	0010	1974	Low-Rise	HUNTER MILL	UPPER POTOMAC	200
HUNTINGTON GATEWAY APTS	0833 01	0076	1990	High-Rise	MOUNT VERNON	MOUNT VERNON	417
HUNTINGTON GATEWAY APTS	0833 01	0076	1990	Townhouse	MOUNT VERNON	MOUNT VERNON	26
ICON AT DULLES BUILDING I	0154 05	0002B	2014	Low-Rise	DRANESVILLE	UPPER POTOMAC	200
ICON AT DULLES BUILDING K	0154 05	0003A	2013	Low-Rise	DRANESVILLE	UPPER POTOMAC	257
IDYLWOOD VILLAGE WEST	0403 01	0002	1971	Low-Rise	PROVIDENCE	JEFFERSON	396
INTERNATIONAL APTS	0162 02	0121	1962	Low-Rise	DRANESVILLE	UPPER POTOMAC	90
JEFFERSON @ FAIR OAKS	0463 01	0036B	1995	Low-Rise	SPRINGFIELD	FAIRFAX	181
JEFFERSON GARDENS	0833 03	В	1950	Low-Rise	LEE	MOUNT VERNON	67
KINGS GARDENS APTS SEC 2	0824 01	0021	1969	Low-Rise	LEE	MOUNT VERNON	223
KINGS GARDENS APTS SEC I	0833 01	0007A	1965	Low-Rise	LEE	MOUNT VERNON	219
KINGSLEY COMMONS THS	0503 12	0001	1949	Townhouse	PROVIDENCE	JEFFERSON	404
LAKESIDE APTS I	0651 01	0003C	1988	Low-Rise	SULLY	BULL RUN	290
LAKESIDE APTS II	0651 01	0003D	1990	Low-Rise	SULLY	BULL RUN	396
LEE VALLEY APTS	0901 01	0029A	1968	Low-Rise	LEE	SPRINGFIELD	242
LIBERTY CREST APT LEASEHOLD	1071 09	L1	1910	Low-Rise	MOUNT VERNON	LOWER POTOMAC	165
LINCOLN @ FAIR OAKS APTS	0561 01	0013	1997	Low-Rise	SPRINGFIELD	FAIRFAX	282
LOFTS @ PARK CREST RES UNITS	0294 14	C1	2008	Mid-Rise	PROVIDENCE	MCLEAN	131
LOREN APARTMENTS	0513 01	0001D	2017	Mid-Rise	PROVIDENCE	JEFFERSON	171

Project Name	Map Reference Number	Year Struc Built Type		Planning District	Total Units
LOREN APARTMENTS	0513 01 0001D	2017 Townh		JEFFERSON	14
LUMEN APTS AT TYSONS	0293 01 0076B	2019 High-F	Rise PROVIDENCE	MCLEAN	398
MALLARD COURTS	1013 01 0005	1973 Low-R	Rise LEE	MOUNT VERNON	180
MARGATE MANOR APTS (PH 1)	0584 01 0052	1965 Low-R	Rise PROVIDENCE	FAIRFAX	117
MARGATE MANOR APTS (PH 2)	0584 01 0051	1971 Low-R	Rise PROVIDENCE	FAIRFAX	72
MARK AT DULLES STATION APTS	0154 05 0002A	2006 Mid-R	Rise DRANESVILLE	UPPER POTOMAC	113
MAYFAIR HOUSE APTS	0504 01 0041	1965 Low-R	Rise PROVIDENCE	JEFFERSON	208
MEADOW WOODS APT-NEW	0924 01 0020	1973 Low-R	Rise LEE	MOUNT VERNON	231
MEADOW WOODS APT-OLD	0924 01 0019B	1964 Low-R	Rise LEE	MOUNT VERNON	481
MERRIFIELD AT DUNN LORING	0492 01 0039	1968 Low-R	Rise PROVIDENCE	JEFFERSON	706
MODERA FAIRFAX RIDGE 150 UNITS	0562 01 0018A	2015 Low-R	Rise PROVIDENCE	FAIRFAX	150
MODERA FAIRFAX RIDGE 63 UNITS	0562 01 0019	2015 Low-R	Rise PROVIDENCE	FAIRFAX	63
MODERA MOSAIC BY MILLCREEK	0493 38040003	2015 Mid-R	Rise PROVIDENCE	JEFFERSON	251
MODERA MOSAIC MF BLDG F	0493 38050003	2018 Mid-R	Rise PROVIDENCE	JEFFERSON	121
MODERA MOSAIC MF BLDG G	0493 38060002	2018 Mid-R	Rise PROVIDENCE	JEFFERSON	101
MONROE PLACE APARTMENTS	0164 23 R	2007 Low-R	Rise HUNTER MILL	UPPER POTOMAC	202
MONTICELLO GARDENS	0503 01 0005B	1964 Low-R	Rise MASON	JEFFERSON	794
MORNINGSIDE APTS	0724 01 0011	1968 Low-R	Rise MASON	LINCOLNIA	506
MORNINGSIDE TOWERS	0724 01 0011	1969 Low-R	Rise MASON	LINCOLNIA	173
MOUNT VERNON SQUARE	0933 01 0030	1966 Low-R	Rise MOUNT VERNON	MOUNT VERNON	1,387
MT VERNON APTS	1014 01 0009	1964 Low-R	Rise LEE	MOUNT VERNON	184
MUNSON HILL TOWERS	0611 01 0011	1963 High-F	Rise MASON	BAILEYS	279
NOUVELLE APARTMENTS	0294 07 0001B	2015 High-F	Rise PROVIDENCE	MCLEAN	461
OAK LODGE APTS	1132 01 0069	1900 Low-R	Rise MOUNT VERNON	LOWER POTOMAC	13

Project Name	Map Reference Number	Year Structure Built Type	Supervisor District	Planning District	Total Units
OAKS OF WOODLAWN	1092 01 0012	1985 Low-Rise	MOUNT VERNON	MOUNT VERNON	175
OAKTON PARK APTS	0474 01 0020	1972 Low-Rise	PROVIDENCE	FAIRFAX	418
OLDE SALEM VILLAGE ONE	0612 01 0122	1948 Low-Rise	MASON	BAILEYS	222
OLDE SALEM VILLAGE ONE	0612 01 0122	1948 Townhouse	MASON	BAILEYS	36
OLDE SALEM VILLAGE TWO	0612 01 0121	1948 Low-Rise	MASON	BAILEYS	190
OVATION APTS/PARK CREST II	0294 07 F1	2014 High-Rise	PROVIDENCE	MCLEAN	300
OVERTURE FAIR RIDGE APTS 62+	0463 01 0014C	2018 Mid-Rise	SULLY	UPPER POTOMAC	200
PARK AVENUE APTS	0104 02 0014D	1964 Low-Rise	DRANESVILLE	UPPER POTOMAC	44
PARK PLACE @ VAN DORN	0812 01 0012D	2002 Low-Rise	LEE	ROSE HILL	285
PARKER AT HUNTINGTON METRO	0831 01 0034D	2015 Mid-Rise	MOUNT VERNON	MOUNT VERNON	360
PARKRIDGE GARDENS	0162 02 0123A	1989 Low-Rise	DRANESVILLE	UPPER POTOMAC	48
PARKRIDGE GARDENS	0162 02 0123	1964 Low-Rise	DRANESVILLE	UPPER POTOMAC	84
PARKRIDGE GARDENS	0162 02 0123	1964 Townhouse	DRANESVILLE	UPPER POTOMAC	12
PARLIAMENT VILLAGE-GARDEN	0711 01 0077	1971 Low-Rise	MASON	ANNANDALE	498
PARLIAMENT VILLAGE-HIGHRISE	0711 01 0077	1971 High-Rise	MASON	ANNANDALE	252
PEACHTREE OF MCLEAN	0401 01 0034	1973 Mid-Rise	DRANESVILLE	MCLEAN	340
PINE SPRINGS GARDENS	0503 1905 A	1954 Low-Rise	PROVIDENCE	JEFFERSON	58
PINE SPRINGS GARDENS	0503 1905 A	1954 Townhouse	PROVIDENCE	JEFFERSON	42
PINEWOOD PLAZA	0584 01 0048	1964 Low-Rise	PROVIDENCE	FAIRFAX	199
POINT AT HERNDON	0163 03 C4	2004 Low-Rise	HUNTER MILL	UPPER POTOMAC	243
POST CORNERS @ TRINITY	0544 01 0003C	1995 Low-Rise	SULLY	BULL RUN	336
POST TYSONS CORNER	0293 22 0001	1989 Low-Rise	PROVIDENCE	MCLEAN	500
PROSPERITY FLATS APTS	0491 13 0013A	2013 High-Rise	PROVIDENCE	JEFFERSON	327
PROVIDENCE HALL APTS	0484 01 0012C	1974 Low-Rise	PROVIDENCE	VIENNA	196

Project Name	Man Refere		Structure Type	Supervisor District	Planning District	Total Units
RAVENSWORTH TOWERS	0711 09 000		High-Rise	MASON	ANNANDALE	219
REGENTS PARK @ METRO	0484 01 000	01K2 1997	Low-Rise	PROVIDENCE	VIENNA	352
REGENTS PARK II @ METRO	0484 01 005	59 2000	Low-Rise	PROVIDENCE	VIENNA	200
RESERVE AT FAIRFAX CORNER	0562 01 000	01C 2001	Low-Rise	BRADDOCK	FAIRFAX	652
RESERVE AT REGENCY PARK	0543 01 000	08B 1988	B Low-Rise	SULLY	BULL RUN	252
RESERVE AT TYSONS PH 2	0392 01 001	13A5 2008	B Low-Rise	PROVIDENCE	VIENNA	268
RESERVE AT TYSONS PH1 +PKGAR	0392 01 001	13A6 2008	B Low-Rise	PROVIDENCE	VIENNA	210
RESTON SIGNATURE APTS	0171 37 000)4 2018	High-Rise	HUNTER MILL	UPPER POTOMAC	508
RIDGELEIGH@VANDORN METRO APTS	0814 25 000	06A 1995	Low-Rise	LEE	ROSE HILL	360
RIDGEWOOD BY WINDSOR APTS	0562 01 003	37E 2010	Low-Rise	BRADDOCK	FAIRFAX	292
RIDGEWOOD II BY WINDSOR	0562 01 003	37F 2012	2 Mid-Rise	BRADDOCK	FAIRFAX	191
RIVERSIDE PARK	0833 01 010	01 1971	High-Rise	MOUNT VERNON	MOUNT VERNON	1,222
ROLLING HILLS APTS	1012 01 000	08 1967	Low-Rise	LEE	MOUNT VERNON	157
ROSE HILL APTS	0823 01 004	40A 1962	2 Low-Rise	LEE	ROSE HILL	181
ROSE HILL APTS II	0823 01 004	10 1964	Low-Rise	LEE	ROSE HILL	263
SARATOGA SQUARE	0982 01 001	13A 1986	6 Low-Rise	MOUNT VERNON	POHICK	100
SEVEN CORNERS APTS	0513 18	D 1952	2 Low-Rise	MASON	BAILEYS	284
SHENANDOAH CROSSING APTS	0451 01 001	14 1985	Low-Rise	SPRINGFIELD	BULL RUN	640
SKYLINE TOWERS	0623 01 003	31 1971	High-Rise	MASON	BAILEYS	939
SKYVIEW APARTMENTS	1013 01 003	38 1965	Low-Rise	MOUNT VERNON	MOUNT VERNON	119
SPRING HILL ST - ASCENT APART.	0293 33	C 2014	High-Rise	PROVIDENCE	MCLEAN	404
SPRINGFIELD GARDENS (1951)	0803 01 000	03 1951	Low-Rise	LEE	SPRINGFIELD	90
SPRINGFIELD GARDENS (1964)	0803 01 000	07 1964	Low-Rise	LEE	SPRINGFIELD	130
SPRINGFIELD SQUARE APTS	0802 01 001	19B 1968	B Low-Rise	BRADDOCK	ANNANDALE	411

D. CAN	M De N I	Year Structure		DI ' D' ' '	Total
Project Name	Map Reference Number	Built Type	District	Planning District	Units
SPRINGFIELD STATION APTS	0902 01 0062A	1998 Low-Rise	LEE	SPRINGFIELD	440
SPRINGFIELD STATION APTS	0902 01 0062A	1999 Low-Rise	LEE	SPRINGFIELD	191
ST JOHNS WOODS	0114 01 0012	1990 Low-Rise	HUNTER MILL	UPPER POTOMAC	250
STATION ON SILVER APTS	0154 05 0005A1	2017 Low-Rise	DRANESVILLE	UPPER POTOMAC	400
STUART WOODS APT II	0171 02 0005D	1975 Low-Rise	DRANESVILLE	UPPER POTOMAC	210
STUART WOODS APTS I	0171 02 0005C	1974 Low-Rise	DRANESVILLE	UPPER POTOMAC	240
SULLIVAN PLACE APTS	0811 01 0007H1	2006 Low-Rise	MASON	LINCOLNIA	498
SUSSEX AT KINGSTOWNE	0914 01 0001B	1991 Low-Rise	LEE	ROSE HILL	424
SUSSEX AT KINGSTOWNE	0914 01 0001N	1989 Low-Rise	LEE	ROSE HILL	132
THE ASHBY	0302 01 0030B	1982 High-Rise	DRANESVILLE	MCLEAN	256
THE COMMONS 18 TH	0303 28010002	1968 Townhouse	PROVIDENCE	MCLEAN	18
THE COMMONS PH 1 THRU 3	0303 28 0006	1968 Low-Rise	PROVIDENCE	MCLEAN	186
THE FINLEY AT FAIRFAX CORNER	0562 01 0069B	2001 Low-Rise	BRADDOCK	FAIRFAX	460
THE GLEN APTS	0501 01 0042A	1978 Low-Rise	PROVIDENCE	JEFFERSON	152
THE HARRISON APTS	0172 01 0024	2015 High-Rise	HUNTER MILL	UPPER POTOMAC	360
THE JEFFERSON	0513 01 0024	1962 Mid-Rise	MASON	BAILEYS	310
THE JULIAN AT FAIR LAKES	0552 01 0018	2014 Mid-Rise	SPRINGFIELD	BULL RUN	150
THE KINGSTON APARTMENTS	0303 28010001A	2018 High-Rise	PROVIDENCE	MCLEAN	319
THE SHELBY APARTMENTS	0833 43 A	2014 Low-Rise	LEE	MOUNT VERNON	240
THE SPRINGS @ RESTON	0261 09 0001	1973 Low-Rise	HUNTER MILL	UPPER POTOMAC	362
THE SYCAMORES APTS	0172 01 0011B	1980 Low-Rise	HUNTER MILL	UPPER POTOMAC	185
THE VY RESTON APARTMENTS	0173 21 0001A	2018 Mid-Rise	HUNTER MILL	UPPER POTOMAC	385
TOWNES @ HERNDON CENTER	0162 02 0315	2001 Townhouse	DRANESVILLE	UPPER POTOMAC	216
TREVORS RUN AT DULLES CENTER	0154 01 0003C	1999 Low-Rise	DRANESVILLE	UPPER POTOMAC	170

Project Name	Map Reference Number		Structure Type	Supervisor District	Planning District	Total Units
TYSONS GLEN GARDEN APTS	0394 01 0184A	1966	Low-Rise	PROVIDENCE	JEFFERSON	246
TYSONS GLEN RENTAL TH	0394 01 0184A	1966	Townhouse	PROVIDENCE	JEFFERSON	97
TYSONS VIEW	0403 01 0003	1966	Low-Rise	PROVIDENCE	JEFFERSON	312
VAN METRE DULLES GLEN	0161 02 0016B	1972	Low-Rise	DRANESVILLE	UPPER POTOMAC	180
VANTAGE AT MERRIFIELD TOWN CENTER CONDO	0494 17	2007	Mid-Rise	PROVIDENCE	JEFFERSON	270
VIENNA PARK NORTH	0491 02 0006	1963	Low-Rise	HUNTER MILL	VIENNA	126
VIENNA PARK SOUTH	0491 02 0007	1963	Low-Rise	HUNTER MILL	VIENNA	174
VILLAGE APTS	1091 01 0031	1957	Low-Rise	MOUNT VERNON	LOWER POTOMAC	12
VISTA GARDENS APTS	0612 14 0009	1949	Low-Rise	MASON	BAILEYS	296
VISTA LAUREL HIGHLANDS	1072 12 G	2011	Low-Rise	MOUNT VERNON	LOWER POTOMAC	289
VISTA LAUREL HIGHLANDS	1072 12 G	2011	Townhouse	MOUNT VERNON	LOWER POTOMAC	11
VISTAS OF ANNANDALE	0702 01 0023	1973	Low-Rise	BRADDOCK	ANNANDALE	317
VISTAS OF ANNANDALE	0702 01 0023	1973	Townhouse	BRADDOCK	ANNANDALE	36
VISTAS OF ANNANDALE	0702 01 0026	1976	Low-Rise	BRADDOCK	ANNANDALE	304
VISTAS OF ANNANDALE	0702 01 0026	1977	Low-Rise	BRADDOCK	ANNANDALE	408
VITA, KETTLER APT (PH 1)	0294 01 0035D	2015	High-Rise	PROVIDENCE	MCLEAN	429
WASHINGTON AVE APTS	1014 08D 0003	1962	Low-Rise	MOUNT VERNON	MOUNT VERNON	23
WASHINGTON SQUARE APTS	1013 0902 A	1968	Low-Rise	MOUNT VERNON	MOUNT VERNON	219
WEST SPRINGFIELD TERRACE	0793 05 0007A	1978	Low-Rise	SPRINGFIELD	POHICK	244
WESTERLY AT WORLDGATE	0163 02 0002B	1995	Low-Rise	DRANESVILLE	UPPER POTOMAC	320
WESTFIELD VILLAGE APTS	0443 07 H1	1988	Low-Rise	SULLY	BULL RUN	229
WHEELHOUSE APTS AT FAIR OAKS	0463 01 0036C	1987	Low-Rise	SPRINGFIELD	FAIRFAX	491
WINDSOR AT FAIRLAKES	0454 01 0032	1988	Low-Rise	SPRINGFIELD	BULL RUN	250
WINTERTHUR APTS	0261 09 0002	1973	Low-Rise	HUNTER MILL	UPPER POTOMAC	300

Project Name	Map Re	ference Number		Structure Type	Supervisor District	Planning District	Total Units
WOODLAND PARK PHASE I	0163 01	0025D1	2001	Low-Rise	HUNTER MILL	UPPER POTOMAC	281
WOODLAND PARK PHASE I	0163 01	0025D1	2001	Townhouse	HUNTER MILL	UPPER POTOMAC	92
WOODLAND PARK PHASE II	0163 01	0025D3	2003	Low-Rise	HUNTER MILL	UPPER POTOMAC	212
WOODLAND PARK PHASE II	0163 01	0025D3	2003	Townhouse	HUNTER MILL	UPPER POTOMAC	57
WOODLAND PARK PHASE III	0163 01	0025D2	2011	Low-Rise	HUNTER MILL	UPPER POTOMAC	102
WOODLAND PARK PHASE III	0163 01	0025D2	2011	Townhouse	HUNTER MILL	UPPER POTOMAC	9
WOODLAWN GARDEN APTS	1013 01	0008	1963	Low-Rise	LEE	MOUNT VERNON	240
WOODLEY ARMS APTS	0831 20	0001B	1963	Low-Rise	MOUNT VERNON	MOUNT VERNON	42
WOODS OF FAIRFAX I	1083 01	0006	1979	Low-Rise	MOUNT VERNON	LOWER POTOMAC	312
WOODS OF FAIRFAX II	1083 01	0001A	1985	Low-Rise	MOUNT VERNON	LOWER POTOMAC	296
WOODSIDE APTS	1083 01	0015	1987	Low-Rise	MOUNT VERNON	LOWER POTOMAC	252
WOODWAY @ TRINITY CENTRE	0544 01	0001B	1997	Low-Rise	SULLY	BULL RUN	504
							70,768

Source: Fairfax County Department of Management and Budget, 2019

Note: Some rental complexes are comprised of multiple land parcels and have more than one map reference number. The map reference number shown in this table may or may not refer to the primary parcel associated with the rental complex.

Project	M. D.C. N. I		Structure	Supervisor	Di Di Di di di	Total
Name	Map Reference Number		Type	District	Planning District	Units
ATRIUM APTS-FCRHA	0924 01 0026	1976	Low-Rise	LEE	MOUNT VERNON	37
AUDUBON APTS-FCRHA	1012 01 0014A	1971	Low-Rise	LEE	MOUNT VERNON	46
BARROS CI TH-FCRHA	0543 12 N	1983	Townhouse	SULLY	BULL RUN	44
BRIARCLIFF II THS-FCRHA	0393 01 0089	1985	Townhouse	PROVIDENCE	VIENNA	20
BRIARCLIFF RENTAL TOWNHOUSES	0392 01 0030E	1981	Townhouse	PROVIDENCE	VIENNA	30
BURKE LAKE GARDENS	0881 01 0011	1984	Low-Rise	SPRINGFIELD	POHICK	100
CAROUSEL COURT APTS	0614 17 B	1962	Low-Rise	MASON	BAILEYS	90
CASTELLANI MEADOWS THS-FCRHA	0544 01 0073C	1999	Townhouse	SULLY	BULL RUN	24
CEDAR RIDGE APTS-FCRHA	0181 04 0013	1970	Low-Rise	HUNTER MILL	UPPER POTOMAC	198
CHANTILLY CROSSING APTS	0344 06 0075	2001	Low-Rise	SULLY	BULL RUN	360
CHANTILLY MEWS THS	0344 07 0002A	1982	Townhouse	SULLY	BULL RUN	50
COAN POND (UNITS IN OFF BLDG)	0473 01 0059B	1984	Low-Rise	PROVIDENCE	FAIRFAX	19
COPPERMINE PL-PH I - ACCESSIB	0163 01 0035H2	2005	Low-Rise	HUNTER MILL	UPPER POTOMAC	22
COPPERMINE PLACE-PHASE II	0163 01 0035H1	2005	Low-Rise	HUNTER MILL	UPPER POTOMAC	66
COPPERMINE RUN	0163 01 0037A	1996	Low-Rise	HUNTER MILL	UPPER POTOMAC	152
COPPERMINE RUN	0163 01 0037B	1997	Low-Rise	HUNTER MILL	UPPER POTOMAC	136
CORALAIN APTS	0503 01 0003	1963	Low-Rise	MASON	JEFFERSON	106
CREEKSIDE VILLAGE	1012 20	1976	Low-Rise	LEE	MOUNT VERNON	319
CRESCENT APTS	0172 14010002G	1967	Low-Rise	HUNTER MILL	UPPER POTOMAC	181
CREVENNA OAK TH-FCRHA LAND LEA	0771 01 0005C	1979	Townhouse	BRADDOCK	POHICK	50
DULLES TOWN CENTER PH 1	0154 01 0003D	1996	Low-Rise	DRANESVILLE	UPPER POTOMAC	144
DULLES TOWN CENTER PH II	0154 01 0003B	1997	Low-Rise	DRANESVILLE	UPPER POTOMAC	128
EAST FALLS AKA FIELDS WESTOVER	0513 18 B	1952	Low-Rise	MASON	BAILEYS	305
EDSALL STATION APTS	0724 01 0031	1981	Low-Rise	MASON	LINCOLNIA	135

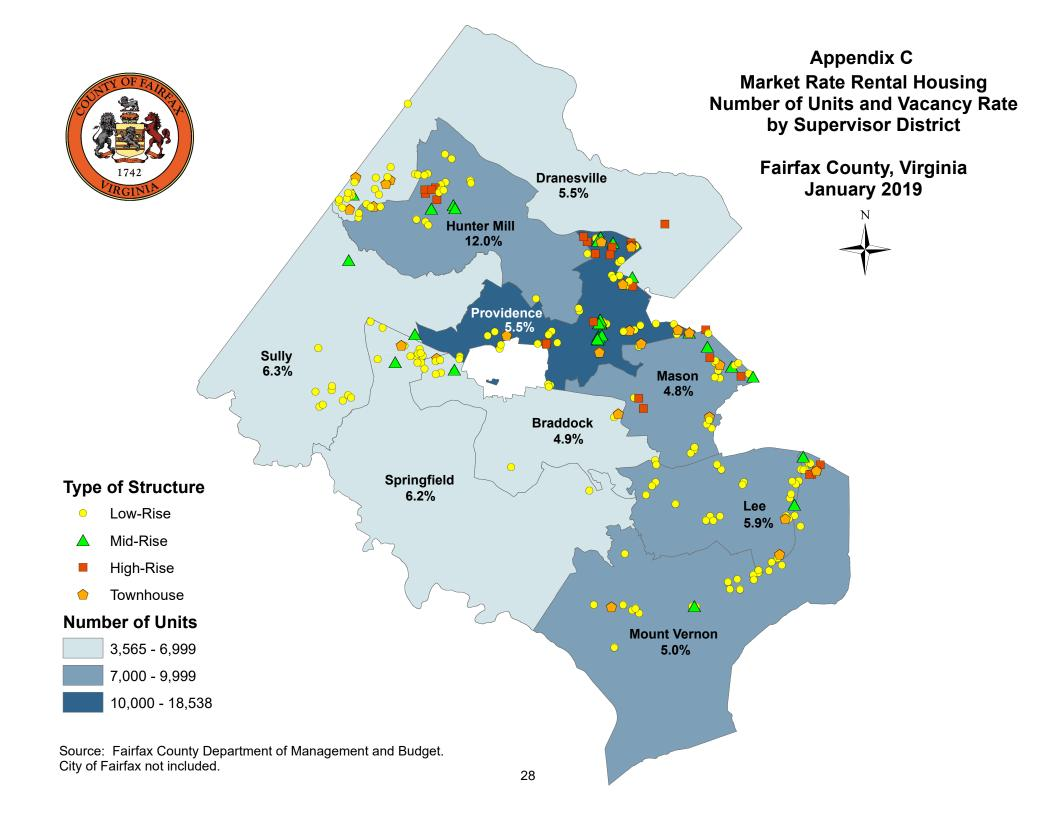
Project Name	Map Reference Number	Year Built	Structure Type	Supervisor District	Planning District	Total Units
ELMWOOD HOUSE	0514 01 0003A	1995	Mid-Rise	MASON	BAILEYS	50
EVERGREEN HOUSE APTS	0604 01 0021	1977	Mid-Rise	MASON	ANNANDALE	246
FIELDS AT LORTON STATION	1074 01 0017B2	2000	Low-Rise	MOUNT VERNON	LOWER POTOMAC	248
FOREST GLEN PHASE II	0443 07 E	1997	Low-Rise	SULLY	BULL RUN	119
GRANDVIEW APTS B 1-5	0621 01 0008A	1962	Low-Rise	MASON	BAILEYS	266
GREEN HILL RENTAL THS	0991 01 0002B	1980	Townhouse	MOUNT VERNON	SPRINGFIELD	100
GREENWOOD APTS-FCRHA	0513 18 J	1952	Low-Rise	MASON	BAILEYS	138
GUM SPRINGS GLEN APTS	1012 23 0004	2003	Low-Rise	MOUNT VERNON	MOUNT VERNON	60
HARBOR HOUSE	0104 02 0014G1	1998	Low-Rise	DRANESVILLE	UPPER POTOMAC	60
HERNDON HARBOR PHASE II	0104 35 0002	1998	Low-Rise	DRANESVILLE	UPPER POTOMAC	60
HOPKINS GLEN-TAX-EXEMPT	0501 01 0018	1969	Low-Rise	PROVIDENCE	JEFFERSON	25
HOPKINS GLEN-TAXABLE 11 UNITS	0501 01 0017	1969	Low-Rise	PROVIDENCE	JEFFERSON	11
HOPKINS GLEN-TAXABLE 55 UNITS	0501 01 0019	1969	Low-Rise	PROVIDENCE	JEFFERSON	55
HUNTERS WOODS FELLOWSHIP HOUSE	0261 07 0003B	1980	High-Rise	HUNTER MILL	UPPER POTOMAC	224
HUNTING CREEK RENTAL THS	1012 12 0018	1982	Townhouse	MOUNT VERNON	MOUNT VERNON	35
HUNTINGTON GARDENS	0833 0207 A	1950	Low-Rise	LEE	MOUNT VERNON	113
ISLAND WALK TOWNHOUSES	0172 15 0041	1977	Townhouse	HUNTER MILL	UPPER POTOMAC	102
KENDRICK COURT-SENIOR APTS 62+	0163 01 0038D	1999	Low-Rise	HUNTER MILL	UPPER POTOMAC	139
KINGSLEY PARK THS-FCRHA	0503 12 0002	1949	Townhouse	PROVIDENCE	JEFFERSON	108
LAFAYETTE APTS	0924 01 0013	1966	Low-Rise	LEE	MOUNT VERNON	340
LEE OVERLOOK APTS	0642 01 0005B	1994	Low-Rise	SULLY	BULL RUN	196
LINDSAY HILL SENIOR APTS	1071 07 B	1910	Low-Rise	MOUNT VERNON	LOWER POTOMAC	55
LITTLE RVR GL I & ADULT DAYCAR	0584 01 0041A	1990	Low-Rise	BRADDOCK	ANNANDALE	120
LOCKWOOD HOUSE	0514 01 0003B	1986	Low-Rise	MASON	BAILEYS	100

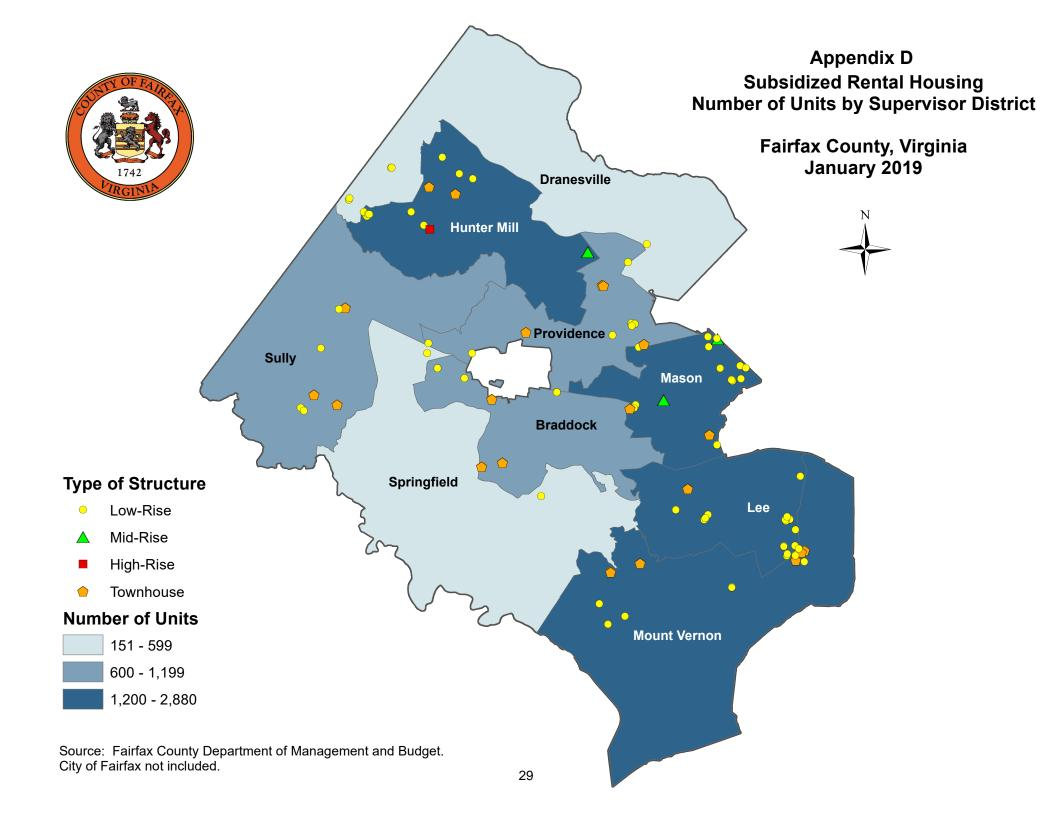
Project			Structure	Supervisor		Total
Name	Map Reference Number	Built	Type	District	Planning District	Units
MADISON RIDGE-98 RENTAL UNITS	0642 01 0038	1987	Low-Rise	SULLY	BULL RUN	98
MANCHESTER LAKES-PH I	0913 18 0006	1999	Low-Rise	LEE	ROSE HILL	136
MANCHESTER LAKES-PH II	0913 18 0007	2001	Low-Rise	LEE	ROSE HILL	116
MORRIS GLEN-FCRHA	0911 12 J	1995	Low-Rise	LEE	ROSE HILL	60
MT VERNON GARDEN APT	0924 01 0069A	1962	Low-Rise	LEE	MOUNT VERNON	34
MT VERNON HOUSE IND LIVING	1023 01 0046C	1983	Low-Rise	MOUNT VERNON	MOUNT VERNON	130
MURRAYGATE VILLAGE-FCRHA	1012 06 0507A	1971	Low-Rise	LEE	MOUNT VERNON	201
OAK CREEK RENTAL THS	0481 22 0001	1981	Townhouse	PROVIDENCE	FAIRFAX	46
OAK VIEW GARDENS APTS SEC.1	0614 01 0091A	1964	Low-Rise	MASON	BAILEYS	166
OAK VIEW GARDENS APTS SEC.2	0614 01 0091	1964	Low-Rise	MASON	BAILEYS	161
OLD MILL GARDENS-FCRHA	1092 01 0005A	1995	Low-Rise	MOUNT VERNON	MOUNT VERNON	48
OLLEY GLEN IND LIVTAXABLE	0584 01 0047L	2010	Low-Rise	BRADDOCK	ANNANDALE	90
PARK RENTAL TH-FCRHA	0804 01 0030	1980	Townhouse	LEE	SPRINGFIELD	24
PARKWOOD APARTMENTS	0612 14 0001	1949	Low-Rise	MASON	BAILEYS	221
PENDERBROOK APTS II-FCRHA	0463 01 0071D	1988	Low-Rise	PROVIDENCE	FAIRFAX	48
RAGAN OAKS-FCRHA	0463 01 0043B	1994	Low-Rise	SPRINGFIELD	FAIRFAX	51
RESIDENCES AT MONDLOCH	0924 01 0011	2000	Low-Rise	LEE	MOUNT VERNON	20
RESIDENCES AT THE GOVT CTR (A)	0561 15 0014L	2015	Low-Rise	BRADDOCK	FAIRFAX	150
RESIDENCES AT THE GOVT CTR (B)	0561 15 0014L1	2015	Low-Rise	BRADDOCK	FAIRFAX	120
RESTON TH-FCRHA	0171 01 0003E	1989	Townhouse	HUNTER MILL	UPPER POTOMAC	30
ROBINSON SQ TH-FCRHA (FUT MF)	0573 01 0011A	1982	Townhouse	BRADDOCK	FAIRFAX	46
ROSEDALE MANOR-FCRHA	0612 01 0085	1961	Low-Rise	MASON	BAILEYS	96
SANGER PLACE	1074 01 0085A	1999	Low-Rise	MOUNT VERNON	LOWER POTOMAC	182
SPRING GARDENS APT	1012 01 0045	1967	Low-Rise	MOUNT VERNON	MOUNT VERNON	209

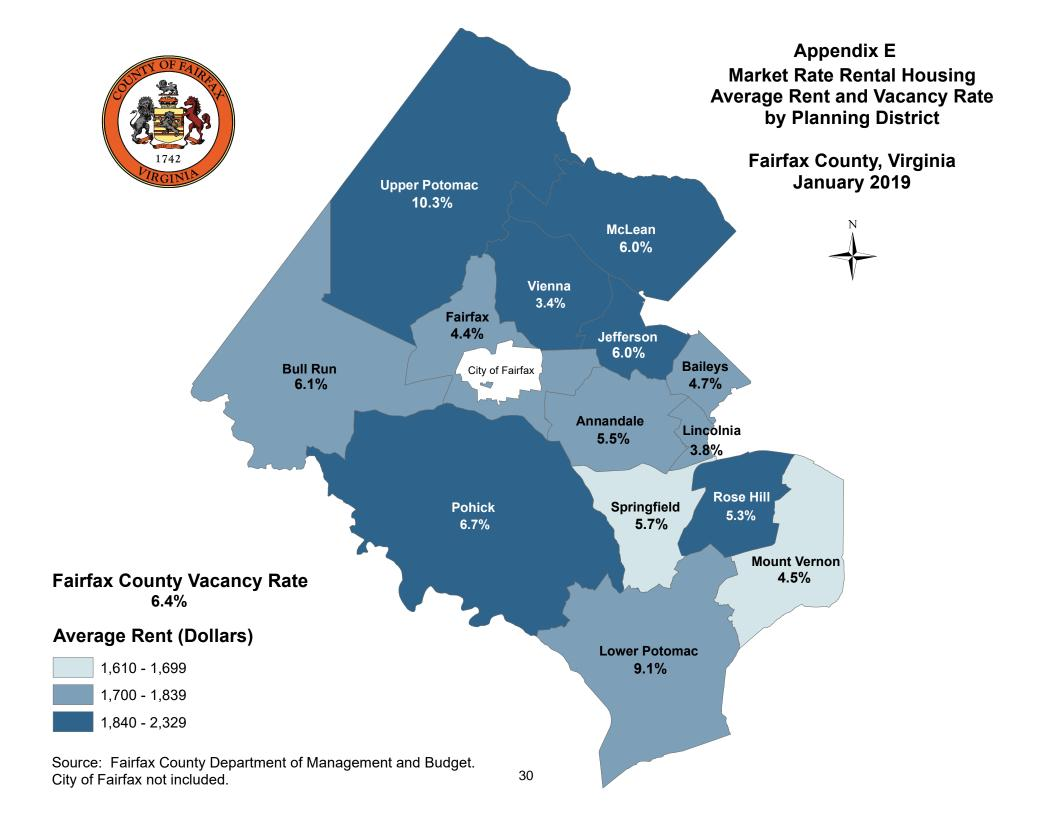
Project			Structure	Supervisor		Total
Name	Map Reference Number	Built	Type	District	Planning District	Units
SPRINGFIELD CROSSING	0902 01 0056B	2001	Low-Rise	LEE	SPRINGFIELD	347
STONEGATE VILLAGE-FCRHA	0261 08 0002	1972	Low-Rise	HUNTER MILL	UPPER POTOMAC	234
STONY BROOK APARTMENTS	1012 01 0019	1973	Low-Rise	LEE	MOUNT VERNON	204
STRAWBRIDGE SQ THS	0723 01 0040	1980	Townhouse	MASON	LINCOLNIA	128
SUMMIT OAK TH-FCRHA	0772 01 0044A	1981	Townhouse	BRADDOCK	POHICK	50
TAVENNER LANE APTS-FCRHA	0924 01 0022	1996	Low-Rise	LEE	MOUNT VERNON	24
THE APARTMENTS AT NORTH POINT	0114 12 0004B2	1998	Low-Rise	HUNTER MILL	UPPER POTOMAC	48
THE FALLSTEAD LEASEHOLD 62+	0303 01 0042L	2018	Low-Rise	DRANESVILLE	MCLEAN	82
THE FIELDS AT MERRIFIELD	0494 01 0044D	1997	Low-Rise	PROVIDENCE	JEFFERSON	124
TYSONS LANDING	0392 01 0071	1981	Low-Rise	PROVIDENCE	MCLEAN	40
TYSONS TOWERS AGE RESTR 62+	0293 01 0016	1976	Mid-Rise	HUNTER MILL	VIENNA	274
WEDGEWOOD EAST APTS	0711 01 0072B	1967	Low-Rise	MASON	ANNANDALE	123
WEDGEWOOD MANOR	0711 01 0072A	1963	Low-Rise	MASON	ANNANDALE	125
WEDGEWOOD WEST	0702 01 0008	1967	Low-Rise	MASON	ANNANDALE	409
WEDGEWOOD WEST	0702 01 0008	1967	Townhouse	MASON	ANNANDALE	15
WESLEY AGAPE HOUSE	0562 01 0051A	1999	Low-Rise	BRADDOCK	FAIRFAX	12
WEST GLADE APTS-FCRHA	0164 05 0004	1974	Low-Rise	HUNTER MILL	UPPER POTOMAC	50
WESTFORD 1 THS-FCRHA	1021 01 0001B	1984	Townhouse	MOUNT VERNON	MOUNT VERNON	24
WESTFORD 2 THS-FCRHA	1021 01 0055A	1984	Townhouse	MOUNT VERNON	MOUNT VERNON	22
WESTFORD 3 THS-FCRHA	1021 01 0062A	1984	Townhouse	MOUNT VERNON	MOUNT VERNON	59
WESTMINISTER OAKS TH	0984 01 0001A	1982	Townhouse	MOUNT VERNON	POHICK	50
WEXFORD MANOR APTS A 38 UNITS	0501 30 0001	1970	Low-Rise	PROVIDENCE	JEFFERSON	38
WEXFORD MANOR APTS B 36 UNITS	0501 30 0002	1970	Low-Rise	PROVIDENCE	JEFFERSON	36
						10,733

Source: Fairfax County Department of Management and Budget, 2019

Note: Some rental complexes are comprised of multiple land parcels and have more than one map reference number. The map reference number shown in this table may or may not refer to the primary parcel associated with the rental complex.









A Fairfax County, Va., publication



Fairfax County is committed to nondiscrimination in all county programs, services and activities. To request reasonable accommodations or to receive this information in an alternate format, call (703) 324-4600, TTY 711. https://www.fairfaxcounty.gov/demographics/