

LORTON VISIONING Task Force Meeting Monday, March 13th 2023



THE PARTY OF



Becca Buthe Project Manager





Kate Ange Principal in Charge







Lance Dorn Chase Kea Lead Market Analyst Urban Designer & (SB Friedman) Planner

Kathy Galvin Senior Advisor Design & Planning Key Supporting Staff Chris Sinclair, Senior Transportation and Technical Advisor Joel Lehman, Planner & Analyst Kohl Malo, Planner Allie Sinclair, Graphic Designer Andrew Glazener, Market Analyst



Recent work

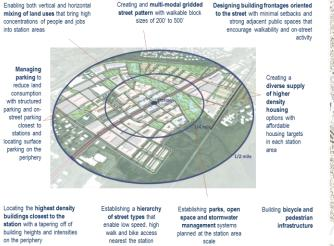
Relevant examples

- Lowcountry Charleston, SC and Jacksonville, FL Equitable Transit Oriented Development (TOD)
- South Frederick, MD Corridors Visioning and Charrette Consultant
- Warrenton, VA Comprehensive Plan
- North Woodbridge, VA Small Area Plan
- Brunswick, MD Comprehensive Plan

• Similarities

- Geographic and functional contexts
- Decision making challenges
- Technical areas of concern







Project Understanding

Lorton's transformation from throughway to destination

Building on previous work and outreach efforts

Implementable vision plan supporting update of Comprehensive Plan

LORTON STATION

HE SETTLEMENT OF LORTON WAS NAMED BY JOSEPH PLASKET WHO IMMIGRATED TO VIRGINIA FROM HIS HOME NORTH OF ENGLAND IN THE SCENIC LORTON VALLEY. PLASKETT BECAME THE FIRST LORION POSTMASTER IN 1875 AND GENERATIONS OF PLASKETTS FOLLOWED IN HIS FOOTSTEPS UNTIL THE POST OFFICE CLOSED IN 1910. PLASKETT IS BURIED NEARBY IN THE LEWIS CHAPEL CEMETERY

IN APRIL, 1999, KSI BROKE GROUND ON LORTON STATION, VIRGINIA AT A CEREMONY ATTENDED BY ERIC WILLIAM NICHOLSON OF LORTON, ENGLAND AND DORIS BUBB, GREAT GRAND DAUGHTER OF JOSEPHI PLASKETT.

Lorton vision plan document

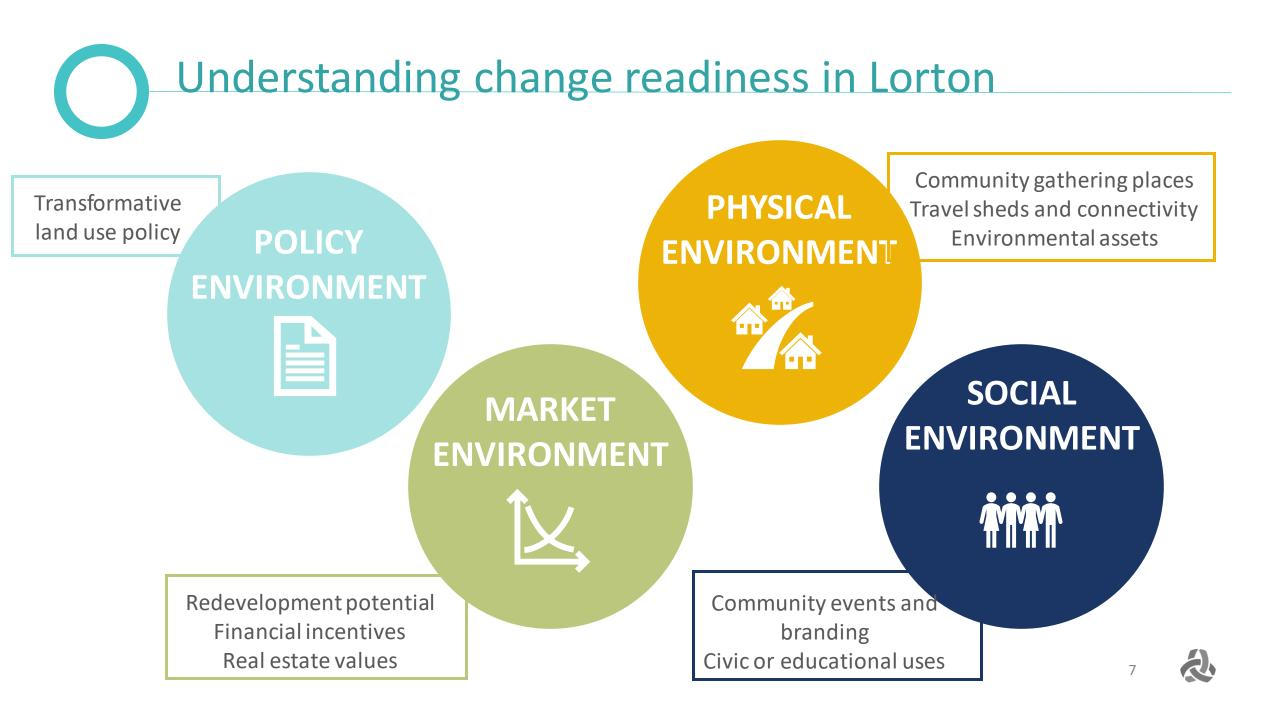
- Bring together visuals and strategies in one comprehensive clearly written document
- Translatable into influential County land use policy



Scope of work & timeline

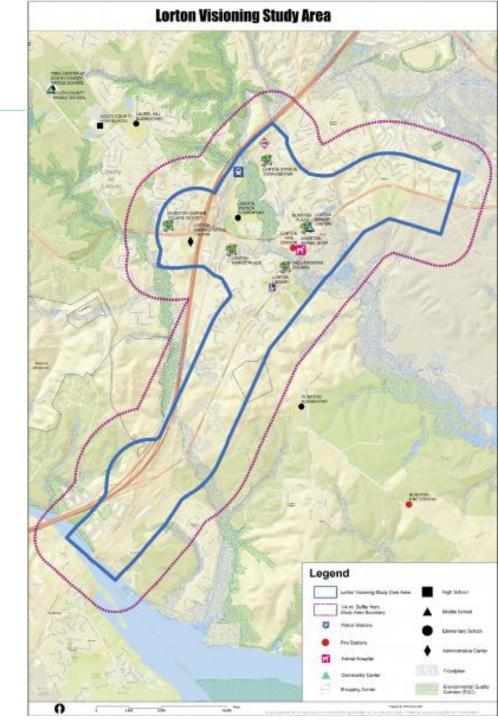
- Confirm vision based on work to date
- Conduct additional stakeholder and public outreach
 - Commercial property owners and local developers
 - Residents and task force
- Develop draft policy language and visualizations

Month	Feb	Mar	Apr	May	June	July	Aug	Sep
Task 1: Kick Off & Document Review	Kick off							
Task 2: Community and Stakeholder Engagement		TF.M		TF.M		TF.M		TF.M
Task 3: Develop and Present Lorton Vision Plan								



What's been done so far

- Established guiding principles
- Identified important areawide assets
- Identified a focus area to explore greater land use mix
- Offered opportunities for community engagement
- Commissioned a market study

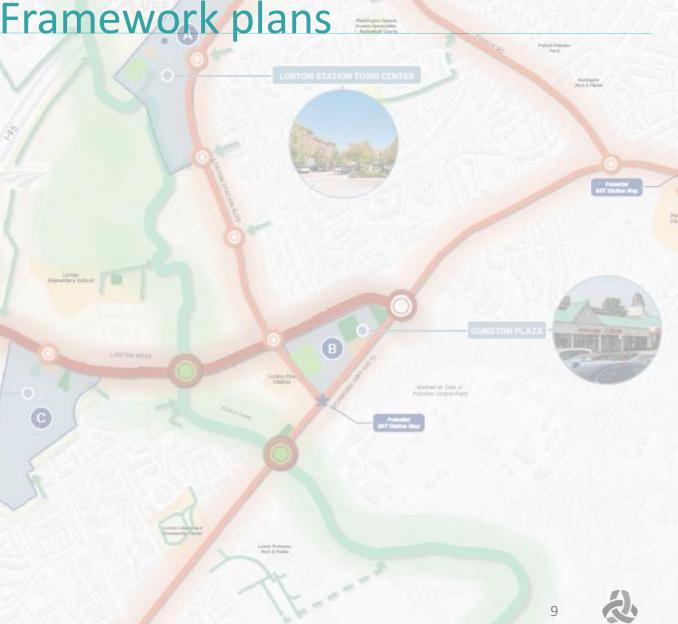


Augh School

What's been done – Framework plans

Preliminary Task Force framework maps and consultant updates

- Primary nodes of activity
- Primary connections and trails networks
- Proposed overlaying areawide community assets and themes to the visioning framework



Potential policy changes?

Land use/development intensity

- Moving from suburban centers to mixed use and higher density town centers
- Residential intensification near emerging town centers
- Potential repositioning of some lower value industrial
- Creating more non-residential opportunities locally

Multimodal transportation infrastructure

- Desire for improved multimodal connectivity (bike/ped/transit)
- Designate some 'to' streets vs. 'through' streets
- Take better advantage of VRE and Amtrak assets

Parks recreational areas, environmental areas

- Better connect significant new parks and open space through trail networks
- Preserve high value ecological assets

Other supporting infrastructure amenities and public facilities

- Better defined 'centers' of activity where people regularly gather
- Placemaking centered on arts and stronger pedestrian realm

We want to hear from you

- Given the work to date, are the policy intentions from the previous slide headed in the right direction?
- What aspirations for the future of Lorton are missing?
- For this next phase of work what is some key guidance you would like to give our team to ensure the vision is translated into transformative policy?