




Planning Commission
Land Use Process Review Committee
December 1, 2022

#### **Summary of activities**

- Draft tiered framework and rates released Spring/Summer 2022
- Community engagement
- Continued work on administrative language and bicycle minimum requirements for current release



### What are the goals?



- Parking rates and regulations tailored to the context of land use
- Flexibility
- Simplification and predictability

### How has the project addressed community values?

- Equity
- Affordability
- Environment
- Land-use Site Design
- Economics



# Article 6 Applicability Off-Street parking standards Calculation of off-street parking

- 'P' District parking change
- Flexibility for EVC and parking lot landscaping
- 10% allowance for use changes
- Define parking tabulations and need
- Tandem parking
- Accessible parking modification



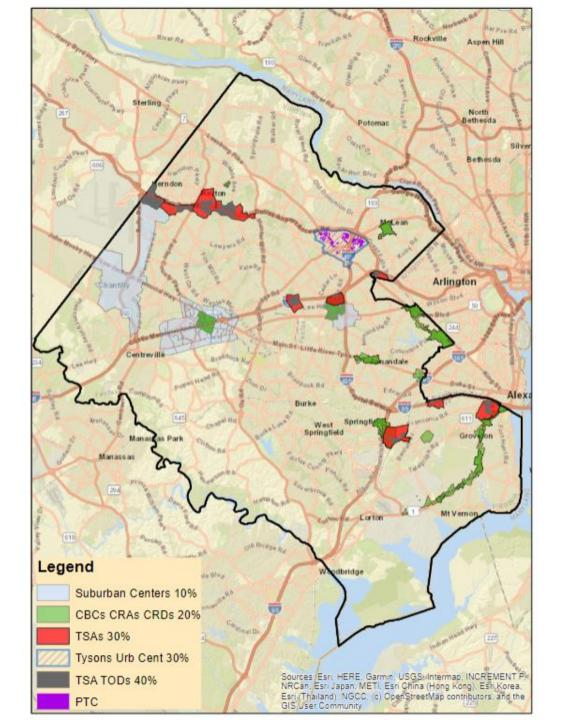
### Article 6 Parking rates

RESIDENTIAL USES			
Household Living			
Dwelling, Multifamily	1.3 spaces per unit		
Dwelling, Single-Family Attached	2.7 spaces per unit with 0.2 space per unit located on common property and available for visitor or shared use		
Dwelling, Single-Family Detached and Accessory Living Unit	2 spaces per unit for lots with frontage on a public street and 3 spaces per unit for lots with frontage on a private street Accessory living unit (administrative permit): 1 additional space		
Dwelling, Stacked Townhouse	2.3 spaces with 0.3 spaces per unit located on common property and available for visitor or shared use		
Group Residential Facility	Applicable rate for the dwelling unit type		
Live-Work Development	Applicable residential rate		
Manufactured Home	1.5 spaces per unit		
Group Living			
Congregate Living Facility	1 space per 3 residents		
Group Household	A group household must provide enough spaces to accommodate parking needs of its residents		
Religious Group Living	1 space per 3 residents		
Residence Hall	1 space per 3 residents		

- Proposed rate table for all uses
- Rate changes for some uses after rates released
- More flexibility for shopping centers and office uses
- Updates to vehicle stacking requirements

### Article 6 Tiered Framework

- Base Rates
- Suburban Centers
- Revitalization Areas
- Transit Station Area (TSA) and Tysons Urban Center
- Transit Oriented Development (TOD)
- Planned Tysons Center (PTC)



### Article 6 Tiered framework

- Tiered framework based on planned density and intensity
- Residential use parking rates defined in tiers



### **Sample Base Rates**

Use	Current	Proposed Base	Suburban Center (10%)	Revitalization (20%)	TSA (30%)	TOD (40%)	PTC*
Retail Sales, General	1 space per 200 square feet of the first 1,000 square feet, plus 6 spaces for each additional 1,000 square feet	4 spaces per 1,000 square feet of gross floor area	3.6 spaces per 1,000 square feet of gross floor area	3.2 spaces per 1,000 square feet of gross floor area	2.8 spaces per 1,000 square feet of gross floor area	2.4 spaces per 1,000 square feet of gross floor area	No minimum requirement except in non-TOD, which is 75% of the base rate

<sup>\*</sup> PTC rate also establishes a maximum number of parking spaces. The table above only reflects the minimum rates. No change is proposed to the maximum rates.

### Article 6 Parking adjustments



- Shared parking
- Transit-related
- Affordable housing
- Public parking
- Public benefit
- Other changes

Source: Taubman Company LLC

### Article 6 Vehicle Loading

- Simplification and condensing of loading requirements
- Lower rates based on staff analysis and waiver history

Table 6101.1: Minimum Required Off-Street Loading Spaces						
Use	Minimum Loading Requirement					
AGRICULTURAL AND RELATED USES						
Agricultural and Related Uses	No minimum requirement					
RESIDENTIAL USES						
Dwelling, Multifamily; Dwelling Multifamily-ADU Development	1 space per each 100,000 square feet of gross floor area, provided that:					
Congregate Living Facility Residence Hall	No more than 2 loading spaces are required for a structure.					
PUBLIC, INSTITUTIONAL, AND COMMI	UNITY USES					
Public, Institutional, and Community Uses	1 space per each 100,000 square feet of gross floor area, provided that:  No more than 3 loading spaces are required for a structure when located in a Commercial Revitalization District as defined in Section 3102, or in an area identified by the Comprehensive Plan as a Commercial Revitalization Area, Commercial Business Center, Suburban Neighborhood in the Richmond Highway Corridor, Transit Station Area, Transit Oriented District, Transit Development District, or Tysons Urban Center; and  No more than 5 loading spaces are required for a structure in any other area.					
COMMERCIAL USES	alca.					
Office, Hotel, and Commercial Indoor Recreation	1 space per each 100,000 square feet of gross floor area, provided that:  No more than 3 loading spaces be required for a structure when located in a Commercial Revitalization District as defined Section 3102, or in an area identified by the Comprehensive Plan as a Commercial Revitalization Area, Commercial Business Center, Suburban Neighborhood in the Richmond Highway Corridor, Transit Station Area, Transit Oriented District, Transit Development Area, or Tysons Urban Center; and  No more than 5 loading spaces are required for a structure in any other area.					

## Article 6 Bicycle parking requirements

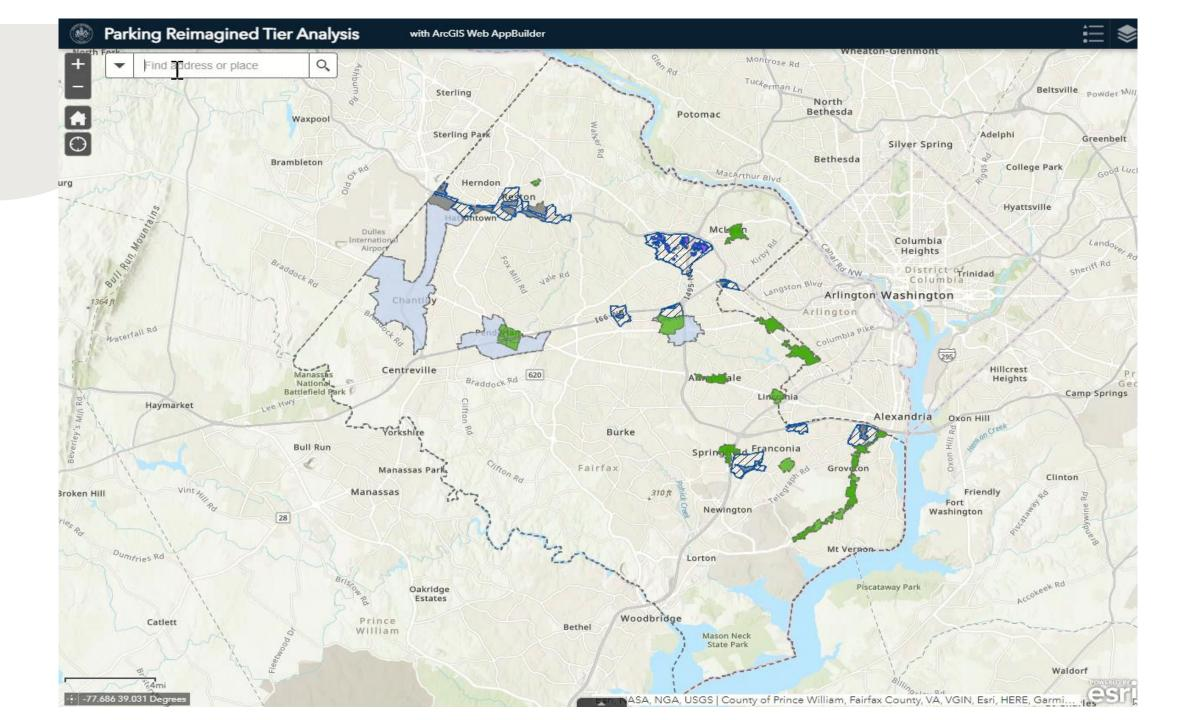
- New Zoning
   Ordinance section
- General provisions:
  - Minimum requirements based on location
  - Design requirements
  - Define when bicycle parking is required for new and existing sites



# Article 6 Bicycle parking requirements

- Follows auto parking table format
- Higher minimums with tiered framework
- Based on percentage of auto parking or number of spaces

Use	Proposed Requirement
Dwelling, Multifamily	5% of provided vehicle parking
Public, Institutional & Community	spaces; or
Commercial Uses	10% of provided vehicle parking spaces when located in a Revitalization Area; or  15% of provided vehicle parking spaces when located in a TSA, TOD, or Tysons Urban Center
Industrial Uses	2 spaces per use; or  4 spaces per use, when located in a Revitalization Area; or  8 spaces per use, when located in a TSA, TOD, or Tysons Urban Center



### **Project Timeline**

stakeholder meetings.

Summer/Fall 2022 |Fall 2021 October 2021 Early 2022 Community Municipality Staff evaluation of Presentation to engagement on draft BOS/PC joint discussions research, analysis, proposal meeting and options Fall/Winter 2021-22 Winter/Spring 2022 Winter/Spring 2023 Supervisor district town halls, Development and Public hearings creation of work group, internal presentation of

parking framework



#### Project website:

https://www.fairfaxcounty.gov/planningdevelopment/zoning-ordinance/parking-reimagined

#### Website has:

- White paper with project details
- FAQs
- Presentation materials
- List of upcoming meetings
- Other background information

