Fairfax County, Virginia 2023 Municipal Separate Storm Sewer System (MS4) Program Plan and Annual Report

September 29, 2023

Reporting Period: July 1, 2022 through June 30, 2023





















Permit No: VA0088587 Effective Date: April 1, 2015 Expiration Date: March 31, 2020 (Administratively Continued)



Report prepared and compiled by:

Stormwater Planning Division

Department of Public Works and Environmental Services

Fairfax County, Virginia 22035

703-324-5500, TTY 711

www.fairfaxcounty.gov/dpwes/stormwater

September 29, 2023



To request this information in an alternate format call 703-324-5500, TTY 711.

Fairfax County is committed to nondiscrimination on the basis of disability in all county programs, services and activities. Reasonable accommodations will be provided upon request. For information, call 703-324-5500, TTY 711.



Fairfax County, Virginia 2023 Municipal Separate Storm Sewer System (MS4) Program Plan and Annual Report September 29, 2023

VSMP Permit No: VA0088587

Effective Date: April 1, 2015

Expiration Date: March 31, 2020

Administratively Continued

Reporting Period: July 1, 2022 through June 30, 2023



2023 MS4 Program Plan and Annual Report

Table of Contents

INTRODUCTION	
A. DISCHARGES AUTHORIZED UNDER THIS STATE PERMIT	1
A.1. Authorized Discharges	1
A.2. Permittee Responsibilities	
A.3. Legal Authority	
A.4. MS4 Program Resources	
A.5. Permit Maintenance Fees	7
A.6. MS4 Program Plan	7
A.7. MS4 Program Review and Updates	7
B. STORMWATER MANAGEMENT	9
B.1. Planning	9
B.2. MS4 Program Implementation	
B.2.a. Construction Site Runoff and Post Construction Runoff from Areas of New	
Development and Development on Prior Developed Lands	10
B.2.b. Retrofitting on Prior Developed Lands	11
B.2.c. Roadways	
B.2.d. Pesticide, Herbicide, and Fertilizer Application	
B.2.e. Illicit Discharges and Improper Disposal	
B.2.f. Spill Prevention and Response	
B.2.g. Industrial & High Risk Runoff	
B.2.h. Stormwater Infrastructure Management	
B.2.i. County Facilities	
B.2.j. Public Education/Participation	
B.2.k. Training B.2.l. Water Quality Screening Programs	
B.2.m. Infrastructure Coordination	
C. MONITORING REQUIREMENTS	
C.1. Biological Stream Monitoring	
C.2. In-Stream Monitoring	
C.3. Floatables Monitoring	
C.4. Structural and Source Controls Compliance Monitoring and Tracking	
D. TMDL ACTION PLAN AND IMPLEMENTATION	39
D.1. Chesapeake Bay Special Condition	
D.2. TMDL Action Plans other than the Chesapeake Bay TMDL	40
E. ANNUAL REPORTING	41

PROGRAM PLAN APPENDICES

Appendix P1: List of Agency Acronyms Referenced in this MS4 Program Plan and Roles and Responsibilities by Agency

Appendix P2: Summary of Potential Stormwater Projects for Consideration of **Implementation** Appendix P3: More Stringent Stormwater and Erosion and Sediment Control Legal **Authorities** Appendix P4: Stormwater Ordinance Stringency Table Appendix P5: Roadways SOPs - Street Sweeping Roadways SOPs – Roadways and Parking Lots Construction Appendix P6: Appendix P7: Roadways SOPs – Material Storage Appendix P8: Roadways SOPs – Vehicle Maintenance Appendix P9: Standard Operating Procedures for Industrial and High-Risk Runoff (IHRR) Program MS4 Point of Connection and Facility Inspections Post-Construction Stormwater Inspection and Maintenance Policies and Appendix P10: **Procedures** Appendix P11: List of Impervious, Pervious, and Total Acres Served by MS4 Standard Operating Procedures for the MS4 Wet Weather Screening Appendix P12: Program Appendix P13: Standard Operating Procedures for the MS4 Biological Stream Monitoring Program Appendix P14: Standard Operating Procedures for the MS4 In-Stream Monitoring Program

Appendix P15:

ANNUAL REPORT APPENDICES FY 2024 Fairfax County Adopted Budget Plan (Vol.2), Stormwater Services Appendix R1: Budget List of All County Lands and Applicable Acreage on Which Nutrients Are Appendix R2: Applied to More Than One Contiguous Acre and Status of Implementation of **Nutrient Management Plans** List of Illicit Discharges Identified, the Source, a Description of Follow-Up Appendix R3: Activities and Whether the Illicit Discharge Has Been Eliminated List of Spills, the Source (Identified to the Best of the County's Ability), and a Appendix R4: Description of Follow-up Activities Taken List of Outfalls from Industrial and High Risk Runoff (IHRR) Facilities Appendix R5: Inspected During the Reporting Period Appendix R6: Updated List of High Priority Municipal Facilities with a High Potential of **Discharging Pollutants**

Floatables Monitoring Standard Operating Procedures

Appendix R7: Public Education and Participation Program Effectiveness Overview

List of County's Public Outreach and Education Activities and the Estimated Appendix R8:

Number of Individuals Reached through the Activities

Appendix R9: Dry Weather Screening Report Wet Weather Screening Report Appendix R10:

Appendix R11: Summary of Annual Infrastructure Coordination Meeting with VDOT

Appendix R12: Summary of the Biological Monitoring Results and Analysis

Appendix R13: In-Stream Monitoring Report

Appendix R14: Floatables Monitoring Standard Report

Appendix R15: Database of SWM Facilities Brought Online During the Reporting Period (FY23_FairfaxCounty_BMPData.pdf)

Appendix R16: Chesapeake Bay TMDL Action Plan Implementation Updates

TMDL Action Plan Implementation Updates Other Than Chesapeake Bay

Appendix R18 Summary of Program Effectiveness

INTRODUCTION

The following Municipal Separate Storm Sewer System (MS4) combined Program Plan update and Annual Report is submitted to the Virginia Department of Environmental Quality (DEQ) in compliance with Fairfax County's Virginia Stormwater Management Program (VSMP) MS4 permit (VA0088587). The permit was reissued on April 1, 2015 and shifted the reporting period from a calendar year to a fiscal year reporting cycle. As required by Part I.E.1) of the permit, this report covers the period from July 1, 2022 through June 30, 2023 and describes the continued activities performed to satisfy the county's permit requirements, as well as updates needed to satisfy new requirements. The county is currently operating under an administrative continuance of the existing permit in anticipation of permit renewal. Program Plan modifications are identified by their due date in the Permit Year columns.

In order to facilitate tracking of the updated Program Plan elements and associated reporting requirements, the Annual Report and Program Plan have been combined into a single document that includes the permit language, the county's Program Plan, the permit reporting requirements and the county's Annual Report on each requirement. The combined MS4 Program Plan and Annual Report is presented as a table that can be navigated using the MS4 Action ID assigned to each reporting requirement. This approach has multiple benefits including ensuring that all permit requirements are addressed, facilitating update of the Program Plan in conjunction with each Annual Report, and simplifying regulatory review by including all of the information relevant to each requirement in one place. The table contains the following columns:

Column Heading	Content
MS4 Action ID:	This column follows the structure of Part I of the permit and assigns an ID to each permit requirement. In some cases, permit sections that include multiple requirements have been broken out into separate MS4 Action IDs for clarity.
Permit Requirement:	This column contains the language as it appears in each section of the permit. <i>Permit language is shown in italics.</i>
Responsible Party:	This column identifies the department, division or subdivision responsible for maintaining compliance with each permit requirement.
2023 Program Plan Elements:	This column describes the county's program for compliance with each permit requirement for the 2023 reporting period. Where the program description or supporting materials do not fit in the table, they are included as a numbered appendix beginning with the letter "P" for Program Plan.
Permit Year:	This column is a group of five smaller columns (one for each year of the permit) and is used to visually highlight specific due dates (in green) and to identify the annual timeline for implementation of individual actions (in blue). When an action is not implemented during a specific year, the column is shaded in gray.
Specific Reporting Requirement:	Like the "Permit Requirement" column, this column contains the language for each specific reporting requirement that appears in the permit. Where there is no specific reporting requirement, the column is shaded gray. <i>Permit language is shown in italics</i> .
2023 Annual Report:	This column contains a report on the activities performed to comply with each permit requirement. Where the reported activities or supporting materials do not fit in the table, they are included as a numbered appendix beginning with the letter "R" for Annual Report. Where reporting on an action is not required during the reporting period, the column is shaded in gray.

MS4 Action		Responsible	2023 Program Plan Elements		Due Date		Annu		Specific Reporting	2023 Annual Report
ID	Permit Requirement	Party	(July 1, 2022 through June 30, 2023)		Pe	ermit Y	'ear		Requirement	(July 1, 2022 through June 30, 2023)
				1	2	3	4	5		
	A. DISCHARGES AUTHORIZED UNDER THIS STATE PERMIT									
	A.1. Authorized Discharges									
A.1.a.	This state permit authorizes the discharge of stormwater from all existing and new municipal separate stormwater point source discharges to surface waters from the Municipal Separate Storm Sewer System (MS4) owned or operated by the Fairfax County in Virginia.									
A.1.b.	The following discharges, whether discharged separately or commingled with municipal stormwater, are also authorized by this state permit for discharge through the MS4:									
A.1.b.1.	Non-stormwater discharges and stormwater discharges associated with industrial activity (defined at 9 VAC25-31-10) that are authorized by a separate Virginia Pollutant Discharge Elimination System (VPDES) permit;									
A.1.b.2.	Discharges from construction activities that are regulated under the Virginia Stormwater Management Program (VSMP) (9 VAC25-870 et seq.) and authorized by a separate VSMP authority permit or state permit; and									
A.1.b.3.	The following non-stormwater discharges unless the State Water Control Board or the permittee determines the discharge to be a significant source of pollutants to surface waters: (a) water line flushing; (b) landscape irrigation; (c) diverted stream flows; (d) rising ground waters; (e) uncontaminated ground water infiltration (as defined at 40 CFR Part 35.2005(20)); (f) uncontaminated pumped ground water; (g) discharges from potable water sources; (h) foundation drains; (i) air conditioning condensation; (j) irrigation water; (k) springs; (l) water from crawl space pumps; (m) footing drains; (n) lawn watering; (o) individual residential car washing; (p) flows from riparian habitats and wetlands; (q) dechlorinated swimming pool discharges; (r) street wash water; (s) discharges or flows from fire fighting activities; and (t) other activities generating discharges identified by the Department as not requiring VPDES authorization.	SWPD	 Non-stormwater discharges are tracked as part of the Illicit Discharge and Improper Disposal program. See MS4 Action ID B.2.e.1. 		•	•	•			

MS4 Action ID	Permit Requirement	Responsible Party	2023 Program Plan Elements (July 1, 2022 through June 30, 2023)	Due Date		Annual Timeline	Specific Reporting Requirement	2023 Annual Report (July 1, 2022 through June 30, 2023)
A.1.b.4.	Materials from a spill are not authorized unless the discharge of material resulting from a spill is necessary to prevent loss of life, personal injury, or severe property damage. The permittee shall take, or require the responsible party to take, all reasonable steps to minimize or prevent any adverse effect on human health or the environment in accordance with the permittee's program under Part I.B.2.f). (Spill Prevention and Response). This state permit does not transfer liability for a spill itself from the party(ies) responsible for the spill to the permittee nor relieve the party(ies) responsible for a spill from the reporting requirements of 40 CFR Part 117 and 40 CFR Part 302. The permittee is responsible for any reporting requirement listed under Part II.G of this state permit.							
	A.2. Permittee Responsibilities							
A.2.	This state permit establishes the specific requirements applicable to the permittee for the term of this state permit. The permittee is responsible for compliance with this state permit. The permittee shall implement and update the MS4 Program Plan (as set forth in Part I.B) to ensure compliance with this state permit. The Department has determined that implementation of the MS4 Program Plan reduces the discharge of pollutants to the maximum extent practicable. Where wasteloads have been allocated for pollutant(s) of concern in an approved Total Maximum Daily Load (TMDL), the permittee shall implement the special conditions as set forth in Part I.D of this state permit. Compliance with the requirements of this state permit shall also constitute adequate progress for this permit term towards complying with the assumptions and requirements of the applicable TMDL wasteload allocations such that the discharge does not cause or contribute to violations of the water quality standards.							
A.2-1.	The permittee shall clearly define the roles and responsibilities of each of the permittee's departments, divisions or subdivisions in maintaining permit compliance. If the permittee relies on another party to implement portions of the MS4 Program Plan, both parties must document the agreement in writing. The agreement shall be retained by the permittee with the MS4 Program Plan. Roles and responsibilities shall be updated as necessary. Where the permittee relies on another party to implement a portion of this state permit, responsibility for compliance with this state permit shall remain with the permittee.	SWPD	 Current roles and responsibilities, and responsible agencies, are described in the "Responsible Party" and "2023 Program Plan Elements" columns of this Program Plan. See Appendix P1 for the current list of responsible parties, their acronyms and the program elements that they implement. The county has written agreements with the following organizations to support implementation of portions of the MS4 Program Plan: Northern Virginia Soil and Water Conservation District (NVSWCD) Clean Fairfax Council Northern Virginia Regional Commission (NVRC) Clean Water Partners Fairfax County Park Authority (FCPA) Fairfax County Public Schools (FCPS) 	>	•	>	Each annual report shall include a current list of roles and responsibilities.	See the "Responsible Party" and "2023 Program Plan Elements" columns of this document, as well as Appendix P1, for the current list of responsible parties, their acronyms, and the program elements that they implement.

MS4 Action	Permit Requirement	Responsible			Due		Annu		Specific Reporting	2023 Annual Report
ID A.2-2.	In the event the permittee is unable to meet conditions of this state permit due to circumstances beyond the permittee's control, a written explanation of the circumstances that prevented permit compliance shall be submitted to the Department in the annual report. Circumstances beyond the permittee's control may include abnormal climatic conditions; weather conditions that make certain requirements unsafe or impracticable; or unavoidable equipment failures caused by weather conditions or other conditions beyond the reasonable control of the permittee (operator error and failure to properly maintain equipment are not conditions beyond the control of the permittee). The failure to provide adequate program funding, staffing or equipment maintenance shall not be an acceptable explanation for failure to meet permit conditions. The Board will determine, at its sole discretion, whether the reported information will result in an enforcement action. In addition, the permittee must report noncompliance which may adversely affect surface waters or endanger public health in accordance with Part II.I.		(July 1, 2022 through June 30, 2023) If Fairfax County is unable to meet the conditions of this permit due to circumstances beyond its control, the county will provide a list of circumstances that prevented permit compliance.		Date	•	Timeli	►	Requirement Each annual report shall include a list of those circumstances of non-compliance outside of the permittee's control.	(July 1, 2022 through June 30, 2023) There were no circumstances of non-compliance beyond the county's control during the reporting period.
A.3.	A.3. Legal Authority The permittee shall maintain and utilize its legal authority authorized by the Commonwealth of Virginia to control discharges to and from the MS4 in the manner established by the specific requirements of this state permit. The legal authority shall enable the permittee to:									
A.3.a.	Control the contribution of pollutants to the MS4;	LDS (124, 104) DPWES (124, 65, 109.1); FRD (62); HD (43.1, 46, 68.1, 69.1)	 The Stormwater Management Ordinance (Chapter 124), Erosion and Sediment Control Ordinance (Chapter 104), Fire Protection Ordinance (Chapter 62), Plumbing and Gas Provisions Ordinance (Chapter 65), Food and Food-Service Establishments Ordinance (Chapter 43.1), Health or Safety Menaces Ordinance (Chapter 46), Individual Sewage Disposal Facilities Ordinance (Chapter 68.1), Water Recreation Facilities Ordinance (Chapter 69.1), and Solid Waste Management Ordinance (Chapter 109.1) provide the authority to prohibit illicit discharges and connections, as well as illegal dumping. These ordinances are available online at www.municode.com/library (search for Fairfax County) or at this weblink: Fairfax County - Code of Ordinances. 	•	•	•	Þ	•		

MS4 Action ID	Permit Requirement	Responsible Party	2023 Program Plan Elements (July 1, 2022 through June 30, 2023)		Due Date		Annu Timel		Specific Reporting Requirement	2023 Annual Report (July 1, 2022 through June 30, 2023)
A.3.b.	Prohibit illicit discharges to the MS4;		 The following ordinances provide authority to prohibit illicit discharges and connections, as well as illegal dumping. The Stormwater Management Ordinance (Chapter 124), Erosion and Sediment Control Ordinance (Chapter 104), Fire Protection Ordinance(Chapter 62), Plumbing and Gas Provisions Ordinance(Chapter 65), Food and Food-Service Establishments Ordinance (Chapter 43.1), Health or Safety Menaces Ordinance (Chapter 46), Individual Sewage Disposal Facilities Ordinance (Chapter 68.1), Water Recreation Facilities Ordinance (Chapter 69.1), and Solid Waste Management Ordinance (Chapter 109.1). These ordinances are available online at www.municode.com/library (search for Fairfax County) or at this weblink: Fairfax County - Code of Ordinances. 	•	•	•	•	•		
A.3.c.	Control the discharge of spills and the dumping or disposal of materials other than stormwater (e.g. industrial and commercial wastes, trash, used motor vehicle fluids, leaf litter, grass clippings, animal wastes, etc.) into the MS4;	LDS (124, 104) DPWES (124, 65, 109.1); FRD (62); HD (43.1, 46, 68.1, 69.1)	 The Stormwater Management Ordinance (Chapter 124), Erosion and Sediment Control Ordinance (Chapter 104), Fire Protection Ordinance (Chapter 62), Plumbing and Gas Provisions Ordinance (Chapter 65), Food and Food-Service Establishments Ordinance (Chapter 43.1), Health or Safety Menaces Ordinance (Chapter 46), Individual Sewage Disposal Facilities Ordinance (Chapter 68.1), Water Recreation Facilities Ordinance (Chapter 69.1), and Solid Waste Management Ordinance (Chapter 109.1) provide the authority to control the discharge of spills and the dumping or disposal of materials other than stormwater into the MS4. These ordinances are available online at www.municode.com/library (search for Fairfax County) or at this weblink: Fairfax County - Code of Ordinances. 	•	•	•	•	•		

MS4 Action	Permit Requirement	Responsible		Due		Annual	Specific Reporting	2023 Annual Report
ID	· ·	Party	(July 1, 2022 through June 30, 2023)	Date		Timeline	Requirement	(July 1, 2022 through June 30, 2023)
A.3.d.	Require compliance with conditions in ordinances, permits, contracts, inter-jurisdictional agreements, or orders; and		The county has the authority to require compliance related to implementing the permit requirements, including but not limited to: • Conditions in ordinances (including permits and orders issued under ordinances): The county has authority as authorized by state law and as stated in local ordinances, including options for escalating enforcement steps as appropriate in the county's exercise of its enforcement discretion as the regulator of covered third party activities. Local enforcement authority includes: Stormwater Management Ordinance (Chapter 124): see Article 8 – Violations and Penalties. Erosion and Sediment Control Ordinance (Chapter 104): see § 104-1-12 Penalties, Injunctions, and Other Legal Actions. Fire Protection Ordinance(Chapter 62): see § 62-1-1 Penalty: § 62-2-5 Powers of arrest. Plumbing and Gas Provisions Ordinance (Chapter 65): see Article 7 Penalties. Food and Food-Service Establishments Ordinance (Chapter 43.1): see Article 4 - Penalties; § 8-4 Inspection and Correction of Violations. Health or Safety Menaces Ordinance (Chapter 46): see § 46-1-3 - Abatement of health or safety menaces. Individual Sewage Disposal Facilities Ordinance (Chapter 69.1): see § 69.1-1-22 Penalties. Water Recreation Facilities Ordinance (Chapter 109.1): see Article 9 - Enforcement. • Contracts and inter-jurisdictional agreements: To the extent authorized by state law, the county has authority to enter into and carry out contracts and, in event of breach of any contract by a counterparty, to enforce such contracts according to the provisions thereof and by legal action for breach of contract in the county's discretion.		•			

MS4 Action ID	Permit Requirement	Responsible Party	e 2023 Program Plan Elements (July 1, 2022 through June 30, 2023)		Due Date		Annua Timelir		Specific Reporting Requirement	2023 Annual Report (July 1, 2022 through June 30, 2023)
A.3.e.	Carry out all inspections, surveillance, and monitoring procedures necessary to determine compliance and noncompliance with permit conditions including the prohibition on illicit discharges to the MS4.	LDS (124, 104) DPWES (124, 65,	The county has authority to conduct inspections/monitoring etc. related to implementing the permit requirements, including but not limited to: • Stormwater Management Ordinance (Chapter 124): see § 124-1-8. – Right of Entry; § 124-2-5. – Monitoring, Reports, Investigations, and Inspections: § 124-9-4 – Standards for Inspection of Industrial and Commercial Property Discharging to the county MS4. • Erosion and Sediment Control Ordinance (Chapter 104): see § 104-1-5. – Monitoring and inspections. • Fire Protection Ordinance(Chapter 62): see § 62-2-5 Powers of arrest (addresses investigation of environmental crimes). • Food and Food-Service Establishments Ordinance (Chapter 43.1): see § 8-4 Inspection and Correction of Violations.; § 8-402.11. – Allowed at Reasonable Times after Due Notice. • Health or Safety Menaces Ordinance (Chapter 46): see § 46-1-2 – Inspection for health or safety menaces. • Individual Sewage Disposal Facilities Ordinance (Chapter 68.1): see § 68.1-2-3. – Inspection of individual sewage disposal systems by Administrative Authority. • Water Recreation Facilities Ordinance (Chapter 69.1): see § 69.1-1-22. – Inspections.	•	•	•	•	•	requirement	(outy 1, 2022 timough outle 50, 2025)
A.3-1.	The permittee shall review and update its ordinances and other legal authorities such as permits, orders, contracts, and inter-jurisdictional agreements as necessary to continue providing adequate legal authority to control discharges to and from the MS4.	SWPD	Fairfax County's current ordinances and other legal authorities provide adequate legal authority to control discharges to and from the MS4. Ordinances and other legal authorities will be reviewed annually as part of the Program Plan review.	•	•	•	•	•		
A.4.	A.4. MS4 Program Resources The permittee shall submit to the Department a copy of each fiscal year's budget including its proposed capital and operation and maintenance appropriate to propose to propose the proposed to proposed the proposed to propose the proposed to proposed the proposed the proposed to proposed the propo	SWPD	The fiscal year's budget will be provided as required.						budget including its proposed capital and	In FY 2006 the Fairfax County Board of Supervisors dedicated the value of one penny of the real estate tax, or approximately \$20 million annually, to stormwater capital projects. As part of the FY 2010 Adopted Budget Plan, a
	expenditures necessary to accomplish the activities required by this state permit. The permittee shall describe its method of funding the stormwater program with the copy of the fiscal year budget.			•	>	•	•	•	expenditures necessary to accomplish the activities required by this state permit shall be submitted with each annual report.	new service district was created to support the stormwater management program, as authorized by §15.2-2400 <i>et seq.</i> of the Code of Virginia. As part of the FY 2024 budget, the Board of Supervisors established the stormwater service district levy at \$0.0325 (three and a quarter cents) per \$100 of assessed real estate value. The stormwater service district will generate approximately \$100,802,650 million in FY 2024 that will be dedicated to funding the entire stormwater management program. This includes both staff operating requirements and stormwater capital projects. A copy of the FY 2024 Fairfax County Adopted Budget Plan (Vol. 2), Stormwater Services Budget has been included in Appendix R1 and is available online at: Fund 40100: Stormwater Services - FY 2024 Adopted Budget Plan (fairfaxcounty.gov)

MS4 Action ID	Permit Requirement	Responsible Party	2023 Program Plan Elements (July 1, 2022 through June 30, 2023)		Due Date		Annu Timeli		Specific Reporting Requirement	2023 Annual Report (July 1, 2022 through June 30, 2023)
	A.5. Permit Maintenance Fees									
A.5.	Permit maintenance fees shall be paid in accordance with Part XIII of the VSMP regulations (9 VAC 25-870-700 et seq.).	SWPD	The permit maintenance fee will be paid as required.	•	•	•	>	>		Fairfax County's MS4 permit maintenance fee was paid with check number 2200632351 dated August 24, 2022.
	A.6. MS4 Program Plan									
A.6.	The permittee shall maintain, implement and enforce an MS4 Program Plan accurately documenting the MS4 Program including all additions, changes and modifications. For the purposes of this state permit, the MS4 Program Plan is considered a single document, but may actually consist of separate documents (e.g., dry weather screening plans, wet weather monitoring plans, TMDL Action Plans, annual reports). Policies, ordinances, strategies, checklists, watershed plans and other documents may be incorporated by reference provided the latest revision date is included in the MS4 Program Plan and all documents are available upon request. Specific reference shall be made to any ordinance more stringent than the Virginia Stormwater Management Act (§62.1-44.15:24 et seq) and VSMP regulations (9 VAC 25-870 et seq.), the Virginia Erosion and Sediment Control Law (§ 62.1-44.15:51 et seq.) and Regulations (9 VAC 25-840 et seq.) and the Chesapeake Bay Preservation Act (§ 62.1-44.15:67 et seq.) and Chesapeake Bay Preservation Area Designation and Management Regulations (9 VAC 25-830 et seq). The MS4 Program Plan is an enforceable part of this state permit. Updates to the MS4 program plan shall be submitted to the Department for review and approval in accordance with the due dates established by this state permit. Updates to the MS4 Program Plan shall be posted on the permittee's website and provided in another location easily accessible to the		 This document is Fairfax County's MS4 Program Plan, which has been developed to document the county's MS4 Program as it exists at the end of the second full year of this permit cycle. The county reserves its full discretion to modify this plan in accordance with applicable laws (including Virginia Code Titles 15.2 and 62.1), applicable regulations, and the terms of this permit. After submission to DEQ with the county's 2032 Annual Report, the MS4 Program Plan will be posted to the county's website. A hard copy of the MS4 Program Plan is available in the Virginia Room located on the second floor of the City of Fairfax Regional Library, 10360 North St, Fairfax, VA 22030. See MS4 Action ID B.2.j.4 	•	•	•	•	•	due March 31, 2015 as a baseline, the permittee's annual report due October 1, 2016 under this state permit shall include the	Fairfax County's 2023 MS4 Program Plan is contained in the "Program Plan Elements" column of this document and is available to the public on the Fairfax County website at the following link: https://www.fairfaxcounty.gov/publicworks/stormwater/ms4-program-plan-and-annual-reports • A hardcopy of the 2023 MS4 Program Plan is located in the Virginia Room located on the second floor of the City of Fairfax Regional Library, 10360 North St, Fairfax, VA 22030. • The county submitted an updated MS4 Program Plan (Reapplication Program Plan) on October 1, 2019 that included benchmarks and milestones for the next permit cycle as required in Part II.M of the permit. This Reapplication Program Plan included suggested changes to permit language for the next permit cycle and should be reviewed as part of permit reissuance.
	public.									
A.7.	A.7. MS4 Program Review and Updates MS4 Program Review: The permittee will review	SWPD	The MS4 Program Plan will be reviewed annually						All modifications and	Fairfax County has reviewed the MS4 Program Plan in accordance with the
A.r.	the current MS4 Program Plan annually, in conjunction with the preparation of the annual report required under Part I.E of this state permit.	3WI D	and updated as needed.	•	•	>	>	•	proposed modifications shall	requirements of the renewed permit. This review resulted in no additional changes:
A.7.a.	MS4 Program Updates and Modifications: Modifications to the MS4 Program Plan are expected throughout the life of this state permit as part of the iterative process to reduce									

MS4 Action ID	Permit Requirement	Responsible Party	2023 Program Plan Elements (July 1, 2022 through June 30, 2023)	Due Date	Annual Timeline	Specific Reporting Requirement	2023 Annual Report (July 1, 2022 through June 30, 2023)
	pollutant loading and protect water quality. As such, modifications made in accordance with this state permit as a result of the iterative process do not require modification of this state permit unless the Department determines the changes meet the criteria referenced in 9 VAC 25-870-630 or 9 VAC 25-870-650. Updates and modifications to the MS4 Program Plan may be made during the life of the permit in accordance with the following procedures: 1) Adding (but not eliminating or replacing) components, controls, or requirements to the MS4 Program Plan may be made by the permittee at any time. Additions shall be reported as part of the annual report. 2) Updates and modifications to specific	Party	(July 1, 2022 through June 30, 2023)	Date		Requirement	(July 1, 2022 through June 30, 2023)
	standards and specifications, schedules, operating procedures, ordinances, manuals, checklists and other documents routinely evaluated and modified are authorized under this state permit provided that the updates and modifications are performed in a manner (i) that is consistent with the conditions of this state permit, (ii) that ensure public notice and participation requirements established in this state permit are followed, and (iii) that the updates and modifications are documented in the annual report.						
	3) Replacing, or eliminating without replacement, any ineffective or infeasible strategies, policies and Best Management Practices (BMPs) specifically identified in this state permit with alternate strategies, policies and BMPs may be requested at any time. Such requests shall include the following: (a) An analysis of how and/or why the BMPs, strategies, or policies are ineffective or infeasible including information on whether the BMPs, strategies, or policies are cost prohibitive;						
	 (b) Expectations on the effectiveness of the replacement BMPs, strategies, or policies; (c) An analysis of how the replacement BMPs are expected to achieve the goals of the BMPs to be replaced; (d) A schedule for implementing the replacement BMPs, strategies and policies; and (e) An analysis of how the replacement strategies and policies are expected to 						
	improve the permittee's ability to meet the goals of the strategies and policies being replaced. Requests or notifications shall be made in writing to the Department and signed in accordance with 9 VAC 25-870-370 of the VSMP regulations. Modification to the MS4 Program Plan shall become effective and enforceable upon written approval from the Department. Major						

MS4 Action ID	Permit Requirement	Responsible Party	2023 Program Plan Elements (July 1, 2022 through June 30, 2023)	Due Date	Annual Timeline	Specific Reporting Requirement	2023 Annual Report (July 1, 2022 through June 30, 2023)
	modifications to the MS4 Program Plan as defined in 9 VAC 25-870-10 may require that the permit be reopened and modified pursuant to 9 VAC 25-870-630.						
A.7.b.	MS4 Program Updates Requested by the Department of Environmental Quality: In a manner and following procedures in accordance with the Virginia Administrative Processes Act, the VSMP regulations and other applicable State laws, statutes and regulations, the Department may request changes to the MS4 Program Plan to assure compliance with the statutory requirements of the Virginia Stormwater Management Act and associated regulations and to: 1) Address impacts on receiving water quality caused by discharges from the MS4; 2) Include more stringent requirements necessary to comply with new State or Federal statutory or regulatory requirements; or 3) Include such other conditions necessary to comply with State or Federal statutory or regulatory requirements. Proposed changes requested by the Department shall be made in writing and set forth the basis for and objective of the modification as well as the proposed time schedule for the permittee to develop and implement the modification. The permittee may propose alternative program modifications and/or time schedules to meet the objective of the requested modification, but any such modifications are at the discretion of the Department.						
	B. STORMWATER MANAGEMENT The following subparts describe the requirements for the permittee to implement in its MS4 Program during this state permit term:						
	B.1. Planning						

MS4 Action ID	Permit Requirement	Responsible Party	2023 Program Plan Elements (July 1, 2022 through June 30, 2023)		Due Date		Annu		Specific Reporting Requirement	2023 Annual Report (July 1, 2022 through June 30, 2023)	
B.1-1.	No later than 12-months after the effective date of this state permit, the permittee shall submit to the Department a summary of potential stormwater management projects which may be selected from the permittee's watershed management plans to be completed during the term of the permit. Projects addressing stormwater quantity may be included if there is a water quality benefit to the project. At a minimum, the permittee shall address the following for each project in the summary: type of project or BMP, number of acres which the BMP treats, impervious and pervious acreage treated by the potential project, condition of the downstream channel, amount of total pollutant reduction, feasibility for implementation, and estimated cost of implementation. The summary shall include a prioritized list of the identified projects for consideration of implementation.	SWPD	The summary of potential stormwater management projects which may be selected from the permittee's watershed management plans to be completed during the term of the permit is provided in Appendix P2.						Although not a specific reporting requirement in the permit, a summary of potential stormwater management projects was submitted to the Department no later than 12 months after the effective date of this state permit.		
B.1-2.	The permittee shall continue to seek public comment in development of the plans. A copy of the completed plans shall be placed on the permittee's website no later than 30 days after it is submitted to the Department.	SWPD	All of the watershed management plans have been completed and links to the completed plans are provided on the county's website: https://www.fairfaxcounty.gov/publicworks/stormwater/watersheds	016 ¥	•	•	•	•		The following web link to the county's watershed management probabilities and submitted to DEQ on March 30, 2016: https://www.fairfaxcounty.gov/publicworks/stormwater/watershe	
	B.2. MS4 Program Implementation										
	B.2.a. Construction Site Runoff and Post Construction Runoff from Areas of New Development and Development on Prior Developed Lands										
B.2.a.1.	The permittee shall implement a local erosion and sediment control program consistent with	LDS	 The county continues to implement and enforce Fairfax County Code Chapter 104, Erosion and 						Each annual report shall contain the number of	Number of regulated land disturbing activities approved:	947
	the Virginia Erosion and Sediment Control Law § 62.1-44.15:51 of the Code of Virginia and		Sediment Control, and Chapter 124, Stormwater Management Ordinance. The county's erosion						regulated land disturbing activities approved and the	Total number of acres disturbed:	1,364
	Virginia Erosion and Sediment Control Regulations 9 VAC 25-840 et seq. and a		and sediment control program and stormwater management program have been approved by						total number of acres disturbed.	Number of VESCP inspections conducted:	13,204
	stormwater management program consistent with the Virginia Stormwater Management Act §		DEQ as consistent with the Virginia Erosion and Sediment Control Law, the Virginia Stormwater	•	•	•	•	•	 Each annual report shall contain the number of land 	Number of VSMP inspections conducted:	392
	62.1-44.15:24 of the Code of Virginia and Virginia Stormwater Management Program		Management Act, and their attendant regulations. The county uses 2,500 square feet, which is the						disturbing activity inspections conducted and	Number of VESCP Notices of Violation Issued:	133
	Regulations 9 VAC 25-870 et seq.		threshold for land disturbing activities to be regulated under the county's erosion and sediment control program, as the threshold for reporting the number of regulated land disturbing activities and the total number of acres disturbed.						the number and type of each enforcement action taken.	Number of VSMP Notices of Violation Issued:	15
B.2.a.2.	The permittee shall identify in the MS4 Program Plan all legal authorities for erosion and sediment control and stormwater management that are more stringent than those required under 9 VAC 25-840 et seq. and/or 9 VAC 25-870 et seq. that have been adopted in accordance with § 62.1-44.15:65 and/or § 62.1-44.15:33 of the Code of Virginia.	LDS	The county has identified current county requirements that are more stringent than state law/regulations in an Erosion and Sediment Control Ordinance Stringency Table and a Stormwater Management Ordinance Stringency Table (see Appendix P3 and P4).	•	•	•	>	•	include a summary of actions taken by the permittee to implement Part	Fairfax County has implemented a local Virginia E&S Control P (VESCP) and a local Virginia Stormwater Management Program consistent with the applicable state regulations. The VESCP an programs are fully approved by DEQ and are implemented by the Department of Land Development Services (LDS).	n (VSMP) d VSMP

MS4 Action ID	Permit Requirement	Responsible Party	2023 Program Plan Elements (July 1, 2022 through June 30, 2023)		Due Date		Annua Timelir		Specific Reporting Requirement	2023 Annual Report (July 1, 2022 through June 30, 2023)
B.2.a-a.	See MS4 Action ID B.2.h.2.a.1.	MSMD	See MS4 Action ID B.2.h.2.a.1.		October 1, 2016 ★				The annual report due October 1, 2016 shall include the permittee's strategy to address maintenance of stormwater management controls that are designed to treat stormwater runoff solely from the individual residential lot on which they are located.	
B.2.a-b.	Part I.D.1)(i) of the permit requires inclusion in the Chesapeake Bay TMDL Action Plan of a list of future projects that qualify as grandfathered in accordance with 9 VAC 25-870-48.	LDS	The county's list of known land disturbing projects that qualify under the 'Grandfathering' provision of the VSMP regulations found at 9VAC25-870-48 were submitted with the 2016 Annual Report.		October 1, 2016				The annual report due October 1, 2016 shall include a list of all known land disturbing projects that qualify under the 'Grandfathering' provision of the VSMP regulations found at 9 VAC 25-870-48.	
	B.2.b. Retrofitting on Prior Developed Lands									
B.2.b.	From the list of stormwater management projects included in the analysis required in Part I.B.1, the permittee shall complete at least thirty (30) projects no later than the expiration date of this state permit. Projects implemented to meet the requirements of Part I.D of this state permit (TMDL Action Plan and Implementation for the Chesapeake Bay Special Condition or TMDL Action Plans other than the Chesapeake Bay TMDL) may be used to meet the requirements of this special condition. For retrofit projects that do not serve to meet the requirements of Part I.D, the permittee shall submit a summary of projects implemented during the reporting period with each annual report including type of land use being retrofitted, retrofit performed, completion date or anticipated completion date, total acreage retrofitted, total impervious and pervious acreage, and location by latitude and longitude (in decimal degrees).		 The county will implement at least 30 projects from the list of projects required in Part I.B.1 no later than the expiration date of this permit. Stormwater retrofit projects are implemented to restore streams and provide stormwater management through the construction of a range of practices from onsite green infrastructure to regional detention ponds. Retrofits to existing stormwater management facilities are also implemented to improve water quality. These can include the use of shallow wetland marshes to enhance nutrient uptake and provide an increase in water absorption and transpiration. A secondary benefit of wetland marshes and naturally vegetated pond floors is the creation of habitat for wildlife. 	•	•	•	•	March 31, 2020 ★	Each annual report shall include a status update for those projects for which implementation began during the reporting period.	 Fairfax County reported completion of 30 projects from the list of projects submitted in compliance with Part I.B.1 of the permit during FY18. All projects implemented serve to meet the requirements of Part I.D. of the permit.
	B.2.c. Roadways									
B.2.c.	Streets, roads, and parking lots maintained by the permittee shall continue to be operated and maintained in a manner to minimize discharge of pollutants, including those pollutants related to deicing or sanding activities.	MSMD	The county meets this requirement through implementation of the actions described below.							

MS4 Action	Permit Requirement	Responsible			Due		Annu		Specific Reporting	2023 Annual Report
B.2.c.1.	No later than 12-months after the effective date of this state permit, the permittee shall develop and maintain an accurate list of permittee maintained roads, streets, and parking lots that includes the street name, the miles of roadway not treated by BMPs, and miles of roadway treated with BMPs.	MSMD	 (July 1, 2022 through June 30, 2023) The majority of public roads in the county (interstate, primary, secondary, and residential) are maintained and operated by the Virginia Department of Transportation (VDOT), which is covered by a separate Phase II MS4 permit. Fairfax County is responsible for maintaining several miles of discontinuous road segments, many of which are unpaved. The county's street maintenance program is an interim program designed to provide essential maintenance, pending acceptance of the road segment into Virginia's Secondary Road System. The county currently operates and maintains parking lots associated with county facilities (such as government centers, libraries, fire stations, police stations, health centers, bus transit facilities, park and ride lots, commuter rail stations, public housing facilities, and staffed park locations). Fairfax County maintains a list of permittee maintained roads, streets and parking lots that complies with the permit requirements. 	March 31, 2016 ★	Date ►	•	Timeli	ne ▶	Requirement	(July 1, 2022 through June 30, 2023)
B.2.c.2.	No later than 36-months after the effective date of this state permit, the permittee shall develop and implement written protocols for permittee maintained road, street, and parking lot maintenance, equipment maintenance and material storage designed to minimize pollutant discharge.	MSMD	The county will complete the development of appropriate SOPs by March 31, 2018.			March 31, 2018 ★	•	>	copy of the written protocols	During FY18, the County developed Outdoor Material Storage; Parking Lot and Street Sweeping; Roadway and Parking Lot Construction and Maintenance; and Vehicle and Equipment Repair and Maintenance Procedures as required by the permit. The procedures can be found in Appendices P5-P8.
B.2.c.3.	Materials utilized for deicing and sanding activities shall remain covered from precipitation until application.	MSMD	Deicing materials are stored in bulk in large, covered bins at all facilities operated by MSMD, the FCPA mobile crew storage facility, FCPS central bulk storage facility and the I-95 landfill. For all county storage sites, sand and deicing materials remain covered unless being loaded. After loading, any excess material is swept or shoveled back into the storage pile or container and covered.	•	•	>	>	Þ		
B.2.c.4.	The permittee shall not apply any deicing agent containing urea or other forms of nitrogen or phosphorus to parking lots, roadways, and sidewalks or other paved surfaces.	MSMD	 Fairfax County currently uses sand as an abrasive and calcium chloride or rock salt for deicing roadways. The county has changed from calcium chloride to magnesium chloride for deicing walkways; however, this change is not feasible for roadways where public safety is the first priority. Fairfax County does not apply deicing agents containing urea or other forms of nitrogen or phosphorus to parking lots, roadways, and sidewalks or other paved surfaces. 	•	Þ	•	•	>		
	B.2.d. Pesticide, Herbicide, and Fertilizer Application	0.1.5								
B.2.d.	The permittee shall continue to control the discharge of pollutants related to the storage and application of pesticides, herbicides, and fertilizers applied to permittee rights of way, parks, and other permittee property, as follows:	SWPD	The county meets this requirement through implementation of the actions described below.							

MS4 Action	Permit Requirement	Responsible Party	2023 Program Plan Elements (July 1, 2022 through June 30, 2023)		Due Date		Annu		Specific Reporting Requirement	2023 Annual Report (July 1, 2022 through June 30, 2023)
B.2.d.1.	The permittee shall develop and implement turf and landscape nutrient management plans that have been developed by a certified nutrient management planner in accordance with § 10.1-104.2 of the Code of Virginia on all lands owned or operated by the permittee where nutrients are applied to a contiguous area greater than one acre in accordance with the following schedule:	. u.ty								(ouly 1, 2022 an ough cano 30, 2020)
B.2.d.1.a.	No later than 12-months after the effective date of this state permit the permittee shall identify all permittee lands where nutrients are applied to a contiguous area of more than one acre. A latitude and longitude shall be provided for each such piece of permittee land.	SWPD	County staff has identified all county lands where nutrients are applied to a contiguous area of more than one acre. A latitude and longitude have been provided for each area.	March 31, 2016 ★	•	•	•	•	The report due October 1, 2016 shall contain a list of all permittee lands and applicable acreage on which nutrients are applied to more than one contiguous acre.	
B.2.d.1.b.	The permittee shall develop and implement turf and landscape nutrient management plans on all permittee lands where nutrients are applied to a contiguous area of more than one acre. The following measurable goals are established for the development and implementation of turf and landscape nutrient management plans.	SWPD	 County staff has started the development and implementation of turf and landscape nutrient management plans for county lands where nutrients are applied to a contiguous area of more than one acre – see MS4 Action ID B.2.d.1.a. The plans will be developed to meet the schedule outlined in MS4 Action IDs B.2.d.1.b.1-3. 	•	•	•	•	March 31, 2020 ★	Each annual report submitted after October 1, 2016 shall report on compliance with the turf and landscape nutrient management plan implementation schedule and include a list of the permittee's properties for which turf and landscape nutrient management plans have been implemented during the reporting year and the cumulative total of acreage under turf and landscape nutrient management plans.	 Fairfax County has developed nutrient management plans for 100% of the lands where nutrients are applied to a contiguous area of more than one acre. See Appendix R2 for the full list of county land requiring nutrient management plans and the status of nutrient management plan implementation.
B.2.d.1.b.1.	No later than 24-months after the effective date of this state permit, not less than 15% of all identified acres will be covered by turf and landscape nutrient management plans.	SWPD	See MS4 Action ID B.2.d.1.b.	>	March 31, 2017 ★				See MS4 Action ID B.2.d.1.b.	
B.2.d.1.b.2.	No later than 36-months after the effective date of this state permit, not less than 40% of all identified acres will be covered by turf and landscape nutrient management plans.	SWPD	See MS4 Action ID B.2.d.1.b.	>	•	March 31, 2018 ★			See MS4 Action ID B.2.d.1.b.	
B.2.d.1.b.3.	No later than 48-months after the effective date of this state permit, not less than 75% of all identified acres will be covered by turf and landscape nutrient management plans.	SWPD	See MS4 Action ID B.2.d.1.b.	>	•	>	March 31, 2019 ★		See MS4 Action ID B.2.d.1.b.	

MS4 Action	Dormit Dogwiroment	Responsible	2023 Program Plan Elements		Due		Ann	ual	Specific Reporting	2023 Annual Report
ID	Permit Requirement	Party	(July 1, 2022 through June 30, 2023)		Date		Time	line	Requirement	(July 1, 2022 through June 30, 2023)
B.2.d.1.c.	The permittee shall annually track the following:	SWPD	 The county will track the information described in MS4 Action IDs B.2.d.1.c.1-3. This information will be used for Specific Reporting Requirements for MS4 Action IDs B.2.d.1.a. and B.2.d.1.b. 	•	•	•	•	>	See MS4 Action IDs B.2.d.1.a. and B.2.d.1.b.	
	The total acreage of permittee lands upon which nutrients are applied and controlled using general county guidelines or standard operating procedures;	SWPD	County staff will track the total acreage where nutrients are applied on identified county lands with a contiguous area greater than one acre.	•	•	•	•	>	See MS4 Action IDs B.2.d.1.a. and B.2.d.1.b.	
B.2.d.1.c.2.	The acreage of permittee lands where turf and landscape nutrient management plans are required; and	SWPD	County staff will track the acreage where turf and landscape nutrient management plans are required.	•	•	•	•	>	See MS4 Action IDs B.2.d.1.a. and B.2.d.1.b.	
B.2.d.1.c.3.	The acreage of permittee lands covered by turf and landscape nutrient management plans that have been implemented.	SWPD	County staff will track the acreage of county lands covered by turf and landscape nutrient management plans.	•	•	•	•	>	See MS4 Action IDs B.2.d.1.a. and B.2.d.1.b.	
B.2.d.2.	The permittee shall continue to employ good housekeeping/pollution prevention measures in the application, storage, transport and disposal of pesticides, herbicides and fertilizers.	SWPD	 All pesticide and herbicide applications are performed by certified technicians. The county maintains general guidelines and procedures to be followed in the application, storage, transport and disposal of pesticides, herbicides and fertilizers. County personnel and private contractors follow the Virginia Department of Conservation and Recreation's nutrient management training and certification and the Virginia Department of Agriculture's guidelines for certification and training of pesticide applicators. 	•	•	•	•	•		
B.2.d.3.	The permittee may regulate the use, application, or storage of fertilizers pursuant to §3.2-3602 of the Code of Virginia.	SWPD	No additional local fertilizer requirements are in place at this time beyond state requirements.	•	•	•	•	•		
B.2.d.4.	The permittee shall track the acreage of permittee lands managed under Integrated Pest Management Plans.	SWPD	Fairfax County tracks the acreage of county lands managed under Integrated Pest Management Plans.	•	•	•	•	>	Each annual report shall include the number of acres managed under Integrated Pest Management Plans.	Fairfax County has 312.9 acres managed under Integrated Pest Management Plans. - Green Springs Garden manages 31 acres of IPMs - Laurel Hill manages 281.9 acres of IPMs
	B.2.e. Illicit Discharges and Improper Disposal									
B.2.e.	Discharges to the MS4 not authorized by this state permit shall be effectively prohibited.	FRD; DPWES; HD	The county will continue to implement and enforce Fairfax County Fire Prevention Ordinance (Chapter 62), Stormwater Management Ordinance (Chapter 124), Food and Food-Service Establishments Ordinance (Chapter 43.1), Individual Sewage Disposal Facilities Ordinance (Chapter 68.1), Water Recreation Facilities Ordinance (Chapter 69.1), Sanitary Sewers and Sewage Disposal Ordinance (Chapter 67.1), and Solid Waste Management Ordinance (Chapter 109). The county will update these authorities as needed and to the extent allowed by state enabling authority.	•	•	•	•	•		

MS4 Action	Permit Requirement	Responsible Party	2023 Program Plan Elements (July 1, 2022 through June 30, 2023)		Due Date		Annual Timeline		Specific Reporting Requirement	2023 Annual Report (July 1, 2022 through June 30, 2023)
B.2.e.1.	In accordance with Part I.A.1.b), certain non- stormwater discharges to the MS4 need not be addressed as illicit discharges or improper disposal. The MS4 Program Plan shall identify any non-stormwater discharges listed under Part I.A.1.b), where the permittee has imposed any conditions on the discharges to the MS4. The permittee shall prohibit, on a case-by-case basis, any individual non-stormwater discharge (or class of non-stormwater discharges) otherwise allowed under this paragraph that is determined to be contributing significant amounts of pollutants to the MS4.	SWPD	 The county has not imposed any conditions on non-stormwater discharges to the MS4 that are authorized under Part I.A.1.b) of the permit. The county will prohibit on a case-by-case basis or by class any non-stormwater discharge otherwise allowed under the permit that the county determines to be contributing significant amounts of pollutants to the MS4 based on factual findings from an analysis of relevant data and that the county determines are necessary to protect water quality. 	•	•	•		•		
B.2.e.2.	The permittee shall continue implementing a sanitary sewer inspection program to minimize the exfiltration from the sanitary system to the MS4. The permittee shall inspect a minimum of 750,000 linear feet of sanitary sewer during this permit cycle.	WCD	 The county will continue to implement the Sanitary Sewer Infiltration Abatement Program. A minimum of 750,000 linear feet of sanitary sewer will be inspected during this permit cycle. 	>	•	•	•	>	Each annual report shall include the amount of linear feet of sanitary sewer inspected during the reporting year.	Fairfax County inspected 1,235,446 linear feet of existing sanitary sewers during the reporting year.
B.2.e.3.	The permittee shall continue to implement a program to reduce the discharge of floatables (e.g. litter and other human-generated solid refuse) in accordance with Part I.C.3.	SWPD; MSMD	 The county will continue to implement a program to reduce the discharge of floatables consisting of the following two elements: The county removes floatables and other litter from county-operated stormwater management facilities. The county has a memorandum of understanding with the Clean Fairfax Council to implement a litter control and recycling education program (see MS4 Action ID B.2.j.1.f.) and to monitor the discharge of floatables from the MS4 (see MS4 Action ID C.3.a.) 	•	•	•	•	>		
B.2.e.4.	The permittee shall prohibit the dumping or disposal of used motor vehicle fluids, household hazardous wastes, sanitary sewage, grass clippings, leaf litter, and animal wastes into the MS4. The permittee shall ensure the implementation of programs to collect used motor vehicle fluids (such as oil and antifreeze) for recycling, reuse, or proper disposal and to collect household hazardous waste materials (including paint, solvents, pesticides, herbicides, and other hazardous materials) for recycling, reuse, or proper disposal. Such programs shall be readily available to all private residents and shall be publicized and promoted on a regular basis not less than twice per year.	DSWCR	 The county will continue to implement and enforce the county Fire Prevention Ordinance (Chapter 62), Stormwater Management Ordinance (Chapter 124), Sanitary Sewers and Sewage Disposal Ordinance (Chapter 67.1), and Solid Waste Management Ordinance (Chapter 109). The county will review these authorities and update as needed and to the extent allowed by state enabling authority. The county will continue to implement a program that collects used motor vehicle fluids and household hazardous waste (HHW) materials from private residents for recycling, reuse, or proper disposal. The program will be publicized and promoted on the county's website and through other means (press releases, newspaper advertising, etc.) at least twice per year. See MS4 Action ID B.2.j.a.d for information on promotion of the county's Household Hazardous Waste Program. 	•	•	•	•	•		

MS4 Action	Permit Requirement	Responsible		Due		Annu		Specific Reporting	2023 Annual Report
ID	· ·	Party	(July 1, 2022 through June 30, 2023)	Date		Timeli	ne	Requirement	(July 1, 2022 through June 30, 2023)
B.2.e.5.	The permittee shall continue to implement a program to locate and eliminate illicit discharges and improper disposal into the MS4. This program shall include dry weather screening activities to locate portions of the MS4 with suspected illicit discharges and improper disposal, as described in Part I.B.2.I)(1) of this state permit.	SWPD	 The county will continue to implement its dry weather screening program as described in MS4 Action ID B.2.I.1.a. The county will continue to respond to reports of suspected illicit discharges and improper disposal (IDID). Initial IDID reports document what is known about the suspected IDID and help identify the party responsible for addressing the discharge. If a significant pollutant load (including but not limited to a discharge of sewage, industrial waste, other wastes or any noxious or deleterious substance or a hazardous substance) from a property enters state waters, DEQ shall be notified immediately upon discovery of the discharge (or no later than 24 hours), and follow up in writing (sent by mail or email). Investigations of suspected IDIDs begin with a visual inspection of the selected point of connection to the MS4 for evidence of an illicit discharge and recording of observations. If flow is present, water chemistry tests can be performed in the field or samples may be collected and preserved on ice while the source is tracked down based on visual or olfactory cues. The source of the discharge is tracked down by testing farther up the storm drain network. Discharges are sampled from upstream manholes in the storm drain network to narrow down the source of the discharge to a specific pipe segment between two manholes or the input source. After the source of an illicit discharge has been identified, the appropriate agency is contacted to address the discharge. 			•			
B.2.e.6.	The permittee shall require the elimination of illicit discharges and improper disposal practices within 30-days of discovery. Where elimination of an illicit discharge within 30-days is not possible, the permittee shall require an expeditious schedule for removal of the discharge. In the interim, the permittee shall require the operator of the illicit discharge to take all reasonable and prudent measures to minimize the discharge of pollutants to the MS4.		Once the source of the IDID has been located and the responsible party identified, the county works with the responsible party to ensure that the discharge is eliminated within 30 days. Where elimination is not possible within 30 days, the party responsible for the illicit discharge shall be required to generate an expeditious schedule and to take all reasonable and prudent measures to minimize the discharge of pollutants to the MS4.	> >	>	>	•	Each annual report shall include a list of illicit discharges identified, the source, a description of follow-up activities and whether the illicit discharge has been eliminated.	 Fairfax County investigated and closed 93 reports of illicit discharge or improper disposal during the reporting period. Two investigations that were ongoing when the previous reporting year ended have been closed. See Appendix R3 for the list of confirmed illicit discharges and improper disposals during the reporting year including the source, follow-up activities, and status.

MS4 Action ID	Permit Requirement	Responsible Party	2023 Program Plan Elements (July 1, 2022 through June 30, 2023)	Du Dat		Annual imeline	Specific Reporting Requirement	2023 Annual Report (July 1, 2022 through June 30, 2023)
	B.2.f. Spill Prevention and Response							
B.2.f.	The permittee shall continue to implement a program that coordinates with the Fire Department and other permittee operated departments to prevent, contain, and respond to spills that may discharge into the MS4. The spill response program may include a combination of spill response actions by the permittee (and/or another public or private entity), and legal requirements for private entities within the permittee's jurisdiction.	FRD	 The county meets this requirement through implementation of applicable Fairfax County Fire Prevention Division Policies, Operations, and Procedures and the Fire Investigations Section (FIS) Operation & Procedure Manual, Section 11 – Environmental Crimes. In that section it discusses who to contact, documentation, Illicit discharge, the VA fire prevention code on responsibility for cleanup, and VDOT. In Appendix D is the Hazmat Notification Matrix., MS4 Permit Requirements). These materials document how spill prevention and response is coordinated among county agencies. The county's overall spill prevention and response program is described in two sections of the Fairfax County Fire Prevention Division Policies, Operations, and Procedures. These include: (1) Hazardous Materials Investigation Program Description; and, (2) Hazardous Materials Release, Oversight, and Monitoring Program Description. The FIS Training Manual addresses specific MS4 permit requirements, including coordination of spill prevention, containment, and response as well as training and reporting requirements. The FRD Hazardous Materials Response Team (HMRT) responds to reported incidents of hazardous material releases, spills, and discharges. Spill prevention at county facilities is addressed in MS4 Action ID B.2.i.2.c. 	October 1, 2016 ★	•	>	Beginning with the annual report due October 1, 2016, each annual report shall include a list of spills, the source (identified to the best of the permittee's ability), and a description of follow-up activities taken.	 The Fairfax County Fire and Rescue Department responded to 7 spills to the county's MS4 during the reporting period. See Appendix R4 for the list of spill responses during the reporting year including the source and follow-up activities.
	B.2.g. Industrial & High Risk Runoff							
B.2.g.	The permittee shall implement a program to identify and control pollutants in stormwater discharges to the MS4 from industrial and high risk runoff facilities (e.g., municipal landfills; other treatment, storage, or disposal facilities for municipal waste; hazardous waste treatment, storage, disposal and recovery facilities; facilities that are subject to EPCRA Title III, Section 313) and any other industrial or commercial discharges the permittee determines are contributing a significant pollutant loading to the MS4.	SWPD	The county meets this requirement through implementation of the actions described below.					

MS4 Action ID	Permit Requirement	Responsible Party	2023 Program Plan Elements (July 1, 2022 through June 30, 2023)		Due Date		Annu		Specific Reporting Requirement	2023 Annual Report (July 1, 2022 through June 30, 2023)
B.2.g.1.	The permittee shall maintain, and update as necessary, a list of all known industrial and highrisk dischargers to the MS4. This list shall include VPDES industrial stormwater permits.	SWPD	The county maintains a list of known industrial and high risk dischargers to the county MS4 and updates the list as needed. The list encompasses any industrial and/or commercial stormwater dischargers not regulated under the Virginia State Water Control Law that the county determines may be contributing a significant pollutant loading to the county MS4, including major automotive facilities. Major updates of the list will be performed at least once per five-year permit cycle. The county obtains information about potential industrial and high risk dischargers from private commercial sources; state VPDES permit lists; lists maintained by EPA of EPCRA Title III, Section 313 facilities; and referrals from other county programs such as Illicit Discharge and Improper Disposal (IDID).	•	•	•	•	•	The annual report due October 1, 2016 shall include a list of all known industrial and high risk dischargers including any non-VPDES regulated industrial and commercial stormwater dischargers determined by the permittee as contributing a significant pollutant load and that discharge to the MS4 system, a schedule of inspections and procedures for inspecting outfalls.	
B.2.g.2.	No later than 12-months after the effective date of this state permit, the permittee shall develop and implement a prioritized schedule and procedure to inspect outfalls of facilities with VPDES industrial stormwater permits at the point of connection to the MS4. Prioritization may be based on historical discharges, local water quality impairments, industrial category or other methods selected by the permittee. The permittee shall inspect all VPDES industrial stormwater permitted outfalls connected to its MS4 a minimum of once every five years.	SWPD	The county meets this requirement through implementation of "Standard Operating Procedures for Industrial and High Risk Runoff (IHRR) Program MS4 Point of Connection and Facility Inspections" (see Appendix P9). The document in Appendix P9 establishes the procedures by which county staff establish priorities for IHRR inspections.	March 31, 2016 ★	٠	•	r	•	Beginning with the annual report due October 1, 2016, each annual report shall include a report on implementation of the inspection schedule and include a list of the facilities and/or facility outfalls inspected during the reporting period.	 Fairfax County inspected the points of connection to the MS4 from 35 facilities on the IHRR list during the reporting period. See Appendix R5 for the list of IHRR facilities inspected during the reporting period.
B.2.g.3.	The permittee shall review copies of discharge monitoring reports (DMRs) submitted to the permittee by VPDES industrial stormwater permitted facilities as part of the permittee's investigations of significant pollutant loadings. The permittee may conduct additional monitoring, or may require the facility to conduct additional monitoring, of any stormwater discharges it believes may be a source of significant pollutant loadings.	SWPD	The county meets this requirement through implementation of guidelines by which county staff request, review and track DMRs and notify DEQ of DMRs that were not submitted.	Þ	•	•	>	•		
B.2.g.4.	The permittee shall coordinate with the Department to report any non-VPDES permitted industrial facility from which the permittee has evidence that a significant pollutant load is entering the MS4 system. Inspections of facilities for which the permittee has evidence of significant pollutant loading may be carried out in conjunction with other permittee programs.	SWPD	 The county meets this requirement through implementation of "Standard Operating Procedures for Industrial and High Risk Runoff (IHRR) Program MS4 Point of Connection and Facility Inspections" (see Appendix P9). The document in Appendix P9 establishes the procedures by which county staff identify non-VPDES permitted industrial facilities with evidence that a significant pollutant load is entering the MS4 system and procedures to refer these facilities to DEQ. 	•	•	•	•	•		

MS4 Action	Permit Requirement	Responsible Party	2023 Program Plan Elements (July 1, 2022 through June 30, 2023)		Due Date		Annu Timel		Specific Reporting Requirement	2023 Annual Report (July 1, 2022 through June 30, 2023)
B.2.g.5.	The permittee shall refer the following facilities to the Department of Environmental Quality, Northern Regional Office, for Department compliance review under the Virginia State Water Control Law: (a) Facilities and operations having nonstormwater discharges that do not have coverage under an existing VPDES permit. (b) Facilities and operations identified pursuant to 40 CFR Part 122.26(b)(14) with manufacturing, processing, or raw materials storage outside that do not have coverage under an existing VPDES industrial stormwater permit. (c) Any VPDES industrial stormwater permit facility where there is evidence of significant pollutant loadings to the MS4. (d) Facilities that do not submit signed copies of DMRs to the permittee as required under a VPDES industrial stormwater permit.	SWPD	 The county meets this requirement through implementation of "Standard Operating Procedures for Industrial and High Risk Runoff (IHRR) Program MS4 Point of Connection and Facility Inspections" (see Appendix P9). The document in Appendix P9 establishes the procedures by which county staff identify facilities meeting the requirements for referral to DEQ under Part I.B.2.g)5) of the MS4 permit and procedures to refer these facilities to DEQ. 		•	•	•	•	Each annual report shall include a list of referrals to the Department.	Fairfax County referred zero (0) facilities to DEQ during the reporting period.
B.2.g.6.	The permittee shall maintain a list of any industrial and/or commercial stormwater dischargers not regulated under the Virginia State Water Control Law that it determines may be contributing a significant pollutant loading to the MS4. This list may be individual discharges or categories of discharges. (a) Outfalls from these facilities shall be included in the prioritized inspection schedule. (b) The list shall include, but shall not be limited to, major automotive facilities such as repair shops, body shops, auto detailers, tire repair shops and service stations. (c) The permittee shall require control measures as necessary and/or appropriate for stormwater discharges from these dischargers.	SWPD	 The county will include industrial and commercial stormwater dischargers that the county determines are contributing a significant pollutant loading to the MS4 with the list described in MS4 Action ID B.2.g.1. These outfalls will be included in the prioritized inspection schedule in MS4 Action ID B.2.g.2. Control measures shall be required as necessary and/or appropriate for stormwater discharges from these dischargers in accordance with the enforcement authority identified in MS4 Action ID B.2.e. 	•	•	•	•	•		
	B.2.h. Stormwater Infrastructure Management									
B.2.h.	The permittee shall continue to maintain and implement programs to maintain the permittee's stormwater infrastructure and to update the accuracy and inventory of the storm sewer system.									
B.2.h.1.	For stormwater management (SWM) facilities and infrastructure maintained by the permittee including residential properties where SWM facilities, BMP and Storm Drainage Systems qualify for permittee maintenance (excluding apartments and mobile home parks), the following conditions apply:	MSMD	The county meets this requirement through implementation of the actions described below.							

MS4 Action	Permit Requirement	Responsible Party	2023 Program Plan Elements (July 1, 2022 through June 30, 2023)		Due Date		Ann Time		Specific Reporting Requirement	2023 Annı (July 1, 2022 throu)	
B.2.h.1.a.	The permittee shall provide for adequate long- term operation and maintenance of SWM facilities owned or operated by the permittee in accordance with written inspection and maintenance procedures included in the MS4 Program Plan.	MSMD	 The county provides long-term operation and maintenance of county facilities in accordance with the "Post-Construction Stormwater Inspection and Maintenance Policies and Procedures" (see Appendix P10). MSMD inspects and maintains SWM facilities on county property or within county easements. The procedures are updated as needed. 	31, 2016 ★	•	•	>	•	The annual report due October 1, 2016 shall include the written inspection and maintenance procedures.	(0, , , , , , , , , , , , , , , , , ,	3		,	
B.2.h.1.b.	The permittee shall, at a minimum, inspect annually all SWM facilities owned or operated by the permittee. The permittee may choose to implement an alternative schedule to inspect these SWM facilities based on a risk assessment that includes facility type and expected maintenance needs provided that the alternative		 The inspection frequency of county-maintained SWM facilities within the inventory is dependent on the type of facility. The county inspects county facilities that have routine maintenance programs every other year. Regional ponds and facilities that do not have routine maintenance programs are inspected 						Each annual report shall include a list of activities including inspections, maintenance, and repair of stormwater infrastructure operated by the permittee as required in Part I.B.2.h)1),		Number Inspected	Number Maintained	Number Repaired	Total Number Owned or Operate d by County
	schedule is included in the MS4 Program Plan in accordance with plan modifications as listed in		annually. The alternative inspection schedule						including the type and number of stormwater	AS (Soil Compost Amendment)	17	-	-	17
	Part I.A.7.a) of this state permit.		and the risk assessment upon which it is based are included in the "Post-Construction						structures inspected and	BR (Bioretention)	143	143	2	146
	are in array or and date permit		Stormwater Inspection and Maintenance						maintained; the total number	CS (Cistern System)	2	-	1	3
	Po • Du ide rou is t	Policies and Procedures" (see Appendix P10). • During inspections, MSMD and their contractors identify and document any necessary nonroutine maintenance work. Each inspection form						of stormwater structures owned or operated by the permittee.	DP (Dry Pond - peak shaver/extended detention/enhanced extended detention)	706	1,429	339	1,436	
		is tailored to the type of facility being inspected FC-PL566 (PL566 Dams)	,	6	6	6	6							
			and has a standardized prioritization process.							FTW (Floating Treatment Wetland)	4	4	-	4
										GR (Vegetated Roof)	16	15	7	16
				>	>	•	•	>		MB (Manufactured BMP)	34	-	4	34
										OS (Open Space/Meadow)	6	-	-	6
										PP (Permeable Pavement)	118	115	30	120
										RF (Reforestation)	58	-	-	58
										RT (Rooftop Detention)	1	-	-	1
										SF (Sand Filter)	10	2	-	11
										ST (Synthetic Turf)	1	-	-	1
										TF (Tree Box Filter/Filterra)	235	237	11	237
										TR (Infiltration Practice/Trench)	100	3	11	101
										UG (Underground Detention)	113	-	6	116
										VS (Vegetated Swale)	73	73	1	73
										WL (Constructed Wetland)	1	2	-	3
										WP (Wet Pond)	19	20	5	30
										WS (Wet Swale)	7	-	1	7
										TOTAL	1,670	2.049	425	2,431
B.2.h.1.c.	The permittee shall conduct maintenance on SWM facilities owned or operated by the permittee as necessary.	MSMD	 MSMD performs routine maintenance on ponds, tree box filters, bioretention facilities, vegetated swales, green roofs, and permeable pavement within the public inventory. Depending on the type and age of the facility, maintenance is performed from once up to five times per year. County SWM facilities are maintained in accordance with the "Post-Construction Stormwater Inspection and Maintenance Policies and Procedures" (see Appendix P10). 	•	•	•	•	•	See MS4 Action ID B.2.h.1.b.	See MS4 Action ID B.2.h.1.b.				

MS4 Action	Permit Requirement	Responsible			Due		Anr		Specific Reporting		ual Report	
ID	· ·	Party	(July 1, 2022 through June 30, 2023)		Date		Time	line	Requirement	(July 1, 2022 thro	ugh June 30, 2023)	
B.2.h.1.d.	The permittee shall continue its stormwater system inspection program and shall inspect no less than 15% of the MS4 annually and 100% of the system during the term of the permit.	MSMD	 The county has an ongoing program to digitally video and physically inspect the storm sewer system. As part of this process, MSMD is using GIS to develop a Physical Condition Assessment (PCA) layer for segments of each pipe, storm sewer structure and channel for use in prioritizing assets most in need of repair or 						Each annual report shall include a list of activities including inspections, maintenance, and repair of stormwater infrastructure operated by the permittee as required in Part I.B.2.h)1).	Activity Total storm sewer system owned and/or operated by county:	Linear Feet 8,490,240	Percent 100.0
			rehabilitation. • MSMD maintains mapping of the county stormwater infrastructure. This infrastructure						including the total linear feet of storm sewer system owned and/or operated by	inspected:	1,964,160	23,1
			inventory is continuously updated based on recorded easements, new as-built plans and condition assessments performed through internal closed-circuit television surveillance and	•	•	>	>	>	the permittee; and the linear feet of storm sewer system inspected.	Cumulative storm sewer system inspected since 4/1/2015.	14,672,150	172.8
			walking/field verification.When defining the condition of the system and determining corrective actions, MSMD staff							Total storm sewer system maintained:	79,200	0.93
			distinguishes between deficiencies that are structural in nature and those that can be addressed through operations and maintenance activities.							Total storm sewer system repaired:	9,188	0.16
B.2.h.1.e.	The permittee shall dispose of all wastes and wastewaters collected during stormwater system cleaning in accordance with local, state, and federal laws and regulations.	MSMD	County staff and contractors dispose of wastes and wastewaters collected from stormwater system cleaning in accordance with local, state and federal laws and regulations.		•	•	•	•				
B.2.h.1.f.	The permittee shall obtain any required state or federal permit(s) necessary to complete maintenance activities.	MSMD	The county obtains all permits necessary to complete maintenance activities.	>	•	•	•	•				
B.2.h.2.	For SWM facilities not maintained by the permittee and that discharge into the MS4, the following conditions apply:	MSMD	The county meets this requirement through implementation of the actions described below.									
B.2.h.2.a.	The permittee shall continue to implement a program to ensure proper maintenance of each privately maintained SWM facility that discharges into the MS4 system as documented in the MS4 Program Plan.	MSMD	 The county's program to ensure proper maintenance of privately maintained SWM facilities is provided in the "Post-Construction Stormwater Inspection and Maintenance Policies and Procedures" (see Appendix P10). Before a privately-maintained facility can be constructed in the county, a private maintenance agreement (PMA) is required to be executed and recorded in the land records of the county. Not all privately-owned and maintained facilities in the county have PMAs, due to changing requirements occurring in the 1980s. The PMA gives the county the legal authority to inspect, and if necessary, maintain the facility and requires that the facility be maintained in good working condition. 	•	•	•	•	•				

MS4 Action	Permit Requirement	Responsible			Due		Annua		Specific Reporting	2023 Annual Report	
ID D a h a a d	·	Party	(July 1, 2022 through June 30, 2023)		Date		Timelin	ne	Requirement	(July 1, 2022 through June 30, 2023)	
B.2.h.2.a.1.	Beginning with the effective date of this state permit and in accordance with 9 VAC 25-870-112 B, maintenance agreements may be used but are not required for stormwater control measures that are designed to treat stormwater runoff solely from the individual residential lot on which they are located provided that the permittee has developed and implemented a strategy to address maintenance of such stormwater management controls. Should the permittee choose a strategy other than a maintenance agreement, such a strategy shall be provided in writing no later than 12 months after the effective date of this state permit and shall include periodic inspections, homeowner outreach and education, or other methods targeted at promoting the long term maintenance of such facilities.	MSMD	 The county currently requires maintenance agreements for stormwater control measures that are designed to treat stormwater runoff solely from the individual residential lot on which they are located. Inspection and follow-up procedures are provided in the "Post-Construction Stormwater Inspection and Maintenance Policies and Procedures" (Appendix P10). In accordance with 9VAC25-870-112 B, the county has the discretion to adopt an alternative strategy for stormwater control measures that are designed to treat stormwater runoff solely from the individual residential lot on which they are located. The county has chosen to continue to require PMAs for these facilities at this time and any changes to the county's strategy will be reported to DEQ and reflected in updates to this Program Plan. 	October 1, 2016 ★	•	•	•	•	The annual report due October 1, 2016 shall include the permittee's strategy to address maintenance of stormwater management controls that are designed to treat stormwater runoff solely from the individual residential lot on which they are located.		
B.2.h.2.a.2.	For SWM facilities that are privately maintained and for which maintenance agreements have been established between the permittee and the owner, the permittee shall inspect all privately maintained facilities no less than once per 5 years and conduct follow-up activities to ensure the required maintenance has been completed. Inspections may be conducted by the permittee or their designee as defined in 9 VAC 25-870-114.	MSMD	 The county's inspection and follow-up procedures are provided in "Post-Construction Stormwater Inspection and Maintenance Policies and Procedures" (Appendix P10). Private facilities are routinely scheduled for inspection by a contractor or by in-house staff, with the goal of inspecting each privately-maintained facility at least once every five years. A detailed inspection report, including photographs, plans and a geographic information system (GIS) map is provided to the owner(s) upon completion of each inspection. The report informs the owner(s) of any maintenance deficiencies observed during the inspection and provides a timeline for addressing deficiencies. The county has an enforcement program in place if owners fail to voluntarily comply with our requests to complete noted deficiencies. The enforcement program is based on whether the facility is functioning as designed or not. 	•	•	•	•	•	include a list of activities including inspections performed and notifications of needed maintenance and repair of stormwater facilities not operated by the permittee	Number of privately maintained stormwater management facilities inspected: Notifications of needed maintenance and repair of privately maintained SWM facilities: Actions taken by the county to address failure of privately maintained SWM facilities owners to abide by maintenance agreements:	1,144 425 3
B.2.h.2.a.3.	For SWM facilities that are privately maintained and for which maintenance agreements have not been established between the permittee and the owner, the permittee shall implement a pilot program consisting of the following:	MSMD	The county meets this requirement through implementation of the actions described below.								

MS4 Action	Permit Requirement	Responsible		Dι		Annual	Specific Reporting	2023 Annual Report
ID	No later than 12-months after the effective date	Party	(July 1, 2022 through June 30, 2023)	Da	ite	Timeline	Requirement	(July 1, 2022 through June 30, 2023)
B.2.n.2.a.3.I.	of the permit, the permittee shall develop draft procedures and policies that are designed to ensure that inspection and maintenance of privately maintained SWM facilities without maintenance agreements are being conducted. The draft procedures and policies should identify any expected limitations to the permittee's ability to implement these procedures and policies and should propose options to overcome these limitations;	MSMD	 Fairfax County maintains and implements procedures and policies to ensure the inspection and maintenance of privately maintained SWM facilities without maintenance agreements are being conducted. If owners are not maintaining facilities as needed and PMAs are not recorded, the county can pursue compliance with stormwater management requirements that are specified on approved plans through the enforcement of Zoning Ordinance §17-108(6) and §18-901(3). The enforcement policy outlined in the procedures describes Notices of Inspection, Notices of Maintenance Verification, Notices of Violation, an appeals process, penalties and potential program limitations. 	1, 2016 ★				
B.2.h.2.a.3.ii.	No later than 15-months after the effective date of the permit, the permittee shall implement these draft procedures and policies including the proposed options identified in subsection Part I.B.2.h)2)a)(3)(i) above; and	MSMD	Fairfax County maintains and implements procedures and policies developed in MS4 Action ID B.2.h.2.a.3.i.	June 30, 2016 ★	•			
B.2.h.2.a.3.iii.	No later than 36-months after the effective date of the permit, the permittee shall modify the draft policy and procedures required by Part I.B.2.h)2)a)(3)(i) for the inspection of privately maintained SWM facilities based on the findings of Part I.B.2.h)2)a)(3)(ii)and finalize the inspection procedures.	MSMD	Fairfax County maintains and implements procedures and policies developed in MS4 Action ID B.2.h.2.a.3.i.		5	>		
B.2.h.3.	No later than 18 months after the effective date of this permit, the permittee shall map the MS4 service area and each MS4 outfall. The following information shall be tracked for each MS4 outfall: (a) An individual identification number, local watershed, HUC and receiving water; (b) The latitude and longitude in decimal degrees; and (c) New outfalls shall be tracked upon their inclusion into the MS4.	MSMD	 Fairfax County has identified all outfalls owned or operated by Fairfax County that discharge to surface waters (i.e. MS4 outfalls). Each MS4 outfall has an individual identification number, the local watershed, HUC and receiving water in which it is located are identified, and its latitude and longitude are provided in in decimal degrees. The county has delineated the drainage area to each of its MS4 outfalls (i.e. the MS4 service area). The county updates the mapping layers to incorporate new outfalls once as-built plans are provided by the party responsible for constructing the new outfall. 		September 30, 2016 ★	>	The MS4 service area map including outfalls and information included in Part I.B.2.h)3) shall be submitted no later than 18 months after the effective date of this state permit. The information shall be submitted as an electronic file in one of the following formats: shapefile, geodatabase, .xls, .xlsx, .csv, .mdx, .dbf, delimited text, XML, or other file approved by the Department.	

MS4 Action	Permit Requirement	Responsible Party	2023 Program Plan Elements (July 1, 2022 through June 30, 2023)		Due Date		Annual Timeline		Specific Reporting Requirement	2023 Annual Report (July 1, 2022 through June 30, 2023)
B.2.h.4.	No later than 24 months after the effective date of this state permit, the permittee shall identify the following for each local watershed, sixth order HUC and Chesapeake Bay Segment: (a) The number of impervious, pervious and total acres served by the MS4 as of June 30, 2009. (b) The number of impervious, pervious and total acres treated by stormwater controls as of June 30, 2009.	MSMD	 Fairfax County will use the MS4 service area mapping completed in MS4 Action ID B.2.h.3 and the county's 2009 impervious cover layer to estimate the impervious, pervious and total acres served by the MS4 as of June 30, 2009 by local watershed, sixth-order HUC and Chesapeake Bay Segment. The county will use data from its stormwater asset management system and GIS to estimate the impervious, pervious and total acres treated by stormwater controls as of June 30, 2009 by local watershed, sixth order HUC and Chesapeake Bay Segment. 		March 31, 2017 ★			in in in s	The annual report due October 1, 2017 shall	The number of impervious, pervious and total acres served by the MS4 as of June 30, 2009, as well as the number of impervious, pervious and total acres treated by stormwater controls as of June 30, 2009 was submitted in the 2017 report.
B.2.h.5.	No later than 54 months after the effective of this state permit, the permittee shall update each of the following: (a) The number of impervious, pervious and total acres served by the MS4 for each Fairfax County local watershed, sixth order HUC and Chesapeake Bay segment. (b) The number of impervious, pervious and total acres treated by stormwater controls.	MSMD	The update of the acreage estimates developed under MS4 Action ID B.2.h.4 above will capture "New Sources" in accordance with Part I.D.1. of the county's MS4 permit and as defined and described in DEQ's Chesapeake Bay TMDL Special Condition Guidance (GM 15-2005).					, 2019 ,	October 1, 2019 shall nclude an updated list of all nformation requested in	This was submitted during FY19, see Appendix P11 for a list of the number of impervious, pervious and total acres served by the MS4 for each Fairfax County local watershed, sixth order HUC and Chesapeake Bay segment, as well as the number of impervious, pervious and total acres treated by stormwater controls.
	B.2.i. County Facilities									
B.2.i.	Facilities owned or operated by the permittee shall be operated and maintained as follows:	MSMD	The county meets this requirement through implementation of the actions described below.							
B.2.i.1.	 Good Housekeeping (a) The discharge of permittee vehicle wash water into the MS4 at permittee facilities without authorization from a separate VPDES permit shall be prohibited. (b) The discharge of wastewater into the MS4 at county facilities without authorization by a separate VPDES permit shall be prohibited. (c) The dumping of collected yard waste and grass clippings into the MS4 shall be prohibited. (d) Fluids leaked from permittee vehicles shall be prevented from entering the storm sewer system. Leaked fluids shall be cleaned up and disposed of properly, as soon as possible but no later than 24-hours after discovery. 	MSMD	The county meets this requirement through implementation of the countywide "Stormwater Protection Policy" (PM No.25-01) which prohibits the discharge or disposal of specific substances into the county's storm sewer system and offers guidance on how to comply with these prohibitions. This policy applies to all county employees, facilities and vehicles and is posted on the County's intranet and included in county employee training.	•	•	•	>	-		
B.2.i.1.e.	No later than the expiration date of this state permit, the permittee shall install and maintain markings on all stormwater inlets located on high priority municipal facilities, as defined at Part I.F, and on permittee properties with greater than 2-acres of impervious surface.	MSMD	 County properties with greater than 2-acres of impervious surface have been identified. Markers will be installed by volunteers or county personnel. Markers will be installed on stormwater inlets on high priority municipal facilities specified in B.2.i.2.a and county properties with greater than 2 acres of impervious surface. 	•	•	•	•	March 31, 2020 ★		
B.2.i.2.	High Priority Municipal Facilities	MSMD	The county meets this requirement through implementation of the actions described below.							

MS4 Action ID	Permit Requirement	Responsible Party	2023 Program Plan Elements (July 1, 2022 through June 30, 2023)	Due Dat	Annual Timeline	Specific Reporting Requirement	2023 Annual Report (July 1, 2022 through June 30, 2023)
B.2.i.2.a.	No later than 12-months after the effective date of this state permit, the permittee shall identify all high priority municipal facilities that do not require a separate VPDES industrial stormwater permit;	MSMD	 High priority municipal facilities are defined in Part I.F of the permit as "any facility owned and operated by the permittee or regulated under this state permit that includes composting facilities, equipment storage and maintenance facilities, materials storage yards, pesticide storage facilities, public works yards, recycling facilities, salt storage facilities, solid waste handling and transfer facilities, and vehicle storage and maintenance yards." The list of high priority municipal facilities that do not require a separate VPDES industrial stormwater permit was determined by answering the following three questions for each developed property owned or operated by Fairfax County: Does the facility meet the permit definition for a high priority municipal facility? If so, then the facility was included on the list. Does the facility have coverage under a separate VPDES Industrial Stormwater Permit? If so, then the facility was removed from the list. Are the activities occurring at the facility temporary or seasonal in nature? If so, then the facility was removed from the list. The county submitted a list of 18 high priority municipal facilities in the FY 2016 Annual Report. 	March 31, 2016 ★		The annual report due October 1, 2016 shall include a list of all high priority municipal facilities.	 Fairfax County's list of high priority municipal facilities was provided in the FY 2016 Annual Report. The county's MS4 program was inspected by DEQ on February 8th and 9th 2017. As a result of the inspection, the county has determined that some county-owned and operated facilities may not have been included in the high priority evaluation because they did not appear in a geographic information system (GIS) query of county-owned parcels. The list that was provided in response to the post inspection records request contained 484 county facilities. Upon further investigation, we have identified an additional 245 facilities, for a total of 729 facilities requiring evaluation. The county has revised the list of county-owned and operated facilities that include composting facilities, equipment storage and maintenance facilities, materials storage yards, pesticide storage facilities, public works yards, recycling facilities, salt storage facilities, solid waste handling and transfer facilities, and vehicle storage and maintenance yards based on this more comprehensive list of county facilities.

MS4 Action	Permit Requirement	Responsible Party	2023 Program Plan Elements (July 1, 2022 through June 30, 2023)		Due Date		Annu		Specific Reporting Requirement	2023 Annual Report (July 1, 2022 through June 30, 2023)
B.2.i.2.b.	Within 12 months of state permit coverage, the operator shall identify which of the high priority municipal facilities have a high potential of discharging pollutants. High priority municipal facilities that have a high potential for discharging pollutants are those facilities identified in subsection (a) above that are not covered under a separate VPDES permit and which any of the following materials or activities occur and are expected to have exposure to stormwater resulting from rain, snow, snowmelt or runoff: (1) Areas where residuals from using, storing or cleaning machinery or equipment remain and are exposed to stormwater; (2) Materials or residuals on the ground or in stormwater inlets from spills or leaks; (3) Material handling equipment (except adequately maintained vehicles); (4) Materials or products that would be expected to be mobilized in stormwater runoff during loading/unloading or transporting activities (e.g., rock, salt, fill dirt); (5) Materials or products stored outdoors (except final products intended for outside use where exposure to stormwater does not result in the discharge of pollutants); (6) Materials or products that would be expected to be mobilized in stormwater runoff contained in open, deteriorated or leaking storage drums, barrels, tanks, and similar containers; (7) Waste material except waste in covered, non-leaking containers (e.g., dumpsters); (8) Application or disposal of process wastewater (unless otherwise permitted); or Particulate matter or visible deposits of residuals from roof stacks, vents or both not otherwise regulated (i.e., under an air quality control permit) and evident in the stormwater runoff.	MSMD	Each of the high priority municipal facilities identified in MS4 Action ID B.2.i.2.a was further evaluated to identify which of these facilities have a high potential of discharging pollutants using the criteria found in Part I.B.2.i.2)b) of the MS4 permit. This evaluation determined that 21 of the 729 high priority municipal facilities also have a high potential of discharging pollutants. The county's list of 14 high priority municipal facilities with a high potential of discharging pollutants was provided in the FY 2016 Annual Report. Begin Time Time Time Time Time Time Time Time	March 31, 2016 ★	•	•	•	•	Although not a specific reporting requirement in the permit, the list of Fairfax County high priority municipal facilities with a high potential of discharging pollutants was provided in the FY 2016 Annual Report.	 Fairfax County's list of high priority municipal facilities with a high potential of discharging pollutants was provided in the FY 2016 Annual Report. The revised list of high priority municipal facilities has been further evaluated to determine which facilities have a high potential of discharging pollutants. High priority municipal facilities that have a high potential for discharging pollutants are those facilities that are not covered under a separate Virginia Pollutant Discharge Eliminations System (VPDES) permit and at which any of the activities listed in Part I.B.2.i.2.b(1-9) occur and are expected to have exposure to stormwater resulting from rain, snow, snowmelt or runoff. The revised list of high priority municipal facilities that have a high potential of discharging pollutants is in Appendix R6.

MS4 Action	Permit Requirement	Responsible Party	2023 Program Plan Elements (July 1, 2022 through June 30, 2023)	Due Date		Annu Timeli		Specific Reporting Requirement	2023 Annual Report (July 1, 2022 through June 30, 2023)
B.2.i.2.c.	The permittee shall develop and/or update and implement individual stormwater pollution prevention plans for each high-priority municipal facility identified under Part I.B.2.i)2)(b) no later than 36-months after the effective date of this state permit. Stormwater pollution prevention plans (SWPPP) shall include: (1) A site description that includes a site map identifying all outfalls, direction of flows, existing source controls, and receiving water bodies; (2) A discussion and checklist of potential pollutants and pollutant sources; (3) A discussion of all potential non-stormwater discharges; (4) A maintenance schedule for all existing source controls; (5) All policies and procedures implemented at the facility to ensure source reduction; (6) An inspection schedule and checklist to ensure that all source reductions are continually implemented and all source controls are appropriately maintained. The date of each inspection and associated findings and follow-up shall be logged in each SWPPP; (7) Appropriate training as required in Part I.B.2.k); (8) Procedures to conduct an annual comprehensive site compliance evaluation; (9) Procedures to conduct dry weather screening; and (10) All modifications made as the result of any release or spill.	MSMD	The county will develop and implement SWPPPs for each high priority municipal facility identified as required in MS4 Action ID B.2.i.2.b. no later than March 31, 2018. The SWPPPs will include the information (items 1-10) listed in Part I.B.2.i)2)(c) of the county's MS4 permit.	•	March 31, 2018 ★	•	•		The county evaluated the implementation of the SWPPPs, and the list of all sites can be found in Appendix R6.
B.2.i.2.d.	A copy of each SWPPP shall be kept at each high-priority municipal facility and be kept updated.	MSMD	A copy of the high priority municipal facility SWPPP will be kept at each facility requiring one. Where the SWPPP cannot be physically kept on site, a copy of the high priority municipal facility SWPPP will be kept on file by the department that manages the site.			•	•		
	B.2.j. Public Education/Participation								
B.2.j.	The permittee shall implement a public education program with the goal of increasing the stormwater knowledge of target audiences and changing behavior to result in pollutant reductions. The permittee may fulfill all or part of the requirements of this state permit through regional outreach programs involving two or more MS4 localities.		The county meets this requirement through implementation of the actions described below.						

MS4 Action	Permit Requirement	Responsible Party	e 2023 Program Plan Elements (July 1, 2022 through June 30, 2023)	Due Date			Annua Timelii		Specific Reporting 2023 Annual Report Requirement (July 1, 2022 through June 30, 2023)
B.2.j.1.	The permittee shall identify, schedule, implement, evaluate and modify, as necessary, public outreach activities designed to meet the following public education and outreach goals:	SWPD	The county's public education program raises awareness about stormwater challenges throughout the county and offers opportunities for residents to become involved in efforts to restore and protect local waterways, the Occoquan Reservoir, the Potomac River and the Chesapeake Bay. A number of county organizations and partners contribute to the public education program including SWPD, DPWES Solid Waste Management Program (SWMP), FCPA and NVSWCD. County staff uses a variety of methods to provide public education on stormwater management and watershed basics including inperson presentations, print publications, television, radio and online resources. A new public education tool was implemented in May 2019; EnviroPod is a frequent podcast devoted exclusively to environmental topics that encourage public participation in the county's environmental efforts. The county evaluates its program annually and modifies it as necessary.	Update program by March 31, 2016 ★	1	•	>		 Beginning with the annual report due October 1, 2016, each annual report shall include a list of permittee public outreach and education activities and the estimated number of individuals reached through the activities. An evaluation of program effectiveness, as During FY 2023, Fairfax County worked with Clean Water Partners to assess stormwater knowledge and behavior and preferences for receiving information. This effort will identify the effectiveness of the program, as well as influence future changes to the program. A summary of the survey results can be found in Appendix R7. See Appendix R8 for a summary of outreach and education activities and estimated number of individuals reached for each of the ten messages required in Part I.B.2.j)1) of the permit. The new programs are highlighted in blue.
B.2.j.1.a.	Promote, publicize, and facilitate public reporting of the presence of illicit discharges or improper disposal of materials into the MS4;	SWPD	Fairfax County uses multiple media outlets (county Channel 16, print, website) to promote public reporting of potential illicit discharges, supported by an internal communication plan to ensure referrals of calls and other contacts are routed appropriately.	March 31, 2016 ★	1	>	>	•	See MS4 Action ID B.2.j.1. See MS4 Action ID B.2.j.1.
B.2.j.1.b.	Continue to promote individual and group involvement in local water quality improvement initiatives including the promotion of local restoration and clean-up projects, programs, groups, meetings and other opportunities for public involvement;	NVSWCD	Fairfax County maintains a website for volunteer opportunities and utilizes multiple media outlets to promote individual and group involvement in local water quality improvement initiatives.	March 31, 2016 ★	ı	•	•	•	See MS4 Action B.2.j.1 See MS4 Action ID B.2.j.1.
B.2.j.1.c.	Develop an outreach program for public and private golf courses located within the county that discharge to the permittee's MS4 to encourage implementation of integrated management practice (IMP) plans and techniques to reduce runoff of fertilizer and pesticides;	FCPA	Fairfax County implements a proactive program to reach public and private golf course managers/superintendents to promote IMP and to educate on the MS4 and water quality.	March 31, 2016 ★	1	>	•	•	See MS4 Action ID B.2.j.1. See MS4 Action ID B.2.j.1.
B.2.j.1.d.	Promote, publicize, and facilitate the proper management and disposal of used oil and household hazardous wastes;	SWMP	Fairfax County maintains proactive measures targeting residents to inform them of disposal services provided, proper disposal practices and management of material in preparation for disposal. Fairfax County supports the Clean Water Partners whose outreach programs include a focus on proper management and disposal of used oil and HHW.	March 31, 2016 ★	1	•	•	•	See MS4 Action ID B.2.j.1. See MS4 Action ID B.2.j.1.

MS4 Action	Permit Requirement	Responsible Party	2023 Program Plan Elements (July 1, 2022 through June 30, 2023)	Dı Da			Annu Timeli		Specific Reporting Requirement	2023 Annual Rep (July 1, 2022 through Jun	
B.2.j.1.e. P	Promote and publicize the proper disposal of pet waste and household yard waste;		The county maintains proactive outreach through various media outlets targeting pet owners and households on proper management of pet waste and yard waste. Outreach and education on these topics are also performed by support to regional efforts through Clean Water Partners, for example.	March 31, 2016 ★	•	•	•	•		See MS4 Action ID B.2.j.1.	
	Promote and publicize the use of the permittee's itter prevention program;	CFC	Fairfax County, through an agreement with the Clean Fairfax Council (CFC), promotes and publicizes litter prevention strategies as well as promotion through various media outlets (county Channel 16, print, website and EnviroPod podcasts).	March 31, 2016 ★	•	•	•	•	See MS4 Action ID B.2.j.1.	See MS4 Action ID B.2.j.1.	
	Promote and publicize methods for residential car washing that minimize water quality impacts;	SWPD	Fairfax County uses various media for promotion of car washing methods that minimize impacts on water quality, including avoidance of discharges to storm drains and use of commercial car washes.	March 31, 2016 ★	•	•	•	•	See MS4 Action ID B.2.j.1.	See MS4 Action ID B.2.j.1.	
a _h	Promote and publicize the proper use, application, and disposal of pesticides, nerbicides, and fertilizers by public, commercial, and private applicators and distributors;	SWPD	Fairfax County uses various media for promotion of the proper management techniques for handling pesticides, herbicides and fertilizers to reduce impact on water quality. Partners include NVSWCD and the Clean Water Partners on proper techniques for application, storage and disposal.	March 31, 2016 ★	>	•	>	>	See MS4 Action ID B.2.j.1.	See MS4 Action ID B.2.j.1.	
V	Encourage private property owners to implement voluntary stormwater management techniques and/or retrofits; and	NVSWCD	 Fairfax County uses existing media (county Channel 16, print, website) to encourage private property owners to implement voluntary stormwater management techniques and/or retrofits. The county works in partnership with NVSWCD to provide encouragement to private property owners to implement voluntary stormwater management techniques through workshops, brochures and other assistance. 	*					report due October 1, 2016, each annual report shall provide a summary o voluntary retrofits completed on private property used to demonstrate pollutant reduction requirements. Note that any voluntary	Fairfax County has chosen not to use voluntal private property to demonstrate pollutant redu and as a result has not provided a summary of Should the county choose to seek credit for voluntate property towards its pollutant reduction such projects will be reported to DEQ and reflupdate to the county's MS4 Program Plan. Voluntary Stormwater Management Techniques Encouraged on Private Property	ction requirements at this time if specific voluntary retrofits. Dluntary retrofits completed on requirements in the future,
			In the process of assisting owners of existing stormwater facilities that may need upgrades or would benefit from improvements, the county	31, 2016	>	•	•	•	project for which the permittee seeks to use for pollutant reduction requirements must be	Rain Garden Rain Barrels	6 residential 249 distributed
			educates owners on options and encourages implementation.	March					tracked and reported. Beginning with the annual	Conservation Landscaping	17 residential, 2 HOAs, 1 Place of Worship
									report due October 1,	Impervious Surface Removal	2 residential
									2016, each annual report shall provide a summary o	Dry Wells	1 residential
									voluntary stormwater management techniques	Porous Pavers	1 residential
									encouraged on private property.	Infiltration Trench	1 residential

MS4 Action ID	Permit Requirement	Responsible Party	2023 Program Plan Elements (July 1, 2022 through June 30, 2023)		Due Date		Annu		Specific Reporting Requirement	2023 Annual Report (July 1, 2022 through June 30, 2023)
B.2.j.1.j.	Target strategies towards local groups of commercial, industrial, and institutional entities likely to have significant stormwater impacts.	SWPD	Fairfax County maintains an outreach program to targeted audiences on pollution prevention through distribution of materials during inspections, on line and at public events.	March 31, 2016 ★	>	>	>	>	See MS4 Action ID B.2.j.1.	See MS4 Action ID B.2.j.1.
B.2.j.2.	The permittee shall post a copy of this state permit on its web page no later than 30-days after the effective date of this state permit and continue to retain a copy of the permit online for the duration of this state permit.	SWPD	 The county's MS4 permit (VA0088587), effective April 1, 2015, was posted to the county website on April 7, 2015. The permit is available at https://www.fairfaxcounty.gov/publicworks/sites/publicworks/files/assets/documents/pdf/reports/ms4/va0088587-fairfax-permit.pdf 	April 30, 2015 ★	٠	>	•	•		
B.2.j.3.	The permittee shall post copies of each annual report on its website no later than 30 days after the report submittal to the Department and continue to retain copies of the annual reports online for the duration of this state permit.	SWPD	 Annual reports are posted to the county website within 30 days of submittal to DEQ. Annual reports are available at https://www.fairfaxcounty.gov/publicworks/storm water/ms4-program-plan-and-annual-reports 	>	>	>	•	•		
B.2.j.4.	The permittee shall post the most current MS4 Program Plan on its website no later than 30 days after the effective date of this permit and maintain a current copy on the website. If the MS4 Program Plan is modified or revised, the updated plan shall be posted within 30 days of the revision(s). Copies of the most current MS4 Program Plan shall be made available for public review upon request of interested parties in compliance with all applicable open records requirements.	SWPD	 The county's most current MS4 Program Plan was posted to the county website on April 7, 2015. Updates to the MS4 Program Plan will be posted to the county's website within 30 days of submittal to DEQ. The MS4 Program Plan is available at: https://www.fairfaxcounty.gov/publicworks/stormwater/ms4-program-plan-and-annual-reports 	•	>	•	>	>		
	B.2.k. Training									
B.2.k.	The permittee shall conduct stormwater training for permittee employees. The training requirement may be fulfilled all or in part through regional training programs involving two or more MS4 localities; provided, however, that the permittee shall remain individually liable for its failure to comply with the training requirements in this state permit. The permittee shall determine the appropriate employees to receive the following types of training based on the specific topic for which training is to be provided:		The county meets this requirement through implementation of the actions described below.							

MS4 Action ID	Permit Requirement	Responsible Party	2023 Program Plan Elements (July 1, 2022 through June 30, 2023)		Due Date		Ann		Specific Reporting Requirement	2023 Annual Report (July 1, 2022 through June 30, 2023)
B.2.k.1.	The permittee shall provide biennial training to appropriate field personnel in the recognition and reporting of illicit discharges.	SWPD	The following biennial training is provided to appropriate field personnel: Recognition and Reporting of Illicit Discharges	r	March 31, 2017 ★	•	March 31, 2019 ★	•	Beginning with the annual report due October 1, 2016, each annual report shall include a list of training events, the date and the estimated number of individuals attending each event.	Fairfax County implements training for recognition and reporting of illicit discharges through EmployeeU, the county's learning management system. Training Provided Date Individuals Trained Fairfax County MS4 Illicit Discharge Recognition and Recognition and Reporting for County Personnel Pairfax County implements training for recognition and reporting management system. Number of Individuals Trained 252 252 through EmployeeU, and trainings are completed throughout the fiscal year. Personnel
B.2.k.2.	The permittee shall provide biennial training to appropriate employees in good housekeeping and pollution prevention practices that are to be employed during road, street, and parking lot maintenance.	SWPD	The following biennial training is provided to appropriate employees: • General Good Housekeeping and Pollution Prevention Training for County Personnel	•	March 31, 2017 ★	٠	March 31, 2019 ★	٠	Beginning with the annual report due October 1, 2016, each annual report shall include a list of training events, the date and the estimated number of individuals attending each event.	Fairfax County implements a combined good housekeeping training through
B.2.k.3.	The permittee shall provide biennial training to appropriate employees in good housekeeping and pollution prevention practices that are to be employed in and around permittee maintenance and public works facilities.	SWPD	The following biennial training is provided to appropriate employees: General Good Housekeeping and Pollution Prevention Training for County Personnel	•	March 31, 2017 ★	•	March 31, 2019 ★	•	See MS4 Action ID B.2.k.2	See MS4 Action ID B.2.k.2
B.2.k.4.	The permittee shall ensure that employees, and require that contractors, who apply pesticides and herbicides are properly trained or certified per the Virginia Pesticide Control Act (§3.2-3900 et seq. of the Code of Virginia). The requirements of the Virginia Pesticide Control Act are established by the Virginia Pesticide Control Board.	SWPD	The county complies with this permit requirement by ensuring that employees and requiring that contractors who apply pesticides and herbicides are properly trained or certified per the Virginia Pesticide Control Act.	>	•	•	•	•		
B.2.k.5.	The permittee shall have a program to ensure that county plan reviewers, inspectors, program administrators and construction site operators (e.g. responsible land disturber) are trained and obtain the appropriate certifications to the extent required under the Virginia Erosion and Sediment Control Law and attendant regulations.	LDS	Plan reviewers, inspectors, program administrators and construction site operators have received the appropriate training and certifications required under the Virginia Erosion and Sediment Control Law and attendant regulations. Records are kept by each department.	>	•	>	>	>		
B.2.k.6.	The permittee shall have a program to ensure that the applicable County employees obtain the appropriate certifications as required under the Virginia Stormwater Management Act and its attendant regulations to implement the modified stormwater management design criteria.	LDS	Appropriate employees have been certified as program administrators, inspectors, plan reviewers or combined administrators as required under the Virginia Stormwater Management Act and its attendant regulations. Records are kept by each department.	>	•	>	>	•		
B.2.k.7.	The permittee shall provide biennial training to applicable employees in good housekeeping and pollution prevention practices that are to be employed in and around county recreation facilities.	FCPA	Applicable FCPA employees who conduct maintenance, repair, and custodial work at county recreational facilities receive biennial training which covers the following information: Recognition and Reporting of Illicit Discharges; General Good Housekeeping and Pollution Prevention Training for county Personnel	•	March 31, 2017	< ▶	March 31, 2019 ★	•	See MS4 Action ID B.2.k.2	See MS4 Action ID B.2.k.2

MS4 Action	Permit Requirement	Responsible Party	2023 Program Plan Elements (July 1, 2022 through June 30, 2023)		Due Date		Annual imeline		Specific Reporting Requirement	(,hub	2023 Annual Report y 1, 2022 through June 30, 202	3)
B.2.k.8.	The appropriate emergency response employees shall have training in spill response. A summary of the training and/or certification	FRD	The FRD FHMIS Hazardous Materials Technical Support Branch will provide bi-annual MS4 training to Fire Prevention Division Inspectors		Julo				The annual report due October 1, 2016 shall include documentation of		ents emergency spill response tra	
	program provided to emergency response employees shall be included in the first annual		and the Hazardous Materials Response Team. This training will include addressing spill	016 ★					employee emergency spill response training and/or	Training Provided	Date	Individuals Trained
	report.		 prevention recommendations. This training shall be documented as part of the 1031 Fire Inspector training for the fire inspectors. There is also an MS4 training component for the Annual Hazmat First Responder Refresher Training requirements for all Fire Department Operational Personnel. 	March 31, 2016	•	•	>	•	certification.	Hazardous Materials First Responder Operations (FRO)	Training is provided online through Target Solutions, and trainings are completed throughout the fiscal year.	1,586
B.2.k.9.	Documentation shall be kept of all training events including the training date, number of employees attending the training, and the objective of the training event for a period of three years after each training event. Additionally, all events shall be listed in the annual report for the year in which the training event occurred.	SWPD	Training documentation is kept on file by the appropriate office. A list of training events will be provided in the MS4 Annual Reports.	March 31, 2016 ★	•	•	>		See MS4 Action IDs B.2.k.1, B.2.k.2 and B.2.k.8	See MS4 Action IDs B. B.2.k.1, B.2.k.2 and B.2	2.k.1, B.2.k.2 and B.2.k.8See M\$ 2.k.8	S4 Action IDs
	B.2.I. Water Quality Screening Programs											
B.2.I.	The following screening programs shall be implemented in addition to the monitoring required by Part I.C:											
B.2.I.1.	Dry Weather Screening Program: The permittee shall continue ongoing efforts to detect the presence of illicit connections and unauthorized discharges to the permittee's MS4.	SWPD	The county meets this requirement through implementation of the actions described below.									
B.2.l.1.a.	The permittee shall continue to implement a program of dry weather screening in areas of concern as identified by the permittee including but not limited to: commercial car washes, car dealerships, pet kennels, restaurants, areas with a history of complaints, and areas upstream of sensitive ecosystems. The permittee shall screen at a minimum, 100 of the county's MS4 outfalls each year.	SWPD	 The county's Dry Weather Screening Program has three distinct field components: sample water flowing at outfalls, retesting of any outfalls that test positive for one or more analytes and tracking down of illicit discharges/ connections as necessary. Field screening begins after vegetation has started to die back and the outfalls are both visible and accessible. This also coincides with the time of year with the lowest average precipitation making it less likely that sampling will be prevented by a rain event. Sampling shall not take place if it has rained 0.1 inches or more in the past 48 hours. If any analyte exceeds program criteria the outfall must be retested for any of the analytes that were in exceedance within 48 hours. If a high concentration of an analyte is confirmed through retesting, the source of the discharge is tracked down by testing farther up the storm drain network. Discharges are sampled from upstream manholes in the storm drain network to narrow down the source of the discharge to a specific pipe segment between two manholes or the input source. After the source of an illicit discharge has been identified, the appropriate agency is contacted to address the discharge. 	•	•	•			Each annual report shall include a list of locations upon which dry weather screening was conducted, the results and any follow-up actions including maintenance and/or repair of infrastructure or outfalls performed as a result of the dry weather screening.	Dry Weather Screening	ty monitored 100 outfalls. See Apg Program Report.	ppendix R9 for the

MS4 Action	Permit Requirement	Responsible Party	2023 Program Plan Elements (July 1, 2022 through June 30, 2023)	Due Date		Annu		Specific Reporting Requirement	2023 Annual Report (July 1, 2022 through June 30, 2023)
B.2.I.1.b.	Criteria for selection of outfalls to be screened as required by Part I.B.2.I)1)(a) above shall include but is not limited to the following: (1) List of sites requiring further investigation, as previously identified; (2) Age and density of development with the likelihood of illicit connections such as older residential, commercial and industrial areas; (3) Outfalls representing the general land uses of Fairfax County; (4) Poorly maintained gas stations, service stations, and shopping centers; (5) Presence of environmentally sensitive features downstream; and (6) History of complaints received on illicit discharges.	SWPD M s. d. s. p. c. e. s. fc. 1	MS4 outfalls to be inspected are selected for sampling in part based on the presence of potential lary weather pollutant sources in their drainage area such as commercial car washes, car dealerships, set kennels, restaurants, areas with a history of complaints, and areas upstream of sensitive ecosystems. Criteria for selection of outfalls to be creened include but are not limited to the collowing: . Outfalls identified in previous years dry weather screening and requiring further investigation; . Outfalls in older and more densely developed areas of the county where the likelihood of finding illicit connections is higher; . Outfalls with drainage areas that represent the general land uses of Fairfax County, primarily residential, with some commercial and industrial areas; . Outfalls with drainage areas that include gas stations, service stations, and shopping centers identified by the Industrial and High Risk Runoff (IHRR) program as being potential pollutant sources; . Outfalls upstream of environmentally sensitive features such as Huntley Meadows Park, stream valley parks, the Occoquan Reservoir, and resource protection areas (RPAs); and . Outfalls in areas with a history of complaints received on illicit discharges (referred from Illicit Discharge and Improper Disposal [IDID]		•	•	▶	requirement	(July 1, 2022 tillough Julie 30, 2023)
B.2.I.2.	Wet Weather Screening Program: In addition to the monitoring required in Part I.C., the permittee shall continue to investigate, and address areas within their jurisdiction that are suspected to be contributing excessive levels of pollutants to the MS4. No later than 12 months after the effective date of this permit, the permittee shall develop written procedures for a wet weather screening program which shall include standard operating procedure to be used for initial screening and follow-up purposes. The written procedures shall be incorporated as part of the MS4 Program Plan.		program). The written wet weather screening procedures are provided in Appendix P12.	March 31, 2016 ★	October 1, 2017 ★	•	•	 No later than 12 months after the effective date of the state permit, the permittee shall submit to the Department the written procedures for wet weather screening. Beginning with the annual report due October 1, 2017, each annual report shall include a list of locations upon which wet weather screening was conducted, the results, weather conditions at the time sample was collected to include date and approximate time of most recent storm event preceding sample collection, long term trends analyses, and any follow-up actions including maintenance and/or repair of infrastructure or outfalls performed as a result of the wet weather screening. 	

MS4 Action	Permit Requirement	Responsible Party	2023 Program Plan Elements (July 1, 2022 through June 30, 2023)	Due Date	Annı Time		Specific Reporting Requirement	2023 Annual Report (July 1, 2022 through June 30, 2023)
B.2.m.	The permittee shall coordinate with the Virginia Department of Transportation (VDOT) regarding issues of MS4 physical-interconnectivity as described below:	SWPD	The county meets this requirement through implementation of the actions described below.					
B.2.m.1.	Annual Coordination Meeting – The permittee shall meet annually with VDOT for purposes of overall coordination on priority issues for the permittee's MS4 program plan (including operations and maintenance elements) and TMDL action planning relevant to the interconnectivity of the MS4s.	SWPD	Fairfax County will meet annually with VDOT as required.	> >	•	•	See MS4 Action ID B.2.m.8	See MS4 Action ID B.2.m.8
B.2.m.2.	Mapping – The permittee shall inform VDOT of the status of its mapping program, identifying any uncertainty regarding ownership or actual location of MS4 components associated with the physically-interconnected MS4s, and working to resolve such uncertainty. The permittee shall coordinate with VDOT to identify any areas within the permittee's municipal boundaries that drain to the VDOT MS4.	SWPD	 At the annual meeting (MS4 Action ID B.2.m.1), VDOT will be informed of the status of the county's mapping program. The county will work with VDOT to resolve ownership and location uncertainties. 	>	.	•	See MS4 Action ID B.2.m.8	See MS4 Action ID B.2.m.8
B.2.m.3.	Chesapeake Bay TMDL Action Plans – The permittee shall inform VDOT of the means, methods, and schedule by which the permittee will implement the reductions required by the Chesapeake Bay TMDL Special Condition (Part I.D.1) when those means and methods may impact the physically-interconnected MS4s. The parties are encouraged to cooperate with one another where the siting or design of best management practices (BMPs) may be accelerated or otherwise improved by mutual cooperation. The permittee shall coordinate with VDOT to identify any areas within the permittee's municipal boundaries that drain to the VDOT MS4 and are unaccounted for in the Chesapeake Bay TMDL Action Plan developed by VDOT or the permittee. The unaccounted areas shall be quantified (acres) in the Chesapeake Bay TMDL Action Plan submitted by the permittee.	SWPD	 Upon completion, the county will provide a copy of the county's Chesapeake Bay TMDL Action Plan to VDOT. Fairfax County will work with VDOT to identify areas that drain to the VDOT MS4 and are unaccounted for in the county's Chesapeake Bay TMDL Action Plan. The county will provide the estimated acreage of these unaccounted areas in the county's Chesapeake Bay TMDL Action Plan. 	>	>	•	See MS4 Action ID B.2.m.8	See MS4 Action ID B.2.m.8
B.2.m.4.	Other TMDL Action Plans – The permittee shall inform VDOT of TMDL Action Plans and major milestones implemented for other (i.e., non-Chesapeake Bay) TMDLs when those plans may impact the physically-interconnected MS4s. The parties are encouraged to cooperate with one another where the siting or design of BMPs may be accelerated or improved by mutual cooperation.	SWPD	Fairfax County will provide copies of the county's non-Chesapeake Bay TMDL Action Plans to VDOT.	> >	>	>	See MS4 Action ID B.2.m.8	See MS4 Action ID B.2.m.8
B.2.m.5.	Credit for TMDL Implementation – Permit specific BMP retrofit requirements shall not be double-counted in the calculation of load reductions. If the permittee undertakes the project, the permittee shall be entitled to full credit for the project, but may share credit with VDOT on mutually agreeable terms, which shall be in writing.	SWPD	The county will not count VDOT projects as credit for TMDL implementation unless mutually agreeable terms have been established in writing. Any agreements will be detailed in the county's Chesapeake Bay TMDL Action Plan.	> >	> >	•	See MS4 Action ID B.2.m.8	See MS4 Action ID B.2.m.8

MS4 Action ID	Permit Requirement	Responsible Party	2023 Program Plan Elements (July 1, 2022 through June 30, 2023)		Due Date		Anni		Specific Reporting Requirement	2023 Annual Report (July 1, 2022 through June 30, 2023)
B.2.m.6.	Illicit Discharge Detection & Elimination – The permittee shall continue to be responsible for implementing a program for illicit discharge detection and elimination, including dry weather field screening, for the permittee's portion of the physically-interconnected MS4. As part of the annual coordination meeting, described in item (1) above, the permittee shall coordinate with VDOT on the identification of high risk industrial facilities. The permittee shall establish procedures for notifying VDOT when an illicit discharge is identified in the VDOT MS4.	SWPD	 VDOT will be notified of any identified illicit discharges from their MS4 per the Dry Weather Screening Protocol. At the annual meeting (see MS4 Action ID B.2.m.1), the county will coordinate with VDOT on the identification of high risk industrial facilities. 	•	•	•	•	•	See MS4 Action ID B.2.m.8	
B.2.m.7.	Water Quality Monitoring – The permittee shall conduct water quality monitoring as required by Part I.B.2.I) and Part I.C of this state permit. The permittee shall make available to VDOT all monitoring data collected from areas where the physically-interconnected MS4 discharges to the VDOT MS4 or received flow from the VDOT MS4. The permittee and VDOT are encouraged to cooperate with one another to establish a joint monitoring network.	SWPD	The county will provide monitoring data collected from areas impacted by VDOT discharges through web links and Annual Report results.	•	•	•	>	>	See MS4 Action ID B.2.m.8	See MS4 Action ID B.2.m.8
B.2.m.8.	Annual Reports – As part of its Annual Report, the permittee shall document any coordination efforts with VDOT that occurred during the reporting year pursuant to requirements (1) through (7) above.	SWPD	The county will document the required coordination efforts with VDOT in Annual Reports.	>	>	•	•	•	As part of its Annual Report, the permittee shall document any coordination efforts with VDOT that occurred during the reporting year pursuant to requirements of Part I.B.2)m)(1) through (7).	See Appendix R11 for summaries of the meeting held by the county with VDOT on May 12, 2023
	C. MONITORING REQUIREMENTS									
	C.1. Biological Stream Monitoring									
C.1.	The permittee shall continue to implement a biological stream monitoring program to evaluate the condition of select stream sites within Fairfax County as follows:	SWPD	The county meets this requirement through implementation of the actions described below.							
C.1.a.	Five (5) stream sites within Fairfax County shall be selected for monitoring during the term of this permit.	SWPD	The selected sites and procedures are provided in Appendix P13.		October 1, 2016 ★				The annual report due October 1, 2016 shall include the list of sites to be monitored during the term of the state permit and monitoring protocols.	
C.1.b.	Monitoring shall be conducted twice per year with one sample collected between July 1st and December 31st and one sample collected between January 1st and June 30th each year at each selected stream site.	SWPD	Monitoring will take place twice per year at each of the five sites beginning in FY 2017. One monitoring event will take place between July 1 and December 31 and one monitoring event will take place between January 1 and June 30.		July, 1 2016 ★	•	•	•	Beginning with the annual report due October 1, 2017, each annual report shall include a summary of the monitoring results and analyses and an interpretation of that data with respect to long-term patterns/trends.	See Appendix R12 for a summary of the biological stream monitoring results.

MS4 Action	Dormit Dogwiroment	Responsible	2023 Program Plan Elements	Due		Annual	Specific Reporting	2023 Annual Report
ID	Permit Requirement	Party	(July 1, 2022 through June 30, 2023)	Date		Timeline	Requirement	(July 1, 2022 through June 30, 2023)
C.1.c.	The permittee shall use a biological stream monitoring approach based on the "USEPA's Rapid Bioassessment Protocols for Use in Streams and Wadeable Rivers" or other method approved by the Department, and shall include an assessment of the benthic macroinvertebrate community and habitat assessment.	SWPD	The biological monitoring approach will be based on the "USEPA's Rapid Bioassessment Protocols for Use in Streams and Wadeable Rivers".					
	C.2. In-Stream Monitoring							
C.2.	The permittee shall continue to implement an in- stream monitoring program to evaluate the condition of select streams within Fairfax County as follows:	SWPD	The county meets this requirement through implementation of the actions described below.					
C.2.a.	Five (5) stream sites within Fairfax County shall be selected for monitoring during the term of this permit.	SWPD	The selected sites and procedures are provided in Appendix P14.	October 1, 2016 ★	` ▶	>	The annual report due October 1, 2016 shall include the list of sites to be monitored during the term of the state permit and monitoring protocols.	
C.2.b.	Monitoring shall be conducted once per two months between January 1st and December 31st at each monitoring location.	SWPD	 Fairfax County will continue its in-stream monitoring to evaluate the condition of select stream sites within the county. Monitoring will take place once per two months between January 1 and December 31 beginning in FY 2017. 	July. 1 2016 *	>	>	Beginning with the annual report due October 1, 2017, each annual report shall include a summary of the monitoring results and analyses and an interpretation of that data with respect to long-term patterns/trends.	See Appendix R13 for a summary of the in-stream monitoring results.
C.2.c.	Monitoring shall be performed for the following parameters: 1) pH 2) Dissolved Oxygen 3) Temperature 4) Total Suspended Solids 5) Ammonia as Nitrogen 6) Nitrate plus Nitrite Nitrogen 7) Total Kjeldahl Nitrogen 8) Total Nitrogen (calculated) 9) Dissolved Phosphorus 10) Total Phosphorus 11) Escherichia coli	SWPD	The monitoring program measures the parameters specified in the permit – see Appendix P14.					
C.2.d.	Monitoring for the parameters listed in Part I.C.2.c) shall be in accordance with Part II.A of this state permit.	SWPD	Monitoring is conducted in accordance with Part II.A of the permit – see Appendix P14.					

MS4 Action ID	Permit Requirement	Responsible Party	(July 1, 2022 through June 30, 2023)	Due Date		Ann		Specific Reporting Requirement	2023 Annual Report (July 1, 2022 through June 30, 2023)
C.2.e.	The permittee may replace a sampling location with a new proposed location after 15 samples are collected and analyzed. Written notification of the monitoring plan revisions shall be given to the Department in writing and shall include a statistical analysis of the monitoring results, conclusions regarding the data, the proposed new monitoring location, and the reasoning for site location choice.	SWPD	Fairfax County will follow the procedures specified in the permit if it proposes to replace a sampling location.						 In 2023, the Long Branch monitoring location was relocated to a spot approximately ¼ mile upstream (north of Braddock Road). The change was necessary because of planned road construction that would impact sampling at the original location. This SOP is in the process of being updated and approved. The update will be included in the FY2024 Annual Report. See Appendix P13 Instream Monitoring for statistical analysis of the monitoring results, conclusions regarding the data, the proposed new monitoring location. The reasoning for the site location choice is listed above, and included in Appendix P13 Instream Monitoring.
	C.3. Floatables Monitoring								
C.3.	No later than 24 months after the effective date of the permit, the permittee shall develop and implement a floatables monitoring program. The intent of the monitoring program is to determine the loading of floatables from the MS4 to streams within Fairfax County. The permittee will implement the floatables monitoring program as follows:	SWPD	Fairfax County developed and implemented a floatables monitoring program by March 31, 2017.	March 31, 2017 ★	\	•	•		
C.3.a.	Monitoring shall be conducted at five (5) monitoring sites located at MS4 outfalls and/or streams receiving discharges from the MS4.	SWPD	Monitoring sites were selected to allow determination of the loading of floatables from the MS4 to streams within Fairfax County.	October 1, 2016 ★	•	•	•	The annual report due October 1, 2016 shall include an update on the development of the floatables monitoring program.	
C.3.b.	Monitoring shall be conducted once per quarter after program implementation.	SWPD	Floatables monitoring is to be conducted once per quarter in accordance with the protocols provided in Appendix P15.		October 1, 2017 ★	•	>	The annual report due October 1, 2017 shall include the monitoring protocols for the floatables monitoring program.	See Appendix P15 for the monitoring protocols for the floatables monitoring program.
C.3.c.	The monitoring program shall include the count of floatables visually observed and length or area of sites assessed.	SWPD	Floatables monitoring includes the count of floatables visually observed and the length or area of sites assessed.			October 1, 2018 ★	•	Beginning with the annual report due October 1, 2018, each following annual report shall include a list of sites monitored, a summary of the monitoring protocols used, and a summary of the monitoring results and analyses.	

MS4 Action ID	Permit Requirement	Responsible Party	2023 Program Plan Elements (July 1, 2022 through June 30, 2023)	Due Dat		Annual Timeline	Specific Reporting Requirement	2023 Annual Report (July 1, 2022 through June 30, 2023)
	C.4. Structural and Source Controls Compliance Monitoring and Tracking							
C.4.a-a.	 The permittee shall maintain an updated electronic database of all known permittee and privately maintained stormwater management (SWM) facilities. The database shall include the following: 1) The SWM facility type, address, and latitude and longitude (in decimal degrees); 2) The total pervious and impervious acres treated; 3) The date brought online (MMYYYY). If the date is unknown, the permittee shall use June 2005 as the date brought online for all previously existing SWM facilities; 4) The hydrologic unit code (HUC 6) in which the SWM facility is located; 5) The name of any impaired water segments within each HUC listed on the most recent 305(b)/303(d) Water Quality Assessment Integrated Report to which the SWM facility discharges; 6) Whether the SWM facility is permittee or privately maintained; 7) Whether the SWM facility discharges into the permittee's MS4; 8) Whether a maintenance agreement exists if the SWM is privately maintained; and 9) The date of last inspection by permittee authorities. All known SWM facilities brought online during each reporting year shall be submitted with the appropriate annual report as an electronic file in one of the following formats: shapefile, geodatabase, .xls, .xlsx, .csv, .mdx, .dbf, delimited text, XML, or other file approved by the Department. 		 The county uses a combination of ArcGIS and a proprietary asset management system to maintain its stormwater facility inventory. The county asset management system (Infor-EAM) and GIS has been updated to include all of the required tracking metrics listed in the permit requirement (1-9). The county will provide a list of SWM facilities brought online each reporting year (July 1 – June 30). Facilities that provide solely peak flow control will not be included in the report in accordance with Part I.C.4.b) of the permit. 	>	•		 Each annual report shall include a summary of the program to ensure maintenance of private stormwater management facilities. Each annual report shall include a summary of the program to ensure maintenance of stormwater management facilities maintained by the permittee. Beginning with the annual report due October 1, 2016, each annual report shall include a copy of the updated database in electronic format. 	

MS4 Action	Permit Requirement	Responsible Party	2023 Program Plan Elements (July 1, 2022 through June 30, 2023)	Due Date		Annua		Specific Reporting Requirement	(July 1	2023 Annual Report , 2022 through June 30,	2023)
C.4.a-b.	No later than 36-months of the effective date of this state permit, the list shall be updated to include the required information for SWM facilities known to exist prior to the effective date of this state permit. The updated information shall be submitted with the fourth annual report.	MSMD	The county will update the list to include facilities known to exist prior to April 1, 2015 by March 31, 2018.		March 31, 2018 ★			The annual report due October 1, 2019 shall include an updated list of stormwater management facilities existing prior to the effective date of this permit.	Section C.4 of the per Monitoring and Track requirements for track requirements for track electronic database. The County is required management facilities Fairfax County maintained management facilities online and updating frannually with DEQ's Keeling) to submit the inventory (historic thrack management facilities (https://apps.deq.virg warehouse did not exthe County has compinformation electronics) On August 28, 2018, confirmed via email the Stormwater Manager.	rmit (Structural and Source ing) specifies data elemer king stormwater managen In addition to maintaining d to include an updated list sexisting prior to the effectains a database inventory is on a regular basis, addir acility inspection data. Co NPS Modeling & Data Core most up-to-date informational acility inspection in BMP William (Section 1997). Please not set to DEQ's online BMP William (Section 1997). Please not set when the county's MS-billed with DEQ requests to cally via the warehouse. DEQ's NPS Modeling & Enat the County submitted that the County submitted in the scilities (5,020 facility 1, 2015 (permit effective of the structure of	the Controls Compliance onts and other onent facilities in an an electronic database, st of stormwater of stormwater of stormwater of stormwater on the facilities brought of stormwater ordinator (William tion on the county's ear) of stormwater arehouse of that the BMP 4 permit was written but of submit the requested of the updated inventory of tities), including those
C.4.b.	Facilities that solely provide peak flow control as required by the Fairfax County Code are excluded from the requirements of this section. Inspection and maintenance requirements for these facilities shall be in accordance with all applicable state and local ordinances, regulations, and statutes.	MSMD	The county conducts inspections and maintenance of peak flow control facilities in accordance with the written protocols described in MS4 Action ID B.2.h.1.a. of this Program Plan.								
	D. TMDL ACTION PLAN AND IMPLEMENTATION										
	D.1. Chesapeake Bay Special Condition										
D.1.b.1.	No later than 24-months after the effective date of this state permit, the permittee shall develop and submit to the Department for its review and acceptance an approvable phased Chesapeake Bay TMDL Action Plan	SWPD	 The Chesapeake Bay TMDL Action Plan was submitted to DEQ on March 31, 2017. The Chesapeake Bay TMDL Action Plan became effective and enforceable on August 15, 2017, when DEQ approved the plan. 	March 31, 2017 ★	>	•	•	In accordance with Part I D.1.b)1), the permittee shall submit the Chesapeake Bay TMDL Action Plan no later than 24 months after the permit effective date.		ent in December 2016, the ch 31, 2017, and DEQ ap ilable on the county websi gov/publicworks/sites/pub	e final plan was proved the plan on ite at:
D.1.d.2.	Beginning with the annual report due October 1, 2017, each annual report shall include a list of	SWPD	Beginning with the annual report due October 1, 2017, each annual report will include a list of		*			Beginning with the annual report due October 1, 2017,	As of June 30, 2023, the 0	county has achieved the fo	ollowing reductions:
	control measures implemented during the reporting period and the cumulative progress		control measures implemented during the reporting period and the cumulative progress toward meeting		2017			each annual report shall include a list of control	TN (lbs/year)	TP (lbs/year)	TSS (lbs/year)
	toward meeting the compliance targets for total nitrogen, phosphorus, and total suspended soils.		the compliance targets for total nitrogen, phosphorus, and total suspended solids.		October 1, 2	•	•	measures implemented during the reporting period and the cumulative progress toward meeting the	Dee Appendix IV to lot a s		
					Oct			compliance targets for total nitrogen, phosphorus, and total suspended solids.	the reporting period and the compliance targets for total solids.		

MS4 Action	Permit Requirement	Responsible Party	2023 Program Plan Elements (July 1, 2022 through June 30, 2023)	Due Date		Ann Time		Specific Reporting Requirement	2023 Annual Report (July 1, 2022 through June 30, 2023)
D.1.d.4.	Beginning with the annual report due October 1, 2017, each annual report shall include a list of control measures that were implemented during the reporting cycle and the estimated reduction achieved by the control. For stormwater management controls, the report shall include the information required in Part I.C.4.a) and shall include whether an existing stormwater management control was retrofitted, and if so, the existing stormwater management control type retrofit used. Beginning with the annual report due October 1, 2017, each annual report shall include a list of control measures that are expected to be implemented during the next reporting period and the expected progress toward meeting the compliance targets for total nitrogen, total phosphorus, and total suspended solids.	SWPD	Beginning with the annual report due October 1, 2017, each annual report will include a list of control measures that were implemented during the reporting cycle and the estimated reduction achieved by the control. For stormwater management controls, the report shall include the information required in Part I.C.4.a) and shall include whether an existing stormwater management control was retrofitted, and if so, the existing stormwater management control type retrofit used. Beginning with the annual report due October 1, 2017, each annual report will include a list of control measures that are expected to be implemented during the next reporting period and the expected progress toward meeting the compliance targets for total nitrogen, total phosphorus, and total suspended solids.	Date	october 1, 2017 ★ October 1, 2017 ★	•	▶	Beginning with the annual	As reported in the 2017 Annual Report, Fairfax County has completed the control measures in the approved TMDL Action Plan which were over and above the 5% reduction requirement. The County will continue to report additional implemented projects annually. Appendix R16 for a summary of control measures that are expected to be implemented during the next reporting period and the
	D.2. TMDL Action Plans other than the				0			compliance targets for total nitrogen, total phosphorus, and total suspended solids.	
D.2.a.1.	Chesapeake Bay TMDL No later than 24 months after the effective date	SWPD	TMDL Action Plans other than the Chesapeake					No later than 24 months	Fairfax County's TMDL Action Plans other than the Chesapeake Bay TMDL
	of this state permit, the permittee shall submit to the Department TMDL Action Plans to address any new or modified requirements established under this Special Condition for pollutants identified in TMDL wasteload allocations approved prior to the effective date of this state permit.		Bay TMDL Action Plan were submitted to DEQ on March 31, 2017. The TMDL Action Plans will become effective and enforceable upon written approval from DEQ.	March 31, 2017 ★	•	•	•	after the effective date of this state permit, the permittee shall submit to the Department TMDL Action Plans to address any new or modified requirements established under this Special Condition for pollutants identified in TMDL wasteload allocations approved prior to the effective date of this state permit.	were submitted to DEQ on March 31, 2017.
D.2. f.2	Beginning with the annual report due October 1, 2017, the permittee shall report on the implementation of the TMDL Action Plans and associated evaluation including the results of any monitoring conducted as part of the evaluation.	SWPD	Beginning with the annual report due October 1, 2017, each annual report will include an update on the implementation of the TMDL Action Plans and associated evaluation including the results of any monitoring conducted as part of the evaluation.		October 1, 2017 ★	•	•	Beginning with the annual report due October 1, 2017, the permittee shall report on the implementation of the TMDL Action Plans and associated evaluation including the results of any monitoring conducted as part of the evaluation.	

MS4 Action ID	Permit Re	equirement	Responsible Party	2023 Program Plan Elements (July 1, 2022 through June 30, 2023)		Due Date		Anni		Specific Reporting Requirement	2023 Annual Report (July 1, 2022 through June 30, 2023)
	E. ANNUAL REPORTII	NG									
E.1	The permittee shall sub		SWPD	The annual reports will be submitted in accordance with the schedule laid out in the permit.							
	Reporting Period April 1, 2015 through June 30, 2015	Annual Report October 1, 2015									
	July 1, 2015 through June 30, 2016	October 1, 2016									
	July 1, 2016 through June 30, 2017	October 1, 2017									
	July 1, 2017 through June 30, 2018	October 1, 2018									
	July 1, 2018 through June 30, 2019	October 1, 2019									
	July 1, 2019 through June 30, 2020	October 1, 2020	OWED								
E.2.a.	Each annual report shate a) Background Informate 1) The permittee and perprogram submitting the 2) Any modifications to as a result of the annual summary of progress to update of MS4 Program required by Part I.A.6.; 3) The reporting dates for report is being submitted 4) Certification as per F	tion: ermit number of the annual report; the MS4 Program Plan I report including a ward development and I Plan components as for which the annual d; and	SWPD	All annual reports will include the required background information.	>	•	•	•	•	Each annual report shall include the required background information.	 This annual report is being submitted by Fairfax County, Virginia in accordance with VSMP Permit No. VA0088587. See MS4 Action ID A.7 for a summary of modifications to the MS4 Program Plan. This annual report covers July 1, 2022, through June 30, 2023. The certification required per Part II.K of the permit is contained in the cover letter accompanying this report.
E.2.b.	A summary of progress new MS4 Program com accordance with the du the permit;	ponents developed in	SWPD	The annual reports will include a summary of progress toward development of new MS4 Program components.	•	>	>	•	>		
E.2.c.	A summary of the compunder the MS4 Program of the effectiveness of epermittee should attemptomponent's narrative sthan two-pages plus and figures;	n Plan and an evaluation each component. The ot to limit any summary to no longer	SWPD	The annual reports will include a summary of components implemented and an evaluation of the effectiveness of each component.	•	>	>	•	>	Each annual report shall include a summary of components implemented and an evaluation of the effectiveness of each component.	Evaluation of program elements for effectiveness is a continuous process as implementation occurs. Staff meets on an annual basis to review and discuss the MS4 program. No significant changes in program approach or structure occurred during this reporting period. To see how the County has evaluated effectiveness for each permit element, see Appendix R18 for more detail.
E.2.d.	A summary report of the listed under Part I.C;	e monitoring programs	SWPD	The annual reports will include a summary of the monitoring programs listed under Part I.C.	>	>	>	>	>	Each annual report shall include a summary report of the monitoring programs listed under Part I.C.	See MS4 Action IDs C.1-4 for a summary of the monitoring programs listed under Part I.C. of the permit.
E.2.e.	A summary of the imple component listed under		SWPD	The annual reports will include a summary of the implementation of components under Part I.D.	>	>	>	>	•	Each annual report shall include a summary of the implementation of each component listed under Part I.D.	See MS4 Action IDs D.1.d.1-4., D.2.a.1. and D.2.f.2. for a summary of the implementation of each component listed under Part I.D. of the permit.

MS4 Action ID	Permit Requirement	Responsible Party	2023 Program Plan Elements (July 1, 2022 through June 30, 2023)		Due Date			nual eline	Specific Reporting Requirement	2023 Annual Report (July 1, 2022 through June 30, 2023)
E.2.f.	The Specific Reporting Requirements identified in this state permit.		The annual reports will include the Specific Reporting Requirements.	•	>	•	>	>	Each annual report shall include the Specific Reporting Requirements identified in this state permit	The Specific Reporting Requirements identified in the permit are contained in the Specific Reporting Requirement column of this table.

Appendix P1

List of Agency Acronyms Referenced in this MS4 Program Plan and Roles and Responsibilities by Agency

VSMP Permit Number VA0088587 9-29-2023

Agency	Permit	Responsibilities
Clean Fairfax Council, Inc.	Section I.B.2.j)1)f)	Public Education: litter prevention
(CFC)	2, , ,	·
Department of Public Works	I.A.3	Legal Authority
and Environmental Services (DPWES)	I.B.2.e)	Discharges to the MS4 not authorized by this permit shall be effectively prohibited
Division of Solid Waste	I.B.2.e)4)	Prohibit dumping or disposal of specified
Collection and Recycling		wastes into the MS4; implement & promote
(DSWCR)		collection programs
Fairfax County Park Authority	I.B.2.j)1)c)	Public Education: golf courses
(FCPA)	I.B.2.k)7)	Training: good housekeeping at county recreation facilities
Fairfax County Public Schools (FCPS)	I.B.2.a)	Construction and Post Construction Site Runoff: ensure construction projects are conducted per County ordinances
	I.B.2.b)	Retrofits: Coordinate with County staff on retrofits on FCPS properties
	I.B.2.c)	Roadways: implement roadway SOPs; maintain list of roads, streets, and parking lots
	I.B.2.d)	Pesticides, Herbicides and Fertilizers: develop and implement NMPs as required; track and report Integrated Pest Management Plans
	I.B.2.e)	Illicit Discharges and Improper Disposal: Report any suspected illicit discharges on FCPS property to County staff; eliminate any illicit discharge identified by County staff
	1.B.2.f)	Spill Prevention and Response: Track and document spills and associated response on FCPS properties
	I.B.2.h)	Stormwater Infrastructure Management: provide stormwater facility information to County staff; inspect and maintain conveyance structures draining FCPS property
	I.B.2.i)	County Facilities: implement HP-SWPPPs at identified facilities; ensure FCPS properties have permit-required storm drain markers
	I.B.2.j)	Public Education and Participation: Implement and document stormwater education activities
	I.B.2.k)	Training: document employee certifications; train identified staff
	I.D.1.	Chesapeake Bay Special Condition: support development and implementation of the action plan
	I.D.2.	TMDL Action Plans other than the Chesapeake Bay TMDL: support development and implementation of the action plans

Section I.A.3 Legal Authority I.B.2.e Discharges to the MS4 not authorized by this permit shall be effectively prohibited I.B.2.f Spill Prevention and Response I.B.2.k Training: spill response for emergency response employees I.B.2.k I.B.2.e Construction Site Runoff and Post Construction Runoff from Areas of New Development Services (LDS) I.B.2.a Construction Site Runoff and Post Construction Runoff from Areas of New Development and Development on Prior Developed Lands I.B.2.k I.B.2.b Training and certifications per Virginia Erosion and Sediment Control Law I.B.2.c Roadways I.B.2.e Roadways I.B.2.e	Agency	Permit	Responsibilities					
I.B.2.e Discharges to the MS4 not authorized by this permit shall be effectively prohibited								
Dermit shall be effectively prohibited I.B.2.f) Spill Prevention and Response I.B.2.k)8 I.B.2.k)8 I.B.2.k)8 I.B.2.k)8 I.B.2.k)8 I.B.2.k)8 I.B.2.a) I.B.2.a) I.B.2.a) I.B.2.a) I.B.2.a) I.B.2.a) I.B.2.a) I.B.2.a) I.B.2.a) I.B.2.b) I.B.2.a) I.B.2.b) I.B.2.b								
I.B.2.f) Spill Prevention and Response I.B.2.k)8 Training: spill response for emergency response employees I.B.2.k)8 Training: spill response for emergency response employees I.B.2.k)8 I.B.2.a) Construction Site Runoff and Post Construction Runoff from Areas of New Development and Development on Prior Developed Lands I.B.2.k)6 Training and certifications per Virginia Erosion and Sediment Control Law I.B.2.k)6 Training and certifications per Virginia Erosion and Sediment Control Law I.B.2.e) Stormwater Management Act I.B.2.e) Roadways I.B.2.e) Roadways I.B.2.e) I.B.2.h) Stormwater Infrastructure Management I.B.2.i) Stormwater Infrastructure Management I.B.2.i) County Facilities I.C.4. Structural and Source Controls Compliance Monitoring and Tracking Mater Conservation District (NVSWCD) I.B.2.j)1)b) Public Education: individual and group involvement in local water quality improvement initiatives I.B.2.j)1)b) Public Education: valed oil and household hazardous waste I.B.2.j)1)b) Public Education: valed oil and household hazardous waste I.B.2.j)1)b) Public Education: pet waste and household hazardous waste I.B.2.b) Public Education: pet waste and household hazardous waste I.B.2.b) Public Education: pet waste and household hazardous waste I.B.2.b) Public Education: pet waste and household hazardous waste I.B.2.b) Public Education: pet waste and household hazardous waste I.B.2.b) Public Education: pet waste and household hazardous waste I.B.2.b) Public Education: pet waste and household hazardous waste I.B.2.b) Public Education: pet waste and household hazardous waste I.B.2.b) Public Education: pet waste and household hazardous waste I.B.2.b) Public Education: pet waste and household hazardous waste I.B.2.b) Public Education: pet waste and household hazardous waste I.B.2.b) Public Education: pet waste and household hazardous waste I.B.2.b) Public Education: pet waste and household hazardous wast	(FRD)	I.B.2.e)						
I.B.2.k)8 Training: spill response for emergency response employees Legal Authority								
response employees								
Health Department (HD)		I.B.2.k)8)						
Land Development Services (LDS) I.B.2.a Construction Site Runoff and Post Construction Runoff from Areas of New Development and Development on Prior Developed Lands I.B.2.k)5 Training and certifications per Virginia Erosion and Sediment Control Law I.B.2.k)6 Training and certifications per Virginia Solomwater Management Division (MSMD) I.B.2.e)3 Discharge of floatables I.B.2.e)3 Discharge of floatables I.B.2.e)3 Discharge of floatables I.B.2.e) Roadways I.B.2.e)3 Discharge of floatables I.B.2.e) Roadways I.B.2.e)								
(LDS) Construction Runoff from Areas of New Development and Development and Development on Prior Developed Lands I.B.2.k)5) Training and certifications per Virginia Erosion and Sediment Control Law Training and certifications per Virginia Stormwater Management Division (MSMD) Maintenance and Stormwater Management Division (MSMD) I.B.2.c) Roadways I.B.2.e)3 Discharge of floatables I.B.2.i) County Facilities I.C.4. Structural and Source Controls Compliance Monitoring and Tracking Neighborhood and Community Services (NCS) Northern Virginia Soil and Water Conservation District (NVSWCD) I.B.2.j)1)b) Public Education: individual and group involvement in local water quality improvement initiatives I.B.2.j)1)i) Public Education: used oil and household hazardous waste I.B.2.j)1)e) Public Education: pet waste and household yard waste Stormwater Planning Division (SWPD) Stormwater Planning Division (SWPD) I.B.2.e)3 Retrofitting on Prior Developed Lands I.B.2.e)1 I.B.2.e)1 I.B.2.e)3 Discharge of floatables I.B.2.e)5 I.B.2.e)5 Pogram to locate and eliminate illicit discharges and improper disposal I.B.2.j)1)a) Public Education: Variation of floatables Program to locate and eliminate illicit discharges and improper disposal I.B.2.g) I.B.2.g) I.B.2.g) Industrial and High Risk Runoff Public Education: Variation Coordination Public Education: Variation of Coordination I.B.2.g) I.B.2.g) Industrial and High Risk Runoff I.B.2.j)1)a) Public Education: Variation Coordination		<u> </u>						
Development and Development on Prior Developed Lands I.B.2.k)5 Training and certifications per Virginia Erosion and Sediment Control Law I.B.2.k)6 Training and certifications per Virginia Stormwater Management Act I.B.2.c) Roadways I.B.2.e)3 Discharge of floatables I.B.2.b) Stormwater Infrastructure Management I.B.2.d) Pesticide, Perbicide, and Fertilizer Application Pesticide, Herbicide, and Fertilizer Application I.B.2.j)1)b) Public Education: individual and group involvement in local water quality improvement initiatives I.B.2.j)1)e) Public Education: voluntary stormwater management techniques I.B.2.j)1)e) Public Education: pet waste and household hazardous waste I.B.2.j)1)e) Public Education: pet waste and household yard waste I.B.2.b) Retrofitting on Prior Developed Lands I.B.2.b) Retrofitting on Prior Developed Lands I.B.2.e) I.B.2.e)1 Identification of non-stormwater discharges prohibited by County I.B.2.e)5 Program to locate and eliminate illicit I.B.2.e)6 Program to locate and eliminate illicit I.B.2.e)6 I.B.2.e)6 I.B.2.e)6 I.B.2.e)7 Public Education: illicit discharges	•	I.B.2.a)						
Developed Lands	(LDS)							
I.B.2.k)5 Training and certifications per Virginia Erosion and Sediment Control Law			·					
Sediment Control Law I.B.2.k)6 Training and certifications per Virginia Stormwater Management Division (MSMD) I.B.2.c) Roadways I.B.2.e)3 Discharge of floatables I.B.2.h) Stormwater Infrastructure Management I.B.2.h) Pesticide, Herbicide, and Fertilizer Application Pesticide, Herbicide, and Fertilizer Application I.B.2.j)1)b) Public Education: individual and group involvement in local water quality improvement initiatives Public Education: voluntary stormwater management techniques I.B.2.j)1)b) Public Education: used oil and household hazardous waste I.B.2.j)1)b) Public Education: pet waste and household hazardous waste I.B.2.j)1)c) Public Education: pet waste and household yard waste I.B.2.b) Retrofitting on Prior Developed Lands I.B.2.b) Retrofitting on Prior Developed Lands I.B.2.e)1 Identification of non-stormwater discharges prohibited by County I.B.2.e)5 Program to locate and eliminate illicit discharges and improper disposal I.B.2.g) Industrial and High Risk Runoff I.B.2.j)2,3, Public Education: illicit discharges I.B.2.j)2,3, Public Education: illicit discharges I.B.2.j)1)a) Public Education: illicit discharges I.B.2.j)1)a Public Education: illicit discharges I.B.2.j)1,1,1,1,1,1,2,1,1,1,1,1,1,1,1,1,1,1,1,1		1 D 0 L/C/						
I.B.2.k)6) Training and certifications per Virginia Stormwater Management Act		1.B.Z.K)5)						
Maintenance and Stormwater I.B.2.c) Roadways Roadways I.B.2.e) Discharge of floatables I.B.2.e) Stormwater Infrastructure Management I.B.2.e) County Facilities I.C.4. Structural and Source Controls Compliance Monitoring and Tracking Monitoring and Tracking Pesticide, Herbicide, and Fertilizer Application Pesticide, Herbicide, and Fertilizer Application I.B.2.j)1)i) Public Education: individual and group involvement in local water quality improvement initiatives I.B.2.j)1)i) Public Education: voluntary stormwater management techniques I.B.2.j)1)e) Public Education: used oil and household hazardous waste I.B.2.j)1)e) Public Education: pet waste and household yard waste I.B.2.j)1)e) Public Education: pet waste and household yard waste I.B.2.b) Retrofitting on Prior Developed Lands I.B.2.b) Retrofitting on Prior Developed Lands I.B.2.e) Pesticide, Herbicide, and Fertilizer Application I.B.2.e) Discharge of floatables I.B.2.e) Program to locate and eliminate illicit discharges and improper disposal I.B.2.e) I.B.2.e) Industrial and High Risk Runoff I.B.2.g) Industrial and High Risk Runoff Public Education: illicit discharges Public Educa		I.B.2.k)6)						
I.B.2.c) Roadways								
(MSMD) I.B.2.i) Stormwater Infrastructure Management I.B.2.i) County Facilities I.C.4. Structural and Source Controls Compliance Monitoring and Tracking Neighborhood and Community Services (NCS) Northern Virginia Soil and Water Conservation District (NVSWCD) I.B.2.j)1)b) Public Education: individual and group involvement in local water quality improvement initiatives I.B.2.j)1)i) Public Education: voluntary stormwater management techniques Solid Waste Management Program (SWMP) I.B.2.j)1)d) Public Education: used oil and household hazardous waste I.B.2.j)1)e) Public Education: pet waste and household yard waste Stormwater Planning Division (SWPD) I.B.2.b) Retrofitting on Prior Developed Lands I.B.2.c) Pesticide, Herbicide, and Fertilizer Application I.B.2.e)1 Identification of non-stormwater discharges prohibited by County I.B.2.e)5) Program to locate and eliminate illicit discharges and improper disposal I.B.2.j)2,3), 4) I.B.2.j)1)a) Public Education: illicit discharges	Maintenance and Stormwater	I.B.2.c)						
I.B.2.i) County Facilities I.C.4. Structural and Source Controls Compliance Monitoring and Tracking Pesticide, Herbicide, and Fertilizer Application Public Education: individual and group involvement in local water quality improvement initiatives I.B.2.j)1)i	I — — — — — — — — — — — — — — — — — — —	I.B.2.e)3)						
I.C.4. Structural and Source Controls Compliance Monitoring and Tracking	(MSMD)							
Neighborhood and Community Services (NCS) Northern Virginia Soil and Water Conservation District (NVSWCD) Solid Waste Management Program (SWMP) Stormwater Planning Division (SWPD) Stormwater Planning Division (SWPD) I.B.2.j) 1) Public Education: used oil and household hazardous waste I.B.2.j) 1) Public Education: used oil and household hazardous waste I.B.2.j) 1) Public Education: pet waste and household hazardous waste I.B.2.j) 1) Planning I.B.2.b) Retrofitting on Prior Developed Lands I.B.2.c) Pesticide, Herbicide, and Fertilizer Application I.B.2.e) Discharge of floatables I.B.2.e) Discharge of floatables I.B.2.g) Industrial and High Risk Runoff I.B.2.j) 1) Public Education: lilicit discharges Program to locate and eliminate illicit discharges and improper disposal I.B.2.g) Industrial and High Risk Runoff I.B.2.j) 1) Public Education: lilicit discharges								
I.B.2.d		I.C.4.						
Northern Virginia Soil and Water Conservation District (NVSWCD) I.B.2.j)1)b) Public Education: individual and group involvement in local water quality improvement initiatives								
Water Conservation District (NVSWCD) I.B.2.j)1)i) Public Education: voluntary stormwater management techniques Solid Waste Management Program (SWMP) I.B.2.j)1)e) Public Education: used oil and household hazardous waste I.B.2.j)1)e) Public Education: pet waste and household yard waste Stormwater Planning Division (SWPD) I.B.1 Planning I.B.2.b) Retrofitting on Prior Developed Lands I.B.2.d) Pesticide, Herbicide, and Fertilizer Application I.B.2.e)1) Identification of non-stormwater discharges prohibited by County I.B.2.e)3) Discharge of floatables I.B.2.e)6) I.B.2.e)6) Industrial and High Risk Runoff I.B.2.g) Industrial and High Risk Runoff I.B.2.j)1)a) Public Education: illicit discharges		I.B.2.d)	Pesticide, Herbicide, and Fertilizer Application					
Water Conservation District (NVSWCD) I.B.2.j)1)i)	Northern Virginia Soil and	I.B.2.i)1)b)	Public Education: individual and group					
(NVSWCD) Improvement initiatives		,						
I.B.2.j)1)i) Public Education: voluntary stormwater management techniques			· · · · · · · · · · · · · · · · · · ·					
Solid Waste Management Program (SWMP) I.B.2.j)1)e) Public Education: used oil and household hazardous waste I.B.2.j)1)e) Public Education: pet waste and household yard waste Stormwater Planning Division (SWPD) I.A MS4 Program Coordination I.B.1 Planning I.B.2.b) Retrofitting on Prior Developed Lands I.B.2.d) Pesticide, Herbicide, and Fertilizer Application I.B.2.e)1) Identification of non-stormwater discharges prohibited by County I.B.2.e)3) Discharge of floatables I.B.2.e)5) Program to locate and eliminate illicit discharges and improper disposal I.B.2.g) Industrial and High Risk Runoff I.B.2.j)2),3), Public Education: illicit discharges	,	I.B.2.j)1)i)						
hazardous waste			management techniques					
Stormwater Planning Division (SWPD) I.B. 2. j) 1) e) Public Education: pet waste and household yard waste	Solid Waste Management	I.B.2.j)1)d)	Public Education: used oil and household					
Stormwater Planning Division (SWPD) I.A MS4 Program Coordination I.B.1 Planning I.B.2.b) Retrofitting on Prior Developed Lands I.B.2.d) Pesticide, Herbicide, and Fertilizer Application I.B.2.e)1) Identification of non-stormwater discharges prohibited by County I.B.2.e)3) Discharge of floatables I.B.2.e)5) Program to locate and eliminate illicit I.B.2.e)6) discharges and improper disposal I.B.2.g) Industrial and High Risk Runoff I.B.2.j)2),3), 4) Public Education/Participation Coordination	Program (SWMP)		hazardous waste					
Stormwater Planning Division (SWPD) I.B.1 Planning I.B.2.b) Retrofitting on Prior Developed Lands I.B.2.d) Pesticide, Herbicide, and Fertilizer Application I.B.2.e)1) Identification of non-stormwater discharges prohibited by County I.B.2.e)3) Discharge of floatables I.B.2.e)5) Program to locate and eliminate illicit discharges and improper disposal I.B.2.e)6) I.B.2.e)6) Industrial and High Risk Runoff I.B.2.j)2),3), Public Education/Participation Coordination 4) Public Education: illicit discharges		I.B.2.j)1)e)						
I.B.1 Planning I.B.2.b) Retrofitting on Prior Developed Lands I.B.2.d) Pesticide, Herbicide, and Fertilizer Application I.B.2.e)1) Identification of non-stormwater discharges prohibited by County I.B.2.e)3) Discharge of floatables I.B.2.e)5) Program to locate and eliminate illicit I.B.2.e)6) discharges and improper disposal I.B.2.g) Industrial and High Risk Runoff I.B.2.j)2),3), Public Education/Participation Coordination 4) I.B.2.j)1)a) Public Education: illicit discharges								
I.B.2.b) Retrofitting on Prior Developed Lands I.B.2.d) Pesticide, Herbicide, and Fertilizer Application I.B.2.e)1) Identification of non-stormwater discharges prohibited by County I.B.2.e)3) Discharge of floatables I.B.2.e)5) Program to locate and eliminate illicit discharges and improper disposal I.B.2.e)6) Industrial and High Risk Runoff I.B.2.j)2),3), Public Education/Participation Coordination 4) I.B.2.j)1)a) Public Education: illicit discharges								
I.B.2.d) Pesticide, Herbicide, and Fertilizer Application I.B.2.e)1) Identification of non-stormwater discharges prohibited by County I.B.2.e)3) Discharge of floatables I.B.2.e)5) Program to locate and eliminate illicit discharges and improper disposal I.B.2.e)6) Industrial and High Risk Runoff I.B.2.j)2),3), Public Education/Participation Coordination 4) I.B.2.j)1)a) Public Education: illicit discharges	(SWPD)							
I.B.2.e)1) Identification of non-stormwater discharges prohibited by County I.B.2.e)3) Discharge of floatables I.B.2.e)5) Program to locate and eliminate illicit discharges and improper disposal I.B.2.e)6) Industrial and High Risk Runoff I.B.2.j)2),3), Public Education/Participation Coordination 4) I.B.2.j)1)a) Public Education: illicit discharges			Retrofitting on Prior Developed Lands					
prohibited by County I.B.2.e)3) Discharge of floatables I.B.2.e)5) Program to locate and eliminate illicit I.B.2.e)6) discharges and improper disposal I.B.2.g) Industrial and High Risk Runoff I.B.2.j)2),3), Public Education/Participation Coordination 4) I.B.2.j)1)a) Public Education: illicit discharges								
I.B.2.e)3) Discharge of floatables I.B.2.e)5) Program to locate and eliminate illicit I.B.2.e)6) discharges and improper disposal I.B.2.g) Industrial and High Risk Runoff I.B.2.j)2),3), Public Education/Participation Coordination 4) I.B.2.j)1)a) Public Education: illicit discharges		I.B.2.e)1)	g ·					
I.B.2.e)5) Program to locate and eliminate illicit discharges and improper disposal I.B.2.g) Industrial and High Risk Runoff I.B.2.j)2),3), Public Education/Participation Coordination 4) I.B.2.j)1)a) Public Education: illicit discharges		LD 2 a\2\						
I.B.2.e)6) discharges and improper disposal I.B.2.g) Industrial and High Risk Runoff I.B.2.j)2),3), Public Education/Participation Coordination 4) I.B.2.j)1)a) Public Education: illicit discharges								
I.B.2.g) Industrial and High Risk Runoff I.B.2.j)2),3), Public Education/Participation Coordination 4) I.B.2.j)1)a) Public Education: illicit discharges		, ,						
I.B.2.j)2),3), Public Education/Participation Coordination 4) I.B.2.j)1)a) Public Education: illicit discharges								
4) I.B.2.j)1)a) Public Education: illicit discharges								
			Tubilo Eddodion anticipation Coordination					
I B 2 i)1)a) Public Education: residential car weeking		I.B.2.j)1)a)	Public Education: illicit discharges					
[1.D.Z.]] 1/9/ Fubilic Education, residential can washing		I.B.2.j)1)g)	Public Education: residential car washing					
I.B.2.j)1)h) Public Education: pesticides, herbicides, and fertilizers								
I.B.2.j)1)j) Public Education: commercial, industrial, and		I B 2 i)1)i)						
institutional entities		1.0.2.j/ 1/j/						

Agency	Permit	Responsibilities
	Section	
Stormwater Planning Division	I.B.2.k)	Training Coordination
(SWPD)	I.B.2.k)1)	Training: illicit discharges
	I.B.2.k)2)	Training: good housekeeping during road,
		street and parking lot maintenance
	I.B.2.k)3)	Training: good housekeeping at maintenance and
		public works facilities
	I.B.2.k)4)	Training: tracking of pesticides, herbicides and
		fertilizer certifications
	I.B.2.k)9)	Training: coordination of training
		documentation
	I.B.2.I)	Water Quality Screening Programs
	I.B.2.m)	Infrastructure Coordination
	I.C.1.	Biological Stream Monitoring
	I.C.2.	In-Stream Monitoring
	I.C.3.	Floatables Monitoring
	I.D.1.	Chesapeake Bay Special Condition
	I.D.2.	TMDL Action Plans other than the
		Chesapeake Bay TMDL
Wastewater Collection	I.B.2.e)2)	Sanitary sewer system inspection
Division (WCD)		

Appendix P2

Summary of Potential Stormwater Projects for Consideration of Implementation

Fairfax County MS4 Permit VA0088587 Part I.B.1. Planning:

Updated Summary of Potential Stormwater Management Projects

Property		6.1				n	F. W	Estimated	Amount of Tota	l Pollutant	2.11.1.12.1.11.2.1.11.2.1.11.11.11.11.11	A college of the second	F. 11.10: 4
Communication Contaction Contac	# Project Name		Type of Project or RMD	Number of	Impervious	Pervious	Estimated Cost of				Pollutant Reduction Calculation Method	Condition of the Downstream Channel	Feasibility for
		Completion		Acres Treated	Acres freateu	Acres Treateu	implementation (\$)	TN	TP	TSS	(Note 5, Note 4)	(index of biological integrity)	implementation
2 Processor Part 1279/2012 and the Charge 20.00 20.00 12.00 20.0	•		T		1						-	T	T
Marcine New Note	<u> </u>			+								` ' '	
Gold Link Salm K, Roupe							' '					,	
Advance of the Recovery	3 Mason Neck West	5/1/2015	Constructed Wetland	12.01	1.67	10.34	\$270,360	52.77	4.35	3,011	Chesapeake Bay Program Retrofit Equations		Excellent
Secretary 1,000	4 Oalston Curing & Dagguet	C/4/2015	Diametantian	2.00	1 20	1.00	¢100.222	F.C4	0.40	240	Channala Day Duanna Datusfit Farrations	` '	Fueelless
Definition Program 1.50	4 Oakton Swim & Racquet	6/4/2015										DF0605 (2006) Very Poor	Excellent
2-											l : : = : : : : : : : : : : : : : : : :		
	5 Difficult Run Tributary at Oakton Estates (DE9045)	6/26/2015									. , ,	DE0605 (2006) Very Poor	Excellent
Pos. Sarge Passar Tributary at GRP												` ' '	
												, , ,	
Second County Cou													
10 Participation 1915/2007 20 10 10 10 10 10 10 10												, , , ,	
Section Sect												, , , ,	
		, , , , , ,					· ·						
										,			
2 Pendenton (1979-55/096107) N/A Constructed Wettard G. 24.5 19.31 519.000 27.51 5.76 3.836 Chesaposks Sep Program Retroit Equations 19.000 20.000	In Construction:												
2 Pendenton (1979-55/096107) N/A Constructed Wettard G. 24.5 19.31 519.000 27.51 5.76 3.836 Chesaposks Sep Program Retroit Equations 19.000 20.000	11 George C. Marshall HS Cistern	N/A	Rainwater Harvesting	16.32	10.12	6.20	\$1,753,000	114.20	9.28	6,342	Chesapeake Bay Program Retrofit Equations	PM1202 (2012) Very Poor	Excellent
2 Courty Park (1980P & 1975 DP N/N Consisted Welland 68.66 19.31 49.34 514.222 37.57 37.07 37.00 27.00 (Conspirate flow) program Report Squartee flow) Foundation of the Construction Welland 29.66 4.50 27.70 27.00 27.70 27.00 27	•	N/A	Constructed Wetland						5.70			DF0605 (2006) Very Poor	Excellent
Accordance No. Accordance	13 Colony Park (0390DP & 0175 DP)	N/A	Constructed Wetland	68.65	19.31	49.34	\$142,823	36.60	3.60	2,785	Chesapeake Bay Program Retrofit Equations	PCSI01 (1999) Very Poor	Excellent
16 December Woods N/A Borderhard 29.60 4.50 25.01 54.64,300 12.77 10.74 7.50 Chestapate Bay Program Retroft Equations December 1 16 Retrict Process N/A Borderhard 16 Retrict Process N/A Borderhard 16 Retrict Process N/A South Vertain 18.75 18.50			Constructed Wetland	68.65	19.31	49.34	\$142,823	37.57	3.70	2,859	Chesapeake Bay Program Retrofit Equations		
15 15 15 15 15 15 15 15 15 15 15			Stream Restoration	68.65			\$175,074	124.50	26.07	8,989	Urban Stream Restoration Protocols		
16 Febric Marker N/A Constructed Weetland Say 3.39 4.80 \$3.25.765 4.218 4.74 \$3.313 Chesappeals law Tregram Retroft Equations Cueffert Cueffert	14 Golden Woods	N/A	Constructed Wetland	29.60			\$464,300	127.77	10.74	7,530	Chesapeake Bay Program Retrofit Equations	PNCL01 (1999) Poor	Excellent
Second Retoration Second Retoration Second Retoration Potococide Potococi	,	N/A	Bioretention									DE1001 (2010) Poor	Excellent
2	16 Flatlick Phase I	N/A	Constructed Wetland							3,913	Chesapeake Bay Program Retrofit Equations	CUFB01 (1999) Very Poor	Excellent
Dry Swele													
Constructed Wedname	17 Potomac Meadows Pond Retrofits	N/A			1							PNMR01 (1999) Fair	Excellent
Accordink Tributuary at Dewentry			- T								1		
18 Accordink Tributary at Dewertry											1		
19 Accordite Tributary 923 (Wakefield Park North) N/A Stream Restoration 103.00 40.00 53.00 5880.000 64.88 58.82 38.821 Unan Stream Restoration Protocols ACACIM (1999) Very Poor Excellent 20.0000 20.000 20.000 20.0000 20.000				1									
20 Accordink Tribulary 9210[Wakefield Park South) N/A Stream Restoration 279.00 99.00 180.00 52.901,000 26.95 183.60 121,176 Urban Stream Restoration Protocols ACACO4 (1999) Very Poor Excellent													_
In Design:	. , , , , , , , , , , , , , , , , , , ,			1								· · · · ·	+
21 Queen Victoria N/A Stream Restoration 213.76 75.96 137.80 \$3,456,587 1,483.48 327.38 112,870 Urban Stream Restoration Protocols PC0709 (2007) Very Poor Good	20 Accotink Tributary 9210 (Wakefield Park South)	N/A	I .								Urban Stream Restoration Protocols	ACACU4 (1999) Very Poor	Excellent
21 Quene Victoria N/A Stream Restoration 213.76 75.96 137.90 533.456.587 1.483.48 327.38 112.870 [Unban Stream Restoration Protocols PCO709 (2007) Very Poor Good			Subtotal	3,346.07	1,029.44	2,310.03	\$10,007,410	2,689.90	551.28	280,341			
21 Quene Victoria N/A Stream Restoration 213.76 75.96 137.90 533.456.587 1.483.48 327.38 112.870 [Unban Stream Restoration Protocols PCO709 (2007) Very Poor Good	In Decign												
22		N/A	Stream Restoration	213 76	75.96	137 80	\$2.456.587	1 /183 /18	327 38	112 870	Urhan Stream Restoration Protocols	PC0709 (2007) Very Poor	Good
Princhin Park/Patton Terrace N/A Dry Swale 1.12 0.34 0.78 575,077 3.86 0.66 109 Chesapeake Bay Program Retrofit Equations PMIPO1 (1999) Poor Good				1								` <i>' '</i>	+
Infiltration 0.38 0.11 0.27 \$63,856 1.53 0.26 43 Chesapeake Bay Program Retrofit Equations													Cood
Proposition	25 Transmin and remove	.,,,,											3334
Part											l : : = : : : : : : : : : : : : : : : :		
Dry Swale Name			1 3								1		
Infiltration 0.36 0.11 0.25 554,851 1.45 0.25 4.1 Chesapeake Bay Program Retrofit Equations			Dry Swale		1						1		
Processed Program Retrofit Equations Program Retrofit Equati			1 3								1		
Infiltration 2.02 0.60 1.42 5508,391 8.12 1.39 2.30 Chesapeake Bay Program Retrofit Equations Chesapeake Bay Program Retrofit Equation													
Dry Swale 1.18 0.38 0.80 \$113,794 3.87 0.66 110 Chesapeake Bay Program Retrofit Equations			1 3		1								
Dry Swale 1.83 0.46 1.37 5125,914 5.78 0.99 164 Chesapeake Bay Program Retrofit Equations			Dry Swale		1								
Dry Swale			1 3										
Infiltration 0.24 0.06 0.18 \$83,504 0.96 0.17 27 Chesapeake Bay Program Retrofit Equations Chesapeake Bay Program													
Permeable Pavement 0.47 0.12 0.35 \$213,643 1.89 0.32 53 Chesapeake Bay Program Retrofit Equations Chesapeake Bay Program Retrofit Equa					1								
Infiltration 0.32 0.08 0.24 \$38,477 1.28 0.22 36 Chesapeake Bay Program Retrofit Equations											1		
Permeable Pavement 1.29 0.33 0.96 \$154,297 4.67 0.80 132 Chesapeake Bay Program Retrofit Equations Chesapeake Bay Program Retrofit Equ					1								
Infiltration 0.55 0.14 0.41 \$43,389 2.04 0.35 58 Chesapeake Bay Program Retrofit Equations			Permeable Pavement		1								
Permeable Pavement 1.83 0.47 1.36 \$144,802 7.68 1.22 197 Chesapeake Bay Program Retrofit Equations Dry Swale 0.33 0.11 0.22 \$70,027 1.31 0.22 37 Chesapeake Bay Program Retrofit Equations Chesapeake Bay Pr			Infiltration			0.41			0.35				
24 Dead Run at Dominican Retreat N/A Stream Restoration 148.74 52.81 95.93 \$70,027 1.31 0.22 37 Chesapeake Bay Program Retrofit Equations Legal Restoration DE1001 (2010) Poor Good											1		
24 Dead Run at Dominican Retreat N/A Stream Restoration 148.74 52.81 95.93 \$2,459,816 123.75 112.20 74,052 Urban Stream Restoration Interim Rates DE1001 (2010) Poor Good			Dry Swale		0.11								
25 Colvin Run Ph I N/A Stream Restoration 3,024.00 936.21 2,087.79 \$3,632,000 1,552.97 486.15 167,606 Urban Stream Restoration Protocols DF0804 (2008) Good Good	24 Dead Run at Dominican Retreat	N/A	Stream Restoration	148.74					112.20			DE1001 (2010) Poor	Good
	25 Colvin Run Ph I	N/A	Stream Restoration	3,024.00	936.21	2,087.79	\$3,632,000	1,552.97	486.15	167,606	Urban Stream Restoration Protocols	DF0804 (2008) Good	Good

June 15, 2016 Page 1 of 4

Updated Summary of Potential Stormwater Management Projects

	Substantial		Number of	Impervious	Pervious	Estimated Cost of	Estimated A	mount of Total	Pollutant	Pollutant Reduction Calculation Method	Condition of the Downstream Channel	Feasibility for
# Project Name	Completion	Type of Droject or RMD		•	Acres Treated	Implementation (\$)	Re	duction (lbs/yr)	1	(Note 3, Note 4)	(Index of Biological Integrity)	Implementation
	Completion		Acres freated	Acres freated	Acres freated	implementation (9)	TN	TP	TSS	(14016 3, 14016 4)	(maex of blological integrity)	implementatio
26 Indian Run at Indian Run Court	N/A	Stream Restoration	474.80	41.10		\$3,960,000	195.00	176.80	116,688 U	Irban Stream Restoration Interim Rates	CA0801 (2008) Very Poor	Good
27 Quander Road outfall	N/A	Stream Restoration	16.94	3.45	13.49	\$1,023,000	62.78	56.92	37,560 U	Irban Stream Restoration Protocols	BE0901 (2009) Poor	Good
28 Retrofit Facility DP0625 West Potomac High School	N/A	Constructed Wetland	38.25	18.19	20.06	\$197,544	51.69	6.02	5,046 CI	hesapeake Bay Program Retrofit Equations	BE0601 (2006) Very Poor	Good
29 Nottoway Park retrofit Trib 1	N/A	Outfall Restoration	39.32	12.10	27.22	\$574,993	18.00	16.32	10,771 C	hesapeake Bay Program Retrofit Equations	ACAC02 (1999) Poor	Good
		Outfall Restoration	27.08	9.21	17.87	\$574,993	17.25	15.64	10,322 C	Chesapeake Bay Program Retrofit Equations	ACAC02 (1999) Poor	Good
30 Oakford Drive stream restoration	N/A	Stream Restoration	97.92	46.67	51.25	\$998,600	112.50	102.00	67,320 U	Irban Stream Restoration Interim Rates	AC0502)2005) Poor	Good
31 Flatlick Ph II	N/A	Stream Restoration	3,349.00	1,043.20	2,305.80	\$6,185,000	3,247.00	350.00	122,000 U	Irban Stream Restoration Protocols	CUFB01 (1999) Very Poor	Good
32 Flatlick Ph III	N/A	Stream Restoration	3,989.40	1,332.46	2,656.94	\$2,656,000	324.38	294.10	194,106 U	Jrban Stream Restoration Interim Rates	CU0902 (2009) Poor	Good
33 Turkey Run at Truro	N/A	Stream Restoration	259.40	67.88	191.52	\$2,716,000	268.61	243.54	160,738 U	Irban Stream Restoration Interim Rates	ACAC04 (1999) Very Poor	Good
34 Mantua ES	N/A	Subsurface Chambers	3.68	2.49		\$475,000	0.00	0.00	- CI	hesapeake Bay Program Retrofit Equations	ACAC03 (1999) Very Poor	Good
35 Dead Run Segment 2/3	N/A	Stream Restoration	716.87	274.22		\$3,300,000	210.00	190.40		Jrban Stream Restoration Interim Rates	DE1001 (2010) Poor	Good
36 Pike Branch @ Wilton Road	N/A	Stream Restoration	1,288.00	478.00		\$2,000,000	101.25	91.80		Irban Stream Restoration Interim Rates	CA1201 (2012) Poor	Good
37 Lake Martin Tributaries	N/A	Stream Restoration	29.30	4.10		\$2,023,000	150.00	136.00	,	Irban Stream Restoration Interim Rates	DF1109 (2011) Fair	Good
38 Pohick Tributary at Green Tree Village	N/A	Stream Restoration	208.10	62.30		\$2,694,415	198.75	180.20		Irban Stream Restoration Interim Rates	PC1102 (2011) Very Poor	Good
39 Long Branch at Long Branch Falls Park	N/A	Stream Restoration	80.00	26.00			60.00	54.40		Irban Stream Restoration Interim Rates	AC0401 (2004) Poor	Good
40 Old Courthouse Spring Branch	N/A	Stream Restoration	368.95	238.18		\$4,423,000	255.00	231.20		Irban Stream Restoration Interim Rates	DF1005 (2010) Fair	Good
41 Pike Branch Tributary at Ridgeview Park	N/A N/A	Stream Restoration	431.10	126.14			225.00	204.00		Jrban Stream Restoration Interim Rates	CA1201 (2012) Poor	Good
42 Turkeycock Run at Mason District Park	N/A N/A	Stream Restoration Stream Restoration	109.00	27.60		\$5,530,000	127.50	115.60		Jrban Stream Restoration Interim Rates Jrban Stream Restoration Interim Rates	CA1201 (2012) Poor CA1301 (2013) Poor	Good
·			811.34	27.88			217.50	197.20			ACAC03 (1999) Very Poor	
43 Crook Branch	N/A	Stream Restoration								Jrban Stream Restoration Interim Rates	, , ,	Good
44 Windy Hill Stream Restoration	N/A	Stream Restoration	31.30	7.00		\$790,000	48.75	44.20	-, -	Urban Stream Restoration Interim Rates	SCSC01 (1999) Very Poor	Good
45 Indian Run at Columbia Road	N/A	Stream Restoration	466.86	246.36		\$850,000	27.00	24.48		Jrban Stream Restoration Interim Rates	CA0801 (2008) Very Poor	Good
46 Lower Potomac Ball Park	N/A	Pond Retrofit	29.50	8.20	1	\$910,000	119.52	4.75		chesapeake Bay Program Retrofit Equations	PCPC04 (1999) Fair	Good
47 Leigh Meadows	N/A	Pond Retrofit	8.80	2.20	6.60	\$2,000,000	36.94	1.42	•	chesapeake Bay Program Retrofit Equations	DF0805 (2008) Fair	Good
		Stream Restoration					67.50	61.20		Irban Stream Restoration Interim Rates		
48 Centreville Green Pond 1	N/A	Pond Retrofit	38.24	31.34		\$440,000	304.08	17.35	24,547 C	hesapeake Bay Program Retrofit Equations	LR0901 (2009) Poor	Good
49 Centreville Green Pond 2	N/A	Pond Retrofit	19.90	15.60		\$470,000	97.93	5.50		hesapeake Bay Program Retrofit Equations	LR0901 (2009) Poor	Good
50 Luther Jackson Middle School	N/A	Pond Retrofit	42.50	37.50	5.00	\$300,000	251.25	14.71	20,989 C	hesapeake Bay Program Retrofit Equations	AC0901 (2009) Very Poor	Good
		Bioretention	0.30	0.30	0.00	\$30,000	3.54	0.28		hesapeake Bay Program Retrofit Equations		
		Bioretention	0.46	0.46	0.00	\$30,000	5.42	0.42	403 CI	hesapeake Bay Program Retrofit Equations		
		Land Use Change	0.09		0.09	\$10,000	0.52	0.00	- La	and Use Change		
		Dry Swale	0.45	0.45	0.00	\$20,000	5.30	0.41	395 C	hesapeake Bay Program Retrofit Equations		
		Permeable Pavement	0.07	0.07	0.00	\$10,000	0.82	0.06	61 C	hesapeake Bay Program Retrofit Equations		
		Permeable Pavement	0.18	0.18	0.00	\$60,000	2.12	0.17	158 C	hesapeake Bay Program Retrofit Equations		
		Dry Swale	0.16	0.16	0.00	\$50,000	1.89	0.15	140 CI	hesapeake Bay Program Retrofit Equations		
		Tree Plantings	0.30	0.00	0.30	\$10,000	2.28	0.11	40 C	hesapeake Bay Program Retrofit Equations		
		Wet Swale	3.30	2.10		\$140,000	28.16	1.47		Chesapeake Bay Program Retrofit Equations		
51 West Ox Bus Operations Center Expansion	N/A	Permeable Pavement	0.08	0.08		\$5,501	0.80	0.09		Chesapeake Bay Program Retrofit Equations	LRLR001 (1999) Very Poor	Good
	,	Permeable Pavement	0.42	0.42		\$83,249	4.16	0.49		Chesapeake Bay Program Retrofit Equations	(111, 11, 11	
52 Innovation Station	N/A	Bioretention	0.76	0.76			9.22	0.72		Chesapeake Bay Program Retrofit Equations	HC0802 (2008) Poor	Good
53 Bucknell ES	N/A	Dry Swale	0.18	0.03			1.31	0.09		Chesapeake Bay Program Retrofit Equations	LH0701 (2007) Poor	Good
55 Bucklich E5	14,71	Dry Swale	0.23	0.15			2.15	0.22		Chesapeake Bay Program Retrofit Equations	2110701 (2007) 1 001	Good
		Dry Swale	0.32	0.13		\$750	2.40	0.20		Chesapeake Bay Program Retrofit Equations		
		Dry Swale	0.32	0.12		\$6,109	0.56	0.20		chesapeake Bay Program Retrofit Equations		
		Permeable Pavement	0.08		0.07	\$40,989	1.52	0.03		Chesapeake Bay Program Retrofit Equations		
				0.14						· · · · · · · · · · · · · · · · · · ·		
		Permeable Pavement	0.44	0.06	0.38	\$23,082	3.13	0.20		Chesapeake Bay Program Retrofit Equations		
		Bioretention	0.10	0.10		\$13,463	1.09	0.43		Chesapeake Bay Program Retrofit Equations		
		Bioretention	0.15	0.15		\$16,454	1.64	0.19		Chesapeake Bay Program Retrofit Equations		
		Filtering Practices	0.11	0.06			0.55	0.07		Chesapeake Bay Program Retrofit Equations	December (4000) - :	
54 Newington Forest ES	N/A	Infiltration	0.67	0.67		\$38,989	7.51	0.59		Chesapeake Bay Program Retrofit Equations	PCSR03 (1999) Fair	Good
		Land Use Change	0.10	0.00		\$2,514	0.58	0.00		and Use Change		
		Land Use Change	0.17	0.00		\$3,681	0.99	0.00		and Use Change		
		Tree Plantings	0.14	0.00			1.00	0.05		and Use Change		1
55 Cherry Run ES	N/A	Dry Swale	0.59	0.48			6.59	0.48		hesapeake Bay Program Retrofit Equations	PC1104 (2011) Very Poor	Good
		Bioretention	0.53	0.17	0.36		5.02	0.27	218 C	hesapeake Bay Program Retrofit Equations		
		Dry Swale	1.44	0.05	1.39	\$69,500	11.82	0.42	258 C	Chesapeake Bay Program Retrofit Equations		

June 15, 2016 Page 2 of 4

100 Old Courthouse Spring Branch - Phase II

Stream Restoration

N/A

421.50

255.58

165.92

Fairfax County MS4 Permit VA0088587 Part I.B.1. Planning:

Updated Summary of Potential Stormwater Management Projects

# Project Name	Substantial	Type of Project or BMP	Number of	Impervious	Pervious	Estimated Cost of		mount of Total		Pollutant Reduction Calculation Method	Condition of the Downstream Channel	Feasibility for
# Project Name	Completion	Type of Project of Bivir	Acres Treated	Acres Treated	Acres Treated	Implementation (\$)	TN	TP	TSS	(Note 3, Note 4)	(Index of Biological Integrity)	Implementation
56 South Lakes HS	N/A	Infiltration	0.77	0.70	0.07	\$85,000	5.62	0.43	401	Chesapeake Bay Program Retrofit Equations	DF1012 (2010) Fair	Good
		Filterra	0.77	0.70	0.07	\$23,000	6.51	0.49	464	Chesapeake Bay Program Retrofit Equations		
		Filterra	0.24	0.23	0.01	\$18,000	2.07	0.16		Chesapeake Bay Program Retrofit Equations		
		Filterra	0.25	0.24	0.01	\$18,000	2.16	0.17		Chesapeake Bay Program Retrofit Equations		
		Filterra	0.56	0.51	0.05	\$18,000	4.74	0.36		Chesapeake Bay Program Retrofit Equations		
		Filterra	0.27	0.26	0.01	\$18,000	2.33	0.18		Chesapeake Bay Program Retrofit Equations		
		Filterra	1.67	1.50	0.17	\$27,500	14.05	1.06		Chesapeake Bay Program Retrofit Equations		
57 West Springfield HS	N/A	Permeable Pavement	0.73	0.44	0.29	\$63,170	6.71	0.66		Chesapeake Bay Program Retrofit Equations	PCPC02 (1999) Very Poor	Good
37 West springhed 113	14,71	Permeable Pavement	1.12	0.96	0.17	\$21,653	0.00	0.00		Chesapeake Bay Program Retrofit Equations	1 61 602 (1333) Very 1 661	Good
		Bioretention	0.46	0.37	0.09	\$27,545	4.66	0.51		Chesapeake Bay Program Retrofit Equations		
	-	Subtotal:	16,501.91	5,546.02	10,955.89	\$67,825,350	10,318.04	3,912.57	2,247,583	chesapeake bay i rogram Netront Equations	-1	<u> </u>
Scoping Projects												
58 Belgravia Court Outfall Restoration	N/A	Outfall Restoration	25.30	3.28	22.02	Note 1	Note 1	Note 1	Note 1	Chesapeake Bay Program Retrofit Equations	NINI01 (1999) Excellent	Good
59 Brevity Drive Outfall Restoration	N/A	Outfall Restoration	82.49	11.22	71.27	\$280,000	15.00	13.60		Chesapeake Bay Program Retrofit Equations	DF0602 (2006) Poor	Good
60 Bush Hill Outfall Restoration	N/A	Outfall Restoration	35.91	10.38	25.54	\$350,000	18.75	17.00	· · · · · · · · · · · · · · · · · · ·	Chesapeake Bay Program Retrofit Equations	N/A (flows into City of Alexandria)	Good
61 Forest Villa Lane 1537 Outfall Restoration	· ·					· · ·						
	N/A	Outfall Restoration	41.08	10.03	31.05	Note 1	Note 1	Note 1	Note 1	Chesapeake Bay Program Retrofit Equations	PM0601 (2006) Very Poor	Good
62 Forest Villa Lane 1558 Outfall Restoration	N/A	Outfall Restoration	50.43	12.14	38.29	Note 1	Note 1	Note 1	Note 1	Chesapeake Bay Program Retrofit Equations	PM0601 (2006) Very Poor	Good
63 Pratt Street Outfall Restoration	N/A	Outfall Restoration	89.57	32.81	56.77	\$140,000	7.50	6.80	-	Chesapeake Bay Program Retrofit Equations	CA1002 (2010) Poor, CABA01 (1999) Very	Good
64 Toll House Road Outfall Restoration	N/A	Outfall Restoration	24.58	6.41	18.17	\$280,000	15.00	13.60		Chesapeake Bay Program Retrofit Equations	ACAC04 (1999) Very Poor	Good
65 Wellfleet Court Outfall Restoration	N/A	Outfall Restoration	24.80	8.91	15.90	\$70,000	3.75	3.40		Chesapeake Bay Program Retrofit Equations		Good
66 Jefferson Fire Station	N/A	LID Site Retrofit	Note 2	Note 2	Note 2	Note 2	Note 2	Note 2	Note 2	Note 2	CATR01 (1999) Very Poor	Good
67 John Marshall Library	N/A	LID Site Retrofit	Note 2	Note 2	Note 2	Note 2	Note 2	Note 2	Note 2	Note 2	CA0802 (2008) Very Poor	Good
68 Lorton Volunteer Fire Station	N/A	LID Site Retrofit	Note 2	Note 2	Note 2	Note 2	Note 2	Note 2	Note 2	Note 2	PCPC04 (1999) Fair	Good
69 McLean Community Center	N/A	LID Site Retrofit	Note 2	Note 2	Note 2	Note 2	Note 2	Note 2	Note 2	Note 2	DE1301 (2013) Missing, DE1001 (2010)	Good
70 Oakton HS	N/A	LID Site Retrofit	Note 2	Note 2	Note 2	Note 2	Note 2	Note 2	Note 2	Note 2	ACAC02 (1999) Poor	Good
71 Mount Vernon Woods ES	N/A	LID Site Retrofit	Note 2	Note 2	Note 2	Note 2	Note 2	Note 2	Note 2	Note 2	DC1102 (2011) Very Poor, DCNF01 (1999)	Good
72 Belle View ES	N/A	LID Site Retrofit	Note 2	Note 2	Note 2	Note 2	Note 2	Note 2	Note 2	Note 2	BE0901 (2009) Poor	Good
73 Waynewood ES	N/A	LID Site Retrofit	Note 2	Note 2	Note 2	Note 2	Note 2	Note 2	Note 2	Note 2	N/A (drains directly to Potomac River)	Good
74 White Oaks ES	N/A	LID Site Retrofit	Note 2	Note 2	Note 2	Note 2	Note 2	Note 2	Note 2	Note 2	PC1303 (2013) Missing, PC1006 (2010) Poor, PCPC02 (1999) Very Poor	Good
75 Centre Ridge Pd 6 Sec 12D-1 (0736DP)	N/A	Pond Retrofit (0736DP)	52.90	20.00	32.90	\$642,000	268.37	11.72	14.024	Chesapeake Bay Program Retrofit Equations		Good
	<u> </u>	· '								i		
76 Flint Hill Manor Townhouses	N/A	Pond Retrofit (0073DP)	50.70	27.10	23.60	\$200,000	76.02	3.73		Chesapeake Bay Program Retrofit Equations	ACAC01 (1999) Very Poor	Good
77 D'Evereaux West Sec 2	N/A	Pond Retrofit (0226DP)	51.59	11.90	39.69	\$429,000	257.30	9.70		Chesapeake Bay Program Retrofit Equations	` '	Good
78 Ashburton Manors Sec 1	N/A	Pond Retrofit (1001DP)	17.60	6.80	10.80	\$200,000	47.47	2.09		Chesapeake Bay Program Retrofit Equations	HC1002 (2010) Very Poor	Good
79 Beverly Manor	N/A	Pond Retrofit (0193DP)	43.50	28.10	15.40	\$200,000	66.14	3.47		Chesapeake Bay Program Retrofit Equations	DE0601 (2006) Very Poor	Good
80 London Towne West Sec 2	N/A	Pond Retrofit (0326DP)	40.33	15.70	24.63	\$390,000	175.37	7.73		Chesapeake Bay Program Retrofit Equations	CU1204 (2012) Poor	Good
81 Big Rocky Forest Regional Pond C-30	N/A	Pond Retrofit (0865DP)	189.71	61.30	128.41	\$1,655,000	839.87	34.91		Chesapeake Bay Program Retrofit Equations	, ,	Good
82 Sully Station Ph 2 Pd 7	N/A	Pond Retrofit (0964DP)	59.48	31.90	27.58	\$525,000	206.16	10.13		Chesapeake Bay Program Retrofit Equations	CU1204 (2012) Poor	Good
83 Rosehaven Estates	N/A	Pond Retrofit (1235DP)	31.94	12.30	19.64	\$200,000	86.99	3.82	•	Chesapeake Bay Program Retrofit Equations	ACAC01 (1999) Very Poor	Good
84 Middleton Farm Sec 1	N/A	Pond Retrofit (1349DP)	36.86	15.50	21.36	\$398,000	166.65	7.54	9,754	Chesapeake Bay Program Retrofit Equations	HC1002 (2010) Very Poor	Good
85 Piney Branch Rd, Rt 29 Improvements	N/A	Pond Retrofit (DP0361)	31.42	19.20	12.22	\$280,000	102.70	5.28	7,208	Chesapeake Bay Program Retrofit Equations	PHPI01 (1999) Very Poor	Good
86 Upper Wolftrap Creek Reg Pond	N/A	Pond Retrofit (0003DP)	293.42	137.80	155.62	\$1,514,000	703.28	33.02	43,430	Chesapeake Bay Program Retrofit Equations	DFWC01 (1999) Very Poor	Good
87 Reston Sec 48 Blks 2, 3	N/A	Pond Retrofit (0111DP)	24.04	10.60	13.44	\$200,000	57.51	2.64	3,444	Chesapeake Bay Program Retrofit Equations	DF0703 (2007) Very Poor	Good
88 Seven Oaks Sec 1 Pd 1	N/A	Pond Retrofit (0351DP)	10.68	6.40	4.28	\$200,000	35.08	1.79	2,439	Chesapeake Bay Program Retrofit Equations	CA1303 (2013) Very Poor	Good
89 Copper Crossing Sec 1 Pd 1	N/A	Pond Retrofit (0426DP)	8.94	2.30	6.64	\$200,000	54.69	2.12	2,544	Chesapeake Bay Program Retrofit Equations	HCHC02 (1999) Very Poor	Good
90 Fairland Towns	N/A	Pond Retrofit (0790DP)	17.60	8.40	9.20	\$200,000	58.14	2.74	3,618	Chesapeake Bay Program Retrofit Equations	CA0601 (2006) Fair	Good
91 Brittenford Dr.	N/A	Stream Restoration	379.30	30.20	349.10	\$5,005,000	288.75	261.80		Urban Stream Restoration Interim Rates	DF1205 (2012) Poor	Good
92 Greendale Golf Course (DC9214)	N/A	Stream Restoration	268.84	24.35	244.49	\$2,866,500	165.38	149.94	98,960	Urban Stream Restoration Interim Rates	DC1201 (2012) Poor	Good
93 Scotts Run – South (Stream Valley Park)(SC234/SC232)	N/A	Stream Restoration	600.00	418.00	182.00	\$2,925,000	168.75	153.00		Urban Stream Restoration Interim Rates	SCSC01 (1999) Very Poor	Good
94 Snakeden Branch(DF92102)	N/A	Stream Restoration	212.20	95.47	116.73	\$3,341,000	192.75	174.76		Urban Stream Restoration Interim Rates	DFSB02 (1999) Poor	Good
95 Greendale Golf Course(DC9213)	N/A	Stream Restoration	260.84	24.35	236.49	\$3,035,500	175.13	158.78		Urban Stream Restoration Interim Rates		Good
96 Rabbit Branch Trib @ Collingham Dr(PC9256)	N/A	Stream Restoration	271.33	32.62	238.71	\$5,850,000	225.00	204.00		Urban Stream Restoration Interim Rates	PC0904 (2009) Very Poor	Good
97 Colvin Run - Ph II Trib	N/A	Stream Restoration	254.00	253.69	0.31	\$2,600,000	150.00	136.00		Urban Stream Restoration Interim Rates	DFCR02 (1999) Poor	Good
98 Unnamed Trib to Sideburn Branch(PC9241)	N/A	Stream Restoration	145.60	46.28	99.32	\$4,680,000	270.00	244.80		Urban Stream Restoration Interim Rates	, ,	Good
·												
99 Flag Run DS 495(AC9229)	N/A	Stream Restoration	351.30 421.50	130.23	221.07	\$3,185,000	183.75	166.60		Urban Stream Restoration Interim Rates	AC0503 (2005) Very Poor	Good
					765 (17)			01 6/1		HIRDED STREET RECTORATION INTOXICA DOTAG		

June 15, 2016 Page 3 of 4

\$1,560,000

90.00

81.60

53,856 Urban Stream Restoration Interim Rates

DF1005 (2010) Fair

Good

Fairfax County MS4 Permit VA0088587 Part I.B.1. Planning:

Updated Summary of Potential Stormwater Management Projects

#	Project Name	Substantial	I Type of Project or BMP	Number of Acres Treated	Impervious	Pervious	Estimated Cost of Implementation (\$)		Amount of Tota eduction (lbs/yr		Pollutant Reduction Calculation Method (Note 3, Note 4)	Condition of the Downstream Channel (Index of Biological Integrity)	Feasibility for Implementation
		Completion		Acres freateu	Acres Treateu	Acres Treateu	implementation (\$)	TN	TP	TSS	(Note 3, Note 4)	(index of biological integrity)	implementation
101	Rabbit Branch Trib @ Tapestry Dr (PC9268)	N/A	Stream Restoration	243.57	25.67	217.90	\$5,200,000	300.00	272.00	179,520	Urban Stream Restoration Interim Rates	PCRA01 (1999) Poor	Good
102	Cove Creek @ Wakerobin	N/A	Stream Restoration	50.00	43.25	6.75	\$1,027,000	59.25	53.72	35,455	Urban Stream Restoration Interim Rates	DF1012 (2010) Fair	Good
103	Danbury Forest	N/A	Stream Restoration	248.00	71.54	176.46	\$1,300,000	75.00	68.00	44,880	Urban Stream Restoration Interim Rates	AC1101 (2011) Very Poor	Good
104	Young Branch (PH9204B&C)	N/A	Stream Restoration	337.00	12.00	325.00	\$4,940,000	285.00	258.40	170,544	Urban Stream Restoration Interim Rates	PH1102 (2011) Good	Good
105	Flag Run US 495	N/A	Stream Restoration	394.92	130.23	264.69	\$1,690,000	97.50	88.40	58,344	Urban Stream Restoration Interim Rates	AC0503 (2005) Very Poor	Good
106	Coon Branch at Annandale Park	N/A	Stream Restoration	595.59	175.92	419.67	\$1,677,000	96.75	87.72	57,895	Urban Stream Restoration Interim Rates	AC1002 (2010) Poor	Good

\$59,435,000

6,084.72

2,756.37

1,908,106

Total: 26,415.28 8,897.16 17,518.12 \$139,079,542 19,515.85 7,295.57 4,471,399

4,089.03

Subtotal:

6,368.87

2,279.84

June 15, 2016 Page 4 of 4

[#] Projects are first prioritized based on their completion status in the following order: Completed Projects; In Construction Projects; and, Scoping Projects. Final prioritization and decisions about the project selections that are ultimately implemented are made by the County based on multiple factors, including site-specific considerations, as well as approval by the County Board of Supervisors.

Note 1 Projects which have been identified as needing restoration but lack sufficient design details to provide cost and pollutant reduction.

Note 2 Site retrofit projects that will be incorporated as a partnership with other county agencies' capital improvement programs.

Note 3 The stream restoration protocols were used instead of the interim rates when the County had the specific data necessary to support the more precise protocols.

Note 4 Pollutant reduction calculation methods (i.e. efficiency sources) are for planning purposes. The final efficiency sources will be documented in the County's Chesapeake Bay TMDL Action Plan.

Appendix P3

More Stringent Stormwater and Erosion and Sediment Control Legal Authorities

			Appendix P3
Erosion and Sedime	entation Control Ordinance - Sections m	ore Stringent ¹ than State	e Law and Virginia Administrative Code
Co. E&S Ordinance PFM Section	Standard and Specification ²	Virginia E&S Law/Regulations	County Requirements that are More Stringent than Virginia E&S Law/Regulations
§ 104-1-8(a)(1)	Stnd. & Spec. #3.04 Straw Bale Barriers	VESCH Std&Spec 3.04	Rebar not allowed for stakes, practice not allowed for perimeter control.
§ 104-1-8(a)(2)	Stnd. & Spec. #3.06 Brush Barrier	VESCH Std&Spec 3.06	Practice only allowed with specific authorization of the Director
§ 104-1-8(a)(3)	Stnd. & Spec. #3.07 Storm Drain Inlet Protection	VESCH Std&Spec 3.07	Configurations which completely block inlet not allowed; Straw bale and cinder block wrapped in fabric not allowed.
§ 104-1-8(a)(4) PFM §11-0106.2B	Stnd. & Spec. #3.13 Temporary Sediment Trap	VESCH Std&Spec 3.13	When in RPAs: increased storage requirement to 202 CY/ac.; pipe outlet may be required for < 1 ac, and stone outlet required
§ 104-1-8(a)(5) PFM §11-0106.2C	Stnd. & Spec. #3.14 Temporary Sediment Basin	VESCH Std&Spec 3.14	When in RPAs: increased storage requirement to 202 CY/ac
§ 104-1-8(a)(6)	Stnd. & Spec. #3.34 Bermuda Grass and Zoysia Grass Establishment	VESCH Std&Spec 3.34	Practice not allowed in the County.
§ 104-1-8(a)(7)	Stnd. & Spec. #3.38 Tree Preservation and Protection	VESCH Std&Spec 3.38	VESCH section not to be used. In its place, PFM Chapter 12 shall be used.
§ 104-1-8(a)(8) PFM §11-0106.2D	Stnd. & Spec. #3.02 Temporary stone construction entrance	VESCH Std&Spec 3.02	Required minimum length of 75 feet; filter fabric underliner; and specifies wash rack may be required.
§ 104-1-8(a)(9) PFM §11-0304.7	Stnd. & Spec. #3.31 Temporary Seeding	VESCH Std&Spec 3.31	Mulch is always required for temporary seeding; winter stabilization requried after Nov. 1.

FOOTNOTES			
1) Pursuant to § 62.1-	-44.15:65.A and B of the Code of Virginia,	the County is authorized t	o have an VESCP program that contains more
stringent soil erosion	and sediment control regulations and ordin	ances than those necessary	y to ensure compliance with the Regulations (9
VAC 25-840 et seq.)	, provided that any more stringent provisior	ns that become effective or	or after July 1, 2012, are based on certain factual
findings and reported	I to the Water Control Board.		

2) Conservation standards listed in § 104-1-8(a) of the County Code, and corresponding provisions in PFM § 11-0106.2, are the Standards and Specifications as contained in the Virginia and Erosion and Sediment Control Handbook (VESCH), third edition (1992), with modifications as listed in § 104-1-8(a)(1) through (10), which are mandatory in the County.

Appendix P4

Stormwater Ordinance Stringency Table

Stormwater Management Ordinance Stringency Table

Ordinance Section	County Ordinance Title	Virginia Law/Regulations	County Requirements More Stringent than State Law/Regulations	Pre-existing County Requirements that are More Stringent than the 2014 State Law/Regulations
§ 124-1-7.3	Exemptions - Single Family Detached residential lots, separately built	§ 62.1-44.15:34C	The exemption for single-family residences that are not part of a common plan of development is more restrictive than the full exemption provided in the Stormwater Management Act but within the authority granted by the Act to Chesapeake Bay localities.	Land disturbances exceeding 2,500 square feet are currently required to provide a plan that addresses erosion, sedimentation, and stormwater drainage. Under the Chesapeake Bay Preservation Ordinance (Code Chapter 118, adopted 1993, revised 2003), if impervious area exceeds 18% of the property a water quality BMP is required.
				Note: The proposed residential exemption that allows up to 2,500 total square feet of impervious area after construction, is less stringent than the County Chesapeake Bay Preservation Ordinance.
§ 124-4-2.	Water Quality Design Criteria Requirements.	9 VAC 25-870-63	The County's stormwater management requirements for development within the Water Supply Protection Overlay District (WSPOD) may be more stringent than minimum state requirements for redevelopment.	The WSPOD requirements have been in effect since 1980 and are derived from the Zoning Ordinance.
§ 124-4-3.	Water Quality Compliance.	9 VAC 25-870-65	The PFM limits the use and location of specific BMPs on single family residential lots and limits the maximum drainage area for grass channels and filtering practices.	The limitations are based on constraints within the PFM (adopted 2011), recommended limits within the state specifications, or are based on lessons learned from county experience with design and maintenance of certain BMP types.
§ 124-4-3.	Water Quality Compliance.	9 VAC 25-870-65	New BMPs approved by the Virginia BMP Clearinghouse must also be approved by the County prior to use.	The PFM (adopted June 2011) stated in Section 6-0402.4 that other innovative BMP measures may be permitted but, due to the design variables that could affect their appropriateness, requests for use of these techniques will be reviewed on a case by case basis and approved by the Director as appropriate.
§ 124-4-4.B	Water Quantity. Channel Protection	9 VAC 25-870-66	Requirements for channel protection and flooding (e.g. "adequate outfall") are more stringent than minimum requirements of the State Regulations.	These requirements are consistent with provisions in the PFM (adopted June 2011) in existence at the of and prior to adoption of the County's SWMO.

Stormwater Management Ordinance Stringency Table

Ordinance Section	County Ordinance Title	Virginia Law/Regulations	County Requirements More Stringent than State Law/Regulations	Pre-existing County Requirements that are More Stringent than the 2014 State Law/Regulations
§ 124-4-4.B.3.a	Water Quantity. Channel Protection	9 VAC 25-870-66.B.3	Pre-development is assumed to be "good forested condition" when utilizing the County's detention method, which reduces the post-development peak discharge to below state requirements and increases the required detention volume. The state only requires detention be provided assuming the pre-development condition, not "good forested". An option has been added that if an applicant can demonstrate that the outfall is adequate, then existing conditions can be used in lieu of "good forested condition" to determine detention requirements for the 1-year storm when discharge is to a natural channel.	These requirements are consistent with provisions in the PFM (adopted June 2011) in existence at the of and prior to adoption of the County's SWMO.
§ 124-4-4.B.3.a	Water Quantity. Limits of Analysis for Channel Protection	9 VAC 25-870-66	Outfall channels must be analyzed for erosion to the limits of analysis unless onsite detention is provided using the County's detention method and pre-development is assumed to be "good forested condition". Whether or not onsite detention is provided, the applicant must demonstrate that a "defined channel or man-made drainage facility" exists for the full limits of analysis. Under the state regulations, if onsite detention is provided such that the 1-year storm discharge meets the energy balance equation for pre-development conditions, no outfall analysis is required.	These requirements are consistent with provisions in the PFM (adopted June 2011) in existence at the of and prior to adoption of the County's SWMO.
§ 124-4-4.C.3	Water Quantity. Flood Protection	9 VAC 25-870-66	Definition of localized flooding added.	This is consistent with provisions in the PFM (adopted June 2011) in existence at the of and prior to adoption of the County's SWMO.
§ 124-4-4.C.5	Water Quantity. Limits of Analysis for Flood Protection	9 VAC 25-870-66	Outfall channels must be analyzed for flooding to the limits of analysis unless onsite detention is provided for the 2-year and 10-year storm event using the County's detention method and pre-development is assumed to be "good forested condition". Whether or not onsite detention is provided, the applicant must demonstrate that a "defined channel or man-made drainage facility" exists for the full limits of analysis and check for flooding of downstream structures during the 100-year event. Under the state regulations, if detention is provided such that the 10-year storm discharge is less than the 10-year predevelopment peak discharge, no outfall analysis for flooding is required.	These requirements are consistent with provisions in the PFM (adopted June 2011) in existence at the of and prior to adoption of the County's SWMO.

Stormwater Management Ordinance Stringency Table

Ordinance Section	County Ordinance Title	Virginia Law/Regulations	County Requirements More Stringent than State Law/Regulations	Pre-existing County Requirements that are More Stringent than the 2014 State Law/Regulations
§ 124-4-4.C.5	Water Quantity. Flood Protection	N/A	Required detention of the post-development peak rate 100-year such that it does not exceed the pre-development 100-year peak discharge if an existing dwelling or a building constructed under an approved building permit is located within the limits of downstream analysis, is flooded.	These requirements are consistent with provisions in the PFM (adopted June 2011) in existence at the of and prior to adoption of the County's SWMO.
§ 124-4-4.D	Water Quantity.	9 VAC 25-870-66	Unless waived by the Director of DPWES, detention must be provided such that the 2-year and 10-year post-development peak discharge from the site does not exceed the pre-development 2-year and 10-year peak discharges.	These requirements are consistent with provisions in the PFM (adopted June 2011) in existence at the of and prior to adoption of the County's SWMO.
§ 124-4-4.D	Water Quantity.	9 VAC 25-870-66	In the Four Mile Run watershed, the post-development peak flow for the 100-year storm event must be equal to or less than the predevelopment peak flow rate from the 100-year storm unless it is contraindicated by the watershed model developed for the Four Mile Run Watershed Management Program.	This requirement is consistent with provisions in the PFM (adopted June 2011) in existence at the of and prior to adoption of the County's SWMO.

Appendix P5

Roadways SOP's - Street Sweeping



Department of Public Works and Environmental Services POLICIES AND PROCEDURES Memorandum No.: MSMD18-11

SUBJECT: Parking Lot and Street Sweeping SOP

Effective: 3/27/2018

Revised: 6/18/2019

Approval: Che // &

ı. Purpose

This standard operating procedure (SOP) is to be followed for sweeping operations on County maintained roadways, parking lots and other paved surfaces in order to minimize non-stormwater discharges into the Municipal Separate Storm Sewer System (MS4).

This SOP will satisfy the following MS4 permit section:

"IB2c: Roadways. Streets, roads, and parking lots maintained by the permittee shall continue to be operated and maintained in a manner to minimize discharge of pollutants, including those pollutants related to deicing or sanding activities.

- 1) No later than 12-months after the effective date of this state permit, the permittee shall develop and maintain an accurate list of permittee maintained roads, streets and parking lots that include the street name, the miles of roadway not treated by BMPs, and miles of roadway treated with BMPs
- 2) No later than 36-months after the effective date of this state permit, the permittee shall develop and implement written protocols for permittee maintained road, street, and parking lot maintenance, equipment maintenance and material storage designed to minimize pollutant discharge.
- 3) Materials utilized for deicing and sanding activities shall remain covered from precipitation until application.
- 4) The permittee shall not apply any deicing agent containing urea or other forms of nitrogen or phosphorous to parking lots, roadways, and sidewalks or other paved surfaces."

Responsible Parties 11.

- 1. Maintenance and Stormwater Management Division (MSMD) utilizes a contractor to provide street sweeping for some County facilities and roadways (other than parks and landfills). A list of these locations is maintained by MSMD, and includes facilities such as libraries, police and fire stations, schools and County government centers.
- 2. Fairfax County Public Schools (FCPS) utilizes the County's sweeping contract to provide street sweeping for FCPS sites. FCPS provides all coordination and invoice approval of sweeping at their sites. A list of these locations is maintained by FCPS.

- 3. Fairfax County Park Authority (FCPA) provides in-house street sweeping services for County park facilities. The Park Operations Division (POD) is divided into six (6) maintenance areas throughout the County and a mobile crew that provides backup on a County wide basis. Each maintenance area is assigned specific sites to sweep as needed throughout the year. A list of sites for each maintenance area is maintained by POD.
- Solid Waste Management Program (SWMP) provides in-house street sweeping at the I-95 Landfill Complex and the I-66 Transfer Station as well as the Government Center Complex and Public Safety and Transportation Operations Center. A list of these facilities is maintained by SWMP.
- Additional County agencies, such as Wastewater Collections Division (WCD), Wastewater Treatment Division (WTD), and Housing provide in-house street sweeping for their facilities on an as needed basis. A list of these facilities is maintained by each responsible agency.
- Program Manager employed by the County leads the Roadways tactical team and
 oversees the daily activities of the County's street sweeping operations, as well as
 manages the day to day operations of the County's street sweeping contract.
 Coordinates with all responsible parties to manage and update the Parking Lot and Street
 Sweeping SOP.
- Contract Manager employed by the County; manages the contractual obligations of the County's street sweeping contract and submits payments to the Contractor as approved by the Program Manager.
- Contractor provides street sweeping services at County and school facilities in order to fulfill the obligations of the County's street sweeping contract.
- Supervisor employed by the contractor; supervises the street sweeping crew activities
 on a daily basis and is responsible for ensuring that the sweeping crews follow the
 appropriate safety guidelines.

III. Minimum Requirements

- Sweeping operations, both contracted and in-house, shall comply with this SOP and all County safety policies and procedures.
- The County agencies defined above under Responsible Parties and the sweeping contractor shall sweep and clean leaves, trash, sand, and other debris from parking lots on an as needed basis, to protect storm drain inlets or detention areas from debris.
- 3. Sweeping may occur after:
 - a. Winter season to remove sand and other pollutants;
 - Repair projects (e.g. construction) that involve operations that may leave waste or debris on parking lot or street surfaces;
 - Temporary storage of bulk materials such as mulch, dirt, or sand on parking lots or streets; and
 - d. As needed at the I-95 landfill and I-66 transfer stations.

- Construction project sweeping shall occur as required by the Virginia Stormwater Management Program VAR10 General Permit for Discharges of Stormwater from Construction Activities.
- 5. If County staff or the sweeping contractor encounters any potentially hazardous material they shall coordinate with the Fairfax County Fire and Rescue Department, Fire and Hazardous Materials Investigative Services (FHMIS) Section, to ensure proper testing, cleanup and disposal. Any spills or leaks of potentially hazardous materials from County or contractor equipment shall be addressed following the steps outlined in the Spill Prevention and Response Procedures or a Fairfax County Fire and Rescue approved site specific cleanup plan.

IV. Sweeping Equipment

- Equipment will conform to the current standards established by OSHA and IOSHA for noise and air pollution controls. These standards can be found at the following website: https://www.osha.gov/law-regs.html.
- 2. Each piece of equipment will be equipped with high-intensity flashing lights in accordance with Manual of Uniform Traffic Control Devices (State).
- 3. Sweepers can be vacuum regenerative, mechanical broom, or a combination of types.
- Equipment should be capable of sweeping and picking up foreign extraneous material.
 This includes, but is not limited to: sand, loose aggregates, leaves, debris, trash and other accumulated materials attached or bonded to the paved surface.

V. Equipment Preparation

- All sweeping equipment is to be thoroughly cleaned, serviced, and repaired according to manufacturer's guidelines to ensure proper functionality.
- Inspect sweeping equipment for leaks and contain immediately. Leaking equipment shall be repaired before continued use.
 - a. Upon completion of a site, the driver will conduct a final walk around of the vehicle to ensure there are no leaks as well as drive around the facility to ensure no leaks occurred. If at any time a leak is spotted the driver shall immediately notify their supervisor and apply absorbent to the area. The supervisor shall follow the spill response procedures that are included in the Spill Prevention and Response Procedures or a Fairfax County Fire and Rescue approved site specific cleanup plan.
 - b. All street sweeping equipment (County owned and contracted) will be washed in a wash bay or area where wash water drains to the sanitary sewer. Wash stations where wash water is contained for proper disposal may also be utilized. The currently available wash areas for County equipment are located at the I-95 Landfill Complex and I-66 Transfer Station.

VI. Sweeping Operations

- 1. Each responsible party shall maintain an inventory of their respective sweeping sites.
- A sweeping supervisor will be onsite during sweeping/cleaning operations. All workers
 must wear high visibility clothing and appropriate personal protective equipment,
 including but not limited to: eye protection, safety vest, safety shoes, hearing protection.
- The sweeping supervisor shall document the amount of debris, in cubic yards, collected at each site.
- Parking lots, streets and other paved surfaces shall be swept utilizing a sweeping/cleaning process to remove foreign matter from designated areas.
- Sweeping/cleaning shall be conducted in a manner to protect storm drain inlets and detention areas from debris. If materials are accidentally deposited into storm drainage structures, the responsible party shall remove the materials immediately.
- 6. Water shall be used to suppress dust at all times.
- Collected matter shall be disposed of at an approved dumping site. Any sweeper wastewater must be disposed of in the sanitary sewer.
- Sweeping/cleaning equipment will be operated in the direction of traffic only and will
 not encroach more than necessary into the travel lanes. Sweepers are not to exceed 20
 mph during sweeping operations.
- Citizens shall be notified of sweeping activities on any road segment greater than 2500' through the placement of temporary signs along the affected areas 48 hours in advance.
- 10. The sweeping supervisor shall ensure that, in the event of a spill, the Spill Prevention and Response Procedure or a Fairfax County Fire and Rescue approved site specific spill plan is followed and that the site's manager and Spill Coordinator are notified. In the absence of a manager or Spill Coordinator, the Supervisor must ensure that all required individuals and organizations are notified as described in thr Spill Prevention and Response Procedures. These include (but are not limited to) the Fairfax County Fire Marshal's Office. Failure to report a release of gas, oil, antifreeze, hydraulic fluids, paint, or other hazardous material to the Fairfax County Fire Marshall's Office is a criminal offence (Class 1 misdemeanor).

VII. Training Requirements

 All new County employees involved in sweeping operations must participate in mandatory, job-specific training, which may include some or all of the following: agency-specific sweeping plan training, an overview of this Parking Lot and Street Sweeping SOP, administrative processes, hands-on overview of vehicle and equipment operation and maintenance.

VIII. Contracts/Contractors

- 1. All contracted work is to follow guidelines set forth in this SOP, which is intended to prevent stormwater pollution.
- The Contract Manager and the Department of Procurement and Material Management ensure that the appropriate contracts are in place and also ensure all necessary documentation is in place to meet contractual obligations, water quality standards, and safety requirements.

IX. Record Keeping and Documentation

- 1. The Program Manager shall maintain a master list of swept locations (by address).
- The Program Manager shall keep records of the amount of debris, in cubic yards, collected by street sweeping by County watershed and HUC, annually. Store these records in
 - J:\STW\Divisions & Branches\MSMD\Branches & Sections\Contracting\Sweeping.
- Each agency shall maintain copies of training records and provide to the Program Manager upon request.
- Each agency, including the Department of Vehicle Services, shall maintain copies of manufacturer's recommendations for equipment calibration for all equipment it maintains.

Significant updates or changes to this SOP will be distributed to representatives from all applicable County agencies for approval. For any questions, please contact

John Burke, Ecologist III

Maintenance and Stormwater Management Division
10635 West Dr.
Fairfax, VA 22030
Office: 703.877.2879

Mobile: 202.308.8695 John.burke2@fairfaxcounty.gov Fairfax County 2023 MS4 Program Plan and Annual Report

Appendix P6

Roadways SOP's - Roadways and Parking Lots Construction



Department of Public Works and Environmental Services POLICIES AND PROCEDURES Memorandum No.: MSMD18-03

SUBJECT: Roadway and Parking Lot Construction and Maintenance

Effective: 3/27/2018

Revised: 6/18/2019

Approval: Che

I. Purpose

Asphalt, concrete, and pervious surfaces are provided and maintained by the County for vehicular and pedestrian access over County right-of-ways (ROW) and within County facilities. If not handled properly, pollutants associated with the construction and maintenance of these have the potential to negatively impact water quality. This Roadway and Parking Lot Construction and Maintenance standard operating procedure (SOP) has been designed to provide County personnel and contractors a set of standard procedures that must be followed to prevent negative impacts to surface waters. This SOP was developed to focus on specific activities related to roadway and parking lot construction and maintenance that are undertaken by County personnel and/or contractors on County property. This SOP shall be considered the primary pollution prevention guidance document for projects that are not being conducted under a formal stormwater pollution prevention plan (SWPPP) or similar pollution prevention plan required by a specific permit or regulation.

This SOP will satisfy the following MS4 permit section:

"IB2c: Roadways. Streets, roads, and parking lots maintained by the permittee shall continue to be operated and maintained in a manner to minimize discharge of pollutants, including those pollutants related to deicing or sanding activities.

- 1) No later than 12-months after the effective date of this state permit, the permittee shall develop and maintain an accurate list of permittee maintained roads, streets and parking lots that include the street name, the miles of roadway not treated by BMPs, and miles of roadway treated with BMPs
- 2) No later than 36-months after the effective date of this state permit, the permittee shall develop and implement written protocols for permittee maintained road, street, and parking lot maintenance, equipment maintenance and material storage designed to minimize pollutant discharge.
- 3) Materials utilized for deicing and sanding activities shall remain covered from precipitation until application.
- 4) The permittee shall not apply any deicing agent containing urea or other forms of nitrogen or phosphorous to parking lots, roadways, and sidewalks or other paved surfaces."

II. Responsible Parties

- Maintenance and Stormwater Management Division (MSMD) provides repairs and
 maintenance at 10635 West Drive, Central Maintenance Facility (CMF), and Dulles Materials
 Facility (DMF). MSMD also leads snow removal activities for most public facilities not
 managed by Fairfax County Public Schools, Solid Waste Management, or Fairfax County Park
 Authority.
- 2. Fairfax County Public Schools (FCPS) provides surface construction, repair and maintenance at all County school facilities. A list of these locations is maintained by FCPS.
- 3. Fairfax County Park Authority (FCPA) provides surface construction, repair and maintenance of parking lots, access roadways, and trails at County park facilities. A list of park facilities is maintained by FCPA.
- 4. Facilities Management Division (FMD) provides pavement marking, asphalt and concrete pavement repair and asphalt pavement construction overlay at various County facilities with the assistance of contractors.
- 5. *Solid Waste Management (SWM)* provides surface construction and repair at the County's Solid Waste facilities.
- 6. *Utilities Design and Construction Division (UDCD)* provides construction of roadway, sidewalk, trail, intersection improvement and traffic calming projects throughout the County.
- 7. Wastewater Management (WWM) provides surface construction, repair, and maintenance at County facilities and within VDOT ROWs with in-house support as well as assistance of contractors. A list of these locations is maintained by WWM at Noman Cole Plant and Freds Oak Facility, and includes the Noman Cole Treatment Plant Facility, Freds Oak Facility, Sanitary Sewer Pumping Stations/access roads and sewer repairs within VDOT right-of-ways.
- 8. Other departments/agencies that perform construction and maintenance activities at facilities they operate include *Department of Vehicle Services (DVS)*.
- 9. Parking lot and roadway construction, large repair projects, and surface painting operations at some facilities are outsourced to contractors, with the expectation that contracted services will be consistent with services provided by the County.

III. General Procedures

- 1. Ensure spill response material/equipment is readily available when work activity requires the use of paints, chemicals, or other material that could harm human health or the environment.
- 2. Provide for protection of storm drain inlets when working in close proximity and there is a potential for a discharge to a storm drain as the result of a spill or a precipitation event.
- 3. Ensure that material safety data sheets (MSDS) are available for all materials used during surface repair and maintenance activities. MSDS should be readily available and accessible to all County and contractor personnel handling chemicals or other potentially harmful materials.
- 4. To the extent possible, construction and maintenance activities should only be scheduled and conducted during dry weather. All possible precautions should be used to avoid conducting potential pollution generating construction and maintenance activities immediately before or during times when precipitation is likely.
- 5. During periods of construction and/or maintenance, the work area should be routinely inspected for signs of spills, leaks, trash accumulation, illicit discharges from the site, build up of sediment, or other conditions that may result in the discharge of pollutants from the site to the storm drainage system.

6. To the extent possible, broom sweep or vacuum all surfaces periodically to keep the work area clean and free from pollutants. Hosing down surfaces should be avoided unless the area is completely contained so that all drainage is directed to the sanitary sewer.

IV. Asphalt Surface Repair and Maintenance

- 1. Store mixed asphalt material under cover and protected from precipitation and extreme temperatures.
- 2. Reduce the amount of asphalt material stored onsite. When possible, purchase only the amount of material necessary to complete a project.
- 3. If bulk material storage is necessary, locate storage area outside of the drainage conveyances and away from storm drain inlets.
- 4. Minimize the amount of water used when conducting asphalt cutting, grinding, or milling. Water should only be used in amounts necessary to control dust or provide lubrication, and should never be used in amounts that would result in a flow that could discharge to the storm drainage system.
- 5. All sediment and debris resulting from cutting, grinding, milling, or other repair and maintenance should be contained, swept up, and disposed of properly. Refer to the *Street Sweeping SOP* for additional guidance as needed.
- 6. Promote use of only asphalt-based products for sealcoat or similar treatment applications where possible. The use of coal tar-based products should be discouraged at any County facility to the greatest extent possible.
- 7. Apply sealants or other liquid surface treatments with care, avoiding misapplication to a storm drain or other non-asphalt surface. When conditions require application adjacent to a storm drain inlet, consider the use of an impervious inlet cover to prevent unintended spray into the storm drain.

V. Surface Painting/Striping

- 1. When removing old paint, contain the removed paint to the extent possible and dispose as appropriate. If there is a potential to encounter lead-based paint, additional precautions not outlined in this SOP may be required.
- 2. When using high pressure water to remove old paint, protect nearby inlets to prevent the discharge of waste paint, sediment, or other pollutants into the storm drainage system. Use perimeter control around the work area to collect removed paint and dispose as appropriate.
- 3. When surface grinding or sand blasting to remove paint, sweep up paint debris immediately. If water is used for grinding, minimize the amount of water to prevent a discharge to the storm drainage system.
- 4. To the extent practicable, use thermoplastic markings instead of paint for all surface striping.
- 5. All paint should be stored inside and protected from precipitation.
- 6. To the extent practicable, handle paint in a contained area, under cover from precipitation. If secondary containment is not available, use temporary structural best management practices to protect storm drain inlets and prevent the discharge of paints in the event of a spill.
- 7. Apply paint at an appropriate rate to prevent excess paint from running off the site.
- 8. In the event of a spill, containment material should be deployed to contain the spill and prevent paint from entering the storm drain.
- 9. Dispose of all waste material in an appropriate manner. Excess latex and water based paint that is not able to be used elsewhere can be allowed to dry, under cover from precipitation, and disposed of as solid waste. Refer to product information for specific requirements for disposal.

Leftover oil based paints and solvents must be disposed of as hazardous waste according to federal and state environmental regulations; these materials may not be disposed of at the County's household hazardous waste facilities. For assistance in arranging hazardous waste disposal, call the County's Solid Waste Management Program.

10. Paint equipment should be washed after use in a designated wash area that is plumbed to a sanitary sewer, or approved containment structure.

VI. Concrete Surface Repair and Maintenance

- 1. Store dry concrete material inside, under cover from precipitation.
- 2. Minimize the amount of concrete material stored onsite. If possible, purchase only the amount of concrete material needed for a particular job.
- 3. Identify storm drain inlets located in the vicinity of the work site. Storm drain inlets should be protected with a barrier if the work is in close proximity to the inlets and there is a reasonable chance for material to discharge to the inlet as the result of a spill or precipitation event.
- 4. To control dust, "wet" cutting methods should be used when practicable. Minimize the amount of water used when conducting cutting to prevent a discharge to the storm drain system. Saw cut slurry should be contained and properly disposed. Using a vacuum to contain slurry in the saw cutting process is an effective way to ensure that pollutants are not allowed to enter storm drains or other stormwater infrastructure.
- 5. Remove demolished concrete or related debris and dispose in a landfill facility as appropriate. Dry cleanup methods (broom and shovel) should be used to manage concrete debris to the extent practicable.
- 6. A concrete washout should be clearly established and identified at any location where concrete is to be mixed or poured. The concrete washout should be constructed with an impervious material and in a manner that would prevent washout material from discharging to the storm system.
- 7. Excess material that cannot be used at another location or project can be discharged into the designated concrete washout facility, if adequate capacity exists, where it should be allowed to dry and then be disposed as construction waste.

VII. Low Impact Development (LID) Considerations

- 1. Prior to conducting any construction or maintenance work, locate and identify any LID within the project area (examples may include pervious or porous pavement, rain gardens, and vegetated islands). Contact MSMD for assistance in identifying these areas at County facilities.
- 2. Clearly delineate porous pavement, pervious pavers, and similar surfaces that are not easily distinguishable from traditional surfaces, to increase awareness of these surfaces.
- 3. Surface vacuuming should be performed on a routine basis and in the event of a spill of any material that may clog pore spaces. While sweeping may be effective, it can lead to clogging of pores with sediment and other granular material.
- 4. Do not locate staging areas, equipment, or material storage areas on top of porous pavement.
- 5. Take future maintenance requirements into consideration when constructing porous pavements. Porous surfaces should not be intermingled with traditional surfaces where separate maintenance practices are not physically possible.

VIII. Contractor Coordination

1. Provisions of this SOP should be incorporated into contracting agreements, primarily through the inclusion in contract technical specifications. Project specific requirements for the proper

- handling of roadway and parking lot construction and maintenance materials should be included in project work orders, when not clearly included in contract technical specifications.
- 2. Requirements of this SOP and any additional project specific requirements shall be discussed with contractors in project contract discussions, pre-construction meetings, or through other similar avenues to ensure that contractors are instructed on the details of this SOP.
- 3. To the extent possible, contractors should consider the use of asphaltic based sealants instead of coal-tar based sealants on County projects.

IX. Training Requirements

1. All employees engaged in roadway and parking lot construction and maintenance shall be trained in the proper use and handling of asphalt and concrete materials, paints, and other related materials and equipment. The training should include the technical aspects of the construction and maintenance activity as well as the pollution prevention measures included in this SOP.

X. VPDES Permitted Facilities

Stormwater discharges associated with industrial activity that are authorized by a Virginia Pollutant Discharge Elimination System (VPDES) Industrial Stormwater Permit are authorized to discharge through the MS4. Those County facilities that hold a VPDES Industrial Stormwater Permit shall follow the conditions established under that permit, including development and implementation of a Stormwater Pollution Prevention Plan (SWPPP). When possible, VPDES Industrial Stormwater Permit holders and Stormwater Planning Division shall review appropriate SOPs, Best Management Practices (BMPs) and guidelines for inclusion in the facility's SWPPP with final approval by the site's director.

Significant updates or changes to this SOP will be distributed to representatives from all applicable County agencies for approval. For any questions, please contact

John Burke, Ecologist III Stormwater Maintenance Division 10635 West Dr. Fairfax, VA 22030 Office: 703.877.2879

Mobile: 202.308.8695 John.burke2@fairfaxcounty.gov

Fairfax County 2023 MS4 Program Plan and Annual Report

Appendix P7

Roadways SOP's - Material Storage



Department of Public Works and Environmental Services POLICIES AND PROCEDURES Memorandum No.: MSMD18-07

SUBJECT: Outdoor Material Storage Procedure

Effective: 3/27/2018

Revised: 6/18/2019

Approval: Cla K

Purpose

This County-wide standard operating procedure (SOP) has been developed to establish consistent stormwater pollution prevention practices for the proper storage of raw materials that are stored outdoors, such as rock salt, aggregates, soil, asphalt material, and organic wastes, to prevent the pollution of stormwater runoff which can impact nearby waterbodies, contaminate soil, or leach into groundwater.

This SOP will satisfy the following MS4 permit section:

"IB2c: Roadways. Streets, roads, and parking lots maintained by the permittee shall continue to be operated and maintained in a manner to minimize discharge of pollutants, including those pollutants related to deicing or sanding activities.

- No later than 12-months after the effective date of this state permit, the permittee shall develop and maintain an accurate list of permittee maintained roads, streets and parking lots that include the street name, the miles of roadway not treated by BMPs, and miles of roadway treated with BMPs
- 2) No later than 36-months after the effective date of this state permit, the permittee shall develop and implement written protocols for permittee maintained road, street, and parking lot maintenance, equipment maintenance and material storage designed to minimize pollutant discharge.
- 3) Materials utilized for deicing and sanding activities shall remain covered from precipitation until application.
- 4) The permittee shall not apply any deicing agent containing urea or other forms of nitrogen or phosphorous to parking lots, roadways, and sidewalks or other paved surfaces."

II. Minimum Requirements:

Storage:

- 1. Store materials indoors or under cover.
- Salt and other deicers must be stored indoors or under a roof or cover and on an impervious surface. Deicer storage should be bermed, walled, or surrounded by secondary containment whenever possible.
- 3. Outside storage areas must be covered with a roof or waterproof covering.
 - After each use, ensure that the material is fully contained within roof or waterproof covering (e.g., sweep material back into bulk storage bay).

- Material storage areas (e.g., stock piles) must have a tarp or other cover on the top and all exposed sides when not in use.
- c. If stockpiles are too large to be covered or contained, erosion and sediment control measures must be places at the perimeter of the site and/or at any carch basins to prevent erosion of stockpiled materials.
- 4. If liquid materials are stored outdoors, the materials must be stored in clean, sturdy leak tight containers that are designed to be stored outside (e.g., drums).
 - Store liquid materials in secondary containment where possible, in secure areas and away from traffic.
 - b. Liquid waste materials must be stored in secondary containment.
 - Store containers in a location where they will not be accidentally damaged by equipment or vehicles.

Spill Response:

- 1. In the event of a spill refer to the Spill Prevention & Response Procedure.
 - a. Large spills of hazardous materials (including oil and gas) should be reported by calling 911 immediately!
- 2. Have spill cleanup materials readily available in a known and convenient location.

Signage Required:

Install and maintain markings on all stormwater inlets located on high priority municipal
facilities, as defined at Part I.F of Fairfax County's Municipal Separate Storm Sewer System
Permit (MS4), and on County properties with greater than 2-acres of impervious surface. Storm
drain markings should indicate that the marked inlet discharges to the storm network or surface
water.

Employee Training:

- 1. Train employees on proper storage practices for each type of material stored at the facility.
- 2. Train employees and contractors on proper spill containment and cleanup procedures.
- 3. Conduct "refresher" courses on biennial basis as required by the County's MS4 permit.

III. Routine Maintenance:

- Keep storage area clean and dry.
 - a. Inspect storage areas for cleanliness, sweep, and remove debris or trash.
- 2. Ensure stockpiles have proper coverage and material/debris is not eroding.
- Repair and replace perimeter controls, containment structures, and covers as needed to keep them properly functioning.
- Clean up leaks or drips from the ground surface using dry cleanup methods such as the use of absorbents.
- Maintain temporary-type Best Management Practices (BMPs) such as silt fences, straw "wattles," check dams, etc. Remove built-up debris or sediment as necessary.
 - a. Replace defunct or damaged materials.

IV. VPDES Permitted Facilities

Stormwater discharges associated with industrial activity that are authorized by a Virginia Pollutant Discharge Elimination System (VPDES) Industrial Stormwater Permit are authorized to discharge through the MS4. Those County facilities that hold a VPDES Industrial Stormwater Permit shall follow the conditions established under that permit, including development and implementation of a

Stormwater Pollution Prevention Plan (SWPPP). When possible, VPDES Industrial Stormwater Permit holders and the Stormwater Planning Division shall review appropriate SOPs, BMPs, and guidelines for inclusion in the facility's SWPPP with final approval by the site's director.

Significant updates or changes to this SOP will be distributed to representatives from all applicable County agencies for approval. For any questions, please contact

John Burke, Ecologist III Stormwater Maintenance Division 10635 West Dr. Fairfax, VA 22030 Office: 703.877.2879 Mobile: 202.308.8695

John.burke2@fairfaxcounty.gov

DPWES POLICIES AND PROCEDURES
MSMD18-07: Outdoor Material Storage Procedure

Fairfax County 2023 MS4 Program Plan and Annual Report

Appendix P8

Roadways SOP's - Vehicle Maintenance

SUBJECT: Vehicle and Equipment Repair and Maintenance Procedure

Revised: 6/18/2019 Effective: 3/27/2018

Approval: Che

Memorandum No.: MSMD-19-17

I. **Purpose**

These standard operating procedures (SOP) have been developed to establish consistent stormwater pollution prevention practices for use during vehicle/equipment repair and maintenance in order to reduce pollutants such as solvents, antifreeze, brake fluid, battery acid, motor oil, fuel, or grease from entering the storm sewer system and negatively impacting water quality.

This SOP will satisfy the following MS4 permit section:

"IB2c: Roadways. Streets, roads, and parking lots maintained by the permittee shall continue to be operated and maintained in a manner to minimize discharge of pollutants, including those pollutants related to deicing or sanding activities.

- 1) No later than 12-months after the effective date of this state permit, the permittee shall develop and maintain an accurate list of permittee maintained roads, streets and parking lots that include the street name, the miles of roadway not treated by BMPs, and miles of roadway treated with BMPs
- 2) No later than 36-months after the effective date of this state permit, the permittee shall develop and implement written protocols for permittee maintained road, street, and parking lot maintenance, equipment maintenance and material storage designed to minimize pollutant discharge.
- 3) Materials utilized for deicing and sanding activities shall remain covered from precipitation until application.
- 4) The permittee shall not apply any deicing agent containing urea or other forms of nitrogen or phosphorous to parking lots, roadways, and sidewalks or other paved surfaces."

II. **Minimum Requirements**

- 1. Designate a parking area for vehicle/equipment awaiting maintenance or repair.
 - Attempt to perform maintenance/repair or store vehicle/equipment awaiting maintenance or repair indoors or on an impervious surface.
 - If activities must be performed outside: b.
 - Locate on an impervious surface (i.e., pavement) and away from stormwater conveyances (i.e., swales, drain inlets, etc.) and surface waters to ensure leaks or spills will not be discharged.
 - Have absorbent pads and drip pans accessible to capture leaks and spills during ii. maintenance activities.

- iii. Immediately drain the source of the leak, using a drip pan, bucket, drop cloth, or absorbent materials.
- 2. Empty contents of container into proper waste or recycling container.
 - a. Do not leave collected materials in container to be spilled or kicked over.
- 3. Inspect vehicle/equipment for leaks.
 - a. Use drip pans or absorbent material to capture leaking fluids.
- 4. Clean up any spilled fluids immediately.
 - a. Use dry clean-up methods only, if possible. Never use water to clean up a spill.
- 5. Keep waste oil, antifreeze, and other fluids properly covered and contained in tight fitting labelled containers.
- 6. All hazardous wastes must be labeled and stored according to hazardous waste regulations.
- 7. Never discharge hazardous waste to the storm or sanitary sewer systems.
- 8. Active Fleet/Equipment
 - a. Use drip pans or absorbent material to capture leaking fluids.
 - b. Clean up any spilled fluids immediately.
 - c. Individual vehicles/equipment must be consistently stored or parked in the same area to allow for consistent controls.
 - d. Properly dispose of all waste oil, antifreeze, and other fluids.
 - e. Keep different types of fluid separate and recycle whenever possible.
 - f. Equipment must never be stored within the drip line of trees or adjacent to a storm drain, stormwater conveyance, or natural waterway.
- 9. Surplus Fleet/Equipment
 - a. Inventory all surplus vehicle/equipment.
 - b. Drain all fluids from surplus vehicle/equipment to prevent drips and leaks, prior to storage.
 - c. Minimize contact with rain by keeping metals/equipment stored inside to the maximum extent possible.
 - d. Do not store surplus equipment for extended periods of time (i.e., more than 180 days) or allow for an excessive amount of equipment to build up prior to removal/disposal.
 - i. If an extended period of time is expected or exceeded, disassemble useable motors and parts and place in appropriate indoor storage locations. Remaining machinery must be disposed of as scrap.

Spill Response:

- 1. In the event of a spill refer to the Spill Prevention & Response Procedure.
 - a. Large spills of hazardous materials (including oil and gas) should be reported by calling 911 immediately!
- 2. Have spill cleanup materials readily available in a known and convenient location.

Signage Required:

- 1. Install and maintain markings on all stormwater inlets located on high priority municipal facilities, as defined at Part I.F of Fairfax County's Municipal Separate Storm Sewer System Permit (MS4), and on County properties with greater than 2-acres of impervious surface. Storm drain markings should indicate that the marked inlet discharges to the storm network or surface water.
- 2. Mark the area clearly as a storage area.
- 3. Designate a special area to drain oil, coolant, or other fluids from surplus equipment.
- 4. Littering is prohibited.

5. Drain markers must also serve as a reminder to employees to wash vehicle/equipment only in designated areas.

Employee Training:

- 1. Train employees and contractors on proper cleaning of pervious areas and equipment operation.
- 2. Train employees on proper preventative practices for vehicle/equipment storage.
- 3. Train employees on the proper disposal of fluids and waste material from both surplus and operated vehicle/equipment.
- 4. Train employees and contractors on proper spill containment and cleanup procedures.
- 5. Conduct "refresher" courses on biennial basis as required by the County's MS4 permit.

III. Routine Maintenance

- 1. Sweep the maintenance area routinely.
 - a. Wipe up spills with rags and other absorbent materials.
 - b. Use dry clean-up methods only.
 - c. Do not hose down the area to a storm drain.
- 2. Clean up leaks or drips from the ground surface using dry cleanup methods such as the use of absorbents.
- 3. Repair damaged hoses and leaky gaskets immediately.
- 4. Collect leaking or dripping fluids in drip pans.
 - a. Empty drip pans regularly.
 - b. Keep different types of fluid separate and recycle whenever possible.
- 5. Keep designated maintenance area and equipment clean.
 - a. Do not allow oil and grease to build up over time.
- 6. Keep an accurate maintenance log and inventory to evaluate materials use.
- 7. Only wash parts in a designated area (e.g., parts washer) and verify that no wash water is discharged during the process.
 - a. Clean parts without using solvents whenever possible.

IV. Good Housekeeping Checklist

- 1. Inspect parking facilities and stormwater conveyance systems monthly.
- 2. Inspect incoming vehicle/equipment for leaks upon arrival.
- 3. Inspect stored vehicle/equipment for damaged hoses and leaky gaskets in accordance with preventive maintenance program and repair or replace immediately.
- 4. Inspect the ground surface under and around active fleet weekly for signs of leaks and drips.
- 5. Repair or replace immediately.
- 6. Inspect the ground surface under and around surplus vehicles/equipment monthly for signs of leaks and drips.
- 7. Inspect spill equipment weekly.

V. VPDES Permitted Sites

Those facilities covered under a VADEQ VPDES permit and which conduct regular vehicle maintenance are subject to additional requirements for inspections, documentation, etc. Individuals operating out of facilities meeting this description should consult the Storm Water Pollution Prevention Plan (SWPPP) for their facility

and follow all included requirements. As of this signing, the VPDES permitted vehicle maintenance facilities are:

- Newington Maintenance Facility (Permit#: VAR051771)
- West Ox Maintenance Facility (Permit #: VAR051773)
- Jermantown Maintenance Facility (Permit #: VAR051770), and
- Alban Maintenance Facility (Permit #: VAR051772).

Significant updates or changes to this SOP will be distributed to representatives from all applicable County agencies for approval. For any questions, please contact

John Burke, Ecologist III Stormwater Maintenance Division 10635 West Dr. Fairfax, VA 22030 Office: 703.877.2879 Mobile: 202.308.8695

John.burke2@fairfaxcounty.gov

Fairfax County 2023 MS4 Program Plan and Annual Report

Appendix P9

Standard Operating Procedures for Industrial and High Risk Runoff (IHRR) Program MS4 Point of Connection and Facility Inspections



Department of Public Works and Environmental Services POLICIES AND PROCEDURES Memorandum No.: SWPD14-01

SUBJECT: Standard Operating Procedures for Industrial and High-Risk Runoff (IHRR)
Program MS4 Point-of-Connection and Facility Inspections

Effective: 2/2/2015

Revised: 5/24/2022

Approval

Purpose

To establish the guidelines by which Stormwater Planning Division (SWPD) Stormwater Pollution Inspections Section (SPI) inspects industrial and high-risk runoff (IHRR) facility outfalls at the point(s) of connection to the Fairfax County municipal separate storm sewer system (MS4).

II. Standard Operating Procedures for Industrial and High-Risk Runoff (IHRR) Program MS4 Point-of-Connection and Facility Inspections

A. Introduction

Section I.B.2.g of Fairfax County's MS4 permit requires the County to "implement a program to identify and control pollutants in storm water discharges to the MS4 from IHRR facilities (municipal landfills; other treatment, storage, or disposal facilities; facilities that are subject to EPCRA Title III, Section 313) and any other industrial or commercial discharges the permittee determines may contribute a significant pollutant loading to the MS4."

Chapter 124 of the Code of Fairfax County, Virginia ("Stormwater Management Ordinance"), Section 124-9-4 requires the Director of the Department of Public Works and Environmental Services to develop a program for routine inspection of industrial and commercial properties that present a high risk of discharging non-stormwater substances that may result in a significant pollutant load entering the County MS4.

These inspection guidelines are intended for the SPI code specialists and ecologists tasked with conducting IHRR inspections.

1. Facilities

The guidelines in this procedural memorandum cover inspections at facilities identified by Fairfax County as IHRR facilities. This means any inspection required under Section I.B.2.g of the County's MS4 permit, including (1) outfalls of facilities with Virginia Pollutant Discharge Elimination System (VPDES) industrial stormwater permits at the point of connection to the County MS4 (I.B.2.g.2), (2) any non-VPDES permitted industrial facility from which the permittee has evidence that a significant pollutant load is entering the County MS4 system (I.B.2.g.4), and (3) any industrial and/or commercial stormwater dischargers not regulated under the Virginia State Water Control Law that it determines may be contributing a significant pollutant loading to the County MS4 (I.B.2.g.6).

To identify such facilities, the County developed the following definitions as guidance:

- High-Risk Facility any commercial or industrial facility that has caused a discharge that
 has contributed a significant pollutant loading to the MS4 on a recurring basis; or any
 discharger identified in accordance with Section I.B.2.g.6 of the MS4 permit.
- Industrial Facility (as identified within the permit) a municipal landfill; other treatment, storage, or disposal facility for municipal waste; a hazardous waste treatment, storage, disposal and recovery facility; a facility that is subject to EPCRA Title III, Section 313; a VPDES industrial stormwater permitted facility; and any other facility with a "storm water

discharge associated with industrial activity," as the term is defined in 40 CFR 122.26(b)(14), to the MS4.

- Recurring Basis a discharge that has occurred at least three times in a five-year period.
- Significant Pollutant Load a discharge that contributes pollutants sufficient to cause or
 exacerbate the deterioration of receiving water quality or aquatic life. [Examples are
 provided in II.A.2 below.]

2. Evidence of Significant Pollutant Loads

The County will apply the following definitions as guidance:

- Evidence something that tends to prove or disprove the existence of an alleged fact.
 - Examples of evidence of stormwater pollution may include but are not limited to: the
 presence of pollutants in flow samples that exceed water quality screening thresholds,
 color, odor, clarity, floating solids, settled solids, suspended solids, foam, oil sheen,
 grease, deposits and stains, abnormal vegetative growth, and outfall damage such as
 cracking or corrosion.
- Violation any unauthorized discharge into the County's MS4. These violations may include, but are not limited to:
 - · discharges referenced in the Stormwater Management Ordinance
 - discharges not authorized by the County's MS4 Permit
 - discharges in exceedance of the State of Virginia Water Quality Standards
 - discharges in exceedance of VPDES effluent limitations
 - Examples of unauthorized discharges include, but are not limited to:
 - Chlorinated water (non-potable)
 - Improper disposal of grass clipping, leaf litter and pet wastes
 - Non-permitted commercial vehicle and equipment washing
 - Non-permitted cooling tower discharges
 - Process water (such as stone cutting wastes, plating bath wastewater, etc.)
 - Restaurant wastes such as cooking oil/grease or floor washing water
 - Vehicle motor oil, including water from service bay cleanings
 - Sanitary waste

In many instances, visual cues and/or odors are enough evidence of illicit discharges, so Stormwater inspectors may begin tracking evidence to a pollutant source or request that a discharge be stopped without sampling flow. If flow is present at the point of connection to the County MS4 but the source is not evident based on visual cues or odors, inspectors may collect and screen samples for the indicators of potential non-stormwater discharges most appropriate for the type of facility being inspected. The suite of indicators selected by Fairfax County are similar to those recognized nationally by many other stormwater programs and entities such as EPA and the Center for Watershed Protection. Additional details about the screening procedures are described in the Screening Procedures for Illicit Discharges, Procedural Memorandum SWPD14-04.

Generally, inspectors will try to track evidence to a source or require responsible parties to identify the source of pollutants. Under certain scenarios, inspectors may be restricted from tracking (e.g., at restricted private property or a VPDES-permitted facility under the jurisdiction of Department of Environmental Quality (DEQ)).

The County's MS4 permit states that "the permittee shall coordinate with [DEQ] to report any non-VPDES permitted industrial facility from which the permittee has evidence that a significant

pollutant load is entering the MS4 system." Evidence of significant pollutant loads are reported to DEQ in accordance with sections II.D.10 and II.G of this memorandum.

3. Inspection Prioritization

Historically, Stormwater inspectors divided and prioritized IHRR inspection efforts geographically according to County magisterial districts. The inspection program will continue to consider magisterial districts for the purpose of balancing inspector workloads. Moving forward, inspection prioritization will be based on the types of industrial activity, as determined by Standard Industrial Classification (SIC) codes, that are considered at higher risk than others of discharging pollutants and industrial activities that are identified in Total Maximum Daily Load (TMDL) action planning.

The County has implemented a modified prioritization scheme for the second inspection cycle (commenced in FY 2020) that considers IHRR facilities in this order:

- Priority 0 A grouping of facilities that will not be inspected in association with the IHRR inspection program, including:
 - PCB DEQ 2016 (PCBO-16) A facility with a SIC code recommended for further study in the research paper, "The Relationship between Polychlorinated Biphenyls (PCBs), VPDES Wastewater/Stormwater Facilities, Stormwater Industrial General Permitted Facilities (ISWGPs), and the Standard Industrial Classification System (SIC)" (VDEQ, 2016).
 - Zoning Facility is located in an area of the County that is not zoned for industrial or commercial purposes.
 - Not IHRR The facility has been visited and/or inspected and determined not to meet the criteria of IHRR based on the inspector's best professional judgement (e.g., only indoor activities, large commercial buildings with the business on above ground floors, etc.)
 - IHRR in county out of MS4 area The facility meets IHRR criteria but is not withing the County MS4 service area (i.e., no stormwater infrastructure).
 - Duplicate record The facility is already on the IHRR list
 - Not found at this address The facility on the IHRR list has moved, closed, or disbanded.
 - Other MS4 jurisdiction The facility meets IHRR criteria but is with another jurisdiction within the County (e.g., Town of Herndon, Town of Vienna, City of Falls Church, Town of Clifton, City of Alexandria)
- Priority 1—Targeted industrial activities including the following:
 - Major Automotive A grouping of industries at higher risk of discharging pollutants as identified by Fairfax County based on MS4 permit language and best professional judgement.
 - High Risk (HR) A grouping of industries at higher risk of discharging pollutants as identified by Fairfax County based on best professional judgement.
 - O PCB DEQ 2009 (PCBO-09) A facility with primary or secondary SIC codes that are subject to the monitoring guidance, "TMDL Guidance Memo No. 09-2001. Guidance for monitoring of point sources for TMDL development using low-level PCB method 1668" (DEQ, 2009) because, by DEQ's reasoning, specific types of

industrial or commercial operations are more likely than others to have a discharge that includes PCBs.

- Priority 2—After assigning priority 1 facilities, all remaining facilities will be assigned priority 2 including the following industrial and/or commercial categories:
 - EPCRA Sec 313 (313-C) A facility with industrial classification codes covered by EPCRA Section 313 for reporting under Toxics Release Inventory program.
 - EPCRA Sec 313 (313-R) A facility with industrial classification codes covered by EPCRA Section 313 that reported a release within the past three years.
 - Industrial Stormwater GP (IS) A facility with SIC codes for industrial activities covered by the VPDES industrial stormwater (IS) general permit.
 - Study (ST) A grouping of industries identified by Fairfax County for further study based best professional judgement (inspection results).
 - Windshield (WS) Facilities observed to conduct IHRR operations that were not in the Data Axle database SIC Code search.
 - VPDES Facilities registered with VADEQ VDPES permit.

The prioritization ranking will be reflected on the County's industrial discharger list (in the Priority field).

This prioritization is intended to be applied broadly, but not force inspectors to schedule individual IHRR inspections in a specific order. Inspectors will give priority to inspecting Priority 1 facilities but may couple those inspections with Priority 2 inspections, when reasonable for efficiency. Within the broader prioritization framework, inspectors should have flexibility. The program may adjust inspection priority over time based on historical discharges, local water quality impairments, industrial category, or other methods such as results of previous inspections, DMR review, known spills, complaints, or findings from other County programs such as dry or wet weather screening.

At a minimum, the County will inspect VPDES industrial stormwater permitted outfalls connected to its MS4 once every five years consistent with the MS4 permit requirement.

4. Organization of this Memorandum

Major sections of this memorandum describe the three main phases of an inspection, namely preinspection, inspection (MS4 point of connection and facility) and post-inspection. A flowchart of the inspection process is provided Figure 1. This memorandum also describes referrals to DEQ and basic safety precautions.

B. Personal Safety Prerequisites

- Confined space awareness training, including refreshers, is required at the frequency specified by the division director to participate in IHRR point-of-connection and facility inspections. During an actual inspection, inspectors should not break the plane of a confined space with any part of their body at any time as per the SWPD Confined Space Policy (contained within Appendix A).
- Personal protective equipment (PPE) must be worn as appropriate during inspections, which
 must include steel toed boots and safety vest and may include hard hats, safety glasses,
 gloves, and waterproof clothing (waders), breathing face masks, as needed. All vehicles
 must be equipped with a first aid kit.

- 3. Inspectors should copy their supervisor and branch chief on email correspondence when they send lists of facilities to division administrative staff for letter preparation. On the day of inspection, inspectors should notify their supervisor or acting supervisor and administrative staff by email when they are going into the field, when they return. Inspectors should have informed their supervisor of how to reach them in case of emergency generally
- 4. If there is any indication before dispatch or upon arriving at the site that hazardous material may be present, contact the Fire Marshal's Office (FMO) immediately to determine if hazardous material is present. Do not proceed with the investigation until the FMO has verified that any hazardous material the FMO screens for is not present.

C. Pre-inspection Activities

- Scheduling a Facility for Inspection
 - a. Begin by selecting facilities from the IHRR facility database in accordance with the inspection prioritization. The selected facilities may be added to a list for mail merge. Note: Separate letter templates were created for VPDES-permitted and non-permitted facilities.
 - b. Check the registration statement for VPDES permitted facilities to determine the location(s) of the permitted outfall(s). Only the permitted outfall(s) connected to the County MS4 will be inspected; permitted direct discharges will not be inspected.
 - c. Send the "Stormwater Inspection Letter" (Appendix B) to the selected IHRR facilities.
 - d. Optional: Attempt to email or call the facility owners or designated facility representatives to confirm the point-of-connection inspection one week prior to the inspection date. Request an escort if private property access will be needed.
 - e. If the facility is a County facility, also notify the MS4 County Facilities Program Coordinator because County facilities have additional requirements under the MS4 permit. An MS4 County Facilities team member may request to be onsite during the inspection.

2. Preparing for an Inspection

- Optional: Prepare a facility map using the template created by the GIS analyst (Appendix C) for printed maps.
- Review and evaluate all available facility information including any previous stormwater inspection reports.
- c. Where applicable, review VPDES permits, including parameter-specific effluent limitations, and discharge monitoring reports (DMRs) from the past two years, along with any violations or complaints.

Figure

::

IHRR

Program Inspection Process

Give notice Request discharge be stopped.2 START of inspection Report hazardous discharge to Follow up through Document FMO3. Refer to DEQ and other resolution resolution agencies as appropriate.4 Offer P2 packet and inspect point of connection1 **Issue Corrective Action** В Notice and/or refer to other agencies as appropriate. No evidence Evidence of of pollutant pollutant Hazardous loading loading discharge requiring Conduct immediate Discharge not Discharge elimination, or follow-up addressed addressed **VPDES** inspection Request consent to search property for source. If access is denied, obtain **Discuss BMP** Discharge not warrant and return later. Inspect options and requiring facility immediate timeframe grounds elimination for response

Tour grounds

with escort

Potential for pollutant

discharge is observed

Enter voluntary

BMP dialog and

document

IHRR Inspection Program

Notes

Offer to tour

grounds

Consent is

not given

1 The point of connection is where the facility's discharge enters Fairfax County's MS4.

Leave facility

and document

Consent is

given

2 SWPD may initiate enforcement of non-VPDES facilities. This could include issuance of a Corrective Action Notice. It could also include coordination with the County Attorney's Office.

3 In all emergency situations involving discharge of hazardous materials, call 911 immediately.

No problems

observed on site

4 Any facility with a VPDES permit shall be reported to DEQ when evidence of significant pollutant loading to state waters is found. Notify the MS4 County Facilities Coordinator of significant pollutant loading involving any county facility.

- d. Gather necessary inspection equipment and ensure that it is in the vehicle and in working order. Equipment includes:
 - i. Personal protective equipment (e.g., hard hat, safety vest, steel-toe boots)
 - ii. Inspector screening kits (with calibrated meters)
 - iii. Sample tote bag including collection tools and bottles
 - iv. Manhole hook
 - v. Camera with charged batteries (optional)
 - vi Phone
 - vii. Mobile computing equipment
 - viii. First aid kit
 - ix. Hazardous waste containers

D. MS4 Point-of-Connection Inspection

An overview flowchart of the entire inspection process is provided in Figure 1. It is required that IHRR inspections begin at the point of connection to Fairfax County's MS4.

- 1. Ensure that all steps in Section II.C are complete prior to starting an inspection.
- 2. Inspections may be conducted under dry or wet weather conditions. On the day of the inspection, check National Weather Service (NWS) or other weather website to determine if conditions are dry weather or wet weather. Dry weather conditions are met whenever there is < 0.1 inches of rain within 48 hours.
- 3. Upon arrival, inform the facility contact that you are present onsite. (Refer to Confidential Memorandum 121776 for procedures for conducting investigations on private property.)
- Provide either a complete pollution prevention (P2) packet, or industry-appropriate insert(s)
 from the packet. If the facility was identified by a SIC code associated with PCBs, provide
 educational material.
- 5. Start the site inspection in the IHRR mobile application.
- 6. Locate the point(s) of connection identified in the IHRR mobile application.
 - a. If the point of connection is not accessible, go to the next stormwater manhole located upstream in the storm drainage system.
 - Staff may remove storm drain manhole covers and use powered devices to collect water samples, if present.
 - Complete a Structure Inspection in the IHRR mobile application for each structure inspected.
- 7. If there is flow present, sample and characterize the flow as described in the Screening Procedures for Illicit Discharges, Procedural Memorandum SWPD14-04. [Note: Visual evidence of an illicit discharge can be used to request source identification.] Record analytical results in the Structure Inspection IHRR mobile application. (Samples can be collected and screened under wet weather conditions.)
- 8. Normally, water quality screening parameters are to be tested in the field. Handle any water samples that require laboratory analysis as follows:

- a. Call the Noman M. Cole Jr. Pollution Control Plan for instructions on how to collect samples for analysis of unique parameters and to inform them samples will be delivered.
- b. Upon delivery to the laboratory, complete appropriate chain of custody forms. If necessary, record deviations from the standard procedures on the chain of custody forms. (Some examples of deviations include using a nonstandard container to collect the sample, not being able to place on ice a sample that needs refrigeration, going beyond the ideal holding time, etc.)
- c. Indicate in the IHRR mobile application (Structure Inspection portion) the name of the laboratory where samples will be analyzed.
- 9. For VPDES-permitted facilities, inspect only the permitted outfalls connected to the County MS4 for evidence of significant pollutant loading. ¹ If a pollutant and/or pollutant source can be readily identified visually or by odor, it is not necessary to collect a flow sample for analysis. If there is flow at the point of connection to the County MS4 and the source cannot be readily identified through visual inspection or by odor, a sample may be collected for screening. Notify DEQ following the procedures in Section II.G if significant pollutant loads are found.
- 10. Collect photographs. Examples of items to photograph are stormwater infrastructure, visible evidence of pollutants and possible pollutant sources at the site. If necessary, photograph stormwater features in such a way that they can be located again for reinspection. Note: Photos are associated with the facility or individual structures in the IHRR mobile application.
 - a. When possible, photograph unique landmarks such as building fronts and signage that will help to identify the location.
 - b. Use date stamped photography, when possible. If the photo is too large to upload to the mobile application, ensure that the photograph has proper date and time stamps in the file details during the QC check.
- 11. If no evidence of significant pollutant loading is found, the required IHRR inspection is complete.
 - a. Hit send (large arrow button) in the IHRR mobile application to save all information related to the point-of-connection inspection from the application to the GIS portal.
 - b. Inform the facility representative on site of any preliminary findings.
 - Offer to tour a non-VPDES permitted facility for a voluntary educational site evaluation. Explain the voluntary site evaluation process.
 - i. If the facility declines the voluntary site evaluation, note this in the "Permission Given" field in the IHRR mobile application and end the facility visit.
 - ii. If the facility gives permission for the voluntary site evaluation:
 - In the site inspection portion of the IHRR inspection mobile application check "Yes" next to *Permission Given* to indicate that the evaluation is voluntary and not a required site inspection to identify the source of a significant pollutant load.

¹ Do not inspect outfalls with direct discharges to state waters. Permitted direct discharges to state waters are under the regulatory authority of DEQ.

2. While educating the facility contact(s) about the elements included in the voluntary site evaluation, assess outdoor activities that could potentially contribute pollutants to the County's MS4. Discuss best management practices to help prevent or address pollutant discharges from the site.

12. If evidence of significant pollutant loading is found:

- a. Inform the facility representative of the finding of illicit discharge of a significant pollutant load at the point of connection.
- b. If the pollutant is suspected to be petroleum or hazardous, contact the FMO immediately to coordinate further response.
- c. If the facility is VPDES permitted from DEQ, refer the facility to DEQ following the procedures in Section II.G. [Note: The facility contact may request assistance with identifying the source. The inspector(s) onsite may offer limited assistance to permitted facilities and facilities regulated by DEQ. The permittee or owner/operator of the facility is ultimately responsible for finding and eliminating the source of the significant pollutant load.]
- d. Promptly notify the MS4 County Facilities Program Coordinator when evidence of significant pollutant loading is found at a County facility.
- e. If neither 11.b nor 11.c above is met, continue with the facility inspection procedures in Section II.E below for non-VPDES, and non-hazardous dischargers.

E. Identification of Pollutant Sources

- 1. Introduce, or reintroduce, yourself to the facility representative.
 - a. For non-VPDES, and non-hazardous dischargers, request entry to the site for purposes of identifying the pollutant source. [If the facility representative(s) refuse to permit entry for the site inspection (or later refuse to continue the inspection), suspend the inspection and leave the property. Contact the County Attorney's Office immediately for assistance with obtaining an administrative warrant. Return to the property to resume the facility inspection only after obtaining the necessary legal documents.]
 - b. Explain the site inspection process.
 - c. Ask for a brief overview of the facility operations and determine what, if any, personal protective equipment (PPE) will be needed while onsite.
- 2. Once onsite, follow the procedures described in the Screening Procedures for Illicit Discharges (Procedural Memorandum SWPD14-04), as appropriate, to trace the pollutant through the stormwater infrastructure to its source. Document and photograph, where possible, in the Structure Inspection of the IHRR mobile application each stormwater feature that is checked for evidence of significant pollutant loading. In some instances, the source of the pollutant(s) may be immediately obvious. Use of best professional judgment is allowed in identifying the pollutant source, provided that the inspector documents the reasons for deviating from the formal source tracking procedure.
- 3. While onsite, conduct the facility inspection and complete the Site Inspection in the IHRR mobile application. It may be helpful to start by walking the perimeter of the site to observe storm drainage infrastructure and sheet flow drainage areas.

- 4. If the pollutant source(s) are identified at the time of inspection, inform the facility representative of the findings and the actions the facility representatives are required to take. Inspectors may request immediate discontinuation of the discharge.
- Issue Corrective Action Notices and Notices of Violation as appropriate. Refer to the separate enforcement plan, Procedural Memorandum SWPD14-03, for more details.
- 6. Inform the facility representative of any referrals that will be made to other responsible local or state agencies.
- 7. Contact all appropriate local or state agencies where immediate action is required.
 - a. Call the Fairfax County FMO immediately to report releases of hazardous materials or other chemicals that pose an imminent threat to the environment.
 - b. Also notify DEQ immediately when the discharge of hazardous materials or a significant pollutant load enters or has the potential to enter state waters and/or if there is a significant ecological impact such as a fish kill.
 - c. For non-hazardous, non-emergency issues that may involve other agencies, refer to the latest Stormwater "Who to Call" List for the appropriate contact(s).

Note that inspections of facilities for which the Stormwater inspector has obtained evidence of significant pollutant loading may be carried out in conjunction with other permittee programs. The facility and appropriate agencies will be informed according to steps 6 and 7 above.

F. Requests for Inspection Reports

Inspection reports are subject to Freedom of Information Act (FOIA) requests, meaning anyone who requests a copy of a report is entitled to receive it. Entities that have been inspected (and others) have rights to obtain the documents under FOIA. FOIA requests may be verbal or written. The requester does not have to indicate that the request is a FOIA; a request for any County document is a FOIA automatically. With the assistance of a DPWES public information officer (PIO), requests should be appropriately documented as FOIA requests. FOIA law requires a response within five business days. If that is not possible, the DPWES PIO will ask for an extension of seven business days.

A caveat: Inspectors may offer a copy of an inspection report to the inspected entities without a request. Inspection reports provided in this way do not need to be tracked as FOIA requests.

Generally, fulfillment of FOIA requests will follow these steps:

- 1. A customer/person requests a copy of the inspection report.
- The receiving inspector acknowledges the request and asks the requester to follow up with a request in writing (e.g., by email, handwritten note, or using the FOIA form). This will help to clarify what the requester is asking for and provide supporting documentation as the request is being fulfilled.
 - a. Provide the requester with a hard copy of the FOIA form (Appendix E). This is the preferred written document. Following guidance provided by the DPWES PIO, point out to the requester which items are necessary to fill in. Inform the requester that the form may be returned by mail, email, or in person.
 - Alternatively, the requester may send an email, write a letter containing the request, or telephone the inspector.

- c. Keep in mind that that FOIA request begins when the requester asks for documents. The requester might not follow up with a written request and <u>is not required</u> to fill out the form to receive the document; the request must be fulfilled unless the request was not clear.
- 3. Immediately inform the DPWES PIO of any verbal requests for inspection documents.
- 4. Forward any FOIA forms or other written requests to the DPWES PIO.
- 5. Provide the requested documents to the DPWES PIO.
- The DPWES PIO will respond to the FOIA request and document fulfillment of the request and keep the FOIA tracker updated.

G. Post-inspection Activities

- 1. Perform quality control check in the IHRR desktop application. Photograph or scan any hard copy documents and save them to the corresponding facility folder on the network.
- 2. Inform relevant Fairfax County agencies of significant pollutant discharges that require responses from multiple Fairfax County agencies and enhanced coordination.
- 3. Note in the MS4 commenting application if it is unclear whether an outfall is an MS4 outfall and/or it is unclear whether a facility is within the MS4 service area. Inform the Stormwater GIS Section of any stormwater features that were missing or not properly located on the map for further investigation.
- 4. Where corrective action is needed and SPI has the lead enforcement responsibility, prepare the Corrective Action Notice or Notice of Violation according to the SWPD's enforcement guidelines, Procedural Memorandum SWPD14-03. When a discharge is referred to another Fairfax County agency, follow-up with that agency within 30 days for an update on the compliance status. Document the contact in the IHRR desktop application. Note when and how the discharge was addressed once compliance is achieved.
- 5. Schedule and conduct follow up site inspections as needed.

H. Referral to DEQ for Further Action

- 1. The MS4 permit requires that the County refer the following facilities to DEQ for compliance review under the Virginia State Water Control Law:
 - Facilities and operations having non-stormwater discharges that do not have coverage under an existing VPDES permit.
 - b. Facilities and operations identified under 40 CFR §122.26(b)(14) with manufacturing, processing, or raw materials storage outside that do not have coverage under an existing VPDES industrial stormwater permit.
 - Any VPDES industrial stormwater-permitted facility where there is evidence of significant pollutant loadings to the MS4.
- 2. Upon completion of a point of connection, permitted outfall or facility inspection, the inspector should determine whether the facility meets any of the three criteria listed above. If urgent action is necessary, notify DEQ by phone and/or email immediately (no later than 24 hours after discovering the discharge). For both urgent and non-urgent referrals, mail a formal "Letter to DEQ-Compliance Review Referral" (Appendix F) to DEQ's Northern Regional Office. Maintain a hard copy or scanned copy of the signed letter for County records.

Attempt to contact DEQ at least once within 30 days for an update on the status of DEQ's
investigation. Document the contact in the IHRR database. If known, note in the database
when and how the problem discharge was addressed by DEQ and the facility.

I. Administrator of the SOP

This SOP document is administered by the SPI section chief within SWPD. For more information about this document, contact SWPD at (703) 324-5500.

APPENDICES

Appendix A: Stormwater Planning Division Confined Space Policy

Appendix B: Stormwater Inspection Letter

Appendix C: Printed Map Template

Appendix D: IHRR Inspection Report (example)

Appendix E: FOIA Request Form

Appendix F: Compliance Review Letter to DEQ

APPENDIX A: Stormwater Planning Division Confined Space Policy



DATE:

November 14, 2019

TO:

Stormwater Planning Division

FROM:

Craig Carinci, Director

Stormwater Planning Division

SUBJECT:

Stormwater Planning Division Confined Space Policy Acknowledgement

It is the current the policy of this division that Stormwater Planning Staff shall not enter confined spaces regardless of the space being non-permit vs. permit required. In the event that entry is required, staff should utilize fully trained/certified attendants and entrants from Maintenance and Stormwater Management Division or approved contractors to enter the space. Below are additional Stormwater Planning Division (SWPD) policies regarding employee responsibilities pertaining to confined space.

- Entry is defined as any part of the body that breaks the plane of an opening to any confined space.
- SWPD staff may visually inspect from a safe location outside of confined spaces.
- SWPD staff shall not remove or open access panels to any confined space, such as but not limited to, manhole covers, doors, pipe end covers, etc without approval from the SWPD Director
- Breaking the plane of an opening to a confined space with an electronic powered device is not allowed without written approval from the SWPD Director.
- SWPD staff shall attend documented Non-Entry Procedures for Confined Spaces training that has been approved by the Director.
- All SWPD employees must attend Confined Space Awareness Training as detailed in the Current Safety Manual.
- Refresher training will be conducted annually to ensure proficiency or: when changes in confined space operations present a hazard that has not been addressed in prior training, deviations from confined space procedures are discovered or inadequacies and/or deficiencies in staff knowledge is identified.

Print Name
Date

Signature

Department of Public Works and Environmental Services

epartment of Public Works and Environmental Services Stormwater Planning Division 12000 Government Center Parkway, Suite 449

> Fairfax, VA 22035-0052 Phone: 703-324-5500, TTY 711, Fax: 703-802-5955

> > www.fairfaxcounty.gov/publicworks





County of Fairfax, Virginia

To protect and enrich the quality of life for the people, neighborhoods and diverse communities of Fairfax

DATE

«Recipients Name» «Recipients Address» «CITY STATE» «ZIP»

Reference:

Stormwater Inspection of «Recipients Name»

Dear Sir or Madam:

Fairfax County operates a public storm drainage system called a Municipal Separate Storm Sewer System (MS4) to collect stormwater that runs off the land and transport it to waterways. Fairfax County's MS4 permit requires the County to prevent the discharge of pollutants into its storm drainage system. This includes pollutant sources such as sanitary sewer connections and wash water from everyday cleaning and maintenance activities. In addition to being harmful to the environment, Chapter 124 of the Code of Fairfax County, Virginia makes it illegal to dump or pour anything other than surface or subsurface water into the gutter, down a storm drain or into a stream.

The MS4 permit requires the County to identify and control pollutants in stormwater discharges from industrial and commercial facilities that are most at risk of discharging a significant amount of pollutants to the storm drain system. Therefore, Fairfax County has developed an industrial and high risk runoff (IHRR) inspection program. The County will be conducting inspections of industrial and commercial properties and working with businesses to prevent stormwater pollution. County representatives plan to visit your business mentioned in the reference line above during the weeks of DATE for the purpose of conducting a stormwater inspection.

Good housekeeping practices and on-site pollution control are some of the most effective ways to prevent water pollution. Fairfax County considers you a valued partner in its effort to ensure a healthy environment. Please contact me at 703-324-5500 with any questions or concerns you may have. We appreciate your cooperation and ongoing assistance to protect the waters of Fairfax County as well as the Chesapeake Bay.

Sincerely,

Shannon Curtis, Chief

Watershed Assessment Branch

NAME, Code Specialist II, Watershed Assessment Branch, Stormwater Planning Division, Department of Public Works and Environmental Services

> Department of Public Works and Environmental Services Stormwater Planning Division 12000 Government Center Parkway, Suite 449

Fairfax, VA 22035-0052 Phone: 703-324-5500, TTY: 711, Fax: 703-802-5955

www.fairfaxcounty.gov



APPENDIX C: Printed Map Template



Department of Public Works and Environmental Services Stormwater Planning Division 12000 Government Center Parkway, Suite 449 Fairfax, VA 22035-0052

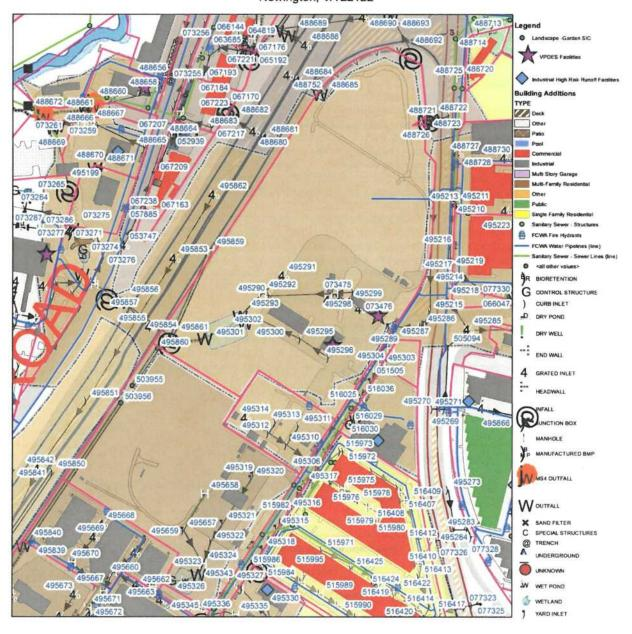
Phone: 703-324-5500, TTY: 711, Fax: 703-802-5955 www.fairfaxcounty.gov

D Location

Watershed

VA0001945

Kinder Morgan SE Terminal-Newington 8200 Terminal Road Newington, VA 22122 ACCOTINK CREEK



APPENDIX D: IHRR Inspection Report (example)

Revision #2, November 2019

IHRR Inspection for Facilities in MS4

Inspector:		Date		7	ime:		
Facility Name:			ling Descr ulti-Story		Industrial Pa al Building		Mall lone
Site ID (FIPID):		Addr	ess:			Suite	:
Facility Closed:	upran						
Facility Name Change:							
Watershed:		City:				Zip:	
BOS District:							
Facility Rep./Phone/En	nail:						
Owner/Phone/Email:							
SIC Code:			Facility	Activity:			
Stormwater Drainage S	tructure Inspection		Weathe	r Condition	s: Wet/Dry	(48 hrs. no	rain > 0.1")
ST	MN						
MS4 Connection?	Yes/No						
Maintenance Responsibility	FFX VDOT Private						
Discharges to?	River/Stream/Lak Pond/Detention Wetland/Woods/Dit						
Flow Rate	Light Substantial No Flow						
Storm Drain Marked?	Previously Market Marked during Inspect No						
	Sar	nple F	ield Test Re	esults			
Collection Time Analysis Time	Surface Water Qual Standards Limits	ity					
Water Temp (°C)	≥32						
pH	<6 or >9						
Specific Conductivity (µS/cm³)	>1,000						
Copper (mg/l)	>0.5						
Phenol (mg/l)	>0.4						
Detergents (mg/l)	>0.25						
Fluoride (mg/l)	>0.5						
Ammonia (2°) (mg/l)	>0.3						
Chlorine (2°) (mg/l)	>0.4	$\overline{}$					
Lab Samples Collected? If Yes, indicate sample	Yes No	Apaca Apac Apac			ETT ME		ATT LA

Page 1 of 4

STMN		Physica	al Indicate	ors	9)	
Odor (flow present)	Sewage Rancid/sour Petroleum Chemical	Sulfide Other NA				
Color (flow present)	Clear Brown Gray Yellow Orange	Red Green Other NA				
Turbidity (flow present)	Clear Cloudy	Opaque NA				
Floatable	Sewage Suds Petroleum	Litter Other NA				
Deposits/Stains	Oily Flow Line Paint	Residue Other NA				
Structure Flow Inhibited?	Partially In Totally In NA State Why (e.g. litter, o	shibited A g. sediment,				
Pipe Algae Growth	Abnormal V Alga Othe NA	regetation ae er				
mments:	1			1		

NA = Not applicable

Page 2 of 4

Were all storm drainage systems in:	spected?	II.ees	Yes No	NA			
List on-site Structural BMPs (i.e. di	ry/wet por	nds, OWS	, vegetated sw	ales). Indica	ate condi	tion.	
Any manufacturing, processing, or storage outside w/ potential to impa			Yes/No If	Yes, briefly	describe:	Per	
Any aboveground, outdoor storage Include stockpiles/chemicals/hazard			Yes/No	If no, ski	p to Veh	icle O _J	perations
List container type, materials, and amounts	Are materials next to a storm drain?	Condition of Container (if applicable)	Containers appropriately scaled?	Containers appropriately labeled?	Secondary containment provided?	Signs of leaks or stains	Comments
	Y/N		Y/N/NA	Y/N/NA	Y/N	Y/N	
	Y/N		Y/N/NA	Y/N/NA	Y/N	Y/N	
	Y/N		Y/N/NA	Y/N/NA	Y/N	Y/N	
Can vehicle operations impact storm A. Can loading/unloading activit discharge pollutants to the storm	ies poten		Yes/No/NA	If no, ski	p to Pari	ang L	ot/Property
 B. Are fueling operations present runoff control measures if any 	t? If pres	sent list	Yes/No/NA				
C. Are vehicles repaired outside			Yes/No/NA				
D. Does vehicle washing occur t storm drain?	hat could	go to a	Yes/No/NA				
Parking Lot/Property	E) Division		T 2/ 01	1	W 1000	3/1/29	
A. Are they free of litter?	area Laces		Yes/No	-			
B. Are they free of stains (e.g., p C. Can excessive solids/pollutan MS4? (Including Sheet Flow)	ts runoff	to the	Yes/No Yes/No				
D. Are bins/roll off containers leaky or uncovered?			Yes/No/NA	Who owns the containers?			
Non Structural BMPs	VIII. 10	115				1772	
A. Is staff trained to prevent stor pollution? (If yes, indicate free	equency.)		Yes/No/NA				
B. Are spill kits available and la	Yes/No/NA						

Page 3 of 4

ACTION ITEMS

	tive Actions:	Maria Maria Cari	Response Deadline	Comments:
CAN	Issued: Yes	□No NOV	Issued: Yes No	Amore 1.12
on II	JDD Follow up In	spection Required:	'es No Date Sched	lulad:
			es No Date Sched	uied:
	County Agency(s CC Dept. of Code) that will be notified:	FW Fairfax Water	HD Health Department
Comp		Fire Marshal	FW Fairiax Water	HD Health Department
Sectio		WWCD Wastewater Collection Div.	SDID Site Developm & Inspection Div.	ent MSMD Maintenance & Stormwater Management Div
0	ther:			
lotify	DEQ? Yes	No Why:		
				CL 124 D DCD O I
	Information Prov her:	ided: Business Ca	rd P2 Packet	Ch. 124 PCB Outreach
Otl	her:	ided: Business Ca	rd P2 Packet	Ch. 124 PCB Outreach
Otl	her:	ided: Business Ca	rd P2 Packet	Ch. 124 PCB Outreach
Otl	her:	ided: Business Ca	rd P2 Packet	Ch. 124 PCB Outreach
Otl	her:	ided: Business Ca	rd P2 Packet	Ch. 124 PCB Outreach
Otl	her: ents:	Corre	espondence	Ch. 124 PCB Outreach
Otl	her:	Corre		Cn. 124 PCB Outreach
Otl	her: ents:	Corre		Ch. 124 PCB Outreach
Otl	her: ents:	Corre		Cn. 124 PCB Outreach
	her: ents:	Corre		Cn. 124 PCB Outreach
Ott	ents: Type (email, ph	Corre	espondence	Cn. 124 PCB Outreach

Page 4 of 4

APPENDIX E: FOIA Request Form

Required fields identified



Name: required

County of Fairfax, Virginia

To protect and enrich the quality of life for the people, neighborhoods and diverse communities

Virginia Freedom of Information Act (VFOIA) Request Form

Organization: required		Phone:	required
Email: required		Fax:	
Street Address:			
City:	State:		Zip Code:
I am requesting the following	records (please be as specif	ic as possible):	
required - example - Please email a	copy of the final inspection rep		isiness) that was conducted on (date).
Submit this request to the inspector			
			3
Please identify any County ago	encies who would be in the	custody of reque	ested records (if known):
Public Works and Environmental S	DEPTH OF THE STATE		AND THE GOAL PLANT AND
Charges:			
	uested records. You may reque	st an advance estin	ost incurred in accessing, duplicating, mate of the charges. If the estimated
VFOIA Disclaimer:			
Contact information, and any other	information that you submit on	this form may be	subject to disclosure under VFOIA.
To submit your VE	OIA Request, please emai	this form to FO	OIA@fairfaxcounty gov
10 sublint your VI	request, piease emai	i una tormi to re	Mar. 201
nirfax County is committed to nondiscrimin			Fairfax County Office of Public Affai
sability in all county programs, services and easonable accommodations will be provided or more information, call 703–324-7329, T1	d upon request.	12	Countywide FOIA Office 2000 Government Center Parkway, Suite 5:

12000 Government Center Parkway, Suite 551 Fairfax, VA 22035 703-324-7329 www.fairfaxcounty.gov/publicaffairs/foia



County of Fairfax, Virginia

To protect and enrich the quality of life for the people, neighborhoods and diverse communities of Fairfax County

DATE

Ms. Anna Tuthill Regional Industrial Stormwater Coordinator Virginia Department of Environmental Quality Northern Regional Office 13901 Crown Court Woodbridge, VA 22193

Reference:

Dear Ms. Tuthill:

In accordance with Part I.B.2.g.5 of Fairfax County's Municipal Separate Storm Sewer System (MS4) permit, "the permittee shall refer the following facilities to the Department of Environmental Quality (DEQ), Northern Regional Office, for DEQ compliance review under the Virginia Water Control Law:

- Facilities and operations having non-stormwater discharges that do not have coverage under an existing VPDES permit.
- b. Facilities and operations identified pursuant to 40 CFR Part 122.26(b)(14) with manufacturing, processing, or raw materials storage outside that do not have coverage under an existing VPDES industrial stormwater permit.
- Any VPDES industrial stormwater permit facility where there is evidence of significant pollutant loadings to the MS4.
- Facilities that do not submit signed copies of Discharge Monitoring Reports (DMRs) to the permittee as required under a VPDES industrial stormwater permit.

The above referenced facility is being referred to DEQ in accordance with [LETTER] from the above list.

OBSERVATIONS

Please report any DEQ compliance review findings or conclusions regarding this facility to the following address:

Mr. Shannon Curtis, Chief
Fairfax County Department of Public Works and Environmental Services
Watershed Assessment Branch
Stormwater Planning Division
12000 Government Center Parkway, Suite 449
Fairfax, VA 22035-0052

Department of Public Works and Environmental Services Stormwater Planning Division

12000 Government Center Parkway, Suite 449 Fairfax, VA 22035-0052 Phone: 703-324-5500, TTY: 711, Fax: 703-802-5955 www.fairfaxcounty.gov/publicworks



Ms. Anna Tuthill SUBJECT

Page 2 of 2

We appreciate your cooperation in this matter. Please contact Takisha Cannon at 703-324-5500 with any questions or concerns you may have regarding the above request.

Sincerely,

Shannon Curtis, Chief

Watershed Assessment Branch

cc: Takisha Cannon, Ecologist IV, Watershed Assessment Branch (WAB), Stormwater Planning Division (SWPD), Department of Public Works and Environmental Services (DPWES) Fairfax County 2023 MS4 Program Plan and Annual Report

Appendix P10

Post-Construction Stormwater Inspection and Maintenance Policies and Procedures

Post-Construction Stormwater Inspection and Maintenance Policies and Procedures

January 2016 Revised April 2017 Revised April 2020 Revised June 2021

Prepared by:



Fairfax County Department of Public Works and Environmental Services (DPWES)
Maintenance and Stormwater Management Division (MSMD)

10635 West Drive
Fairfax, Virginia 22030

In consultation with:

&Associates,inc.

GKY & Associates, Inc. 4229 Lafayette Center Drive Suite 1850 Chantilly, VA 20151

Table of Contents

Introduction	1
Authority and Regulations	1
Stormwater Management Regulations	2
Inspection/Maintenance Records	
Inspection Authority	
Public Stormwater Facility Inspection and Maintenance	
Maintenance Schedule and Guidelines	2
Inspections	
Follow-up	6
Private Stormwater Facility Inspection and Maintenance	6
Maintenance Schedule and Guidelines	6
Inspections	
Tracking Protocols	8
Private Stormwater Facility Enforcement	8
Private Stormwater Facility Enforcement	
Enforcement Authority – Facilities with a Private Maintenance Agreement (PMA)	8
Enforcement Authority – Facilities without a PMA	8
Enforcement and Compliance Timeframes	8
Notice of Violation (NOV)	
Penalties for Non-Compliance	Ç
Appendices	10
Appendix A-Inspection Forms	10
A-1: Amended Soils Inspection Form	11
A-2: Bioretention Inspection Form	12
A-3: Cistern/Rain Barrel Inspection Form	14
A-4: Pond/Wetland Inspection Form	15
A-5: Green Roof Inspection Form	17
A-6: Manufactured BMP Inspection Form	18
A-7: Parking Lot Detention Inspection Form	20

	A-8: Permeable Pavement Inspection Form	21
	A-9: Rooftop Disconnection Inspection Form	23
	A-10: Reforestation Inspection Form	24
	A-11: Rooftop Detention Inspection Form	25
	A-12: Sand Filter Inspection Form	27
	A-13: Tree Filter Inspection Form	29
	A-14: Infiltration Trench Inspection Form	30
	A-15: Underground Detention Inspection Form	32
	A-16: Vegetated Filter Strip Inspection Form	34
	A-17: Vegetated Swale Inspection Form	36
A	ppendix B-Reporting Forms	38
	B-1: Notice of Inspection (NOI)	38
	B-2: Condition Assessment Report (CAR)-this is an example using a Bioretention BMP	51
	B-3: Maintenance Activity Report (MAR)	52
A	ppendix C-Work Flow Process Charts	53
	C-1: Public Stormwater facilities-Routine Maintenance	53
	C-2: Public Stormwater facilities-Inspection and Maintenance	54
	C-3: Public Stormwater facilities-Non-routine Maintenance	55
	C-4: Private Stormwater facilities-Inspection.	56
	C-5: Private Stormwater facilities-Enforcement With PMA	57
	C-6: Private Stormwater facilities-Enforcement Without PMA	
A	ppendix D-Reference Documents	
	D-1: Field Inspection and Reporting Policies and Procedures	
	D-2: Field Measurements and Work Order Preparation Guide.	

Introduction

Section 9VAC25-870-112 of the Virginia Administrative Code, Section 124-2-10 of Fairfax County Code and Part I.B.2 of Fairfax County's Phase I Municipal Separate Storm Sewer System (MS4) Permit (VA0088587 Part I.B.2.h) all include requirements for the long term operation and maintenance of stormwater control measures (SCM) including stormwater management facilities and Best Management Practices (BMPs). With approximately 8,000 SCMs located within the unincorporated Fairfax County boundary, this represents both a regulatory mandate as well as a considerable program investment toward protecting the general public's health, safety, and property through the maintenance of properly functioning stormwater management infrastructure.

Virginia code VAC15.2-625 delegates the responsibility of performing inspections and maintenance of public infrastructure to the Director of the Department of Public Works and Environmental Services (DPWES) of Fairfax County. The Maintenance and Stormwater Management Division (MSMD) of the DPWES, hereinafter called "MSMD" or "County", provides direct maintenance for approximately 30% of the noted SCM inventory, which primarily includes dry ponds serving residential areas. These SCMs or "facility(ies)" are referred to as "public facilities." The remaining 70% of the SCM inventory are referred to as "private facilities" and are inspected by MSMD, but maintained by the facility owner or operator. This presents some unique programming challenges to ensure private facility owners are educated and aware of proper maintenance requirements and able to execute the necessary maintenance work.

This document provides an overview of the policies and procedures for the inspection and long term maintenance of both public and private facilities located in Fairfax County. Public facilities are inspected and maintained per County schedules and guidelines by MSMD. While private facilities must be maintained by the owner, the MSMD also inspects all private facilities at least once every five years to ensure that they are being properly maintained.

The following sections document the County's authorities, guidelines, required records, and procedures for the inspection and maintenance of both public and private SCMs. County enforcement protocols for private facilities, with attendant timelines and penalties, are also reviewed.

Authority and Regulations

The Code of Fairfax County includes several ordinances that align to facilitate the necessary authority to comply with state code and with the County's MS4 permit. The Stormwater Management Ordinance (Chapter 124); Erosion and Sediment Control Ordinance (Chapter 104); Zoning Ordinance (Chapter 112); and Chesapeake Bay Preservation Ordinances (Chapter 118) all provide either direct or tangential County authority to manage stormwater in accordance with the terms of Virginia's Stormwater Management Act, Erosion and Sediment Control Law and Chesapeake Bay Preservation Act, as well as the County's MS4 permit. In addition, the County's Public Facilities Manual (PFM) serves as the primary administrative tool supporting these ordinances, outlining the County's land development and management technical standards, specifications, and accepted practices.

The following is a summary of regulations and requirements which specifically apply to both public and private SCMs. While these concepts are reflected across all of the authorities and ordinances noted above, the primary authority is referenced in each summary subsection.

Stormwater Management Regulations

It is the responsibility of the owners of SCMs to maintain the proper functioning of a facility, per its original design. Maintenance should be performed on a regular basis and deficiencies addressed within an advised and reasonable timeline and per facility specific maintenance schedules and guidelines, or the default maintenance requirements noted

in the original design specifications or within the Attachment A of the recorded Private Maintenance Agreement (PMA). Where a PMA exists, the PMA and Stormwater Management Ordinance §124-2-10 serve as the primary, regulatory governing authority. If a PMA does not exist, then the County uses the requirements specified on the site plan as the primary governing authority, per Zoning Ordinance §18-901(1) and 17-108(6).

Inspection/Maintenance Records

For facilities constructed after July 1, 2014 under the Stormwater Management Ordinance, the facility owner must have a system in place, in accordance with §124-2-5 and 124-2-10, to accommodate the performance and documentation of inspections and maintenance on an annual basis.

Public and private SCM records are maintained electronically by the County. Private facility owners may maintain copies of their records in paper or electronic format, provided they are accurate, current, legible, and easily accessible. All private and public SCMs are noted in MSMDs database, for regulatory and inventory purposes. The database, Infor Enterprise Asset Management (EAM) system (Infor-EAMTM), includes information such as the general facility location, acres treated, type of facility, inventory date, bond release date, last inspection date, etc.

Inspection Authority

The County has established an inspection program, in accordance with the County Stormwater Management Ordinance (§124-2-5 and 124-2-10), and may enter establishments for the performance of reasonable inspections or investigations. PMAs provide the County with authority to enter a facility to conduct inspections and related activities to ensure the facility functions per the approved design plan. This program includes routine inspections, random regulatory inspections, or investigations resulting from complaints or indications of potential discharge issues. In addition, many County PMA documents also include the County's right to perform maintenance at the facility owner's expense if necessary to achieve adequate functionality.

Regardless of whether a PMA exists, the County will notify the person responsible for the property that the County intends to conduct a site inspection. In the event there is no PMA, access to the inspection site will be obtained in accordance with applicable laws.

Public Stormwater Facility Inspection and Maintenance

Maintenance Schedule and Guidelines

Public SCMs should be maintained according to the established maintenance protocols specific to public facilities as well as any facility specific maintenance schedules and guidelines, County ordinances, and any original design specifications that apply to the specific facility.

Routine maintenance for public ponds¹ is performed once or twice per year. Routine maintenance for ponds includes grass mowing, basic channel clearing, trash removal, sign installation and dewatering. Non-pond facility routine maintenance is performed on the following Green Stormwater Infrastructure (GSI) facilities: tree filters, bioretention facilities, green roofs, permeable pavement facilities, and vegetated swales. All other non-pond facility types are maintained as needed via non-routine maintenance work orders issued as a result of observed deficiencies during an annual inspection. Out of turn inspections and non-routine maintenance may be initiated by a complaint received by MSMD. GSI facility routine maintenance includes trash removal, sediment removal, and removal/trimming of overgrown and unwanted vegetation.

_

¹ The County is in the process of revising the routine maintenance program for Constructed Wetlands (WL).

Items such as tree and invasive vegetation removal, major sediment removal, concrete repairs, etc. on ponds, for example, are considered non-routine maintenance tasks. Non-routine needs are prioritized in order to address safety, urgent needs and to manage resources efficiently. Please refer to the Work Flow Process Charts (Appendix C) to see an overview of the typical workflow and responsible parties. Table 1, below, reviews maintenance frequencies, by facility type.

Inspections

The purpose of public facility inspections is to assess and record the current, point-in-time condition of the public SCM compared to its original design on either an annual or biennial (once every two years) basis. MSMD's biennial inspections reflect an alternative inspection schedule, as allowed in the County's MS4 Permit [PART I B.2) h) 1) (b)]. The alternative inspection schedule was developed to reflect the County's assessment of the risk of failure based on facility type and frequency of routine maintenance. Facilities that receive routine maintenance one or more times per year are scheduled for biennial inspections rather than annual. This reduced inspection frequency proves sufficient to maintain proper function because the County's routine maintenance schedule provides additional visual evaluation of each facility throughout the year. For all other facility types without routine maintenance schedules, MSMD performs an annual inspection of those facilities. Table 1, below, notes scheduled inspection and maintenance frequencies by facility type.

Table 1-Maintenance and Inspection Frequency

Facility Type	Routine Maintenance Frequency	Inspection Frequency
Amended Soil	Not Applicable	Annual
Bioretention	Annual (4x/year)	Biennial
Cistern/Rain Barrel	Not Applicable	Annual
Dry Pond (Non-regional)	Annual (HOA 1x/year, non-HOA 2x/year)	Biennial
Dry Pond (Regional)	Annual (4x/year)	Annual
Floating Treatment Wetland	Annual (1x/year)	Annual
Green Roof	Annual (4x/year)	Biennial
Manufactured BMP	Not Applicable	Annual
Open Space Areas	Not Applicable	Annual
Parking Lot Detention	Not Applicable	Annual
Permeable Pavement	Annual (1x/year)	Biennial
Reforestation	Not Applicable	Annual
Rooftop Detention	Not Applicable	Annual
Rooftop Disconnection	Not Applicable	Annual
Sand Filter	Not Applicable	Annual
Tree Filter (Including Filterra)	Annual (4x/year)	Biennial
Infiltration Trench	Not Applicable	Annual
Underground Storage/Detention	Not Applicable	Annual
Vegetated Filter Strip	Not Applicable	Annual
Vegetated Swale	Annual (4x/year)	Biennial

Facility Type	Routine Maintenance Frequency	Inspection Frequency
Wet Pond (Non-regional)	Annual (HOA 1x/year, non-HOA 2x/year)	Biennial
Wet Pond (Regional)	Annual (4x/year)	Annual
Wet Swales ²	Not Applicable	Annual
Wetland (Constructed Wetland)	Not Applicable	Annual

The inspection protocol identifies any visible deficiencies that prevent the facility from functioning as designed (i.e., non-functional). Further, these protocols are also intended to ensure the safety of inspection personnel and inform the owner and general public as part of the County's overall education and outreach efforts. This section is a brief process overview; detailed procedures are contained in the County's Inspections SOP (Inspection SOP – Appendix D).

Inspections on public pond facilities are scheduled within a week of annual routine maintenance, so that the maintenance contractor's work can be verified and to ensure overgrown vegetation does not hamper the facility's inspection. Prior to inspection, inspectors prepare an inspection folder with any relevant site maps, forms, and letters. Unlike private facility inspections, a pre-inspection letter to the facility owner is not part of the inspection preparations; however, inspectors do attempt to check-in with the property owner, manager, or tenant to advise of their presence and purpose prior to the inspection. This brief check in with the property owner is done primarily as a courtesy, whenever feasible; however, some public facilities - - such as schools, child care centers, and assisted living communities - - have required check-in and credentialing processes which must be followed for the safety and consideration of the students and/or residents. Unless previously arranged with the owner or if the facility is located in a high traffic area, inspections take place during normal working hours, Monday through Friday, 8:00am to 5:00pm. The County does notify a property owner, and when applicable adjacent property owners, when non-routine maintenance work, as described above, is scheduled. All inspections must also follow proper safety procedures, especially those pertaining to removal of manhole covers and Confined Space Entry (29 CFR 1910), the latter of which is not routinely undertaken under this program.

MSMD has created a unique inspection form for each facility type, with relevant sections and maintenance items. Inspection forms are included in Appendix A of this document, and all forms follow the same general format. Maintenance items are scored on a range of 1-3, with (1) for severe issues with a high priority and (3) for minor items with a lower priority. Maintenance items rated at (3) still have the potential for significant future issues, if not addressed in a reasonable amount of time. The forms also allow for a notation of \odot , which means items do not currently need non-routine maintenance and/or should be addressed through regular routine maintenance, or N/A which means that item is not applicable to the specific facility being inspected.

Photographs, sketches, measurements, and observations are documented, as appropriate to the facility and per inspection procedures. For public facilities, any additional measurements that will be necessary in order to generate a work order are also taken while in the field, per the Field Measurements and Work Order Preparation SOP (Appendix D).

Most public SCMs are dry ponds serving residential areas. During inspection of all facility types, however, the most common maintenance issues encountered include the following:

- Blockages
- Structural issues
- Joint issues
- Vegetation (or lack thereof)
- Animal holes/burrows

- Erosion/undermining/cave-ins
- Trash/debris
- Sedimentation
- Algal/water quality issues
- Encroachment

_

² The County is in the process of developing an inspection form for Wet Swales (WS).

Inspectors should also remain alert for signs of potential illicit discharges or public hazards, both of which require immediate reporting from the field. Any indications of possible illicit discharges are reported to the Fairfax County Industrial and High Risk Runoff/Illicit Discharge and Improper Disposal (IHRR/IDID) staff, and conditions that represent a public safety hazard (such as actively failing dam embankments, missing/loose manhole covers, etc.) are immediately reported to MSMD.

After the inspection is complete, the inspector prepares and submits an inspection report that is reviewed internally, and a work order scope and work narrative are generated, if applicable. Work orders and related narratives are submitted per the guidelines of the Field Measurements and Work Order Preparation SOP (Appendix D). All information is entered into the County's Infor-EAMTM, with special attention to noting any changes to safety, access information, or incorrect information that could impact future inspections.

Work orders are then submitted by MSMD to in-house crews or to a contractor, as appropriate to address the deficiency(ies), with a request for proposals. Once the proposal for work has been submitted and authorized, maintenance work is scheduled for completion. Scheduling non-routine maintenance takes approximately two months from the time of conducting the facility's routine, annual maintenance.

During inspections, MSMD and their contractors identify any necessary non-routine maintenance work. Each inspection form is tailored to the type of facility being inspected and has a standardized prioritization process. Table 2 shows how MSMD prioritizes and schedules this work for all public facilities.

Assessed Condition	Priority	Targeted Response Time
Good / Excellent	No Work Required (NWR)	None
Fair	3	0 to 2 years
Poor / Non-Emergency	2	2 weeks to 1 year
Failed – Emergency (house flooding, structural endangerment, roadway flooding)	1	Immediate to 2 weeks

Table 2-Priority and Targeted Response Time

During the process of maintenance, required work may move to a lower priority. For example, a Priority 1 (P1) issue can be downgraded to Priority 2 (P2) if a short term solution, such as stabilizing a cave-in, can be implemented, allowing time for the design of a longer-term structural solution. In other instances the targeted response time may not be met due to factors outside of the county's control, such as land ownership affecting easements and access, facilities that need to be re-designed, and weather events. In all instances, the county will initiate measures to ensure public safety and take action to correct critical deficiencies in a timely manner. In some instances, a facility designated as Priority 3 (P3) will not be maintained because the maintenance items are extremely minor in nature and not critical to the safety and performance of the system. In those cases, the P3 designation will remain and maintenance will be deferred until the benefit of performing the work exceeds the cost to do so.

Follow-up

All County maintenance work is tracked in the Infor-EAMTM database and through a maintenance tracking spreadsheet. Maintenance contractors, for both routine and non-routine tasks, submit photos upon completion of all maintenance work orders. Photos, completion dates, and costs are included and updated on the work order in Infor-EAMTM and also in the maintenance tracking spreadsheets. For public facilities, the tracking spreadsheets are primarily used to track

costs, completion dates and any related notes on work completed/not completed. MSMD verifies routine maintenance completion via submitted photographs, and project completion reports are generated for all non-routine maintenance work.

Private Stormwater Facility Inspection and Maintenance

Maintenance Schedule and Guidelines

Private SCMs must be maintained by the owner according to established maintenance schedules and guidelines as noted in the Private Maintenance Agreement (PMA), County guidelines, and the original design specifications. Maintenance should be performed on a regular basis and deficiencies addressed within an advised and reasonable timeline, as noted in the recorded PMA. Should the facility not have a PMA in place, then County specific maintenance schedules, guidelines, and/or the default maintenance requirements noted in the original design specifications will be the governing directives.

Private facility owners must also maintain accurate records on site and make them available to the County upon request. The County also inspects all private facilities at least once every five years. Private SCMs include a wide variety of types, including:

- Amended Soils
- Bioretention Facilities
- Cistern/Rain Barrel
- Ponds (Dry or Wet)
- Green Roofs
- Manufactured BMPs
- Parking Lot Detention
- Permeable Pavement
- Rooftop Disconnection

- Reforestation
- Rooftop Detention
- Sand Filters
- Tree Filters
- Infiltration Trenches
- Underground Detention
- Vegetated Filter Strips
- Vegetated Swales
- Constructed Wetlands

Inspections

As previously noted, the purpose of facility inspections is to regularly assess and record the current condition and functionality of the SCM compared to its original design. Informing owners of their facility's condition in a technically accurate but easily understood manner is particularly important for the private facility inspection process. Facility owners may lack the technical background to fully comprehend the scope of maintenance requirements, the means of correcting noted deficiencies, and/or an understanding of the full risks of failing to properly maintain their facilities. The general inspection procedure for private facilities, with a few notable exceptions, is the same as that for public facilities. However, the reporting for private facilities is specifically designed to facilitate the private owner's understanding of the maintenance items identified in the inspection, if any, and responsibility to resolve any noted maintenance issues.

The County begins the private facility inspection process by preparing a pre-inspection letter that is mailed to the private facility owner at least two weeks prior to the County's inspection. The County also conducts a thorough pre-inspection research process through which it reviews facility information such as site plans, available "as built" drawings, GIS, property ownership information, PMAs, etcetera. This pre-inspection research also ascertains any prior noted deficiencies, maintenance completed, known access issues, or other conditions of note prior to the County's inspection. If there are known or previously recorded access issues, such as locked gates, excessive vegetation, etc., the inspectors may also contact the facility owner to ensure appropriate site access is provided for the inspection.

The County then prepares an inspection folder with any maps, forms, letters, and public outreach materials for use on the day of inspection. Inspections are conducted in the same manner as that for public facilities, with the exception that detailed measurements are not required for the purpose of preparing a work order for any noted deficiencies, as any necessary maintenance is the responsibility of the facility owner.

Within approximately thirty (30) days of a completed inspection, the County provides the facility owner with a Notice of Inspection (NOI), which includes several pertinent site and informational materials per the County's Inspection SOP. The primary documents submitted are a cover letter and a Condition Assessment Report (CAR) with photos. The CAR is a detailed report explaining the observations and findings resulting from the inspection, with direct reference to attached and captioned photos. An orientation sketch is also typically included as part of the CAR, as an aid to understanding the facility layout. The CAR summarizes deficiencies as follows:

- No deficiencies were noted during the assessment; or
- Maintenance is recommended to ensure continued functionality of the facility; or
- Immediate maintenance is required to restore proper functionality of the facility.

A blank Maintenance Activity Report (MAR) is also included with NOI for facilities with recommended or required maintenance. A MAR is provided so the owner may document and verify that the necessary maintenance work has been completed; this form is completed and submitted back to the County, along with photos of the completed work. For facilities with recommended maintenance, the receipt of a completed and acceptable MAR is not a requirement to close the inspection files. However, for facilities with required maintenance, the receipt of a completed and acceptable MAR is the trigger to close the inspection files. Examples of a NOI cover letter, a CAR, and a MAR are included in Appendix B. Special care is taken to make certain pictures and text are presented clearly to facilitate owner understanding, noting that the owner may or may not have any experience dealing with facility functionality and maintenance requirements. All documentation must clearly reference the facility design and function, with any necessary maintenance needs placed in clear context.

As with public facility inspections, the basic inspection information is entered into the County's Infor-EAM™, with special attention to noting any changes to safety, access information, or incorrect information that could impact future inspections.

For private inspections, any contracting bids and maintenance are the responsibility of the facility owner. The County tracks the receipt of the NOI and any responses in order to determine whether noted deficiencies are properly addressed or whether further action may be necessary, as noted below.

Tracking Protocols

For facilities with required maintenance the NOI is mailed to the private facility owner via certified mail and returned certified mailing slips are tracked by delivery date. If no MAR is received, reminder letters are sent out 45 days, and again 90 days, after initial NOI receipt. If the owner responds with a fully completed MAR, within either the 45 or 90-day allowable time frames, then the inspection files for that facility are closed out on the County tracking database and no further follow-ups or actions will take place until the next scheduled inspection or receipt of a complaint by the general public. Once the NOI letter is received by the facility owner, he/she has a total of 135 days to respond or the case is sent to enforcement for further action. For facilities with recommended maintenance, tracking will stop once the NOI is mailed and the inspection files will be closed-out. All mailing dates and any MAR received dates are recorded in a tracking spreadsheet for each year's worth of private inspections, along with the Enforcement-submittal date and comments on any non-MAR owner responses. These dates are also saved in the Infor-EAM™ database.

Private Stormwater Facility Enforcement

Enforcement Authority – Facilities with a Private Maintenance Agreement (PMA)

Should the owner fail to maintain the SCM in functioning order and in keeping with its approved plan and maintenance guidelines, the terms of the recorded PMA may be enforced or the county may pursue civil penalties or seek injunctive relief.

Enforcement Authority – Facilities without a PMA

Should the owner fail to maintain the SCM in accordance with its approved plan, and a PMA is not recorded, the County has the following option available:

- Enforcement through the Zoning Ordinance (Chapter 112 of the County Code)
 - §17-108.6: Requires use and structures' continued compliance with all applicable regulations regarding drainage, design criteria/specifications as noted in the Public Facilities Manual (PFM), and other site plan requirements as noted.
 - §18-901-3: Authorizes the County to notify the facility owner, requesting corrective action via a Notice of Violation (NOV) and to pursue the civil and criminal penalties noted below in the "Penalties for Non-Compliance" section.

Enforcement and Compliance Timeframes

The first step of any enforcement action is to verify that the facility ownership has not changed since the initial inspection. If ownership has changed, then the NOI package is mailed to the new owner of record and the response times are re-established for the new owner. Otherwise, the facility will proceed through the enforcement process.

At the end of the response expiration period (135 days), MSMD will provide advance notice to the property owner (Notice of Maintenance Verification (NOMV) letter) of another site inspection to determine if maintenance needs previously specified in the NOI have been fully completed. MSMD will then coordinate with the Land Development Services Permitting and Code Administration (PACA) to perform the inspection. If MSMD determines maintenance needs have been fully completed, the facility will be removed from enforcement. If it is determined maintenance needs have not been fully completed, and the facility is deemed non-functional, MSMD will transfer the enforcement case to PACA to issue a Notice of Violation (NOV) and provide further enforcement actions.

Notice of Violation (NOV)

The County's DPWES MSMD and PACA review the enforcement documentation package and, if appropriate, the PACA sends a Notice of Violation (NOV) to the facility owner. The owner has 60 days to correct the deficiencies or may choose to appeal the NOV within the timeframes set forth in the regulations. During any necessary enforcement period, the PACA works closely with the Office of the County Attorney (OCA) to pursue any civil penalties and/or injunctive relief when additional enforcement actions are deemed necessary.

Penalties for Non-Compliance

Failure to comply with an NOV issued under the Stormwater Ordinance or the Zoning Ordinance may result in legal action to obtain compliance through civil penalties or injunctive relief. The severity of civil penalty sought depends on the legal basis for enforcement (Zoning Ordinance or Stormwater Ordinance) and the severity of the violation.

Appendix A-Inspection Forms

There are 17 inspection forms used by the County, representing the increasingly complex and sophisticated range of common SCM types within the County. Some forms are used for more than one facility type. All forms follow the same basic format and scoring protocol. Facility types and forms are as follows:

- A-1: Amended Soils Inspection Form
- A-2: Bioretention Inspection Form
- A-3: Cistern/Rain Barrel Inspection Form
- A-4: Pond/Wetland Inspection Form
- A-5: Green Roof Inspection Form
- A-6: Manufactured BMP Inspection Form
- A-7: Parking Lot Detention Inspection Form
- A-8: Permeable Pavement Inspection Form
- A-9: Rooftop Disconnection Inspection Form
- A-10:Reforestation/Floating Treatment Wetland Inspection Form
- A-11: Rooftop Detention Inspection Form
- A-12: Sand Filter Inspection Form
- A-13: Tree Filter Inspection Form
- A-14: Infiltration Trench Inspection Form
- A-15: Underground Detention Inspection Form
- A-16: Vegetated Filter Strip/Open Space Inspection Form
- A-17: Vegetated Swale Inspection Form

A-1: Amended Soils Inspection Form

	Aı	mended Soils Insp	ection	Form	Insp	ector:	Cert ⊙		
	Fa	airfax County Maintenance and Stormwa	ter Manageme	nt Division	Insp	ector:	Cert ⊙		
						Date:			
Site ID:		Facility ID:	Fa	cility Name:					
Address:			Coordina	ites / ParID :					
Address.			Water	shed:		District:			
g ① High Priority / Non-functional									
		Functional? Yes No	Scoring Key	2	Moderate Priority / Appro		nal		
800	re Totals:		ו פַֿ	<u>③</u>	Low Priority / Functional No Priority / Continue Ro				
300	ne rotais.	1 2 3	. ey	⊗ ⊗	Not Applicable	outine Maintenance			
Notes / Spe	cifications	3 :	Facility Specif	fic Info:	The second				
Facility Ty	pe / Addl I	Facility Info:			March	S			
SCORE	PHOTO	Signs		Last Rainfa	Weather C				
SCORE ③ ⊙ ⊗	РНОТО	DESCRIPTION Facility Sign		Last Rainta	Date: Data Source:	Amoun	-		
3⊙⊗		Facility Labeling		Current wea	ther conditions?				
000		. acmy cancer.	Access						
Access Cor	mments:			ACCES	S PROBLEMS (Circle)	NEXT STEP (Circle One)		
New Acces	s Comme	nts for EAM:			ked Gate / Fence	Coordinate v	vith Owner		
				Other		Return for Re			
SCORE	РНОТО	DESCRIPTION				Request Photo			
<pre>①</pre>		Overall Facility Access Component Access:				Contact Other:	MSMD		
00000		Component Access.	Amended S	Soils Area		Other			
SCORE	РНОТО	DESCRIPTION	7	JOIIO 7 II OU	COMMENTS /	DIMENSIONS			
①		Impervious Area Encroachments	Description:						
① ⊙⊗		Evidence of Excessive Fertilizer / Chem	nicals						
023⊙⊗			cription / Area:						
023⊙⊗			tion / Amount:						
02308		Erosion / Bare Spots Grass / Groundcover Condition	Area:						
123∙⊗ 123∙⊗		Other:							
00000		outer.	Oth	er					
SCORE	РНОТО	DESCRIPTION			LOCA	ATION			
023⊙⊗		Encroachments				-			
023⊙⊗		Modifications							
023⊙⊗		Mosquito Habitat							
023⊙⊗		Evidence of Possible Illicit Discharge	f						
INSPECTO	D COMME	(Email to report: <u>stormwaterpollution@fair</u>	faxcounty.gov_)						
INSPECTO	R COMME	NIS							
l									

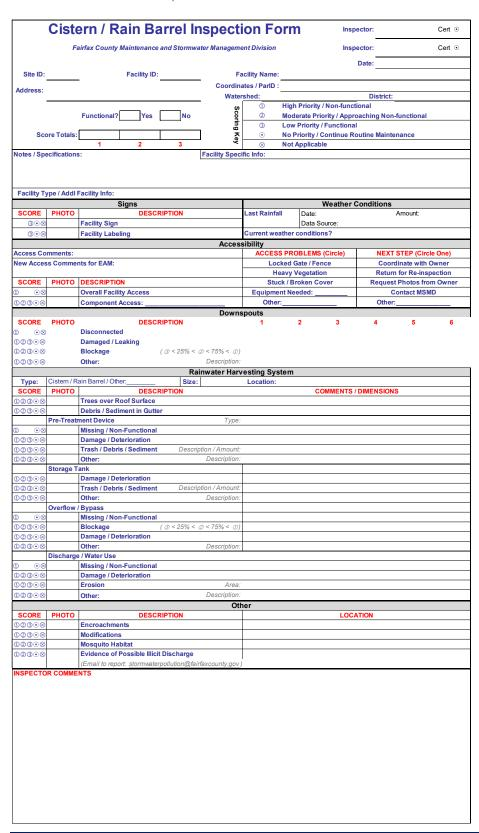
A-2: Bioretention Inspection Form

		Bioretention Inspection F	orm	Insp	ector:	Cert ⊙			
	F	airfax County Maintenance and Stormwater Manageme	ent Division	n Inspector:					
					Date:				
Site ID:			acility Name:						
Address:			shed:		District:				
Sco	ore Totals:	Functional? Yes No Sconing Key	① High ② Mode ③ Low	Priority / Non-funct erate Priority / Appro Priority / Functional riority / Continue Ro	ional paching Non-				
		1 2 3	⊗ Not A	Applicable					
	Notes / Specifications: Facility Specific Info: Facility Type / Addl Facility Info:								
r demity 1	ype / Addi	Signs		Weather 0	Conditions				
SCORE	РНОТО	DESCRIPTION	Last Rainfall	Date:		Amount:			
3.0⊗		Facility Sign Facility Labeling	Current weather of	Data Source:					
		Access							
Access Co			1	BLEMS (Circle)		STEP (Circle One)			
New Acces	ss Comme	nts for EAM:		ate / Fence egetation		dinate with Owner n for Re-inspection			
SCORE	РНОТО	DESCRIPTION	Stuck / Br	oken Cover	Request	t Photos from Owner			
<pre>①</pre>		Overall Facility Access Component Access:	Equipment Nee Other:	eded:	Other:	ontact MSMD			
00000		Pondin			Outer				
SCORE	РНОТО	DESCRIPTION		COMMENTS /	DIMENSION	S			
①		Standing Water in Basin Basin Area	Observed:		Specified:				
0 ⊙⊗		Ponding Depth	Observed:		Specified:				
02308		Trash / Debris / Sediment Description / Amount:							
123∙⊗ 123∙⊗		Mulch Cover (2-3" min.) Erosion / Bare Spots Area:							
023⊙⊗		Repair Filter Fabric							
023⊙⊗	Plant Mate	Other: Description:	Plants in Invent	tory:					
023⊙⊗		Trees Missing (20% < ③ < 40% < ② < 60% < ①)	Observed:	Specified:		Total % of Plant			
02308		Shrubs Missing (see above)	Observed:	Specified:		Material Coverage:			
02308 02308		Groundcover Plants Missing (see above) Unhealthy / Damaged	Observed:	Specified:					
023⊙⊗		Overgrown / Invasive Vegetation							
003⊙⊗	Observati	Other: Description: on Well / Cleanout(s)							
①		Missing / Not Found							
<pre>①</pre>		Cap Missing / Stuck Water / Sediment Observed in Well?							
02308		Vegetation / External Obstructions							
023⊙⊗		Damaged Description:							
0030⊗		Other: Description: Inflo	w(s)						
SCORE	РНОТО	DESCRIPTION		2 3	4	5 6			
023∙⊗		Material / Size / Type: Blockage (∅ < 25% < ∅ < 75% < ∅)							
02308		Trash / Debris / Sediment Description / Amount:							
02308		Erosion / Undermining							
123∙⊗ 123∙⊗		Spalling / Deterioration Separation / Misalignment							
023∙⊗		Overgrown Vegetation / Tree Removal							
023⊙⊗		Other: Description: Pre-Treatment / E	nergy Dissipator	rs					
		der / Forebay / Gravel diaphragm / Grass filter strip / Grass		en / Level spreader / 0					
SCORE	РНОТО	DESCRIPTION Minaina (Non Functional Description)		COMMENTS /	DIMENSION	S			
①		Missing / Non-Functional Description: Inconsistent with Plans (Area, Vertical Drop, etc.)	Observed:		Specified:				
023⊙⊗		Damage / Deterioration Description:							
123∙⊗ 123∙⊗		Trash / Debris / Sediment Description / Amount: Other:							
		Dam / Berm and C	Overflow Spillwa	y					
SCORE	РНОТО	DESCRIPTION	Oh '	COMMENTS /		S			
<pre>①</pre>		Missing Slope Erosion Area:	Observed:		Specified:				
023⊙⊗		Bare Spots Area:							
023⊙⊗		Animal Holes Overgrown Vegetation / Tree Removal							
123∙⊗ 123∙⊗		Trash / Debris / Sediment Description / Amount:							
023⊙⊗		Other: Description:							

Post Construction BMP Policies/Procedures

unction:		on Form Facility ID: Facility Nam	۵۰	Page
		Facility ID: Facility Nam	e:	
		Control Stru	cture	
CCODE		Orifice Size: Type (Circle):	Riser Structure / Pipe End / V	
	РНОТО	DESCRIPTION	COMMENT	S / DIMENSIONS
23⊙⊗		Damage / Deterioration Description:		
23.0⊗		Vegetation / External Obstructions		
23⊙⊗	Law Flanc	Other: Description:		
	LOW-FIOW	Orifice and Trash Rack Orifice Plate Missing / Non-Functional		
) ⊙⊗		Trash Rack Missing / Non-Functional		
000		Blockage (② < 25% < ② < 75% < ①)		
00008		Damage / Deterioration Description:		
	Top Trash	Rack and Anti-Vortex Plate		
) ⊙⊗		Pad Lock Missing		
)23⊙⊗		Blockage (② < 25% < ② < 75% < ①)		
023⊙⊗		Damage / Deterioration Description:		
	Riser Inte	ior		
0030⊗		Trash / Debris / Sediment Description / Amount:		
)23⊙⊗		Ladder / Steps Condition		
023⊙⊗		Manhole Condition		
		Underdrain(s) and Princi		
SCORE	РНОТО	DESCRIPTION	UNDERDRAIN(S)	PRINCIPAL SPILLWAY PIPE
		Specified on Approved Plans?		
) ⊙⊗		Missing		
023⊙⊗		Blockage (② < 25% < ② < 75% < ①)		
023⊙⊗		Spalling / Deterioration		
02308		Separation / Misaligned Joints		
023⊙⊗		Other:		
M-4		Outfall Struc	ture	
Material: SCORE	BUOTO	Size: End Type: DESCRIPTION	COMMENT	C / DIMENCIONS
300RE 0230⊗	РНОТО	Blockage (② < 25% < ② < 75% < ①)	COMMENT	S / DIMENSIONS
02308		Trash / Debris / Sediment		
00000		Erosion / Undermining Area:		
00000		Spalling / Deterioration		
00000		Separation / Misalignment		
023⊙⊗		Overgrown Vegetation / Tree Removal		
023⊙⊗		Manhole Condition		
023⊙⊗		Ladder / Steps Condition		
023⊙⊗		Downstream Channel Condition		
023⊙⊗		Other:		
		Other		
SCORE	РНОТО	DESCRIPTION	LO	CATION
023⊙⊗		Encroachments		
023⊙⊗		Modifications		
023⊙⊗		Mosquito Habitat		
023⊙⊗		Evidence of Possible Illicit Discharge		
		(Email to report: stormwaterpollution@fairfaxcounty.gov) NTS		

A-3: Cistern/Rain Barrel Inspection Form



A-4: Pond/Wetland Inspection Form

	P	ond / Wetland I	nspection	ı Fo	rm		Inspector:	Cert ⊙
Fairfax County Maintenance and Stormwater Manageme							Inspector:	Cert ⊙
							Date:	
Site ID:		Facility ID:		acility Na				
Address:				ates / Pai rshed:	rID :		Distric	4.
				①	High Pr	iority / Non	-functional	<u>. </u>
		Functional? Yes	No cori	2			Approaching No	n-functional
Sco	ore Totals:		Scoring Key	③ •	No Prio	-	ctional nue Routine Main	itenance
Notes / Spe	ecification		Facility Spec	ific Info:	Not App	olicable		
Facility Ty	ype / Addl	Facility Info:						
		Signs					ther Conditions	•
SCORE ③ • ⊗	РНОТО	DESCRIPTION Facility Sign	N	Last Ra		ate: ata Source:		Amount:
3⊙⊗		Facility Labeling		Current	weather cor			
			Acces					
Access Co New Acces		nts for EAM:			ESS PROBL Locked Gate			(T STEP (Circle One) ordinate with Owner
					Heavy Veg	etation	Retu	urn for Re-inspection
SCORE ① • ×		Overall Facility Access			Stuck / Broke		Reque	est Photos from Owner Contact MSMD
①		Overall Facility Access Component Access:			ther:		— Othe	
			Control S				- Jan	
Function:		Orifice Size:	Type (Circ	cle): R	iser Structure		/ Weir / Other:_	
SCORE ①②③・⊗	РНОТО	DESCRIPTION Damage / Deterioration	N Description:			COMME	NTS / DIMENSIO	NS
023⊙⊗		Vegetation / External Obstruction						
123∙⊗		Other:	Description:					
① ⊙⊗		Orifice and Trash Rack Orifice Plate Missing / Non-Funct	tional					
0 ⊙⊗		Trash Rack Missing / Non-Functi						
023⊙⊗			25% < @ < 75% < @)					
023⊙⊗	Top Trasi	Damage / Deterioration Rack and Anti-Vortex Plate	Description:					
① ⊙⊗		Pad Lock Missing						
023⊙⊗		Blockage* (3 < 2 Damage / Deterioration	25% < ② < 75% < ①)					
023⊙⊗	Riser Inte		Description:					
023⊙⊗			Description / Amount:					
<pre>①23⊙⊗</pre>		Ladder / Steps Condition Manhole Condition						
00000		Spillway Pipe, Upstream End						
023⊙⊗			25% < @ < 75% < @)					
<pre>①23⊙⊗</pre>		Spalling / Deterioration Separation / Misaligned Joints*						
			am / Berm and Er	mergen	cy Spillway	•		
		DECODINE OU	540501005					llary Spillway:
SCORE	РНОТО	DESCRIPTION	FACE SLOPE Score Comments	_	Comments	Score	Comments	EMERG. SPILLWAY Material:
023⊙⊗		Toe Soft Spots*						Score Comments
123∙⊗ 123∙⊗		Cave-In* Slope Erosion* Area:		1				
0230⊗		Bare Spots Area:						
023⊙⊗		Holes* Location / Size:						
<pre>①23 · ⊗</pre>		Tree Removal Num/Size: Woody Vegetation		+				+ +
0230⊗		Overgrown Non-woody Veg.		+ +				
023⊙⊗		Trash / Debris / Sediment						
<pre>①23 · ⊗</pre>		Alterations: Description: Other: Description:		+				++
0230⊗		Blockage at Emergency Spillway	,			(3 < 259	% < @ < 75% < @))
023⊙⊗		Damage / Deterioration at Emerg					Description	
Material:			Itfall Structure / PS	SP Dow Pipe To		ıd		
SCORE	РНОТО	DESCRIPTION		ripe ic	itai.	COMME	NTS / DIMENSIO	INS
023⊙⊗		Blockage* (3 < 2	25% < @ < 75% < @)					
<pre>①23 · ⊗</pre>		Trash / Debris / Sediment Erosion / Undermining*	Description / Amount: Area:					
02308		Spalling / Deterioration	,,,,,,,					
023⊙⊗		Separation / Misalignment*						
<pre>①23 · ⊗</pre>		Overgrown Vegetation / Tree Rei Handrail Status	moval					
023⊙⊗	ı	Manhole Condition						
023⊙⊗		Ladder / Steps Condition						
123∙⊗ 123∙⊗		Downstream Channel Condition Other:						

Post Construction BMP Policies/Procedures

		Pond FI	oor / Pool					
SCORE	РНОТО	DESCRIPTION	T	-	COMMENTS	/ DIMENSION	IS	
•⊗		Water Level Inconsistent with Plans						
23∙⊗		Trash / Debris / Sediment Description / Amount	L-					
23∙⊗		Overgrown Vegetation						
23∙⊗		Tree Removal Number / Size						
23∙⊗		Erosion / Bare Spots Area						
23∙⊗		Other: Description						
	Trickle Dit	ch / Low Flow Channel Shown on	Plans: Yes / I	No Ditc	h Material:		Ditch Tota	l:
•⊗		Not Found / Completely Covered						
23∙⊗		Trash / Debris / Sediment Description / Amount						
23⊙⊗		Blockage (@ < 25% < @ < 75% < @						
2308		Erosion / Trenching / Roots Description						
23∙⊗ 23∙⊗		Detoured Flow Line Description Damage / Deterioration Description						
2308 2308		Other: Description						
@@ @	Sodiment	Forebay and Micropools	1	2	3	4	5	6
		of Pond Cell (Forebay, Micropool, Wetland Cell, etc.)	 ' 		,	-		-
⊙⊗	.,,,,,,	Inconsistent with Plans						_
23⊙⊗		Erosion / Bare Spots Area						
230⊗		Trash / Debris / Sediment Description / Amount						
23⊙⊗		Overgrown Vegetation						
23⊙⊗		Tree Removal Number / Size	:					
23⊙⊗		Displaced Rip Rap						
23⊙⊗		Weir Condition Type	:					
23∙⊗		Other: Description						
	Wetland H		: Yes / No	Plants	in Inventory:			
	•	Type of Wetland (Emergent/Forested)	'			•		
23⊙⊗		Unhealthy / Damaged						
23∙⊗		Overgrown Vegetation / Tree Removal						
23∙⊗		Submergent Vegetation	Observed:			Specified		
23⊙⊗		Emergent Vegetation	Observed:			Specified	:	
23∙⊗		Undesired Vegetation*		(Ca	ttails / Phragi	mites / Trapa,	estimate %	of pond cov
•⊗		Inconsistent with Plans						
23∙⊗		Posted Sign Condition						
23∙⊗		Other: Description						
			n Inflow(s)					
CORE	РНОТО	DESCRIPTION	1 2	3 4	5 6	7 8	9 10	11 1
		End Type / Overland						
		Pipe Materia						+
		Pipe Size						
2308		Blockage (② < 25% < ② < 75% < ① Track (Debrie (20 disease)						+
23∙⊗ 23∙⊗		Trash / Debris / Sediment Description / Amount Erosion / Undermining Area						
<u>230⊗</u> 230⊗		Spalling / Deterioration						
2308		Separation / Misalignment						+
2308		Overgrown Vegetation / Tree Removal						+
2308 2308		Handrail Status	+ +				+	+
2308		Downstream Channel Condition						
2308		Other:						
			ther		l			
CORE	РНОТО	DESCRIPTION			LOC	ATION		
23⊙⊗	111010	Encroachments			200	ATION		
23⊙⊗		Modifications						
2308		Mosquito Habitat						
2308		Evidence of Possible Illicit Discharge						
		(Email to report: stormwaterpollution@fairfaxcounty.gov	·)					
SPECTO	R COMME	NTS						

A-5: Green Roof Inspection Form

		Green Roof Inspection F	or	m				Insp	ector:				Cert	•
	F	airfax County Maintenance and Stormwater Manageme	ent Div	nt Division Ins					spector: Cert ①					
									Date:					
Site ID:		Facility ID: Fa	cility I	Name:										
Address:		Coordina	ates / F	ParID :										
7 ta ai coo.		Water	rshed:							strict:				
		Functional? Yes No 0	ı	D 2	_		-	n-funct / Appr		a Non	funct	ional		
		runctional res No	_	<u>ව</u> 3				ctiona		y Non	-iuncu	ionai		
Sco	ore Totals:	Functional? Yes No So	1	- •				nue R		Mainte	enance	Э		
		1 2 3		8	Not A	Applica	ble							
Notes / Spe	ecifications	s: Facility Speci	ific Info	o:										
Facility Ty	ype / Addl l	Facility Info:									_			
20005	DUCTO	Signs				ln .		ther (Condi	tions				
SCORE ③ ⊙ ⊗	РНОТО	DESCRIPTION Facility Sign	Lasti	Rainfa		Date:	Source	,.			Amou	ini:		
3.0⊗		Facility Labeling	Curre	nt we	ather c	onditi								
		Access												
Access Co			A			BLEM		cle)					e One))
New Acces	ss Comme	nts for EAM:	-			ccess					dinate			
SCORE	РНОТО	DESCRIPTION	T			nsafe L tandar			R				ection m Own	
① ⊙⊗		Overall Facility Access	4	uipme					ľ		Contac			
023⊙⊗		Component Access:		Other					Roo				ıcket T	ruck
		Roof S	urfac	е										
SCORE	РНОТО	DESCRIPTION	Oho	served:		(сомм	ENTS	_					
<pre>①</pre>	'	Change in Roof Design Visible Damage to Surface	Obs	serveu.					Spe	ecified:				
023⊙⊗		Erosion / Bare Spots Area:												
023⊙⊗		Trash / Debris / Sediment Description / Amount:												
023⊙⊗		Ponding Water (after dry weather) Area:	01											
023∙⊗ 023∙⊗		Access Path Aluminum Curbing	_	served:						cified:				
00000		Other: Description:	Obc	ocivcu.					Орс	Joineu.				
	Plant Mate	·	Pla	nts in	Invent	tory:								
023⊙⊗		Trees Missing (20% < ③ < 40% < ② < 60% < ①)	_	served:										
023∙⊗ 023∙⊗		Shrubs Missing (see above) Groundcover Plants Missing (see above)	_	served:									Jovera	ige:
00000		Unhealthy / Damaged	Obs	serveu.			Opt	coneu.						
023⊙⊗		Overgrown / Invasive Vegetation												
023∙⊗		Other: Description:												
		For Multi-Level Rooftop Detention Systems, Describe Stormwater Flow:	Notes	:										
		Roof E	Orains											
SCORE	РНОТО	DESCRIPTION	1	2	3	4	5	6	7	8	9	10	11	12
①		Debris Cage Missing												
02308		Blockage (@ < 25% < @ < 75% < @) Damage / Deterioration												
023∙⊗ 023∙⊗		Vegetation / External Obstructions												
023⊙⊗		Other: Description:												
		Scupper Ports / Em	ergei	ncy O	verflo	ow								
SCORE	РНОТО	DESCRIPTION	1	2	3	4	5	6	7	8	9	10	11	12
023•⊗ 023•⊗		Blockage (② < 25% < ② < 75% < ②) Damage / Deterioration				-		1					-	
02300		Vegetation / External Obstructions												
023⊙⊗		Other: Description:												
① ⊙⊗		Insufficient Emergency Overflow		served:					Spe	cified:				
SCORE	РНОТО	Oth	ner					100	TION					
023 · ⊗	PHOTO	DESCRIPTION Encroachments						LUC	ATION					
0230⊗		Modifications												
023⊙⊗		Mosquito Habitat												
023∙⊗		Evidence of Possible Illicit Discharge												
INSPECTO	D COMME	(Email to report: stormwaterpollution@fairfaxcounty.gov))											
TO LOT LOT U	COMME													
I														

A-6: Manufactured BMP Inspection Form

	Man	ufactured BMP Inspection	on Fo	rm	Inspe	ector: Cert ·
	F	airfax County Maintenance and Stormwater Manageme	ent Division		Inspe	ector: Cert ⊙
					1	Date:
Site ID:			acility Name:			
Address:			ates / ParID :			
			shed:	High	Briggity / Non functi	District:
		Functional? Yes No 8	① ②		Priority / Non-function	aching Non-functional
		ring	3		Priority / Functional	
Sco	ore Totals:	1 2 3	⊙ ⊗	1	riority / Continue Ro Applicable	utine Maintenance
Notes / Spe	ecifications	s: Facility Speci	ific Info:			
Facility Ty	une / Addl l	Facility Info:				
r demity 1	yperaduit	Signs			Weather C	onditions
SCORE	РНОТО	DESCRIPTION	Last Rainfal	II .	Date:	Amount:
3.0⊗		Facility Sign			Data Source:	
3⊙⊗		Facility Labeling Access	Current wea	ather c	conditions?	
Access Co	mments:	Acces	1	S PRO	BLEMS (Circle)	NEXT STEP (Circle One)
		nts for EAM:	4		ate / Fence	Coordinate with Owner
			4		ed Cars	Return for Re-inspection
SCORE	РНОТО	DESCRIPTION			oken Cover	Request Photos from Owner
<pre>①</pre>		Overall Facility Access Component Access:	Equipme: Other		eded:	Contact MSMD Other:
U2308		Maintenanc				Other:
YES / NO	РНОТО	DESCRIPTION	Records		СОММІ	ENTS
YES / NO		Inspection / Maintenance Conducted Recently				
YES / NO		Maintenance Records Available On-Site				
		Manufacturer-	•			
		Look for these items as you inspect each c	hamber of the	e Manu		
SCORE	PHOTO	DESCRIPTION Type Filters	including Po	vEiltor	COMMENTS / I , Jellyfish, and Storm	
① ⊙⊗	Car triuge-	Type Filters Number of Cartridges Inconsistent with Plans	# Observed:	yrıner		# Specified:
02308		Cartridge Condition Description:	// ODCONOU.			п орошнов.
023⊙⊗		Bypass Weir or StormGate	(Inspect the	Storm (Gate structure as it's o	wn 'Chamber' below.)
023⊙⊗		Flow Spreader / Dissipator				
023⊙⊗	Hudrodyn	Trash Separator Condition including E	Parraauda CE	ne Da	unotroom Dofondor S	SciCLONE, Stormceptor, and Vortech
023∙⊗	Hydrodyn	Swirl Chamber / Fiberglass Insert / Cylindrical Baffle	arracuua, GL	73, DU	wisirealli Delelider, S	scielone, Storniceptor, and voitecing
023⊙⊗		Orifice Plate(s)				
023⊙⊗		Weir(s)				
023⊙⊗		Inspection Port				
023⊙⊗	Oil/Grit Se	Safety Grate	ina alassia na	n nron	vioton, oil/arit conomt	om and Payacyor / PaySanarator unit
023⊙⊗	Oll/Grit 3e	CMP Elbow Condition	ng crassic no	п-ргор	metary on/grit separat	ors and Baysaver / BaySeparator unit
023⊙⊗		Trash Rack Condition				
023⊙⊗		Tee Pipes				
003∙⊗		Bypass Plate			4:6 :	Van fan Faat
		Inspect Chambers from Upstream to Downstre. Cham	•	ng Id	entifying Informat	ion for Each
Chamber N	lamo:	Structure #:	Deri		Sketch Labe	ı. İ
SCORE	PHOTO	DESCRIPTION			COMMENTS /	
① ⊙⊗		Inconsistent with Plans	Observed:			Specified:
023⊙⊗		Trash / Debris / Sediment Description / Amount:				
0030⊗		Blockage (Full of water after dry weather, no permane	ent pool on pla I	ans.)		
123∙⊗ 123∙⊗		Spalling / Deterioration Connecting Pipes, if any	Pipe Direc	tion:		Problem:
00000		Manhole / Bilco Door Condition	1 ipe Bilee	ALIOTI.		T TOBICITI.
023⊙⊗		Ladder / Steps Condition				
023∙⊗		Other:				
		Cham	ber 2			
Chamber N		Structure #:			Sketch Labe	
SCORE ① • ⊗	РНОТО	DESCRIPTION Inconsistent with Plans	Observed:		COMMENTS /	DIMENSIONS Specified:
02308		Trash / Debris / Sediment Description / Amount:	Observed.			оронной.
0000⊗		Blockage (Full of water after dry weather, no permane	ent pool on pla	ans.)		
023⊙⊗		Spalling / Deterioration				
023⊙⊗		Connecting Pipes, if any	Pipe Direc	tion:		Problem:
00000		Manhole / Bilco Door Condition				
023.0⊗		Ladder / Steps Condition Other:				
20300						

Post Construction BMP Policies/Procedures

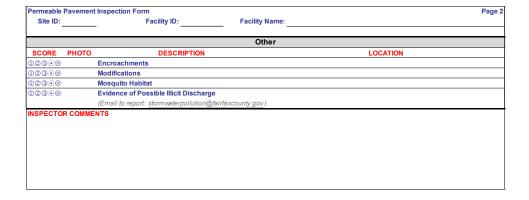


A-7: Parking Lot Detention Inspection Form



A-8: Permeable Pavement Inspection Form

	Perm	neable Pavement Inspect	tioi	า For	m		Insp	ector:				Cert @	•)
	Pe	ervious Pavement, Porous Pavers, and Synt	thetic	Turf			Insp	ector:				Cert @	•
	F	airfax County Maintenance and Stormwater Manageme	ent Div	rision				Date:					
Site ID:		Facility ID: Fa	acility	Name:				_					_
Address:		Coordin		ParID :									
		Water	rshed:	s II:-1	- Duinuis	/ NI			trict:				
		Functional? Yes No 8			n Priorit Ierate P			onal	Non-	funct	ional		_
		ring			Priorit								
Sco	ore Totals:	1 2 3			Priority Applica		nue Ro	outine M	lainte	nance	9		
Notes / Spe	ecifications			_	Applica	ibie							
		'											
Facility T	ype / Addl	Facility Info:											
00000	BUOTO	Signs		De te fell	ln		ther (Conditio					
SCORE 3 • ⊗	РНОТО	DESCRIPTION Facility Sign	Last	Rainfall	Date:	Source	:			Amou	nt:		
3⊙⊗		Facility Labeling	Curre	ent weather									
		Acces			001 FM	0 (0)			-VT	0755	(0)		
Access Co New Acces		nts for EAM:	A	Locked (_	ie)				(Circle with C		—
				Stuck / B							e-insp		
SCORE ① • ⊗	РНОТО	DESCRIPTION Occupation Access	Eq	uipment Ne Other:	eded: _		_	Red	_		os fror t MSM	n Owner	_
02308		Overall Facility Access Component Access:		Other:				0	Other:		T IVISIVI	U	_
		Parkir	ig Lot	1				•					
SCORE	РНОТО	DESCRIPTION			(СОММІ	ENTS /	DIMENS	SION	S			
123∙⊗ 123∙⊗		Trash / Debris / Sediment Description / Amount: Asphalt / Concrete Condition											_
023⊙⊗		Other: Description:											
	T (5	Permeable Pav									ı		
SCORE	PHOTO	Paver/Concrete/Asphalt): DESCRIPTION	intiitr	ation:		СОММІ	ENTS /	Underd					—
① ⊙⊗		Ponding Water (after dry weather)											
02308		Trash / Debris / Sediment Description / Amount:											
123∙⊗ 123∙⊗		Vegetation Pavement Functionality (Infiltration)	Testi	nfiltration of	system	with 5-g	gallon L	oucket of	vate:	r.			_
023∙⊗		Surface Damage (Cracking / Settlement)											
123∙⊗ 123∙⊗		Broken or Missing Pavers Tree Dripline Over Pavement											
02308		Evidence of Sand/Salt Application											
023⊙⊗		Other:											
SCORE	РНОТО	Synthetic T DESCRIPTION	urf Su	ırface		COMM	NTC	DIMENS	PION				
①	FIIOTO	Ponding Water (after dry weather)				CIVIIVII	-14137	DIMEN	SIOI				_
023⊙⊗		Trash / Debris / Sediment Description / Amount:											
123∙⊗ 123∙⊗		Surface Damage Condition of Synthetic Turf											_
02308		Other: Description:											
		Observation We	ell / C	leanout(s)									
SCORE ① • ⊗	РНОТО	DESCRIPTION Missing	1	2 3	4	5	6	7	8	9	10	11	12
①		Cap Missing / Stuck											_
①		Water / Sediment Observed in Well											
123·8 123·8		Blockage											_
023⊙⊗		Other: Description:											
		Emergency Overflo											
SCORE	РНОТО	DESCRIPTION	Emer	gency Over				Yes / I		۹			
02308		Blockage (② < 25% < ② < 75% < ①)			•			DINEIR	01011				
023⊙⊗		Trash / Debris / Sediment Description / Amount:											
<pre>0230⊗ 0230⊗</pre>		Damage / Deterioration Overgrown Vegetation / External Obstruction											
02308		Manhole Condition											_
023⊙⊗		Ladder / Steps Condition											
023∙⊗ 023∙⊗		Downstream Pipe Condition Other: Description:											_
20000	Underdra		Requ	ired by Plai	ns?	Yes	/ No						_
① · · ·		Missing / Not Found											_
<pre>①</pre>		Flow-Reduction Orifice Missing (if required) Blockage (③ < 25% < ② < 75% < ②)											_
02308		Damage / Deterioration											_
023∙⊗		Other: Description:											_



A-9: Rooftop Disconnection Inspection Form

Facility Type / Addi Facility Info:	R	Rooft	op Dis	conn	ection	Inspec	ction	Form	Ins	pector:		Cert ⊙
Site ID: Facility ID: Facility ID: Facility Name: Coordinates / ParID: Watershed: District: Functional? Yes No Score Totals:		F	airfax County	Maintenanc	e and Stormw	ater Manageme	ent Division		Ins	pector:		Cert ⊙
Address: Functional? Yes	Site ID:			Eacility ID		E	cility Namo			Date:		
### Address: Functional? Yes	Oite ib.		-	r actility ib	· 	_						
Functional? Yes No Work Indications Non-functional Moderate Priority / Approaching Non-functional Low Priority / Functional Low Priority / Functiona	Address:							•		District		
Score Totals: 1 2 3						_		High Prior	rity / Non-fund	_		
Score Totals: 2 3			Functional?	Yes	No	Scor	2				n-functional	
Notes / Specifications: Facility Specific Info:						_ ing			-			
Notes / Specifications: Facility Specific Info:	Sco	ore Totals:				₹				Routine Maint	enance	
Signs	Notes / Spr	ecifications			3			Not Applic	cable			
SCORE PHOTO DESCRIPTION Last Rainfall Date: Amount: ③○◎ Facility Sign Current weather conditions? Access/Sibility Access/Somments: Access/Somments for EAM: Locked Gate / Fence Locked Gate / Fence Heavy Vegetation Request Photos from Owner Contact MSMD Other: SCORE PHOTO DESCRIPTION Other: Request Photos from Owner Contact MSMD Other: SCORE PHOTO DESCRIPTION 1 2 3 4 5 6 0 Downspouts Component Access: 1 2 3 4 5 6 0 Downspouts 1 2 3 4 5 6						1 4						
SCORE PHOTO DESCRIPTION Last Rainfall Date: Amount:	Facility Ty	ype / Addl	Facility Info:									
⊕ ⊕ Facility Sign Data Source:				Signs					Weather	Conditions		
Second Part					RIPTION		Last Rainfa				Amount:	
Access Comments: Access PROBLEMS (Circle)							Cume t -					
ACCESS PROBLEMS (Circle) New Access Comments for EAM: Locked Gate / Fence Coordinate with Owner Heavy Vegetation Return for Re-inspection Request Photos from Owner O ○ ○ Overall Facility Access Other: Rooftop Disconnection SCORE PHOTO DESCRIPTION Other: Rooftop Disconnection SCORE PHOTO DESCRIPTION To Description SCORE PHOTO DESCRIPTION Description / Amount O ○ ○ Not Disconnected Description: D	3⊙⊗	1	racility Labe	eiing		Acces		eatner cond	ttions?			
New Access Comments for EAM: Cordinate with Owner Heavy Vegetation Return for Re-Inspection Return for Re-Inspection Return for Re-Inspection Return for Re-Inspection Request Photos from Owner Contact MSMD Other:	Access Co	mmonte:				Acces		S PROBLE	MS (Circle)	NEV	STEP (Circl	e One)
Heavy Vegetation Return for Re-inspection			nts for EAM:									
SCORE PHOTO DESCRIPTION Other: Request Photos from Owner	Ton Acces		LANGE									
Component Access: Cother:	SCORE	РНОТО	DESCRIPTIO	ON			Othe	r:		Reques	st Photos fro	m Owner
Rooftop Disconnection SCORE PHOTO DESCRIPTION 1 2 3 4 5 6)								_		D
SCORE PHOTO DESCRIPTION 1 2 3 4 5 6 Downspouts ① ○ ⊗ Not Disconnected ① ② ③ ○ ⊗ Trash / Debris / Sediment Description / Amount: ① ② ③ ○ ⊗ Blockage (② < 25% < ② < 75% < ②) ② ② ○ ○ Damaged Description: ② ② ○ ○ Other: Description: ② ② ○ ○ Other: Description: ② ② ○ ○ Functioning as Designed ② ② ○ ○ Functioning as Designed ② ② ○ ○ Trash / Debris / Sediment Description / Amount: ② ② ○ ○ Trash / Debris / Sediment Description: ② ② ○ ○ Other: Description: ② ③ ○ ○ Other: Description: ② ③ ○ ○ Other: Description: ② ③ ○ ○ Other: Description: ○ ○ ③ ○ Other: Description: ○ ○ ③ ○ ○ Other: Description: ○ ○ ○ Other: Description: ○ ○ ○ ○ Other: Description: ○ ○ ○ ○ Other: Description: escription: ○ ○ ○ Other: Description: Des	023⊙⊗		Component	Access:						Othe	r:	
Downspouts Downspouts Description / Amount: Description / Amount: Description / Amount: Description: Descriptio	20005	BUOTO	I		DIRTION	Rooftop Dis						
D	SCORE		uto	DESC	RIPTION		1	2	3	4	5	6
①②③○◎ Trash / Debris / Sediment Description / Amount ①②③○◎ Blockage (② < 25% < ② < 75% < ②)	∩ ⊙⊗	Downspo		ected								
②②③○⊗ Blockage (② < 25% < ② < 75% < ②)					t Descr	iption / Amount:						
①②③○◎ Outflow Obstruction Description: ①②③○◎ Other: Description: Downstream Treatment / Receiving Area Type: ①②⑤○◎ Functioning as Designed ①②⑤○◎ Trash / Debris / Sediment Description / Amount: ②②○◎ Erosion / Bare Spots Area: ①②③○◎ Other: Description: Total Number of Downspouts Observed: Specified: Total Number of Disconnected Downspouts Observed: Specified: Other SCORE PHOTO DESCRIPTION LOCATION ②②③○◎ Modifications O@③○◎ Modifications ②②③○◎ Mosquito Habitat Evidence of Possible Illicit Discharge (Email to report: stormwelerpollution@fairfaxcounty.gov)						-						
Description: Des	023⊙⊗		Damaged			Description:						
Downstream Treatment / Receiving Area Type:				truction								
① ○ ⊗ Functioning as Designed ① ② ③ ○ ⊗ Trash / Debris / Sediment Description / Amount: ① ② ③ ○ ⊗ Erosion / Bare Spots Area: ① ② ③ ○ ⊗ Other: Description: Total Number of Downspouts Observed: Specified: Total Number of Disconnected Downspouts Observed: Specified: Other SCORE PHOTO DESCRIPTION LOCATION ② ② ○ ⊗ Encroachments Description: ② ② ○ ⊗ Modifications Mosquito Habitat ② ② ○ ⊗ Evidence of Possible Illicit Discharge (Email to report: stormwelerpollution@fairfaxcounty.gov)	023∙⊗	D		4 / D h - h	A							
②②③○⊗ Trash / Debris / Sediment Description / Amount. ①②③○⊗ Erosion / Bare Spots Area: ①②③○⊗ Other: Description: Total Number of Downspouts Observed: Specified: Total Number of Disconnected Downspouts Observed: Specified: Other SCORE PHOTO DESCRIPTION LOCATION ②②③○⊗ Encroachments Wodifications ②②③○⊗ Mosquito Habitat Wosquito Habitat ②②③○⊗ Evidence of Possible Illicit Discharge (Email to report: stormweterpollution@fairfaxcounty.gov)	n 00					rype.						
						iption / Amount:						
Total Number of Downspouts Observed: Specified: Total Number of Disconnected Downspouts Observed: Specified: Other SCORE PHOTO DESCRIPTION LOCATION ②③○○ Encroachments ○②③○○ Modifications ○②③○○ Mosquito Habitat ○②③○○ Evidence of Possible Illicit Discharge (Email to report: stormweterpollution@fairfaxcounty.gov)					-							
Total Number of Disconnected Downspouts Observed: Specified: Other	023⊙⊗					Description:						
Other SCORE PHOTO DESCRIPTION LOCATION ①②③○② Encroachments ①②③○② Modifications ①②③○② Mosquito Habitat ①②③○② Evidence of Possible Illicit Discharge (Email to report: stormweterpollution@fairfaxcounty.gov)										<u> </u>		
SCORE PHOTO DESCRIPTION LOCATION ①②③⊙⊗ Encroachments ①②⊙⊙⊗ Modifications ①②③⊙⊗ Mosquito Habitat ①②③⊙⊗ Evidence of Possible Illicit Discharge (Email to report: stormweterpollution@fairfaxcounty.gov)			Total Numbe	er of Disconr	nected Downs	•		:		Specified		
⊕②③⊙⊗ Encroachments ⊕②③⊙⊗ Modifications ⊕②③⊙⊗ Mosquito Habitat ⊕②③⊙⊗ Evidence of Possible Illicit Discharge (Email to report: stormwaterpollution@fairfaxcounty.gov)	CCORE	BUOTO	<u> </u>	DECC	PIDTION	Otr	ner 		1.00	ATION		
⊕②③⊙⊗ Modifications ⊕②③⊙⊗ Mosquito Habitat ⊕②③⊙⊗ Evidence of Possible Illicit Discharge (Email to report: stormwaterpollution@fairfaxcounty.gov)		-	Encroachme		KIFTION				LOC	ATION		
①②③○⊗ Mosquito Habitat ①②③○⊗ Evidence of Possible Illicit Discharge (Email to report: stormwaterpollution@fairfaxcounty.gov)												
(Email to report: stormwaterpollution@fairfaxcounty.gov)			Mosquito Ha	bitat								
	023⊙⊗		1									
INSPECTOR COMMENTS				ort: stormwate	erpollution@fa	irfaxcounty.gov)						
	INSPECTO	OR COMME	NTS									

A-10: Reforestation/Floating Treatment Wetland Inspection Form

R	efore	station / Floating Treatme	ent Wet	land	Inspe	ector:	Cert ⊙		
		Inspection Form			Inspe	ector:	Cert ⊙		
	F	airfax County Maintenance and Stormwater Manageme	ent Division		-	 Date:			
Site ID:			acility Name:		,	Date.			
		·	ates / ParID :						
Address: Watershed: District:									
(I) High Priority / Non-functional									
		Functional? Yes No			riority / Appro	aching Non-	functional		
Sco	ore Totals:	Functional? Yes No		-	Continue Ro	utine Mainte	nance		
		1 2 3		lot Applica	ble				
Notes / Spe	ecifications	Facility Speci	ific Info:						
Facility Ty	ype / Addl	Facility Info:	I		111/ // 0				
SCORE	РНОТО	Signs DESCRIPTION	Last Rainfall	Date:	Weather C		Amount:		
3.0⊗	711010	Facility Sign	Last Kallilali		Source:		Amount.		
3.0⊗		Facility Labeling	Current weat	ner conditio	ons?				
		Access	r						
Access Co New Acces		nts for EAM:		PROBLEMS ed Gate / Fe			STEP (Circle One) dinate with Owner		
			Other:_				n for Re-inspection		
SCORE	РНОТО	DESCRIPTION					Photos from Owner		
<pre>①</pre>		Overall Facility Access Component Access:				Other:	ontact MSMD		
00000		Reforestation / Floating	Treatment W	etland Ar	ea	Outer.			
SCORE	РНОТО	DESCRIPTION			OMMENTS /	DIMENSION	S		
① ⊙⊗		Reforestation	Observed:			Specified:			
<pre>①</pre>		Floating Treatment Wetland Placement Trash / Debris / Sediment Description / Amount:	Scoring should	d be based	on the location	of the raft pe	er approved plan		
02308		Erosion / Bare Spots Area:							
	Plant Mate		Plants in In	ventory:					
023⊙⊗		Trees Missing (20% < ③ < 40% < ② < 60% < ①)	Observed:		Specified:		Total % of Plant		
023∙⊗ 023∙⊗		Shrubs Missing (see above) Groundcover Plants Missing	Observed: Observed:		Specified: Specified:		Material Coverage:		
		FTW: See plans. RF: No mowing. Reforestation areas sh		aturally to fo					
023⊙⊗		Unhealthy / Damaged							
023∙⊗ 023∙⊗		Unauthorized Planting Overgrown / Invasive Vegetation							
		FTW: Large trees can damage floating wetland islands. If	l RF: Identify inva	asives. Refo	restation area	s convert nat	urally to forest.		
023⊙⊗		Other: Description:							
		Oth	ner						
SCORE ①②③・⊗	РНОТО	DESCRIPTION Encroachments			LOCA	TION			
023⊙⊗		Modifications							
023⊙⊗		Mosquito Habitat							
023⊙⊗		Evidence of Possible Illicit Discharge (Email to report: stormwaterpollution@fairfaxcounty.gov)							
INSPECTO	R COMME								

A-11: Rooftop Detention Inspection Form

		<u> </u>	_	_										
	Roc	oftop Detention Inspection	n I	For	m			Insp	ector:				Cert	•
														_
	F	airfax County Maintenance and Stormwater Manageme	ent Div	ision				Insp	ector:				Cert	•
									Date:					
Site ID:		Facility ID: Fa	cility I	Jamo:										
Site ID:		Coordinate	-											
Address:				anu :										
		Water	$\overline{}$							istrict:				
		s s	_	D				1-funct						
		Functional? Yes No	-	2				/ Appro		g Non	-tunct	ionai		
Sco	ore Totals:		-	<u>3</u>				nue R		Mainte	nanci			
	,,,,,,,,,,,,,,,,,,,,,,,,,,,,,,,,,,,,,,,	1 2 3		8)	l .	pplica			Jul0		Jao			
Notes / Spe	ecifications		fic Info):										
Facility Ty	/pe / Addl	Facility Info:												
		Signs					Wea	ther (Condi	tions				
SCORE	РНОТО	DESCRIPTION	Last F	Rainfal	I	Date:					Amou	ınt:		
3.0⊗		Facility Sign					Source	:						
3.0⊗		Facility Labeling	Curre	nt wea	ather c	onditi	ons?							
		Acces	sibility	/										
Access Co			A	CCESS				:le)		NEXT	STEF	(Circl	e One))
New Acces	s Comme	nts for EAM:	<u> </u>			cess						with 0		
		I	-			safe L						ection		
SCORE	РНОТО	DESCRIPTION		oo Tall			d Lado	ier	R				m Own	er
0 08		Overall Facility Access	Eq	uipme		ded: _			D-			t MSM		miel:
023∙⊗		Component Access:	urfor	Other	_				KOO	iing C	ontrac	tor/Bu	icket T	ruck
SCORE	PHOTO	Roof S	urtace	3			CDARA	ENTS /	DIME	NEION				
① · · · ·	РНОТО	DESCRIPTION Change in Roof Design	Oha	erved:			OWINI	LN15/		ecified:	3			
02308		Visible Damage to Surface	ODS	erveu.					Spe	cilleu.				
00000		Trash / Debris / Sediment Description / Amount:												
023⊙⊗		Ponding Water (after dry weather) Area:												
023⊙⊗		Other: Description:												
	Parapet V													
① ⊙⊗		Missing												
023∙⊗		Damaged Description:												
023⊙⊗		Other: Description:												
		For Multi-Level Rooftop Detention Systems,	Notes	:										
		Describe Stormwater Flow:												
		Do-of Do-ing and D	-44	D		_								
SCORE	РНОТО	Roof Drains and D DESCRIPTION	etent				-		-			40	44	40
	Detention		1	2	3	4	5	6	7	8	9	10	11	12
	Detention	Opening Size:												
		No. of Openings:												
		Adjustable Device Setting:												
① ⊙⊗		Missing												
023⊙⊗		Blockage (② < 25% < ② < 75% < ①)												
023⊙⊗		Damage / Deterioration												
023⊙⊗		Unapproved Alteration / Setting												
023∙⊗		Other: Description:												
	Debris Ca				_						_	-		
0 08		Missing Blockage (∅ < 25% < ∅ < 75% < ∅)				-					_	-		
023∙⊗ 023∙⊗		Blockage (∅ < 25% < ∅ < 75% < ∅) Damage / Deterioration				<u> </u>				_	\vdash	-		
02308		Other: Description:												
	Roof Drai													
023⊙⊗		Blockage (∅ < 25% < ∅ < 75% < ∅)												
023⊙⊗		Damage / Deterioration												
023⊙⊗		Other: Description:												
	Detention	Summary Number of Roof Drains:	Obs	erved:					Spe	cified:				
		Number of Detention Devices:	Obs	erved:						ecified:				
(may be	completed	in office) Total Area of Openings, < 3" Height:	Obs	erved:					Spe	ecified:				
① ⊙⊗		Insufficient Detention												
		Scupper Ports / Em			$\overline{}$	w								
SCORE	РНОТО	DESCRIPTION	1	2	3	4	5	6	7	8	9	10	11	12
①		< 3" Above Roof Surface			_	-					_	_		
00000		Blockage (② < 25% < ② < 75% < ②)				\vdash				_	_	-		
02308		Damage / Deterioration Other: Description:				-					_	-		
023∙⊗	Detention	Other: Description: Devices at Scuppers (When Applicable)				\vdash								
① •⊗		Missing												
0230⊗		Blockage (② < 25% < ② < 75% < ②)												
02308		Damage / Deterioration												
023⊙⊗		Unapproved Alteration												
023⊙⊗		Other: Description:												
	Emergend	cy Overflow Summary		Plans	s Appı	roved:								
		Number of Scuppers:	Obs	erved:					Spe	cified:				
①		Insufficient Emergency Overflow												

Post Construction BMP Policies/Procedures

Rooftop Dete Site ID:		spection Form Facility ID: Facility Name:	Page 2
		Other	
SCORE	РНОТО	DESCRIPTION	LOCATION
023⊙⊗		Encroachments	
023⊙⊗		Modifications	
023⊙⊗		Mosquito Habitat	
023⊙⊗		Evidence of Possible Illicit Discharge	
		(Email to report: stormwaterpollution@fairfaxcounty.gov)	

A-12: Sand Filter Inspection Form



Post Construction BMP Policies/Procedures

				d F:k					
				and Filter Structure					
SCORE	РНОТО	DESCRIPTION		liucture		COMMEN	TS / DIMENSIO	NS	
D2308		Damage / Deterioration	Description:						
D2308		Vegetation / External Obstruction							
D23∙⊗		Other: Orifice and Trash Rack	Description:	Orifice Size:					
0 ⊙⊗	LOW-FIOW	Orifice Plate Missing / Non-Funct	ional	Offlice Size.					
) ⊙⊗		Trash Rack Missing / Non-Functi							
D2308		Blockage (3 < 2	5% < @ < 75% < @)						
02308		Damage / Deterioration	Description:						
) ⊙⊗	Top Trash	Pad Lock Missing							
0000			5% < @ < 75% < @)						
02308		Damage / Deterioration	Description:						
	Riser Inte								
02308			Description / Amount:						
023∙⊗	Drincinal 9	Ladder / Steps Condition Spillway Pipe, Upstream End							
02300	Principal		5% < @ < 75% < @)						
02308		Spalling / Deterioration							
023⊙⊗		Separation / Misaligned Joints							
		Da	m / Berm and E	mergency S	pillway				
							Sep Auxil		
SCORE	РНОТО	DESCRIPTION	FACE SLOPE Score Comments	Score Comi	DAM ments	Score BA	CK SLOPE Comments	EME Materi	RG. SPILLWA
02308		Toe Soft Spots / Cave-In	Score Comments	Score Comi	11101110	Score	Comments	Score	Comments
D2308		Slope Erosion / Bare Spots						1	
D23⊙⊗		Animal Holes							
D23⊙⊗		Tree Removal Num/Size:						\perp	
02308		Overgrown Vegetation		-		+		+	
D23⊙⊗ D23⊙⊗		Other: Description: Blockage at Emergency Spillway				(a) < 25%	< @ < 75% < @)	
02308		Damage / Deterioration at Emerge				(0 - 2070	Description		
				ng Area					
SCORE	РНОТО	DESCRIPTION	V	ĺ		COMMEN	TS / DIMENSIO	NS	
0030⊗		Erosion / Bare Spots	Area:						
D2308			Description / Amount:	-					
D23⊙⊗ D23⊙⊗		Overgrown Vegetation Tree Removal	Number / Size:						
12308		Gabion Wall Condition	TValliber / Gize.						
1230⊗		Other:	Description:						
			Inflo						
SCORE	РНОТО	DESCRIPTION		1	2	3	4	5	6
D2308			ype / Material / Size: 5% < ② < 75% < ①)			1			
D2308			Description / Amount:						
D2308		Erosion / Undermining	Area:						
D2308		Spalling / Deterioration							
D2308		Separation / Misalignment		-					
D23⊙⊗ D23⊙⊗		Overgrown Vegetation / Tree Rer Other:	noval	-				-	
		Other.	Outfall Struc	cture / Other	r				
			Outfall S						
Material:		Size: End	Type:						
SCORE	РНОТО	DESCRIPTION				COMMEN	TS / DIMENSIO	NS	
02308			5% < @ < 75% < @)						
D23⊙⊗ D23⊙⊗		Trash / Debris / Sediment Erosion / Undermining	Area:	-					
D23⊙⊗ D23⊙⊗		Spalling / Deterioration	A/ed.						
D2308		Separation / Misalignment							
02308		Overgrown Vegetation / Tree Rer	noval						
02308		Manhole Condition							
D2308		Ladder / Steps Condition							
		Downstream Channel Condition Other:							
			Otl	her					
		DESCRIPTION				L	OCATION		
023⊙⊗	РНОТО								
023 • ⊗ SCORE 023 • ⊗		Encroachments						_	
D23 • ⊗ SCORE D23 • ⊗ D23 • ⊗		Modifications							
SCORE 123 · 8 123 · 8 123 · 8		Modifications Mosquito Habitat	0740						
\$CORE 123 · 8 123 · 8 123 · 8 123 · 8 123 · 8 123 · 8		Modifications Mosquito Habitat Evidence of Possible Illicit Dische							
SCORE 123 · 8 123 · 8 123 · 8 123 · 8		Modifications Mosquito Habitat Evidence of Possible Illicit Dische (Email to report: stormwaterpollutio)					
SCORE 123 · 8 123 · 8 123 · 8 123 · 8		Modifications Mosquito Habitat Evidence of Possible Illicit Dische (Email to report: stormwaterpollutio							

A-13: Tree Filter Inspection Form

	Tree Filter Inspection F	orm	Inspe	ector: Cert ⊙
F	airfax County Maintenance and Stormwater Manageme		Inspe	ector: Cert ⊙
				Date:
Site ID:	Facility ID: Fa	acility Name:		
Address:		ates / ParID :		
		rshed:	High Priority / Non-functi	District:
	Functional? Yes No	2	Moderate Priority / Appro	
	ring	3	Low Priority / Functional	
Score Totals:	1 2 3	⊙ ⊗	No Priority / Continue Ro Not Applicable	outine Maintenance
Notes / Specification		ific Info:		
Facility Type / Addl	Facility Info:			
COORE PLOTO	Signs	Last Daints	Weather C	
SCORE PHOTO ③・⊗	DESCRIPTION Facility Sign	Last Rainfa	II Date: Data Source:	Amount:
3.0⊗	Facility Labeling	Current we	ather conditions?	
	Acces	1 -		
Access Comments: New Access Comme	nte for EAM	1	S PROBLEMS (Circle) ked Gate / Fence	NEXT STEP (Circle One) Coordinate with Owner
Access Collime	into to, Eram.	Loc	Parked Cars	Return for Re-inspection
SCORE PHOTO			ck / Broken Cover	Request Photos from Owner
0 08	Overall Facility Access		nt Needed:	Contact MSMD Other:
023∙⊗	Component Access:Filter Box / Co	Other		Other:
① ⊙⊗	Surge Stone / Energy Dissipator Missing			
023⊙⊗	Blockage at Throat (② < 25% < ② < 75% < ①)			
023•⊗ 023•⊗	Trash / Debris / Sediment Description / Amount: Damage / Deterioration of the Grate			
02300	Damage / Deterioration of the Structure			
023⊙⊗	Overgrown Vegetation / External Obstruction			
023⊙⊗	Other:			
Plant Mat ① ⊙⊗	Missing / Dead	Observed:	Inventory:	Specified:
02308	Unhealthy / Damaged	-		
023⊙⊗	Overgrown / Invasive Vegetation			
①②③⊙⊗ Mulch	Other: Description:			
① ⊙⊗	Missing			
003⊙⊗	Not at Design Thickness			
①②③⊙⊗ Observati	Other: Description: ion Well / Cleanout(s)			
① ⊙⊗	Missing / Not Found			
023⊙⊗	Damage / Deterioration			
023⊙⊗	Other: Description:	w / Outfall	Structure	
	Emergency Overfloo		Overflow Provided?	Yes / No
SCORE PHOTO	DESCRIPTION		COMMENTS /	
023⊙⊗	Blockage (② < 25% < ② < 75% < ①)			
023•⊗ 023•⊗	Trash / Debris / Sediment Description / Amount: Damage / Deterioration			
023⊙⊗	Overgrown Vegetation / External Obstruction			
023⊙⊗	Manhole Condition			
023•⊗ 023•⊗	Ladder / Steps Condition Downstream Pipe Condition			
02300	Other: Description:			
Underdra	in Pipe			
0 00	Missing / Not Found			
023•8 023•8	Blockage			
023⊙⊗	Other: Description:			
	Oth	ner		
SCORE PHOTO	DESCRIPTION Encroachments		LOCA	ATION
023•8 023•8	Modifications			
023⊙⊗	Mosquito Habitat			
023⊙⊗	Evidence of Possible Illicit Discharge			
INSPECTOR COMME	(Email to report: <u>stormwaterpollution@fairfaxcounty.gov</u>))		
INOT ESTOR SOMME				

A-14: Infiltration Trench Inspection Form

	Infi	Itration Trench Inspection	n For	m	Insp	ector:		Cert ⊙
	F	airfax County Maintenance and Stormwater Manageme	ent Division		Insp	ector:		Cert ⊙
						Date:		
Site ID:		Facility ID: 2055TR Fa	acility Name:					
Address:		Coordina	ates / ParID :					
Address.		Water	rshed:			District:		
		Functional? Yes No 0			Priority / Non-function rate Priority / Appr		ı-functional	
		Functional? Yes No	3		Priority / Functiona			
Sco	ore Totals:	1 2 3	<u>•</u>		riority / Continue R	outine Mainte	enance	
Notes / Spe	cification			NOLA	фрисавіе			
		<u>'</u>						
Facility Ty	/pe / Addl	Facility Info: Signs			Weather	Conditions		
SCORE	РНОТО	DESCRIPTION	Last Rainfa	II	Date:		Amount:	
3⊙⊗		Facility Sign	C	-41	Data Source:			
3⊙⊗		Facility Labeling Access	Current we	atner c	onditions?			
Access Co	mments:			S PRO	BLEMS (Circle)	NEXT	STEP (Circle	e One)
New Acces	s Comme	nts for EAM:	Loc		ate / Fence	1	dinate with C	
SCORE	РНОТО	DESCRIPTION	Stud		oken Cover		n for Re-insp at Photos from	
① ⊙⊗		Overall Facility Access	Equipme		ded:		Contact MSM	D
023∙⊗		Component Access:Surface Trenc	Other h Compon			Other	:	
		Gravel Be		CIIIS				
		Surface Cover: Gravel / Grass / Both / Other:						
SCORE ① ② ⊗	РНОТО	DESCRIPTION Trench Eliminated			COMMENTS	DIMENSION	IS	
①		Gravel Not Found Under Turf	Depth to Gra	vel (if a	applicable):			
① ⊙⊗		Gravel Footprint	Area Obse	rved:		Area Spec	ified:	
0230⊗		Trash / Debris / Sediment Description / Amount: Unauthorized Planting Description:						
00000		Bare Spots / Erosion Area:						
023⊙⊗		Condition of Grass or Gravel Overgrown / Inconsist	tent with Plan	S				
023∙⊗ 023∙⊗		Repair Filter Fabric Other: Description:						
00000		Observation We	ell / Cleano	ut(s)				
SCORE	РНОТО	DESCRIPTION			COMMENTS			
①		Missing / Not Found Cap Missing / Stuck	Observed:			Specified:		
02308		Water / Sediment Observed in Well?						
023⊙⊗		Damaged						
023∙⊗		Other: Description: Dam / Berm and Er	mergency S	Spillw	av			
		24 20 4 2	Required by					
SCORE	РНОТО	DESCRIPTION			COMMENTS			
<pre>①</pre>		Missing Erosion / Bare Spots Area:	Observed:			Specified:		
0230⊗		Cave-In						
023⊙⊗		Animal Holes						
023•⊗ 023•⊗		Overgrown Vegetation / Tree Removal Trash / Debris / Sediment Description / Amount:						
0230⊗		Other: Description:						
		Surface Inflows	and Roof D	_				
SCORE	PHOTO	DESCRIPTION Type (Sheet Flow, Curb Cut, Roof Downspout, Pipe, etc.):	1	-	2 3	4	5	6
	iiiiow	Pipe Material:						
		Pipe Size:						
①		Roof Drain Downspout Disconnected Blockage (② < 25% < ② < 75% < ②)						
0230⊗		Spalling / Deterioration						
023⊙⊗		Erosion / Undermining						
023⊙⊗		Trash / Debris / Sediment Removal						
0230⊗		Overgrown Vegetation / Tree Removal Other:	 				<u> </u>	
	Inflow Su	mmary			1		1	l .
①		Curb Cuts Missing / Inconsistent with Plans	Observed:			Specified:		
①		Inflow Diverted Away From Trench Other:	Observed:			Specified:		
38900		Pre-Treatment / E	nergy Diss	ipator	rs .			
		phragm / Grass filter strip / Grass channel / Leaf screen / Le	vel spreader	Plunge				
SCORE	РНОТО	DESCRIPTION Missing / Non-Functional Description:			COMMENTS	DIMENSION	IS	
①		Missing / Non-Functional Description: Inconsistent with Plans (Area, Vertical Drop, etc.)	Observed:			Specified:		
023⊙⊗		Damage / Deterioration Description:				,		
023⊙⊗		Trash / Debris / Sediment Description / Amount:						
023⊙⊗		Other:						



A-15: Underground Detention Inspection Form

U	nder	ground [Detention I	nspe	ction I	Form	Insp	ector:		Cert ⊙
	F	airfax County Maint	tenance and Stormwater	r Manageme	ent Division		Insp	ector:		Cert ⊙
		_		_				Date:		
Site ID:		- Fac	cility ID:		cility Name: ates / ParID :					
Address:					shed:			District:		
					①	_	ty / Non-funct	ional		
		Functional?	Yes No	Scoring	3		riority / Appro		-functional	
Sco	ore Totals:			g Key	•		/ Continue R		enance	
Notes / Spe		1	2 3		⊗	Not Applica	able			
Notes / Spi	ecincations	s:	ra	acility Speci	iic inio:					
Facility Ty	ype / Addl	Facility Info:								
20005	DUCTO	Signs			Land Ballada			Conditions	l a	
SCORE ③ ⊙ ⊗	РНОТО	Facility Sign	DESCRIPTION		Last Rainfa		Source:		Amount:	
3⊙⊗		Facility Labeling			Current wea	ather condit				
				Access			10 (O'I-)	NEV-	OTED (0)	. 0
Access Co New Acces		nts for EAM:				S PROBLEN ked Gate / F		1	STEP (Circle dinate with C	
						Parked Car		Retur	n for Re-insp	ection
SCORE	РНОТО	DESCRIPTION			Stuck / Broken Cover Equipment Needed:		Cover		t Photos from	
<pre>①</pre>		Overall Facility Acc Component Acces			Equipme Other			Other	Contact MSM	
00000				Control S						
Function:		Orifice Size:		Structure #	on Plans:			el(s) on Ske		
SCORE ①②③・⊗	РНОТО	Standing Water (af	DESCRIPTION fter dry weather)				COMMENTS	DIMENSION	IS	
023⊙⊗		Trash / Debris / Se		n / Amount:						
023⊙⊗		Spalling / Deterior								
123·8 123·8		Manhole / Bilco Do Ladder / Steps Cor								
0230⊗		Other:		Description:						
	Low-Flow	Orifice and Trash F								
 ①			ng / Non-Functional							
023⊙⊗		Blockage	(3 < 25% < 2 <	< 75% < ①)						
023⊙⊗	Himbon El	Damage / Deteriora	ation L	Description:						
① •⊗	nigner-ri	ow Orifice / Weir Missing / Not Foun	nd		Observed:			Specified:		
023⊙⊗		Blockage	(3 < 25% < 2 <	< 75% < ②)						
023⊙⊗	Outlet Pip	Other:	L	Description:						
023⊙⊗	Outlet Fip	Blockage	(3 < 25% < 2 <	< 75% < ①)						
123∙⊗		Spalling / Deteriora	ation							
023⊙⊗		Separation / Misali		otontion E	Pipe / Vault	,				
SCORE	РНОТО	1	DESCRIPTION	etention	1	2	3	4	5	6
				# on Plans:						
123∙⊗		Standing Water (af		on Sketch:						
123·8		Trash / Debris / Se		n / Amount:						
023⊙⊗		Spalling / Deterior	ration							
123∙⊗ 123∙⊗		Separation / Misali Inflow Pipes, if any		/Pmhlam						
0230⊗ 0230⊗		Manhole / Bilco Do		. / r robietii:						
023⊙⊗		Ladder / Steps Cor	ndition							
<pre>①23⊙⊗</pre>		Blockage Other:	(3 < 25% < 2 <	< 75% < ①) Description:						-
2000		Calor.	L	Outfall S	tructure					
Material:		Size:	End Type:							
SCORE 123∙⊗	РНОТО	Blockage	DESCRIPTION (③ < 25% < ② <	2750/ - DI			COMMENTS	DIMENSION	IS	
1230×		Trash / Debris / Se		-10/0 \ @)						
023⊙⊗		Erosion / Undermi	ining	Area:						
<pre>123 • ⊗</pre>		Spalling / Deteriora Separation / Misali								
023•⊗ 023•⊗			ation / Tree Removal							
023⊙⊗		Manhole Condition	n							
123∙⊗ 123∙⊗		Ladder / Steps Cor Downstream Chan								
123·8		Other:	mer condition							
20200										

	nd Detenti	on Inspection Form Facility ID:	Facility Name:		Page
Other					
SCORE	РНОТО	DESCRIPTION		LOCATION	
023⊙⊗		Encroachments			
023⊙⊗		Modifications			
23∙⊗		Mosquito Habitat			
023⊙⊗		Evidence of Possible Illicit Discharge			
		(Email to report: stormwaterpollution@fairfaxcou	nty.gov)		
ISPECTO	R COMME	NIS			

A-16: Vegetated Filter Strip/Open Space Inspection Form

	Veg	jetated Filter Strip / Ope	n Spa	ce	Insp	ector:	Cert ⊙
		Inspection Form			Insp	ector:	Cert ⊙
	F	airfax County Maintenance and Stormwater Manageme	ent Division			Date:	
Site ID:			cility Name:				
-		· <u> </u>	ates / ParID :				
Address:			shed:			District:	
-			1	High Priority	/ Non-funct	ional	
		Functional? Yes No	2		riority / Appro		-functional
		gii			/ Functional		
Sco	re Totals:	1 2 3	⊙ ⊗	1	Continue Ro	outine Mainte	enance
Notes / Spe	cification			Not Applica	bie		
Notes / Ope	, cirication	r domey open	illo illio.				
Facility Ty	/pe / Addl	Facility Info:					
		Signs			Weather C	conditions	
SCORE	РНОТО	DESCRIPTION Facility Sizes	Last Rainfa				Amount:
3.0⊗		Facility Sign Facility Labeling	Current wes	Data :	Source:		
900		Acces		atilei collulu	7113 :		
Access Cor	mmonts:	ACCES		S PROBLEM	S (Circle)	NEXT	STEP (Circle One)
		nts for EAM:		ked Gate / Fe			dinate with Owner
			Other				n for Re-inspection
SCORE	РНОТО	DESCRIPTION					t Photos from Owner
① ⊙⊗		Overall Facility Access				C	ontact MSMD
023⊙⊗		Component Access:				Other	
		Energy D	issipator				
Type:		vel Diaphragm / Engineered Level Spreader / Other:			d by Plans?	Yes / No	
SCORE	РНОТО	DESCRIPTION Missing / Non-Functional Description:			OMMENTS /	DIMENSION	S
⊕ ⊙⊗		Inconsistent with Plans (Area, Vertical Drop, etc.)	Observed:			Specified:	
02308		Damage / Deterioration Description:	Observeu.			Opedilled.	
023⊙⊗		Trash / Debris / Sediment Description / Amount:					
023⊙⊗		Other: Description:					
		Vegetated Filter S	trip / Open	Space			
SCORE	РНОТО	DESCRIPTION	trip / Open	-	OMMENTS /	DIMENSION	S
SCORE ① •⊗	РНОТО	DESCRIPTION Ponding Water (after dry weather)	trip / Open	-	OMMENTS /	DIMENSION	S
SCORE ①	РНОТО	DESCRIPTION Ponding Water (after dry weather) Bare Spots / Erosion Area:	trip / Open	-	OMMENTS /	DIMENSION	S
SCORE ①	РНОТО	DESCRIPTION Ponding Water (after dry weather) Bare Spots / Erosion Area: Trash / Debris / Sediment Description / Amount:	trip / Open	-	OMMENTS /	DIMENSION	S
SCORE ① •⊗ ①23•⊗ ①23•⊗ ①23•⊗	PHOTO Plant Mate	DESCRIPTION Ponding Water (after dry weather) Bare Spots / Erosion Area: Trash / Debris / Sediment Description / Amount: Other: Description:		-	OMMENTS /	DIMENSION	S
SCORE ① •⊗ ①23•⊗ ①23•⊗ ①23•⊗		DESCRIPTION Ponding Water (after dry weather) Bare Spots / Erosion Area: Trash / Debris / Sediment Description / Amount: Other: Description:		C	Specified:	DIMENSION	S Total % of Plant
SCORE ①		DESCRIPTION	Plants in Observed: Observed:	inventory:	Specified: Specified:	DIMENSION	
SCORE ① •⊗ ①23•⊗ ①23•⊗ ①23•⊗ ①23•⊗		DESCRIPTION Ponding Water (after dry weather) Bare Spots / Erosion Area: Trash / Debris / Sediment Description / Amount: Other: Description: rial Trees Missing (20% < ∅ < 40% < ∅ < 60% < ∅)	Plants in Observed: Observed: Observed:	Inventory:	Specified:	DIMENSION	Total % of Plant
SCORE ①		DESCRIPTION Ponding Water (after dry weather) Bare Spots / Erosion Trash / Debris / Sediment Other: Description: Pres Missing (20% < ∅ < 40% < ∅ < 60% < ∅) Shrubs Missing Groundcover Plants Missing VF: Turf grass is normal. OS: No mowing, maintain origin.	Plants in Observed: Observed: Observed:	Inventory:	Specified: Specified:	DIMENSION	Total % of Plant
SCORE ①		DESCRIPTION Ponding Water (after dry weather) Bare Spots / Erosion Area: Trash / Debris / Sediment Description / Amount: Other: Description: rial Trees Missing (20% < ② < 40% < ② < 60% < ②) Shrubs Missing (see above) Groundcover Plants Missing VF: Turf grass is normal. OS: No mowing, maintain origin. Unhealthy / Damaged	Plants in Observed: Observed: Observed:	Inventory:	Specified: Specified:	DIMENSION	Total % of Plant
SCORE ①		DESCRIPTION Ponding Water (after dry weather) Bare Spots / Erosion Trash / Debris / Sediment Other: Description / Amount: Other: Description: Trees Missing (20% < \$\triangle \triangle 40% \leq \$\triangle 60% \leq \triangle 0 \triangle 80 \tria	Plants in Observed: Observed: Observed:	Inventory:	Specified: Specified:		Total % of Plant Material Coverage:
SCORE ①		DESCRIPTION Ponding Water (after dry weather) Bare Spots / Erosion Area: Trash / Debris / Sediment Description / Amount: Other: Description: Irrail Trees Missing (20% < \$\triangle \triangle 40% < \$\triangle \triangle 60% < \$\triangle \triangle 60% < \$\tri	Plants in Observed: Observed: Observed:	Inventory:	Specified: Specified:		Total % of Plant Material Coverage:
SCORE ①		DESCRIPTION Ponding Water (after dry weather) Bare Spots / Erosion Trash / Debris / Sediment Other: Description / Amount: Other: Description: Trees Missing (20% < \$\triangle \triangle 40% \leq \$\triangle 60% \leq \triangle 0 \triangle 80 \tria	Plants in Observed: Observed: Observed:	Inventory:	Specified: Specified:		Total % of Plant Material Coverage:
SCORE 0		DESCRIPTION Ponding Water (after dry weather) Bare Spots / Erosion Area: Trash / Debris / Sediment Other: Description: Anial Trees Missing (20% < ∅ < 40% < ∅ < 60% < ∅) Shrubs Missing Groundcover Plants Missing VF: Turf grass is normal. OS: No mowing, maintain origin Unhealthy / Damaged Overgrown / Invasive Vegetation VF: Mowthice/year or more to maintain turf grass. OS: Idd Unauthorized Planting Description:	Plants in Observed: Observed: Observed: all forest under	Inventory:	Specified: Specified:		Total % of Plant Material Coverage:
SCORE 0		DESCRIPTION Ponding Water (after dry weather) Bare Spots / Erosion Area: Trash / Debris / Sediment Description / Amount: Other: Description: Trash / Debris / Sediment Description / Amount: Other: Description: Trash / Debris / Sediment Description / Amount: Other: Description: Trash / Description: Other: Description: Other: Description: Other: Description: Other: Description: Other: Description:	Plants in Observed: Observed: Observed: all forest under entify invasive	Inventory:	Specified: Specified:		Total % of Plant Material Coverage:
SCORE 0 0 0 0 0 0 0 0 0 0 0 0 0 0 0 0 0 0 0		DESCRIPTION Ponding Water (after dry weather) Bare Spots / Erosion Area: Trash / Debris / Sediment Description / Amount: Other: Description: Trees Missing (20% < @ < 40% < @ < 60% < @) Shrubs Missing (see above) Groundcover Plants Missing VF: Turf grass is normal. OS: No mowing, maintain origin Unhealthy / Damaged Overgrown / Invasive Vegetation VF: Mowthdee/year or more to maintain turf grass. OS: Idd Unauthorized Planting Description: Description: Permeat	Plants in Observed: Observed: Observed: all forest under entify invasive	Inventory: erstory. es, maintain o	Specified: Specified: Specified:	vith understor	Total % of Plant Material Coverage:
SCORE 0 0000 00000 000000 000000 000000 000000	Plant Mate	DESCRIPTION Ponding Water (after dry weather) Bare Spots / Erosion Area: Trash / Debris / Sediment Description / Amount: Other: Description: Other: Description: Other: Other: Description: Other: Description: Other: Ot	Plants in Observed: Observed: Observed: all forest under entify invasive	Inventory: erstory. es, maintain o	Specified: Specified: Specified: Specified:	vith understor	Total % of Plant Material Coverage:
SCORE 0	Plant Mate	DESCRIPTION Ponding Water (after dry weather) Bare Spots / Erosion Trash / Debris / Sediment Other: Description: Trese Missing (20% < @< 40% < @< 60% < @) Shrubs Missing (See above) Groundcover Plants Missing VF: Turf grass is normal. OS: No mowing, maintain origin. Unhealthy / Damaged Overgrown / Invasive Vegetation VF: Mowtwice/year or more to maintain turf grass. OS: Id. Unauthorized Planting Description: Permeat DESCRIPTION Missing / Non-Functional Description: Area:	Plants in Observed: Observed: Observed: all forest under entify invasive	Inventory: erstory. es, maintain o	Specified: Specified: Specified: Specified:	vith understor	Total % of Plant Material Coverage:
SCORE 0 00000 000000 000000 000000 000000 000000	Plant Mate	DESCRIPTION Ponding Water (after dry weather) Bare Spots / Erossion Area: Trash / Debris / Sediment Description / Amount: Other: Description: Trash / Debris / Sediment Description / Amount: Description: Trash / Debris / Sediment Description / Description: Trash / Debris / Sediment Description: Trash / Debris / Sediment Description: Strub (See above) Shrubs Missing (See above) Shrubs Missing (See above) Groundcover Plants Missing VF: Turf grass is normal. OS: No mowing, maintain origin Unhealthy / Damaged Overgrown / Invasive Vegetation VF: Mowtwice/year or more to maintain turf grass. OS: Id Unauthorized Planting Description: Description: Permeat DESCRIPTION Missing / Non-Functional Description: Bare Spots / Erosion Area: Damaged Description:	Plants in Observed: Observed: Observed: all forest under entify invasive	Inventory: erstory. es, maintain o	Specified: Specified: Specified: Specified:	vith understor	Total % of Plant Material Coverage:
SCORE 0 00000 000000 000000 000000 0000000 00000	Plant Mate	DESCRIPTION Ponding Water (after dry weather) Bare Spots / Erosion Area: Trash / Debris / Sediment Description / Amount: Other: Description: Trees Missing (20% < @ < 40% < @ < 60% < @) Shrubs Missing (see above) Groundcover Plants Missing VF: Turf grass is normal. OS: No mowing, maintain origin Unhealthy / Damaged Overgrown / Invasive Vegetation VF: Mowthce/year or more to maintain turf grass. OS: Idi Unauthorized Planting Description: Description: Permeat DESCRIPTION Missing / Non-Functional Description: Bare Spots / Erosion Area: Damaged Description / Amount: Trash / Debris / Sediment Description / Amount:	Plants in Observed: Observed: Observed: all forest under entify invasive	Inventory: erstory. es, maintain o	Specified: Specified: Specified: Specified:	vith understor	Total % of Plant Material Coverage:
SCORE 0 00000 000000 000000 000000 000000 000000	Plant Mate	DESCRIPTION Ponding Water (after dry weather) Bare Spots / Erossion Area: Trash / Debris / Sediment Description / Amount: Other: Description: Trash / Debris / Sediment Description / Amount: Description: Trash / Debris / Sediment Description / Description: Trash / Debris / Sediment Description: Trash / Debris / Sediment Description: Strub (See above) Shrubs Missing (See above) Shrubs Missing (See above) Groundcover Plants Missing VF: Turf grass is normal. OS: No mowing, maintain origin Unhealthy / Damaged Overgrown / Invasive Vegetation VF: Mowtwice/year or more to maintain turf grass. OS: Id Unauthorized Planting Description: Description: Permeat DESCRIPTION Missing / Non-Functional Description: Bare Spots / Erosion Area: Damaged Description:	Plants in Observed: Observed: Observed: all forest under entify invasive	Inventory: erstory. es, maintain o	Specified: Specified: Specified: riginal forest v	vith understor	Total % of Plant Material Coverage:
SCORE ① ○ ⊗ ① ② ○ ⊗ ① ② ○ ⊗ ① ② ○ ⊗ ① ② ○ ⊗ ① ② ○ ⊗ ① ② ○ ⊗ ① ② ○ ⊗ ② ② ○ ⊗ ② ② ○ ⊗ SCORE ① ○ ⊗ ① ② ○ ⊗ ① ② ○ ⊗ ② ② ○ ⊗ ② ② ○ ⊗ ② ② ○ ⊗ ② ② ○ ⊗ ② ② ○ ⊗ ② ② ○ ⊗ ② ② ○ ⊗ ② ② ○ ⊗ ② ② ○ ⊗ ② ② ○ ⊗ ② ② ○ ⊗ ② ② ○ ⊗ ② ② ○ ⊗ ② ② ○ ⊗ ② ② ○ ⊗ ② ② ○ ⊗ ③ ② ○ ⊗ ③ ② ○ ⊗ ③ ② ○ ⊗ ③ ② ○ ⊗ ③ ② ○ ⊗ ③ ② ○ ⊗	Plant Mate	DESCRIPTION Ponding Water (after dry weather) Bare Spots / Erosion Area: Trash / Debris / Sediment Description / Amount: Other: Description: rial Trees Missing (20% < @< 40% < @< 60% < @) Shrubs Missing Groundcover Plants Missing VF: Turf grass is normal. OS: No mowing, maintain origin Unhealthy / Damaged Overgrown / Invasive Vegetation VF: Mowthice/year or more to maintain turf grass. OS: Idd Unauthorized Planting Description: Permeat DESCRIPTION Missing / Non-Functional Description: Bare Spots / Erosion Area: Damaged Description / Amount: Overgrown Vegetation	Plants in Observed: Observed: all forest under entify invasive	Inventory: erstory. es, maintain o	Specified: Specified: Specified: riginal forest v	vith understor	Total % of Plant Material Coverage:
SCORE ① ○ ⊗ ① ② ○ ⊗ ① ② ○ ⊗ ① ② ○ ⊗ ① ② ○ ⊗ ① ② ○ ⊗ ① ② ○ ⊗ ① ② ○ ⊗ ② ② ○ ⊗ ② ② ○ ⊗ SCORE ① ○ ⊗ ① ② ○ ⊗ ① ② ○ ⊗ ② ② ○ ⊗ ② ② ○ ⊗ ② ② ○ ⊗ ② ② ○ ⊗ ② ② ○ ⊗ ② ② ○ ⊗ ② ② ○ ⊗ ② ② ○ ⊗ ② ② ○ ⊗ ② ② ○ ⊗ ② ② ○ ⊗ ② ② ○ ⊗ ② ② ○ ⊗ ② ② ○ ⊗ ② ② ○ ⊗ ② ② ○ ⊗ ② ② ○ ⊗ ③ ② ○ ⊗ ③ ② ○ ⊗ ③ ② ○ ⊗ ③ ② ○ ⊗ ③ ② ○ ⊗	Plant Mate	DESCRIPTION Ponding Water (after dry weather) Bare Spots / Erosion Area: Trash / Debris / Sediment Other: Description: Postription: Tress Missing (20% < @< 40% < @< 60% < @) Shrubs Missing Groundcover Plants Missing VF: Turf grass is normal. OS: No mowing, maintain origin Unhealthy / Damaged Overgrown / Invasive Vegetation VF: Mowthicelyear or more to maintain turf grass. OS: Id Unauthorized Planting Description: Permeat DESCRIPTION Missing / Non-Functional Description: Damaged Description: Damaged Description: Description: Damaged Description / Area: Damaged Description / Description / Amount: Overgrown Vegetation Other: Description: Description / Description / Amount: Overgrown Vegetation Other: Description: Description: Description / Description / Amount: Overgrown Vegetation Other: Description:	Plants in Observed: Observed: all forest under entify invasive	Inventory: erstory. es, maintain o	Specified: Specified: Specified: riginal forest v	vith understor	Total % of Plant Material Coverage:
SCORE ① ○ ○ ○ ○ ○ ○ ○ ○ ○ ○ ○ ○ ○ ○ ○ ○ ○ ○	Plant Mate	DESCRIPTION Ponding Water (after dry weather) Bare Spots / Erosion Trash / Debris / Sediment Other: Description: Poscription: Tresh / Debris / Sediment Description: Description: Description: Description: Description: Description: Strubs Missing (20% < ∅ < 40% < ∅ < 60% < ∅) Shrubs Missing (see above) Groundcover Plants Missing VF: Turf grass is normal. OS: No mowing, maintain origin Unhealthy / Damaged Overgrown / Invasive Vegetation VF: Mowtwice/year or more to maintain turf grass. OS: Idd Unauthorized Planting Description: Description: Permeat DESCRIPTION Missing / Non-Functional Description: Damaged Description: Damaged Description:	Plants in Observed: Observed: Observed: Plants in observed: Observed: Observed: Plants in observed: Plants	Inventory: Perstory. Specified: Specified: Specified: Yes/No Yes/No	with understor.	Total % of Plant Material Coverage:	
SCORE ① ○ ○ ○ ○ ○ ○ ○ ○ ○ ○ ○ ○ ○ ○ ○ ○ ○ ○	Plant Mate	DESCRIPTION Ponding Water (after dry weather) Bare Spots / Erosion Area: Trash / Debris / Sediment Other: Description: Pares Missing (20% < © < 40% < © < 60% < ©) Shrubs Missing Groundcover Plants Missing VF: Turf grass is normal. OS: No mowing. maintain origin Unhealthy / Damaged Overgrown / Invasive Vegetation VF: Mowthice/year or more to maintain turf grass. OS: Id Unauthorized Planting Description: Permeat DESCRIPTION Missing / Non-Functional Description: Damaged Description: Damaged Description: Description: Other: Description: Descripti	Plants in Observed: Observed: al forest unde entify invasive Require Inflow(s)	Inventory: Perstory. Specified: Specified: Specified: Yes/No Yes/No	with understor.	Total % of Plant Material Coverage:	
SCORE ① ○ ○ ○ ○ ○ ○ ○ ○ ○ ○ ○ ○ ○ ○ ○ ○ ○ ○	Plant Mate	DESCRIPTION Ponding Water (after dry weather) Bare Spots / Erosion Trash / Debris / Sediment Other: Description: Ponding Water (after dry weather) Description / Amount: Description: Description: Ponding (20% < @ < 40% < @ < 60% < @) Shrubs Missing (see above) Groundcover Plants Missing VF: Turf grass is normal. OS: No mowing, maintain origin Unhealthy / Damaged Overgrown / Invasive Vegetation VF: Mowtwice/year or more to maintain turf grass. OS: Idd Unauthorized Planting Description: Permeat DESCRIPTION Missing / Non-Functional Description: Description: Description: Description: Description / Amount: Overgrown Vegetation Other: Description: Description / Description / Amount: Overgrown Vegetation Description: Description: Description: Description: Permeat Description / Prescription / Prescription / Prescription: Description: Description: Description: Description / Prescription / Prescription / Prescription: Description: Description: Description: Description: Description: Permeat Description: Description: Description: Pipe Material: Pipe Material:	Plants in Observed: Observed: al forest unde entify invasive Require Inflow(s)	Inventory: Perstory. Specified: Specified: Specified: Yes/No Yes/No	with understor.	Total % of Plant Material Coverage:	
SCORE 0 0 0 0 0 0 0 0 0 0 0 0 0 0 0 0 0 0 0	Plant Mate	DESCRIPTION Ponding Water (after dry weather) Bare Spots / Erosion Area: Trash / Debris / Sediment Description / Amount: Other: Description: Trees Missing (20% < @ < 40% < @ < 60% < @) Shrubs Missing (see above) Groundcover Plants Missing VF: Turf grass is normal. OS: No mowing, maintain origin Unhealthy / Damaged Overgrown / Invasive Vegetation VF: Mowtwice/year or more to maintain turf grass. OS: Idi Unauthorized Planting Description: Permeat DESCRIPTION Missing / Non-Functional Description: Bare Spots / Erosion Area: Damaged Description Area: Description: Uner; Description Area: Description: Covergrown Vegetation Overgrown Vegetation Unauthorized Planting Description: Description: Description: Description: Trash / Debris / Sediment Description / Amount: Overgrown Vegetation Other: Description: Upstream DESCRIPTION End Type / Overland: Pipe Material: Pipe Size: Trash / Debris / Sediment Removal	Plants in Observed: Observed: al forest unde entify invasive Require Inflow(s)	Inventory: Perstory. Specified: Specified: Specified: Yes/No Yes/No	with understor.	Total % of Plant Material Coverage:	
SCORE 0 0 0 0 0 0 0 0 0 0 0 0 0 0 0 0 0 0 0	Plant Mate	DESCRIPTION Ponding Water (after dry weather) Bare Spots / Erosion Area: Trash / Debris / Sediment Description / Amount: Other: Description: Intal Trees Missing (20% < \$\times\$ < 40% < \$\times\$ < 60% < \$\times\$ Distribution Shrubs Missing (see above) Groundcover Plants Missing VF. Turf grass is normal. OS: No mowing, maintain origin Unhealthy / Damaged Overgrown / Invasive Vegetation VF: Mowthce/year or more to maintain turf grass. OS: Idd Unauthorized Planting Description: Permeat DESCRIPTION Missing / Non-Functional Description: Permeat Trash / Debris / Sediment Description / Amount: Overgrown Vegetation Other: Description: Upstream DESCRIPTION DESCRIPTION End Type / Overland: Pipe Material: Pipe Size: Trash / Debris / Sediment Removal Blockage (\$\tilde{O} < 25% < \$\tilde{O} < 75% < \tilde{O} < \tilde{O} < 50% < \tilde{O} < 0.00	Plants in Observed: Observed: al forest unde entify invasive Require Inflow(s)	Inventory: Perstory. Specified: Specified: Specified: Yes/No Yes/No	with understor.	Total % of Plant Material Coverage:	
SCORE ① ○ ○ ○ ① ② ○ ○ ○ ① ② ○ ○ ○ ① ② ○ ○ ○ ① ② ○ ○ ○ ① ② ○ ○ ○ ② ② ○ ○ ○ ② ② ○ ○ ○ SCORE ① ② ③ ○ ○ ② ② ○ ○ ○ ③ ② ○ ○ ○ ③ ② ○ ○ ○ ③ ② ○ ○ ○ ③ ② ○ ○ ○ ③ ② ○ ○ ○ ⑤ ② ○ ○ ○ ⑤ ② ○ ○ ○ ⑤ ② ○ ○ ○ ⑤ ② ○ ○ ○ ⑤ ② ○ ○ ○ ⑤ ② ○ ○ ○ ⑤ ② ○ ○ ○ ⑥ ② ○ ○ ○ ⑥ ② ○ ○ ○ ⑤ ② ○ ○ ○ ⑥ ② ○ ○ ○ ⑥ ② ○ ○ ○ ⑥ ② ○ ○ ○ ⑥ ② ○ ○ ○ ⑥ ② ○ ○ ○ ⑥ ② ○ ○ ○ ⑥ ② ○ ○ ○ ⑥ ② ○ ○ ○ ⑥ ② ○ ○ ○ ⑥ ② ○ ○ ○	Plant Mate	DESCRIPTION Ponding Water (after dry weather) Bare Spots / Erosion Area: Trash / Debris / Sediment Other: Description: Parash / Debris / Sediment Description: Parash / Debris / Sediment Description: Parash / Debris / Sediment Other: Description: Interest Missing (see above) Groundcover Plants Missing VF: Turf grass is normal. OS: No mowing, maintain origin Unhealthy / Damaged Overgrown / Invasive Vegetation VF: Mowthice/year or more to maintain turf grass. OS: Id Unauthorized Planting Description: Permeat DESCRIPTION Missing / Non-Functional Description: Damaged Description: Description: Description: Upstream DESCRIPTION DESCRIPTION Description: Description: Description: Description: Description: Upstream DESCRIPTION Description: Permeat Description: Description: Description: Description: Upstream DESCRIPTION End Type / Overland: Pipe Material: Pipe Size: Trash / Debris / Sediment Removal Blockage (Ø < 25% < Ø < 75% < Ø) Spalling / Deterioration	Plants in Observed: Observed: al forest unde entify invasive Require Inflow(s)	Inventory: Perstory. Specified: Specified: Specified: Yes/No Yes/No	with understor.	Total % of Plant Material Coverage:	
SCORE 0 0 0 0 0 0 0 0 0 0 0 0 0 0 0 0 0 0 0	Plant Mate	DESCRIPTION Ponding Water (after dry weather) Bare Spots / Erosion Area: Trash / Debris / Sediment Description / Amount: Other: Description: Intal Trees Missing (20% < \$\times\$ < 40% < \$\times\$ < 60% < \$\times\$ Distribution Shrubs Missing (see above) Groundcover Plants Missing VF. Turf grass is normal. OS: No mowing, maintain origin Unhealthy / Damaged Overgrown / Invasive Vegetation VF: Mowthce/year or more to maintain turf grass. OS: Idd Unauthorized Planting Description: Permeat DESCRIPTION Missing / Non-Functional Description: Permeat Trash / Debris / Sediment Description / Amount: Overgrown Vegetation Other: Description: Upstream DESCRIPTION DESCRIPTION End Type / Overland: Pipe Material: Pipe Size: Trash / Debris / Sediment Removal Blockage (\$\tilde{O} < 25% < \$\tilde{O} < 75% < \tilde{O} < \tilde{O} < 50% < \tilde{O} < 0.00	Plants in Observed: Observed: al forest unde entify invasive Require Inflow(s)	Inventory: Perstory. Specified: Specified: Specified: Yes/No Yes/No	with understor.	Total % of Plant Material Coverage:	

vegetateu Filter Str	p / Open Space Inspection	n Form		Pa	
Site ID:	Facility I	D:	Facility Name:		
			Outfall Structure		
Material:	Size:	End End of	Outrail Structure		
SCORE PHOTO		End Type:		COMMENTO (DIMENSIONO	
12308	Blockage	(3 < 25% < 2	< 759/ < @)	COMMENTS / DIMENSIONS	
023•⊗ 023•⊗	Trash / Debris / Sedime		~ 15% ~ (b)		
023•⊗ 023•⊗	Erosion / Undermining				
D23⊙⊗ D23⊙⊗	Spalling / Deterioration		Area:		
D23⊙⊗ D23⊙⊗	Separation / Misalignme				
0030⊗	Overgrown Vegetation				
00000	Manhole Condition	7 TICC RCIIIOVAI			
0030⊗	Ladder / Steps Condition	on			
023⊙⊗	Downstream Channel C				
023⊙⊗	Other:				
	•		Other		
SCORE PHOTO	DES	CRIPTION		LOCATION	
123⊙⊗	Encroachments				
123⊙⊗	Modifications				
123⊙⊗	Mosquito Habitat				
023⊙⊗	Evidence of Possible III	licit Discharge			
	(Email to report: stormwaterpollution@fairfaxcounty.gov)				

A-17: Vegetated Swale Inspection Form

	Ve	getated Swale Inspectio	n Form	Inspe	ector:		Cert ⊙
Grass	Channel,	Dry Swale, Wet Swale, and Regenerative S	tormwater Co	nveyance Inspe	ector:		Cert ⊙
	F	airfax County Maintenance and Stormwater Manageme	ent Division		Date:		
Site ID:		Facility ID: Fa	acility Name:				
Address:			ates / ParID :				
			shed: ① High	n Priority / Non-functi	District:		
		Functional? Yes No Scoring		lerate Priority / Appro		functional	
Sa	ore Totals:	F Prince Transfer Tra		Priority / Functional Priority / Continue Ro			
300	ore rotais.	1 2 3	1	Applicable	utine mainte	nance	
Notes / Sp	ecifications	Facility Spec	ific Info:				
Facility T	ype / Addi	Facility Info: Signs		Weather C	onditions		
SCORE	РНОТО	DESCRIPTION	Last Rainfall	Date:		Amount:	
3.0⊗		Facility Sign Data Source: Facility Labeling Current weather conditions?					
0.00		Facility Labeling Access		Conditions			
Access Co			ACCESS PRO	OBLEMS (Circle)		STEP (Circle	
New Acces	ss Comme	nts for EAM:		Gate / Fence Vegetation		dinate with C	
SCORE	РНОТО	DESCRIPTION	Equipment Ne		Request	Photos fror	n Owner
①		Overall Facility Access	Other:		C Other:	ontact MSM	D
123∙⊗		Component Access: Vegetate	d Swale		Otner:		
SCORE	РНОТО	DESCRIPTION		COMMENTS /	DIMENSIONS	S	
123 •⊗ 123 •⊗		Trash / Debris / Sediment Description / Amount:					
02308		Bare Spots / Erosion Area: Ponding Water (where not part of design)					
023⊙⊗		Other:					
① ⊙⊗	Check Da	ms Missing / Inconsistent with Plans	Observed:		Specified:		
0230⊗	,	Damaged	Observed.		ореспіец.		
023⊙⊗		Other:					
①		on Well / Cleanout(s) Missing / Not Found	# Observed:	ı	# Specified:		
① ⊙⊗		Cap Missing / Stuck	, obcorrou	ı	л ороспос.		
023⊙⊗		Water / Sediment Observed in Well?					
123∙⊗ 123∙⊗		Vegetation / External Obstructions Damaged					
023∙⊗		Other:					
123∙⊗	Plant Mate	Plan Trees Missing (20% < ∅ < 40% < ∅ < 60% < ∅)	Observed:	Specified:		Total %	of Plant
023⊙⊗		Shrubs Missing (see above)	Observed:	Specified:		Material C	
023⊙⊗		Groundcover Plants Missing (see above)	Observed:	Specified:			
123∙⊗ 123∙⊗		Wetland Vegetation Unhealthy / Damaged	Observed:	Specified:			
123∙⊗		Unauthorized Planting Description:					
<pre>①23.0⊗</pre>		Overgrown / Invasive Vegetation Other:					
00000		e Components					
023⊙⊗		Water Level Inconsistent with Plans					
023⊙⊗	Regenera	Other: tive Stormwater Conveyance Components					
023⊙⊗		Step Pool Condition					
123∙⊗ 123∙⊗		Riffle Condition Displaced Stones					
0230⊗		Root Wads and Other Woody Habitat Structures					
023⊙⊗		Other:					
SCORE	РНОТО	Upstream DESCRIPTION	Inflow(s)	2 3	4	5	6
JOORE		End Type / Overland:					
		Pipe Material:					
123∙⊗		Pipe Size: Trash / Debris / Sediment Removal					
023∙⊗		Blockage (∅ < 25% < ∅ < 75% < ∅)					
123∙⊗ 123∙⊗		Spalling / Deterioration Erosion / Undermining					
123·8		Overgrown Vegetation / Tree Removal					
023⊙⊗		Other:					
Tume(s):	Elow one-	Pre-Treatment / E			Othor		
SCORE	PHOTO	der / Forebay / Gravel diaphragm / Grass filter strip / Grass DESCRIPTION	charmer/Learscre	comments /		- S	
①		Missing / Non-Functional Description:					
<pre>①</pre>		Inconsistent with Plans (Area, Vertical Drop, etc.) Damage / Deterioration Description:	Observed:		Specified:		
0230⊗		Trash / Debris / Sediment Description / Amount:					
023⊙⊗		Other:					

Vegetated Swale Inspection Form Page 2 Site ID: Facility ID: Facility Name:					
		·			
Underdrain(s)					
Specified on Approved Plans?					
SCORE	РНОТО	DESCRIPTION	COMMENTS / DIMENSIONS		
•⊗		Missing			
023⊙⊗		3lockage (∅ < 25% < ∅ < 75% < ∅)			
)23⊙⊗		Spalling / Deterioration			
)23⊙⊗		Separation / Misaligned Joints			
0.200					
Outfall Structure					
Material:		Size: End Type:			
SCORE	РНОТО	DESCRIPTION COMMENTS / DIMENSIONS			
023⊙⊗		Blockage (∅ < 25% < ∅ < 75% < ∅)			
023⊙⊗		Trash / Debris / Sediment			
023⊙⊗		Erosion / Undermining Area:			
023⊙⊗		Spalling / Deterioration			
023⊙⊗		Separation / Misalignment			
023⊙⊗		Overgrown Vegetation / Tree Removal			
023⊙⊗		Manhole Condition			
023⊙⊗		Ladder / Steps Condition			
)23⊙⊗		Downstream Channel Condition			
02308		Other:			
		Ott	ner		
SCORE	рното	DESCRIPTION	LOCATION		
023⊙⊗		Encroachments	2007.1101		
00000		Modifications			
00000		Mosquito Habitat			
00000		Evidence of Possible Illicit Discharge			
		(Email to report: stormwaterpollution@fairfaxcounty.gov)			
NSPECTO	COMME				

Appendix B-Reporting Forms

B-1: Notice of Inspection (NOI)

The NOI is the full inspection report sent to a private facility owner, and it includes a cover letter, CAR, photos with orientation sketch, any applicable site plans, a copy of the PMA (if applicable), GIS map, a copy of the County Maintenance guidelines, and a blank MAR (for the owner to complete and return). As most components of the NOI are already described or attached in the Appendices, we will include samples of six cover letters, covering:

- Facilities without required maintenance and with an established PMA
- Facilities with recommended maintenance and with an established PMA
- Facilities with required maintenance and with an established PMA
- Facilities without required maintenance and without an established PMA
- Facilities with recommended maintenance and without an established PMA
- Facilities with required maintenance and without an established PMA

Cover Letter with PMA (No required maintenance)



County of Fairfax, Virginia

To protect and enrich the quality of life for the people, neighborhoods and diverse communities of Fairfax County

CERTIFIED LETTER

The Owner 1234 Everywhere Street Fairfax, VA 22033

Subject: Notice of Inspection of Privately Maintained Stormwater Management Facility

Reference: Site ID / Facility ID: S1234 / BR0056

Project / Plan No.: The Owner / 0102-SD-03-4

Location: 1234 Everywhere Street Tax Map No: 023.4 ((56)) () 0007

Dear Facility Owner:

As part of Fairfax County's stormwater management program, Maintenance and Stormwater Management Division (MSMD) inspects stormwater management facilities to ensure proper maintenance is performed and that the facility is functioning according to the approved design. The County performs maintenance inspections of stormwater management facilities to meet state and federal regulatory requirements and practice good environmental stewardship. As the owner of the above referenced facility, you are responsible for ensuring proper maintenance and functionality of the stormwater facility that serves your property.

On 10/16/2013, Fairfax County conducted a visual condition assessment of the above-referenced stormwater management facility. The purpose of this letter is to inform you of the inspection findings and any required maintenance activities that must be performed. The following are enclosed with this letter:

- Condition Assessment Report (CAR), including photos
- Copy of Approved Facility Plan Sheets
- Copy of Private Maintenance Agreement (Deed Book / Page: 12304 / 5607)
- Copy of Tax Map
- Copy of GIS Aerial Site Photo
- Maintenance Guidelines
- Maintenance Contractor List

The following observation was made during the 10/16/2013 inspection: Other than your normal routine maintenance, no additional maintenance activity appears to be needed at this time (see enclosed Condition Assessment Report). We thank you for maintaining this facility in good condition and look forward to your continued cooperation in protecting the waters of Fairfax County and the Chesapeake Bay.

The enclosed Private Maintenance Agreement ("PMA") governs the maintenance requirements for the stormwater management facility located on your property. The PMA was executed by the site developer/owner and the County to ensure proper functionality and regular maintenance for the life of the facility. This agreement runs with the land as part of the recorded deed and is binding upon all subsequent landowners of the property.

Department of Public Works and Environmental Services
Maintenance and Stormwater Management Division
10635 Wast Drive Fairfor, VA 22030 4229

10635 West Drive, Fairfax, VA 22030-4229 Phone: 703-877-2800, TTY: 711

Email: DPWES-MSMD-Inspections@fairfaxcounty.gov www.fairfaxcounty.gov/dpwes/stormwater/maintenance



Plan No: 0102-SD-03-4 Facility ID: BR0056 Page 2 of 2

Under the Fairfax County Stormwater Management Ordinance, the County is authorized to pursue enforcement against anyone who fails to maintain their stormwater management facility in accordance with the terms of the recorded PMA (Code of Fairfax County § 124-8-3(B)(vii)). Specifically, the County may seek civil penalties in an amount up to \$32,500 for each day that a violation exists (Code of Fairfax County § 124-8-3). Additionally, the County can take legal action to enforce the terms of the PMA.

Your cooperation is greatly appreciated and will help the County meet its regulatory requirements and achieve its goal of protecting its streams, rivers and the Chesapeake Bay. If you have any questions regarding the Condition Assessment Report, please contact Warren O'Hara or me at (703) 877-2800. For additional information on maintaining stormwater management facilities, please visit our Website at: www.fairfaxcounty.gov/dpwes/stormwater/maintenance.

Sincerely,

Todd Nelson, Chief Inspections and Enforcement Section

TLN/Company Initials Encl.: As Stated

cc: Chron Files & Facility Files

Cover Letter with PMA (with recommended maintenance)



County of Fairfax, Virginia

To protect and enrich the quality of life for the people, neighborhoods and diverse communities of Fairfax County

CERTIFIED LETTER

The Owner 1234 Universal Drive Chantilly, VA 20151

Subject: Notice of Inspection of Privately Maintained Stormwater Management Facility

Reference: Site ID / Facility ID: S1234 / WP0058

Project / Plan No.: The Owner / 2345-SP-06-7

Location: 1234 Universal Drive Tax Map No: 012.3 ((45)) () 0006

Dear Facility Owner:

As part of Fairfax County's stormwater management program, Maintenance and Stormwater Management Division (MSMD) inspects stormwater management facilities to ensure proper maintenance is performed and that the facility is functioning according to the approved design. The County performs maintenance inspections of stormwater management facilities to meet state and federal regulatory requirements and practice good environmental stewardship. As the owner of the above-referenced facility, you are responsible for ensuring proper maintenance and functionality of the stormwater facility that serves your property.

On 10/22/2014, Fairfax County conducted a visual condition assessment of the above-referenced stormwater management facility. The purpose of this letter is to inform you of the inspection findings and any required maintenance activities that must be performed. The following are enclosed with this letter:

- Condition Assessment Report (CAR), including photos
- Copy of Approved Facility Plan Sheets
- Copy of Private Maintenance Agreement (Deed Book / Page: 12345 / 0006)
- Copy of Tax Map
- Copy of GIS Aerial Site Photo
- Maintenance Guidelines
- Maintenance Contractor List
- Maintenance Activity Report (MAR)

The following observation was made during the 10/22/2014 inspection: Maintenance is recommended to ensure continued functionality of the facility (see enclosed Condition Assessment Report). Failure to perform timely maintenance may lead to greater expense in the future.

The enclosed Private Maintenance Agreement ("PMA") governs the maintenance requirements for the stormwater management facility located on your property. The PMA was executed by the site developer/owner and the County to ensure proper functionality and regular maintenance for the life of the facility. This agreement runs with the land as part of the recorded deed and is binding upon all subsequent landowners of the property.

Department of Public Works and Environmental Services Maintenance and Stormwater Management Division 10635 West Drive, Fairfax, VA 22030-4229

'est Drive, Fairfax, VA 22030-4229 Phone: 703-877-2800, TTY: 711

Email: DPWES-MSMD-Inspections@fairfaxcounty.gov www.fairfaxcounty.gov/dpwes/stormwater/maintenance



Plan No: 2345-SP-06-7 Facility ID: WP0058

Page 2 of 2

Under the Fairfax County Stormwater Management Ordinance, the County is authorized to pursue enforcement against anyone who fails to maintain their stormwater management facility in accordance with the terms of the recorded PMA (Code of Fairfax County § 124-8-3(B)(vii)). Specifically, the County may seek civil penalties in an amount up to \$32,500 for each day that a violation exists (Code of Fairfax County § 124-8-3). Additionally, the County can take legal action to enforce the terms of the PMA.

The enclosed stormwater management guidelines are provided to you as a courtesy and are based on general knowledge of maintenance required for these types of facilities. The guidelines are not meant to replace or supersede any specific recommendations offered by a qualified professional. MSMD requests that a responsible party perform the recommended maintenance to ensure continued functionality of the facility. Should you choose to perform the recommended maintenance, please complete the attached Maintenance Activity Report form and submit it to this office.

Your cooperation is greatly appreciated and will help the County meet its regulatory requirements and achieve its goal of protecting its streams, rivers and the Chesapeake Bay. If you have any questions regarding the Condition Assessment Report, please contact **Warren O'Hara** or me at (703) 877-2800. For additional information on maintaining stormwater management facilities, please visit our Website at: www.fairfaxcounty.gov/dpwes/stormwater/maintenance.

Sincerely,

Todd Nelson, Chief Inspections and Enforcement Section

TLN/Company Initials Encl.: As Stated

cc: Chron Files & Facility Files

Cover Letter with PMA (with required maintenance)



County of Fairfax, Virginia

To protect and enrich the quality of life for the people, neighborhoods and diverse communities of Fairfax County

CERTIFIED LETTER

The Owner 1234 Main Street Alexandria, VA 22306

Subject: Notice of Inspection of Privately Maintained Stormwater Management Facility

Reference: Site ID / Facility ID: \$1234 / BR0012

Project / Plan No.: The Owner / 1234-SP-05-6

Location: 1234 Main Street Tax Map No: 012.3 ((45)) () 0006

Dear Facility Owner:

As part of Fairfax County's stormwater management program, Maintenance and Stormwater Management Division (MSMD) inspects stormwater management facilities to ensure proper maintenance is performed and that the facility is functioning according to the approved design. The County performs maintenance inspections of stormwater management facilities to meet state and federal regulatory requirements and practice good environmental stewardship. As the owner of the above-referenced facility, you are responsible for ensuring proper maintenance and functionality of the stormwater facility that serves your property.

On 10/4/2016, Fairfax County conducted a visual condition assessment of the above-referenced stormwater management facility. The purpose of this letter is to inform you of the inspection findings and any required maintenance activities that must be performed. The following are enclosed with this letter:

- Condition Assessment Report (CAR), including photos
- Copy of Approved Facility Plan Sheets
- Copy of Private Maintenance Agreement (Deed Book / Page: 12345 / 6000)
- Copy of Tax Map
- Copy of GIS Aerial Site Photo
- Maintenance Guidelines
- Maintenance Contractor List
- Maintenance Activity Report (MAR)

The following observation was made during the 10/4/2016 inspection: Immediate maintenance is required to restore proper functionality of the facility. Failure to comply will result in a Notice of Violation (Article 8 of the Stormwater Management Ordinance).

The enclosed Private Maintenance Agreement ("PMA") governs the maintenance requirements for the stormwater management facility located on your property. The PMA was executed by the site developer/owner and the County to ensure proper functionality and regular maintenance for the life of the facility. This agreement runs with the land as part of the recorded deed and is binding upon all subsequent landowners of the property.

Department of Public Works and Environmental Services
Maintenance and Stormwater Management Division
10625 West Drive Friday, VA 22020 4220

10635 West Drive, Fairfax, VA 22030-4229 Phone: 703-877-2800, TTY: 711

Email: DPWES-MSMD-Inspections@fairfaxcounty.gov www.fairfaxcounty.gov/dpwes/stormwater/maintenance



Plan No: 1234-SP-05-6 Facility ID: BR0012

Page 2 of 2

Under the Fairfax County Stormwater Management Ordinance, the County is authorized to pursue enforcement against anyone who fails to maintain their stormwater management facility in accordance with the terms of the recorded PMA (Code of Fairfax County § 124-8-3(B)(vii)). Specifically, the County may seek civil penalties in an amount up to \$32,500 for each day that a violation exists (Code of Fairfax County § 124-8-3). Additionally, the County can take legal action to enforce the terms of the PMA.

The enclosed stormwater management guidelines are provided to you as a courtesy and are based on general knowledge of maintenance required for these types of facilities. The guidelines are not meant to replace or supersede any specific recommendations offered by a qualified professional. MSMD requests that a responsible party respond to this letter in writing within 45 days of your receipt of this letter using the attached Maintenance Activity Report form (Attn: Private Inspection & Enforcement Program).

To ensure that your response is complete, please note the following:

- Reference your Site ID and Facility ID in all verbal and written correspondence
- The MAR must be completed and signed for the facility listed above
- The MAR must address each maintenance issue described in the CAR
- Please include photos, invoices, contracts, proposals, and/or work plans with the MAR
- Relaying this information via phone does not substitute for completion of the form
- No extensions will be granted
- All work must be completed in order to be closed

Your cooperation is greatly appreciated and will help the County meet its regulatory requirements and achieve its goal of protecting its streams, rivers and the Chesapeake Bay. If you have any questions regarding the Condition Assessment Report, please contact Warren O'Hara or me at (703) 877-2800. For additional information on maintaining stormwater management facilities, please visit our Website at: www.fairfaxcounty.gov/dpwes/stormwater/maintenance.

Sincerely,

Todd Nelson, Chief Inspections and Enforcement Section

TLN/Company Initials Encl.: As Stated

cc: Chron Files & Facility Files

Cover Letter without PMA (No required maintenance)



County of Fairfax, Virginia

To protect and enrich the quality of life for the people, neighborhoods and diverse communities of Fairfax County

CERTIFIED LETTER

Owner HOA 1230 Beta Court Chantilly, VA 20151

Subject: Notice of Inspection of Privately Maintained Stormwater Management Facility

Reference: Site ID / Facility ID: S2345 / WP0123

Project / Plan No.: Owner Sec. 1 / 1234-SD-05-6

Location: 1230 Beta Court Tax Map No: 034.5 ((67)) () F1

Dear Facility Owner:

As part of Fairfax County's stormwater management program, Maintenance and Stormwater Management Division (MSMD) inspects stormwater management facilities to ensure proper maintenance is performed and that the facility is functioning according to the approved design. The County performs maintenance inspections of stormwater management facilities to meet state and federal regulatory requirements and practice good environmental stewardship. As the owner of the above referenced facility, you are responsible for ensuring proper maintenance and functionality of the stormwater facility that serves your property.

On 4/22/2016, Fairfax County conducted a visual condition assessment of the above-referenced stormwater management facility. The purpose of this letter is to inform you of the inspection findings and any required maintenance activities that must be performed. The following are enclosed with this letter:

- Condition Assessment Report (CAR), including photos
- Copy of Approved Facility Plan Sheets
- Copy of Tax Map
- · Copy of GIS Aerial Site Photo
- Maintenance Guidelines
- · Maintenance Contractor List

The following observation was made during the 4/22/2016 inspection: Other than your normal routine maintenance, no additional maintenance activity appears to be needed at this time (see enclosed Condition Assessment Report). We thank you for maintaining this facility in good condition and look forward to your continued cooperation in protecting the waters of Fairfax County and the Chesapeake Bay.

The above-referenced stormwater management facility was constructed as part of a site plan approved by Fairfax County, the approval of which was contingent upon compliance with site development requirements related to the management of stormwater. Under Fairfax County Zoning Ordinance ("Zoning Ordinance") §§ 18-901(1) and 17-108(6) you are required to maintain the stormwater management facility in a condition that is consistent with the approved site plan. Failure to do so is a violation of the Zoning Ordinance.

Department of Public Works and Environmental Services Maintenance and Stormwater Management Division 10635 West Drive, Fairfax, VA 22030-4229

Phone: 703-877-2800, TTY: 711

Email: DPWES-MSMD-Inspections@fairfaxcounty.gov www.fairfaxcounty.gov/dpwes/stormwater/maintenance



Plan No: 1234-SP-05-6 Facility ID: WP0123 Page 2 of 2

Your cooperation is greatly appreciated and will help the County meet its regulatory requirements and achieve its goal of protecting its streams, rivers and the Chesapeake Bay. If you have any questions regarding the Condition Assessment Report, please contact **Warren O'Hara** or me at (703) 877-2800. For additional information on maintaining stormwater management facilities, please visit our Website at: www.fairfaxcounty.gov/dpwes/stormwater/maintenance.

Sincerely,

Todd Nelson, Chief Inspections and Enforcement Section

TLN/Company Initials Encl.: As Stated

cc: Chron Files & Facility Files

Cover Letter without PMA (with recommended maintenance)



County of Fairfax, Virginia

To protect and enrich the quality of life for the people, neighborhoods and diverse communities of Fairfax County

CERTIFIED LETTER

The Owner 1234 Everywhere Street Fairfax, VA 22030

Subject: Notice of Inspection of Privately Maintained Stormwater Management Facility

Reference: Site ID / Facility ID: \$3456 / TR0789

Project / Plan No.: The Owner/ 1234-INF-05

Location: 1234 Everywhere Street Tax Map No: 045.6 ((07)) () 0008

Dear Facility Owner:

As part of Fairfax County's stormwater management program, Maintenance and Stormwater Management Division (MSMD) inspects stormwater management facilities to ensure proper maintenance is performed and that the facility is functioning according to the approved design. The County performs maintenance inspections of stormwater management facilities to meet state and federal regulatory requirements and practice good environmental stewardship. As the owner of the above-referenced facility, you are responsible for ensuring proper maintenance and functionality of the stormwater facility that serves your property.

On 11/24/2015, Fairfax County conducted a visual condition assessment of the above-referenced stormwater management facility. The purpose of this letter is to inform you of the inspection findings and any required maintenance activities that must be performed. The following are enclosed with this letter:

- Condition Assessment Report (CAR), including photos
- Copy of Approved Facility Plan Sheets
- Copy of Tax Map
- Copy of GIS Aerial Site Photo
- Maintenance Guidelines
- Maintenance Contractor List
- Maintenance Activity Report (MAR)

The following observation was made during the 11/24/2015 inspection: Maintenance is recommended to ensure continued functionality of the facility (see enclosed Condition Assessment Report). Failure to perform timely maintenance may lead to greater expense in the future.

The above-referenced stormwater management facility was constructed as part of a site plan approved by Fairfax County, the approval of which was contingent upon compliance with site development requirements related to the management of stormwater. Under Fairfax County Zoning Ordinance ("Zoning Ordinance") §§ 18-901(1) and 17-108(6) you are required to maintain the stormwater management facility in a condition that is consistent with the approved site plan. Failure to do so is a violation of the Zoning Ordinance.

Department of Public Works and Environmental Services Maintenance and Stormwater Management Division

10635 West Drive, Fairfax, VA 22030-4229 Phone: 703-877-2800, TTY: 711

Email: DPWES-MSMD-Inspections@fairfaxcounty.gov www.fairfaxcounty.gov/dpwes/stormwater/maintenance



Plan No: 1234-INF-05 Facility ID: TR0789 Page 2 of 2

The enclosed stormwater management guidelines are provided to you as a courtesy and are based on general knowledge of maintenance required for these types of facilities. The guidelines are not meant to replace or supersede any specific recommendations offered by a qualified professional. MSMD requests that a responsible party perform the recommended maintenance to ensure continued functionality of the facility. Should you choose to perform the recommended maintenance, please complete the attached Maintenance Activity Report form and submit it to this office.

Your cooperation is greatly appreciated and will help the County meet its regulatory requirements and achieve its goal of protecting its streams, rivers and the Chesapeake Bay. If you have any questions regarding the Condition Assessment Report, please contact **Warren O'Hara** or me at (703) 877-2800. For additional information on maintaining stormwater management facilities, please visit our Website at: www.fairfaxcounty.gov/dpwes/stormwater/maintenance.

Sincerely,

Todd Nelson, Chief Inspections and Enforcement Section

TLN/Company Initials Encl.: As Stated

cc: Chron Files & Facility Files

Cover Letter without PMA (with required maintenance)



County of Fairfax, Virginia

To protect and enrich the quality of life for the people, neighborhoods and diverse communities of Fairfax County

CERTIFIED LETTER

The Owner 2345 Beta Drive Annandale, VA 22003

Subject: Notice of Inspection of Privately Maintained Stormwater Management Facility

Reference: Site ID / Facility ID: S1234 / DP0789

Project / Plan No.: The Owner / 4567-PI-08

Location: 2345 Beta Drive Tax Map No: 012.3 ((45)) () A

Dear Facility Owner:

As part of Fairfax County's stormwater management program, Maintenance and Stormwater Management Division (MSMD) inspects stormwater management facilities to ensure proper maintenance is performed and that the facility is functioning according to the approved design. The County performs maintenance inspections of stormwater management facilities to meet state and federal regulatory requirements and practice good environmental stewardship. As the owner of the above-referenced facility, you are responsible for ensuring proper maintenance and functionality of the stormwater facility that serves your property.

On 11/13/2013, Fairfax County conducted a visual condition assessment of the above-referenced stormwater management facility. The purpose of this letter is to inform you of the inspection findings and any required maintenance activities that must be performed. The following are enclosed with this letter:

- Condition Assessment Report (CAR), including photos
- Copy of Approved Facility Plan Sheets
- Copy of Tax Map
- Copy of GIS Aerial Site Photo
- Maintenance Guidelines
- Maintenance Contractor List
- Maintenance Activity Report (MAR)

The following observation was made during the 11/13/2013 inspection: Immediate maintenance is required to restore proper functionality of the facility. Failure to comply will result in a Notice of Violation (17-108(6) and 18-901(1) of the Zoning Ordinance).

The above-referenced stormwater management facility was constructed as part of a site plan approved by Fairfax County, the approval of which was contingent upon compliance with site development requirements related to the management of stormwater. Under Fairfax County Zoning Ordinance ("Zoning Ordinance") §§ 18-901(1) and 17-108(6) you are required to maintain the stormwater management facility in a condition that is consistent with the approved site plan. Failure to do so is a violation of the Zoning Ordinance.

Department of Public Works and Environmental Services
Maintenance and Stormwater Management Division
10635 West Drive Fairfax VA 22030-4229

10635 West Drive, Fairfax, VA 22030-4229 Phone: 703-877-2800, TTY: 711

Email: DPWES-MSMD-Inspections@fairfaxcounty.gov www.fairfaxcounty.gov/dpwes/stormwater/maintenance



Plan No: 4567-PI-08 Facility ID: DP0456 Page 2 of 2

The enclosed stormwater management guidelines are provided to you as a courtesy and are based on general knowledge of maintenance required for these types of facilities. The guidelines are not meant to replace or supersede any specific recommendations offered by a qualified professional. MSMD requests that a responsible party respond to this letter in writing within 45 days of your receipt of this letter using the attached Maintenance Activity Report form (Attn: Private Inspection & Enforcement Program).

To ensure that your response is complete, please note the following:

- Reference your Site ID and Facility ID in all verbal and written correspondence
- The MAR must be completed and signed for the facility listed above
- The MAR must address each maintenance issue described in the CAR
- Please include photos, invoices, contracts, proposals, and/or work plans with the MAR
 Relaying this information via phone does not substitute for completion of the form
- Relaying this information via phone does not substitute for completion of the form
- No extensions will be granted
- All work must be completed in order to be closed

Your cooperation is greatly appreciated and will help the County meet its regulatory requirements and achieve its goal of protecting its streams, rivers and the Chesapeake Bay. If you have any questions regarding the Condition Assessment Report, please contact Warren O'Hara or me at (703) 877-2800. For additional information on maintaining stormwater management facilities, please visit our Website at: www.fairfaxcounty.gov/dpwes/stormwater/maintenance.

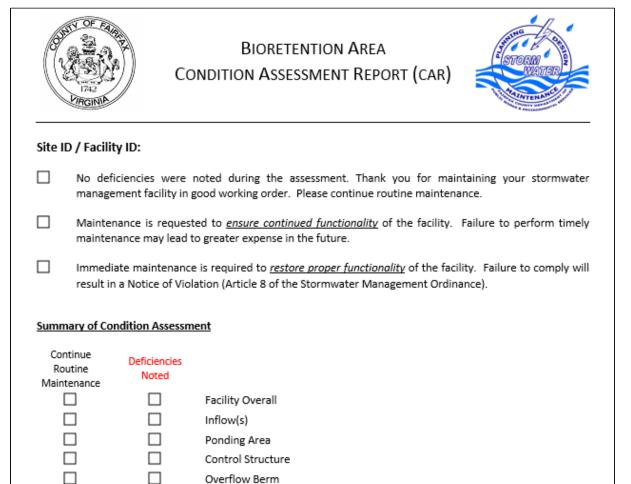
Sincerely,

Todd Nelson, Chief Inspections and Enforcement Section

TLN/Company Initials Encl.: As Stated

Chron Files & Facility Files

B-2: Condition Assessment Report (CAR)-this is an example using a Bioretention BMP



This stormwater management Condition Assessment Report (CAR) offers a "point-in-time" representation of observed conditions at the facility and is not intended to provide any information regarding the functional integrity of the structure nor provide warranty as to present or future structure condition or performance. The CAR is not meant to replace or supersede any specific recommendation offered by a qualified professional.

Underdrain(s) and Principal Spillway Pipe

Outfall

B-3: Maintenance and Activity Report (MAR)



MAINTENANCE ACTIVITY REPORT

(Response requested within 45 days of receipt)



According to County records you are the current owner of a privately maintained stormwater management facility that had deficiencies at the time of an inspection on ____ . This standard Maintenance Activity Report is requested as part of the private inspection/enforcement process. Failure to complete this form in a timely manner could result in a non-compliance status which could lead to enforcement activities.

Complete this form legibly in ink and mail or email to the following address within 45 days of receipt.

Please reference your Site ID and Facility ID in all correspondence

Attn: Visual Condition Assessment Program Department of Public Works and Environmental Services Maintenance and Stormwater Management Division 10635 West Drive Fairfax, Virginia 22030 TEL: 703-877-2800

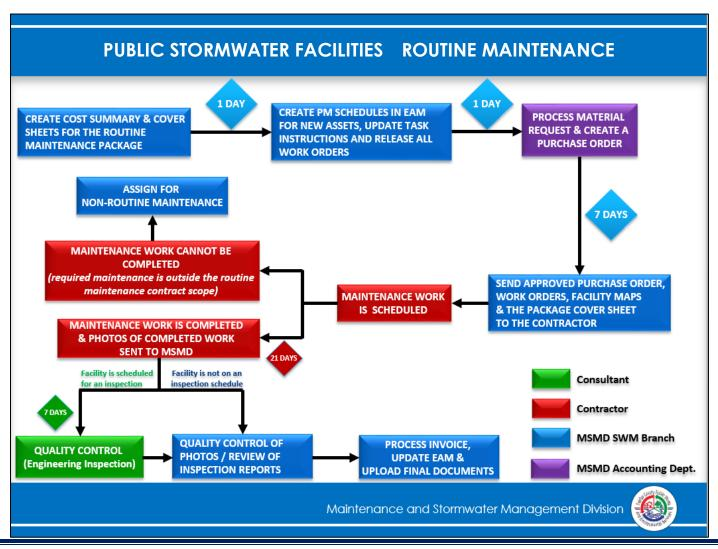
Facility Information (as shown on plan of record):
Project:
Plan No:
Location:
Tax Map:
Site ID / Facility ID:
Watershed:

Company:		
Name: Company: Address:		
Company:		
Address:		
Phone:		
Fax:		
Email:		
	Date Completed	Cost
additional anges		
anonional space.		
additional space.		
statements above are true to	o the best of my k	nowledg
statements above are true to	o the best of my k	nowledg
	Email: mpleted tenance performed or planned	mpleted Date

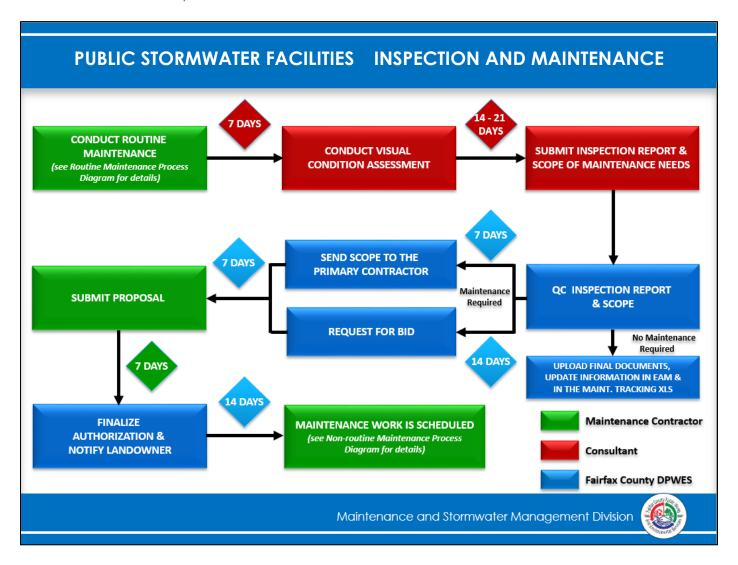
- Virginia Stormwater Management Program (VSMP) (§9VAC25-870)
- Virginia Chesapeake Bay Preservation Act (§9VAC25-830)
- Federal Clean Water Act/Section 402-(P) enabling the National Pollution Discharge Elimination System under which Fairfax County is required to meet Federal mandates as required by the Municipal Separate Storm Sewer System (MS4) Permit #: VA0088587

Appendix C-Work Flow Process Charts

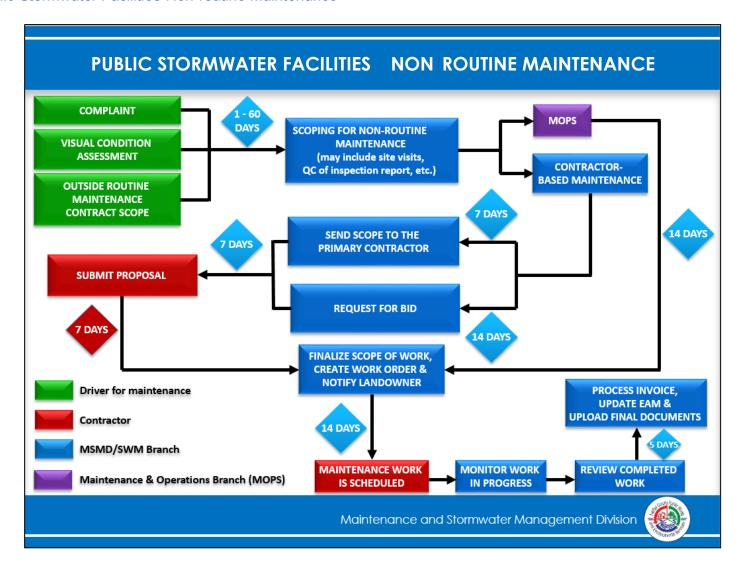
C-1: Public Stormwater Facilities-Routine Maintenance



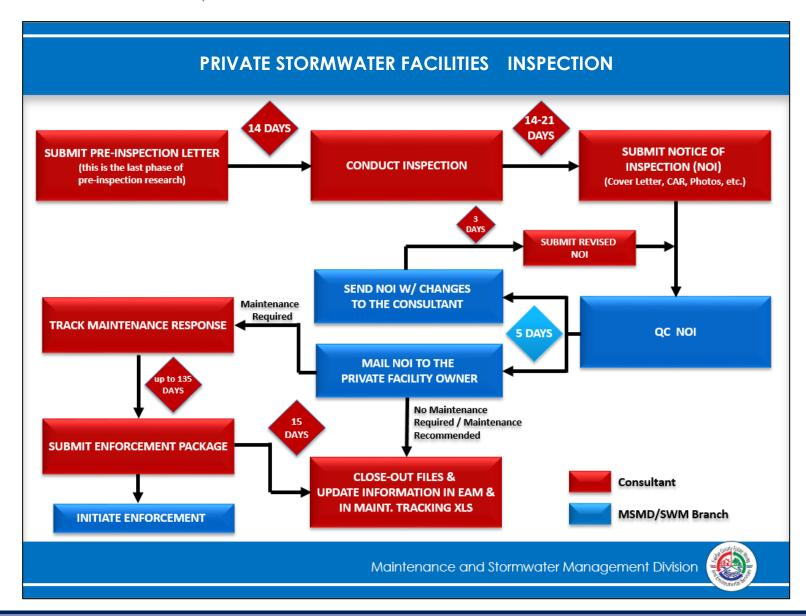
C-2: Public Stormwater Facilities-Inspection and Maintenance



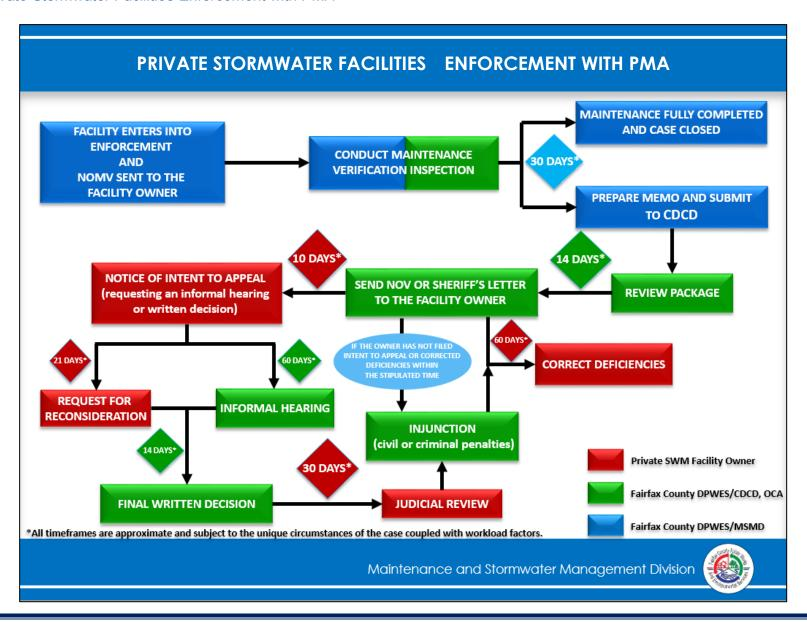
C-3: Public Stormwater Facilities-Non-routine Maintenance



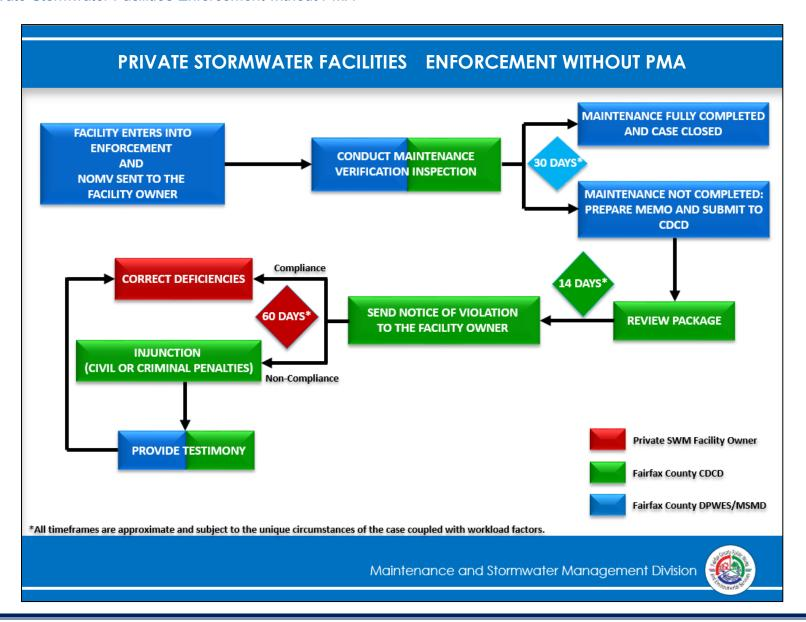
C-4: Private Stormwater Facilities-Inspection



C-5: Private Stormwater Facilities-Enforcement with PMA



C-6: Private Stormwater Facilities-Enforcement without PMA



Field Inspections and Reporting Policies and Procedures

January 2016 Revised April 2017 Revised April 2020 Revised June 2021

Prepared by:



Fairfax County Department of Public Works and Environmental Services (DPWES)
Maintenance and Stormwater Management Division (MSMD)
10635 West Drive
Fairfax, Virginia 22030

In consultation with:



GKY & Associates, Inc. 4229 Lafayette Center Drive Suite 1850 Chantilly, VA 20151

Field Inspections and Reporting Policies and Procedures

Table of Contents

1 Introduction	1
1.1 Time Estimates	1
2 Field Equipment and Documentation	3
2.1 Public Facility Inspection Folders	5
3 Safety, Training, and Public Relations	5
3.1 Safety	5
3.2 Confined Spaces	6
3.3 Environmental Factors	6
3.4 Traffic Hazards	6
3.5 Active Construction Zones	7
3.6 Slip / Trip / Fall Hazards	7
3.7 Lifting Technique	7
3.8 Heat / Cold Stress	7
3.9 Training	7
3.10 Public Relations	7
4 Inspection Procedure	8
4.1 Inspection Form	9
4.2 Photo Log	10
4.3 Possible Illicit Discharges / Public Hazards	14
4.4 Field Documentation	144
5 Public Report Submittal	155
5.1 Public Facility Electronic documents	155
5.2 EAM updates	166
6 Private Inspection Reporting	16
6.1 Photos, with Orientation Sketch and Captions	166
6.2 Condition Assessment Report (CAR)	19
6.3 Assembling the Report Bundle	211
6.4 Inaccessible Facilities	222
6.5 Report Quality Assurance/Quality Control (QA/QC)	222
6.6 Private Report Submittal	233
7 Sample Bioretention Facility Inspection Form	255

1 Introduction

Field inspections and reporting compiles information about the operational health and maintenance needs for a stormwater control measure (SCM), i.e. facility(ies). SCMs may include a stormwater management facility or best management practice (BMP). The goal of this document is to provide a standardized approach to conducting field inspections and reporting to ensure consistency amongst all inspectors and contractors.

The field inspection and reporting task has two main purposes:

- 1. To record the current condition of the facility as compared to the design condition, and
- 2. To report that condition clearly to the facility owner, either public or private.

Please note that public facility inspections may also require taking measurements of specific maintenance items and preparing a scope of work narrative. Those items are discussed in the Field Measurements and Work Order Preparation guide.

1.1 Time Estimates

The following time estimates may be considered as averages for use in generating estimates for field inspection tasks (i.e., preparation time, field time requirements per facility type, and reporting and submittal); individual facilities may take more or less time than what is noted here.

Table 1a-Time estimates for Public Facility Field Inspections and Reporting

In Office Prep Time				
N	Maintenance Responsibility	Prep Time Estimate (per facility)		
Public	Facilities	10 min.		
		Field Time		
	Facility Type	Field Time Estimate (person-hours) ¹		
AS	Amended Soil	1.5		
BR	Bioretention Area	2.0		
CS	Cistern	1.5		
FTW	Floating Treatment Wetland	2.0		
DP	Regional Dry Pond	3.5		
DF	Non-Regional Dry Pond	3.5		
GR	Green Roof	2.0		
MB	Manufactured BMP	2.5		
OS	Open Space Areas	2.0		
PL	Parking Lot Detention	2.0		
PP	Permeable Pavement	2.0		
RF	Reforestation	2.0		
RT	Rooftop Detention	3.0		
SF	Sand Filter	2.5		
TF	Tree Filter	2.0		
TR	Infiltration Trench	2.0		
UG	Underground Storage/Detention	2.5		
VS	Vegetated Swale	2.0		
WL	Constructed Wetland	3.0		
WP	Wet Pond	4.0		
WS	Wet Swales	2.0		
		Reporting and Submittal Time		
N	Maintenance Responsibility	Reporting and Submittal Time Estimate (per facility) ²		
Public	Facilities	0.5 - 1 hr.		

Field Inspections and Reporting Policies and Procedures

Table 1b-Time estimates for Private Facility Field Inspections and Reporting

Table 1b-1ime estimates for Private Facility Field Inspections and Reporting				
	4. 1. 4	In Office Prep Time		
	Maintenance Responsibility	Prep Time Estimate (per facility)		
Private	Facilities	10 min.		
		Field Time		
	Facility Type	Field Time Estimate (person-hours) ¹		
BR	Bioretention Area	2.5		
CS	Cistern	2.0		
DP	Regional Dry Pond	3.0		
DP	Non-Regional Dry Pond	3.0		
GR	Green Roof	2.5		
MB	Manufactured BMP	3.0		
PL	Parking Lot	2.5		
PP	Permeable Pavement	2.5		
RF	Reforestation	2.5		
RT	Rooftop	3.5		
SF	Sand Filter	3.0		
TF	Tree Filter	2.5		
TR	Infiltration Trench	2.5		
UG	Underground Detention	3.0		
VF	Vegetated Filter Strip	2.5		
VS	Vegetated Swale	2.5		
WL	Constructed Wetland	3.5		
WP	Wet Pond	3.5		
		Reporting and Submittal Time		
N	Maintenance Responsibility	Reporting and Submittal Time Estimate (per facility) ²		
	Facilities	3 hours		

¹ This time includes time to perform the inspection plus 0.5 hours per facility to QC the actual inspection results.

¹ This time includes time to perform the inspection plus 0.5 hours per facility to QC the actual inspection results.

 $^{^{2}}$ For ponds, the one hour includes 0.5 hours to develop the report and 0.5 hours to QC the report; for non-ponds, the 0.5 hours includes 0.25 hours to develop the report and 0.25 hours to QC the report.

² The three hours includes 2.5 hours to develop the report and 0.5 hour to QC the report. Includes creating the envelope and postal tracking material.

2 Field Equipment and Documentation

The following tables outline recommended field equipment, safety related equipment, and field documentation necessary for conducting inspections of facilities. Though not intended to be all-inclusive or limiting, these lists may be used as a reference when assembling an inspection 'field kit'.

The following field equipment is recommended for conducting inspections of facilities:

Table 2-General Field Equipment

Field Equipment	Qty / Team	Purpose
Digital camera (with flash and	1	Document facility conditions, potential maintenance issues and
timer)	'	the inspection process
Extra batteries for digital camera	2+ sets	Replacement for depleted batteries
Telescoping monopole (6')	1	Inspect interior of underground facilities, riser structures and other stormwater structures
Painter's pole with camera adapter (16')	1	Inspect interior of deep underground facilities and stormwater structures, as well as large riser structures
Manhole hook and/or magnetic manhole puller	1	Remove manhole covers
Crowbar (prybar)	1	Assist in removing large manhole covers
3 lb. hammer	1	Loosen stuck manhole covers
Bilco door key	1	Open Bilco access doors
Flat Head screwdriver	1	Remove Bilco door screws
Socket set with ratchet	1	Remove non-standard Bilco door screws and bolts on access doors
Channel Locks (Large)	1	Open observation / cleanout wells, and assists in opening Bilco access doors
Fiberglass probing rod	1	Determine the presence (or absence) of subsurface gravel, especially for soil-topped trenches
Tape measure (25')	1	Confirm facility dimensions (overall size, orifice/pipe diameters,
Open reel tape measure (100')	1	etc.) and measure areas of maintenance concern (erosion, bar spots)
Flash light with extra batteries	1	Illuminate interior of underground facilities and stormwater structures
Machete (optional)	1	Clear vegetation to permit facility access
Ladder (for some rooftops)	1	Reaching rooftops externally
Writing utensils (pens suggested)	2-3	Record facility conditions, potential maintenance issues and
Clipboard	1	document inspection process
Flagging tape	2 rolls	Clearly identify maintenance issues and areas of concern (bare
Survey flags	50	spots, erosion, potential hazards, etc.)
Wood survey stakes	20	
GPS navigation device, or GPS- enabled smartphone	1	Assist with navigation and the location of facilities

The safety equipment contained in Table 3 below is recommended for conducting inspections of facilities. Additional information on safety equipment and procedures can be found in Section 3 of this document.

Field Inspections and Reporting Policies and Procedures

Table 3-Important Safety Equipment

Safety Equipment	Qty / Team	Purpose
Hard hats	1 / person	To be used when inspecting facilities in the vicinity of light construction activity, utility work or tree trimming
Steel toe boots	1 pair / person	Protect feet and toes from manhole lids; also slips, trips and falls
Class 3 high-visibility vests	1 / person	Visibility in high-traffic areas
Work gloves (optional)	1 pair / person	Protect hands from cuts/abrasions when opening manholes and other access doors, as well as insects
Traffic cones	2+	Cordon off areas surrounding facilities where vehicular traffic is a concern (i.e. parking lots, travel ways)
Insect repellent	1	Protect against ticks, mosquitos, flies and other insects
Tick-repellent clothing] '	encountered during field inspections
Sunscreen	1	Protect against sunburn
First aid kit	1	Emergency situations and addressing minor injuries
Fairfax County emergency services contact info	1	Contact information for use in the event of an emergency
Cellphone	1	Calling contractor office, MSMD, or emergency services

The documentation contained in Table 4 and Table 5 below outline the general and facility specific documents that should also be carried at all times while in the field.

Table 4-General Documentation

General Documentation	Qty / Team	Purpose
Fairfax County identification	1+	Identify inspectors when engaging property owners/managers and other citizens
Fairfax County vehicle, or 'Stormwater Inspection' vehicle magnet	1	Identify vehicles used for field inspections
Fairfax County MSMD business cards	50	Provide MSMD contact information to property owners/managers and other citizens upon request
Contractor 'Field Inspector' business cards (if applicable)	50	Provide contractor contact information to property owners/managers and other citizens upon request (if applicable)
Fairfax County MSMD pamphlets	50	Provide MSMD program information to property owners/managers and other citizens upon request
Generic pre-inspection letter (for privately-maintained facilities)	20	Inform property owners and tenants of our purposes on the site. The facility-specific pre-inspection letter should also be available in the inspection folder.
Blank forms for "Non-Entry Confined Space Photographic Assessment"	50	Document atmospheric testing at confined spaces. Use 1 form for each facility where confined spaces are opened, and remember not to bodily enter the confined space.

Observations made during field inspections are recorded using standard inspection forms developed for each type of facility. In order to conduct comprehensive facility inspections and complete these forms, it may be necessary to utilize documentation (including approved plan sets and previous inspection reports) obtained during the pre-inspection phase of the process outlined in the Pre-Inspection Research guide. Hard copy documentation obtained in Pre-Inspection Research should accompany inspection teams on all site visits.

Field Inspections and Reporting Policies and Procedures

Table 5-Facility-Specific Documentation

Facility Specific Documentation	Qty / team	Purpose
Inspection folder	1 / facility	Prepared during Phase 1 for privately-maintained facilities, or following the steps below for publicly-maintained facilities
Facility inspection route map	1	Provide turn-by-turn directions to facilities scheduled for inspection each day

2.1 Public Facility Inspection Folders

Hard copy inspection folders for public facilities are for short-term use only, holding only the documentation needed by or generated by the inspector. Legal-size manila folders are recommended, in order to fit the legal-size inspection forms, with labels containing both site ID and facility ID. The following documents should be included in the hard copy inspection folders prior to going out for inspection:

- Inspector-Plans.pdf and GIS.pdf. These documents may be found in the Fixed_References folder for
 each site. Both documents are generated as part of the public facility pre-inspection and should be
 available for every site. If they are not available, a GIS print may be made from ArcGIS for inspection
 purposes only, and individual plan sheets may be selected for printing from the plan scans that are
 available.
- Infor-EAM[™] Database Print. A print of the facility's information from Infor-EAM[™], including from the Infor-EAM[™] Comments tab.
- Inspection Form and Photo Log. Inspection form and photo log templates may be found on the county server, J:\STW\SWM_Branch_Assets\Main\Private\Templates\Inspection Forms. There is a choice whether to use the linked inspection forms or copy the templates to a different location and process them as a batch. Please note that Infor-EAM™ comments, which can be very helpful, are not automatically shown on the linked inspection form.

For sites with multiple facilities, documents shared by those multiple facilities only need to be printed once and stored in any one of the facility folders taken out to the field that day.

3 Safety, Training, and Public Relations

Safety, proper training and good public relations are vital parts of stormwater fieldwork, including the inspections. Although they may not appear to contribute directly to the final report and submittal, these three items help ensure the safety of the inspectors and the cooperation of the public.

3.1 Safety

Field teams should be conscious of health and safety policies and procedures, and mindful of the potential hazards associated with the inspection of facilities. Field teams must consist of at least two people, for safety reasons. While this section offers a summary of the principal safety hazards that may be encountered in the field, other hazards do exist that are not listed here. In all cases inspectors should use common sense and strive to keep themselves and their partner(s) out of harm's way.

3.2 Confined Spaces

Confined spaces should not be physically entered for these inspections. The inspectors should not enter any manholes, underground chambers, or pipes as part of this work, nor allow any part of their bodies to enter. Any confined space entry that may be required shall be performed by properly qualified and permitted county staff or contractor. Short training sessions are available online to help inspectors identify and avoid entering confined spaces; one example is at https://www.hazmatschool.com/osha-confined-space-safety-training-1289/.

Photographs may be taken in confined spaces by attaching the camera to a standard monopole or longer painter's pole with camera attachment .

3.3 Environmental Factors

During field activities inspectors may encounter the following environmental factors that pose health and safety issues:

Ticks: Ticks can transmit several serious illnesses such as Lyme disease. Tick-repellent spray and/or clothing is strongly recommended. Inspectors should also regularly check themselves for ticks and remove any that are found. Information is available online on tick identification, removal, and related disease symptoms and treatment, see http://www.fairfaxcounty.gov/hd/westnile/lyme-disease.htm.

Spiders: Black widow and other spiders have been found inside several facilities located throughout Fairfax County, including inside Bilco doors near the handles. Extra care, and the use of gloves and tools, should be used during the opening of manholes and Bilco doors.

Insects: Mosquitos and other insects may be encountered during field activities. Insect repellent is recommended to help prevent West Nile Virus.

Snakes and other Wild Animals: Copperheads and other species of poisonous snakes live in the wild in this area. Inspectors should keep an eye out during field activities and avoid contact with snakes and all other wild animals and seek medical attention in the case of any bites. Some wild mammals may carry rabies; information about rabies may be found at https://www.fairfaxcounty.gov/health/rabies.

Unleashed Pets: Always check for dogs and other pets before entering fenced yards. If pets are present, ask the owner to remove or leash the animal and do not enter until pets are secure. Use extra care upon entering and exiting properties to ensure that you do not leave a gate open or allow pets to escape.

Poison Ivy: Some people are highly allergic to poison ivy, which is a common weed found in Fairfax County. Any inspector who is allergic should know how to identify the plant and avoid contact with it.

3.4 Traffic Hazards

All team members must wear high-visibility (Class 3) vests at all times during inspections.

Many facilities are located in and under parking lots or near roadways. Cones, and the inspection vehicle itself, may be used to keep traffic away from parking lot manholes and Bilco doors. Inspectors must consider parking lot traffic patterns before setting up the cones, and avoid blocking the main drive aisles if traffic has no other way to go. Local shop managers can be helpful in advising on traffic patterns, sometimes suggesting coming in the early morning when the lot is less busy. When inspecting facilities near parking lots and roads, at least one of the team members should be on the lookout and ready to warn the others about traffic hazards. Facility inspections should not involve crossing multiple lanes of traffic, especially during high-traffic times and main arteries. If a facility is located in a dangerous area, consult with your supervisor and with MSMD staff for special instruction before proceeding with a possibly-hazardous inspection.

3.5 Active Construction Zones

If the facility is located in an active construction zone, take a couple of overall photos and call your supervisor before proceeding. Most likely the site is under bond and will not be within the jurisdiction of MSMD until the project is completed and the bond is released.

3.6 Slip / Trip / Fall Hazards

Many facilities require inspectors to do multiple activities at once and traverse difficult terrain. Inspectors must be aware of their surroundings and the terrain. Step carefully, watching out for holes, steep slopes, uneven terrain, and other fall and trip hazards while performing inspections.

3.7 Lifting Technique

Many facilities require inspectors to remove manhole covers, open Bilco Doors, and lift other heavy items. All lifting of these items must be done with the legs, not the back. In addition, the use of a manhole hook and other tools should be considered to assist in the lifting process. It is important to remember to not place fingers or toes under the manhole lid or other heavy items at any time during the inspection.

3.8 Heat / Cold Stress

Stormwater inspections occur at all times throughout the year. Inspectors should be aware of the weather conditions and wear the proper work attire for the weather, taking into consideration the potential for sudden changes. Extreme heat or cold is dangerous; inspectors should limit the amount of time exposed to extreme temperatures, be sure to stay hydrated, and monitor their physical condition and that of their teammate(s).

3.9 Training

State regulations require at least one of the inspectors on an inspection team to be certified by the Virginia Department of Environmental Quality (DEQ) as a Stormwater Management Inspector. Taking the Virginia DEQ Inspector for Stormwater Management course is required to gain the eventual certification. MSMD annually offers its own inspection training geared specifically to this program.

3.10 Public Relations

Although not usually a safety hazard, public relations are extremely important. Inspectors must remember that while in the field they are representatives of the County; courtesy and politeness are required.

Upon arrival at each facility, the inspectors should check in with the owner or other on-site personnel whenever feasible and present their County provided credentials. Copies of the facility documents may be left with facility owners or managers if requested. If no one is available, leave business cards and a copy of the generic preinspection letter at the door and proceed with the inspection. Note: For facilities with Private Maintenance Agreements (PMA), the inspectors are simply providing the owner/operator with notification of the inspection, not necessarily asking permission to perform the inspection. For facilities without a PMA or to access areas behind a "No Trespassing" sign, the inspection team shall gain permission to perform an inspection of the facility from a responsible person. Take note of the person who gave permission to access. In both cases, if the owner objects or threatens the inspection team, leave the property and report the problem to your supervisor. The County has other ways of gaining access to the site; there is no need for the inspectors to put themselves at risk trying to force the issue. If assistance from a non-threatening owner is needed to access the

facility, for example with moving equipment that may be parked over the access doors, be polite and courteous in requesting that assistance.

4 Inspection Procedure

Upon arriving at a given site, the field team should inspect each facility following the procedure outlined below:

- Read the facility comments included in the Infor-EAM™ printout and provided in the inspection folder. The comments
 may include special site-specific notes regarding location of the facility on the property, access, ownership and/or
 maintenance notes.
- 2. Check in with the property owner, manager, or tenant.
 - a. Introduce yourselves as County representatives, inform them of the inspection and explain the purpose of the visit. Ask for permission to perform the inspection and take note of the person allowing access. If requested, inspectors should provide a copy of the pre-inspection letter and business cards with MSMD contact information, as well as contractor business cards if applicable.
 - b. Fairfax County Contractor identification should be plainly displayed at all times during the inspection. All inspection equipment (e.g., manhole hook, crowbar, etc.) should remain in the vehicle until after interaction with property owners, property managers, residents, or security. Inspection teams should be mindful of interaction with the general public and should be polite, courteous and professional at all times.
 - c. If there is objection from property owners, property managers, residents or security, inspectors should leave the property, record details of the interaction and report the problem to their supervisor and MSMD.
 - d. Check-in is required for school sites, child care centers, and assisted living communities. Check-out may also be required, depending on the site.
 - i. Fairfax County Public Schools (FCPS) requires each inspector to enter through Door #1 and proceed to the main office. There, they should request the "Maintenance Log" and sign in with proper ID. Inspection staff may need the assistance of FCPS staff to unlock gates or other points of entry. If so, they should request their assistance at that time. Prior to leaving the school, inspectors should proceed back to the main office to sign out of the Maintenance Log.
 - e. Always knock on the door or ring the doorbell for private residential lot inspections. If no one is available, inspectors should leave the generic pre-inspection letter and business cards at the door and proceed with the inspection only if a PMA exists and there is not a posted "No Trespassing" sign visible.
 - f. High-security sites may require advance notification and background checks. Those sites may also prohibit photography at the site; in such cases they usually provide their own photographer and send the pictures to the inspectors digitally after the inspection. Special site security arrangements should be noted in the Infor-EAM™ access comments.
 - g. For privately-maintained facilities, attempt to confirm the mailing address with the owner or property manager, either from the Infor-EAM™ printout or the signed pre-inspection letter. Address verification is especially important in cases when the mailing address was not successfully identified during the pre-inspection research.
- 3. Visually locate the facility, checking for any hazards or conditions that prohibit full access to the facility. Use the plan sheets and aerial imagery in the inspection folder to help identify the facility.
 - a. Check for overall facility accessibility.
 - i. If the facility is inaccessible due to overgrown vegetation, locked gates, parked cars, or is otherwise unable to be reached, photograph the obstacles and record them on the inspection form.
 - ii. The owner or other on-site personnel, if available, may be able to help open gates or move parked cars.
 - b. Survey the surrounding area for any potential hazards, including those mentioned in Section 3 Safety.
 - i. Proceed with the inspection to the extent that it is safe to do so. If conditions exist such that the team is not confident an inspection can be conducted without risk of injury, fully document and photograph those conditions and end the inspection.

- ii. Any condition that presents an active hazard to the public should be immediately communicated to MSMD so that the hazard may be remedied as soon as practicable. Examples include missing manhole covers and dams that appear to be actively failing. In addition, the inspection team should mark off the area as best as possible using stakes and flagging to discourage entry by the public.
- iii. If the facility is located in an active construction zone, take a couple of overall photos and then call your supervisor before proceeding. Construction activities usually lead to research as discussed in Anomalies section of the Pre-Inspection Research SOP.
- iv. Potentially hazardous conditions, even if they do not prevent inspection at this time, should be added either to the Access Comments field or to the Comments tab in Infor-EAMTM.
- c. Fully document any and all conditions that prevent full inspection of the facility.
- 4. Complete required documentation
 - a. Document inspectors' last names, inspection date, and weather information on the form.
 - b. Complete a rough (not-to-scale, but legible) sketch that identifies the pertinent components of the facility.
 - c. Photograph the facility sign (for publicly-maintained facilities) or the inspection form. Write that photo number down as the first photo in the photo log; it serves as an easy way to sort photos by facility later.
- 5. Continue taking photos of the facility and completing the Photo Log, as discussed further in the Section 4.2.
- 6. Note and score any maintenance items on the inspection form.
- 7. Take any measurements required by the inspection form, such as inflow pipe diameters or the sizes of detention device openings. These required measurements vary by facility type; follow what is required for each particular form.
- 8. For public facilities, take any additional measurements needed to generate the work order, as specified in the Field Measurements and Work Order Preparation document.
- 9. Make sure all documents are complete before moving on to the next facility.

4.1 Inspection Form

MSMD has created an inspection form for each facility type, with unique sections and maintenance items. A sample inspection form for bioretention is included in Section 7 of this document. Inspection form templates for each facility type can be found at *J:\STW\SWM_Branch_Assets\Main\Private\Templates\Inspection Forms*.

All inspection forms include the following sections:

Header

The form Header holds the site ID, facility ID, plan name, address, and other identifying information. Inspectors must add their last name, certification information and the inspection date.

Facility Functionality

The Facility Functionality rating scores the facility as a whole as either functional (with or without maintenance required, as indicated by the score totals) or as non-functional.

Score Totals

The Score Total boxes are for counting how many maintenance items were given each score. The Score Totals are filled out last, after quality control of the inspection has been performed in the office.

Notes / Specifications

The Notes / Specifications at the top of the form may be filled out in the office before the inspection to include information from the Infor-EAM™ Comments tab or any other information identified as valuable for the inspection team.

Signs

The Signs sections is intended for publicly-maintained facilities, especially ponds, which should have a warning sign and a facility sign identifying the facility ID, watershed, and phone number for the public to call with questions or complaints. This section may be skipped or marked N/A for privately-maintained facilities.

Weather Conditions

Weather Conditions, listed in a section near the top of the form, are important for judging whether water ponding within the facility is indicative of a blockage or other problem, or is just the temporary result of recent rainfall.

Maintenance Items

Facility-specific Maintenance Items, organized into sections based on location within that type of facility. Maintenance item scores range from $\mathbf{1}$ (①, severe, high priority) to $\mathbf{3}$ (③, relatively minor, lower priority) with a \odot being used for items that do not currently need maintenance, i.e. "Continue Routine Maintenance". Some maintenance items may be only ① or \odot ; for example either the well cap is missing (①) or it is not (\odot).

Other

Non-Location-Specific "Other" items include problems that may be noted with Encroachments, Facility Modifications, Mosquito Habitat, or any Evidence of a suspect flow that may indicate a Possible Illicit Discharge. Information is included on the form to remind the inspectors who to **contact if a possible illicit discharge is observed**.

Inspector Comments

Inspector Comments may be added at the bottom of the sheet or for specific maintenance items. *More text is better than not enough.* Anything that may be questioned later should be clarified further on the inspection form. Space for writing is available for all maintenance items, and its use is encouraged.

General Notes Regarding Form Completion:

It should be noted that there will be times that non-standard maintenance problems that don't fit elsewhere, general access notes, information provided by the owner while on-site, and anything else of interest should be written in the generic Inspector Comments box at the bottom of the form.

Not all form sections apply to all facilities of that type; if a section does not apply, then you may write "N/A" in the comments for that section. Otherwise every maintenance item should be marked either with a score number or with the \odot .

Inflows, roof drains, and scuppers have **multiple columns** for their maintenance items. Because each facility is likely to have more than one inflow, or for a rooftop more than one roof drain, these columns allow for the individual components to be scored separately. Space is also provided for each inflow's pipe size and type, to help identify the inflow from just the inspection form without needing an orientation sketch.

4.2 Photo Log

A photo log should be completed in the field for each facility. Photo numbers from the camera and corresponding to the file names for the JPG photos are to be written on the left side of the photo log. In addition, a caption or description of each photo; location of the photo; direction the camera is pointing (North (N), South (S), East (E), West (W), upstream (U/S), downstream (D/S), toward the orifice, etc.); and any maintenance problems visible in that photo should be documented. A sketch of the facility should be drawn in the area at the bottom of the photo log. Structures in the sketch should be labeled based on the structure numbers shown on the plans, if that can be done

conveniently, or given other identifying labels by the inspectors. For example, the inspectors may label Roof Drain 1 (RD1), Manhole 2 (MH2), Bilco 3, and Inflow 4 on the sketch. Structure labeling by function (e.g., control structure, outfall, riser, etc.) is also helpful. Overland inflows should also be included in the sketch, as non-facility-specific maintenance items. These may include an animal hole on the dam embankment or sediment on only part of the pond floor; items whose location is important but not confined to specific structure point.

General guidelines, for all facility types...

- Inspectors should take an 'overall' photo of the facility. This photo should show the extent of the facility
 in perspective to the residence(s) or building(s) located on the property. For large facilities, taking
 occasional overall photos between closer photos can help orient the owner when they later read the
 report. Another "overall" photo may be taken last, looking in the opposite direction as the initial overall
 photo.
- Inspect <u>all</u> facility components. Following the sections on the inspection form may be helpful to ensure that all components are reviewed.
- Each deficiency noted on the inspection form should be documented by at least one supporting photo.
- Any access problems, even if they are not considered maintenance deficiencies, also need to be documented by one or more photos to adequately show the problem.
- For complex facilities, consider labeling photo numbers and the direction the photo was taken in the facility sketch. Photo log captions should describe any identified issues, any problem(s) with the structure, and the direction/orientation of the photo, where appropriate.

Following are lists of the items that shall be photographed at each type of facility. The lists should serve as a starting point and are not intended to be all-inclusive as additional photos may be useful in many cases.

BR: Bioretention

- Access
- Overall view(s), preferably from multiple vantage points.
- Close-up of mulch condition.
- Count the plants and compare to the landscape plan.
- Check the ponding depth and area; photograph the overflow berm.
- Observation well(s) or cleanout(s): overall and looking inside. (Note if the cap cannot be removed.)
- All inflows.
- Control structure / outfall structure, if specified in the plans.

DP / WP: Ponds

- Access.
- Overall view(s), preferably from multiple vantage points.
- Riser / Control structure: overall, orifice and lower trash rack close-ups, looking down into the structure, U/S toward the low-flow orifice, and D/S along the PSP, as well as any other problems noted directly around the structure.
- Dam Embankment: overall views of the entire dam, and closer photos of any problems such as erosion or animal holes.
- Emergency Spillway.
- Outfall: as seen from the top of the dam embankment, structure exterior, inside the outfall looking along the PSP, and D/S from the outfall. Get a close-up of any undermining problems.
- Pond trickle ditch and any sediment build-up on the pond floor.
- All inflows, both piped and overland. Take an overall photo of each inflow looking U/S, inside the pipe, and D/S.

MB: Manufactured BMPs

Manufactured BMP inspections will vary depending on the exact facility type. Refer to the plans or to information from the manufacturer for more details about each specific facility.

- Access.
- Overall view(s).
- Open any other available access ports to the underground chamber or detention pipes: photograph overall, down, U/S, D/S.
- Outfall structure: overall, down, U/S, D/S.

PP: Permeable Pavement

- Access.
- Overall view(s).
- Photograph the infiltration test infiltration (5-gallon bucket of water poured over facility).
- Any problems noted.

PL: Parking Lot Detention

- Access.
- Overall view(s).
- Control structure overall.
- Control structure close-up, emphasizing the control orifice, weir, or other flow control device.
- Looking inside the control structure and along all attached underground pipes.
- Outfall structure: overall, down, U/S, D/S.

RT: Rooftop Detention

- Access.
- Overall view(s).
- Each roof drain. While overall and down-the-pipe photos may occasionally be useful for roof drains, the most important photo for each roof drain is a close-up of the detention device. The picture is clearer if the debris cage can be temporarily removed.
- Each scupper, viewed from near the roof surface to see scupper height off the surface. A tape measure may be included in these photos.

SF: Sand Filters

- Access.
- Overall view(s).
- Open any available access ports: photograph overall, down, U/S, D/S.
 - Note the chamber where each photo is taken: sedimentation chamber, filter chamber, or clearwell.
- Dewatering drain in the clearwell chamber; it should be <u>closed.</u>
- Outfall structure: overall, down, U/S, D/S.

TF: Tree Filters

- Access.
- Overall view(s).
- Inside the throat. Trash and debris should be clearly documented on the inspection form; they do not always show up well in the photos.
- Inside the top grate.

• Overflow structure / outfall: overall, down, U/S, D/S.

TR: Trenches

This list applies to most infiltration trench facilities. A trench facility with larger perforated pipes and no surface gravel may be inspected as an UG (Underground Detention) facility, discussed next. Such underground infiltration trenches are sometimes abbreviated to as "TRUG" facilities in County documentation, as they combine aspects of both underground detention and gravel trench infiltration. For surface trenches and small on-site residential trenches:

- Access.
- Overall view(s).
- Any surface gravel; scratch or bore to check for sediment build-up below the top layer of gravel.
- Test for gravel below grassed surfaces using the probing rod; photograph this and note the depth at which gravel was detected.
- Observation well(s) or cleanout(s): overall and looking inside. (Note if the cap cannot be removed.)
- For trenches on residential lots; photograph all easily-accessible roof downspouts. Often the trench is designed to receive flow underground through perforated extensions of the roof downspouts; if the downspouts exit on the ground surface then the trench may not be functioning properly. Compare each facility to its individual design plans.
- Control structure and/or outfall structure: photograph fully if specified on plans.

UG: Underground Detention

- Access.
- Overall view(s).
- Control structure, both the U/S and D/S sides. Get photos overall, looking down, upstream, and downstream, from both sides of the weir wall, if one exists. Especially attempt a close-up of the low-flow orifice, usually at the base of the weir wall.
- Open any other available access ports to the underground chamber or detention pipes: photograph overall, down, U/S, D/S.
- Outfall structure: overall, down, U/S, D/S.

VS: Vegetated Swales

- Access.
- Overall view(s).
- Swale, looking U/S and D/S.
- Check dams, as specified on plans.
- Curb cuts or other inflows.
- Plantings.
- Outfall and control structures, if specified.

WL: Constructed Wetlands

- All items listed for ponds.
- Photograph and note wetland vegetation as compared to the facility planting plan and detail enhanced maintenance features (micropools, forebays, etc.) within the pond floor.

4.3 Possible Illicit Discharges / Public Hazards

While in the field inspectors may notice indication of possible illicit discharges. Illicit discharges are flows that look or smell unusual, oil or grease stains, or human activities such as dumping. If the inspectors notice something indicative of an illicit discharge, or something otherwise unusual that they think warrants special investigation, then they should use the online reporting form (https://fairfaxcounty-639180.workflowcloud.com/forms/fc87b0ec-aaa6-4a34-b06d-a88398672eb2) to notify the Stormwater Planning Division. They may also be notified via email at DPWESSTWStormwaterPollution@fairfaxcounty.gov from the field to report what they see.

The inspectors may also notice conditions that represent public safety hazards: actively failing dam embankments, fall hazards, or missing/loose manhole covers. **Any condition that presents an active hazard to the public should be immediately phoned in to MSMD.** The area should also be marked off with stakes and flagging, if possible.

4.4 Field Documentation

The inspector should always plan to spend a few minutes per facility at the end of the day to review documentation for possible omissions.

At the completion of each field day the inspectors should download and process the photos for all facilities:

- 1. Download the photos from the camera to your computer.
- 2. Rotate and lighten the photos as needed.
 - a. All photos should appear upright on the computer screen.
 - b. Proper lightening using photo-editing software can bring out a lot of details that may not otherwise be visible in under-lit underground photos.
- 3. Sort the photos by site and facility ID.

Then the inspectors should check and complete the documentation for each facility as follows:

- 1. Go through the photos for each facility, comparing them to the photo log.
 - a. Delete blank or duplicate photos, updating the photo log as needed.
 - b. Look for deficiencies that were not visible or missed in the field, such as spalling on the interior of structures or pipe separation on the inside of a pipe, scoring them on the inspection form accordingly.
- 2. Review all marked inspection items, checking that the photo numbers on the inspection form are correct.
- 3. Count the number of deficiencies scored "1", "2", and "3" and fill in the appropriate space(s) at the top of the inspection form.
- 4. Score the facility as a whole as "Functional" or "Non-Functional."

5 Public Report Submittal

The public facility report is intended to provide the MSMD with an understanding of maintenance items for each facility. The following submittal items are required for publicly owned and operated facility inspections:

- Electronic document submittal on the J:\ drive.
- Infor-EAMTM updates.
- Work order scope of work narrative.

Refer to the Field Measurements and Work Order Preparation document for more detailed information on developing and delivering the work order narrative. The other public submittal components are detailed below. No hardcopy submittal is required for regular inspections of publicly-maintained facilities.

5.1 Public Facility Electronic documents

The electronic documents, listed below, should be grouped into a folder named by the facility ID and the date. For example, the inspection for 1492DP from 4/15/2013 would be filed in a folder named 1492DP_2013-04-15_Inspection. The folder will eventually be saved under the Photos & Inspections folder for that facility, as shown Figure 1. but for submittal should be filed in photo in the J:\STW\SWM_Branch_Assets\Main\!PublicInspections_DropBox.

- Scanned inspection form.
- Scanned photo log.
- JPG photo files.

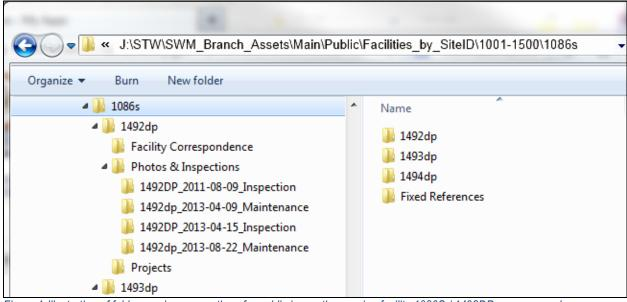


Figure 1-Illustration of folder naming conventions for public inspections, using facility 1086S / 1492DP as an example.

5.2 EAM updates

Update the following fields in Infor-EAM™ as detailed below for each inspected facility:

- Last Inspection Date: date of the inspection.
- Previous Inspection: cut the value that was in the Last Inspection Date field and paste here.
- Inspection Team: county inspectors enter their initials; contractors enter their company's initials.

Occasionally the Infor-EAM™ Comments tab or the Access Comments field may need to be updated as well, based on special conditions that the inspectors find in the field.

6 Private Inspection Reporting

Report development is a lengthier process for the privately owned and operated facilities than for the public facilities. The private facility report is intended to make the maintenance issues clearly understandable to a layperson, the facility owner, and at the same time adequately convey to that person that maintenance of that facility is required. The most important parts of the private inspection report are the condition assessment report (CAR) and the related photos with captions, as these are where the inspection results are directly shown. Other documents will be attached later to fill out the report; the entire completed bundle must be consistent in conveying the facility's maintenance needs to the owner.

6.1 Photos, with Orientation Sketch and Captions

A photo log for each facility inspected must be prepared and submitted with the reports and includes a facility sketch and applicable photos as described above in Section 4.2 - 4.2 Photo **Log**. This photo log is the same for both public and private inspections. However, the photo log for private inspections is not sent to the private facility owner. Instead, the photos with their captions are presented in a clearly readable format that will help guide the owner to a clear understanding of the facility layout and maintenance items.

A sketch and photos taken of the facility are inserted into a Microsoft PowerPoint template which is found at *J:\STW\SWM_Branch_Assets\Main\Private\Templates\Standard Photos Template with sketch.ppt*. Copy the template from the location above and paste it into the facility specific folder and edit it there; **do not make changes directly to the template**. The final document should be named with the naming convention: SiteID FacilityID PHOTOS.ppt.

The template is formatted to allow for a facility sketch on the first page and four (4) photos to fit on each subsequent page with a caption for each photo as depicted below in Figure 0- and Figure 3-. Upon completing this activity the following should be modified for each facility:

- Update the header on each slide to show the correct site ID, facility ID, and inspection date (using Find / Replace All can help with ensuring that all headers throughout the document are updated).
- Create or insert an Orientation Sketch of the facility on the first page of the PowerPoint.
- Add a caption to each photo providing a complete description of each photograph's subject, the general direction in which the photo was taken, and a description of any observed deficiencies. Deficiencies may be circled or otherwise highlighted on the photos if they are not easily visible to a layperson.

As provided above, the first page of the PowerPoint template is reserved for the facility sketch. The sketch must be easily-read, with enough surrounding details (e.g., buildings, roads, parking lots) to orient the reader. All facility components referred to in the later photo captions must be so labeled on the sketch. The facility itself must also be clearly outlined and labeled. The sketch format is flexible; popular options range from using the sketch tools within PowerPoint to using GIS points and labels with aerial Pictometry imagery as the background. For some small facilities you may even use one of the inspection overall photos, if it shows the whole facility and the facility components are easily visible.

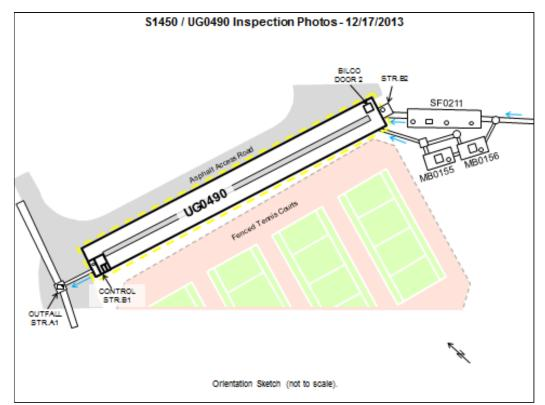


Figure 0-Orientation sketch example generated with the PowerPoint sketch tools.

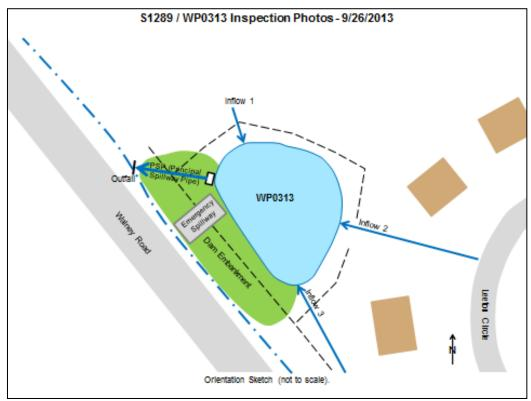


Figure 3-Orientation sketch example generated with the PowerPoint sketch tools.

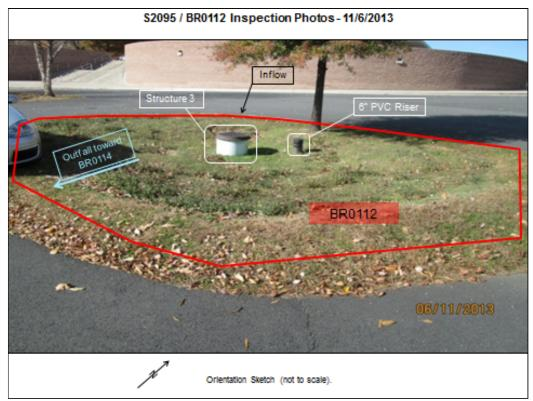


Figure 4-Orientation sketch example using an overall photo of the facility.



Figure 1-Orientation sketch example generated from GIS.

Here is an example layout showing the standard template of four photos with captions, slide header, and optional highlighting and labeling added.




Figure 2-Example PowerPoint PHOTOS slide with captions.

6.2 Condition Assessment Report (CAR)

Standard CAR forms (based on the facility type) can be found at <code>J:\STW\SWM_Branch_Assets\Main\Private\Templates\Condition Assessment Reports</code>. Each facility type has its own CAR template. Follow the same procedure as for the PHOTOS.ppt template and copy and paste the template to the facility's folder and edit it there. Take care not to make changes to the original template. The final document should be named with the following naming convention: SiteID_FacilityID_CAR.docx. An example completed CAR in shown in Figure 3.

For each facility the following should be completed in the CAR:

- 1. Fill out the site ID and facility ID at the top each page.
- 2. For items that require maintenance within each section ...
 - a. Check the box by double-clicking. (NOTE: Hidden text may be viewed using the Show/Hide (¶) button on the toolbar. When Show All is turned on then the hidden text will appear with a dotted underline. Select the bullet-point / paragraph that you want to un-hide, and open the Font dialog box, either from the toolbar or by pressing Control + D. Uncheck the 'Hidden' box to un-hide that text and make it visible for printing.).

- Add the photo number from the PowerPoint presentation (not the JPG number from the photo log), either with italics or with yellow highlighting to make it stand out more. For example: See photo #2.
- c. Add any additional text needed to clarify the problem. Custom text added by the inspectors should be made Italics to differentiate it from standard CAR template text. For example, for missing plants: Three (3) trees were specified in the approved facility plan but only one (1) was found on site.
- d. Bold the whole item.
- 3. Some older CAR templates include a "no additional maintenance is needed" item within each section. Check this box if it applies for the section, but do not bold it.
- 4. For the first-page summary section, check the boxes summarizing whether maintenance is needed or not for each facility section.
- 5. Within the overall facility summary, check the box indicating whether the facility is functional or not and whether maintenance is needed. Bold that entire checked item.

All maintenance items noted on the inspection form should be either included in the CAR or noted as "minor" problems in the photo captions. For example, if some sediment was noted but it was not judged by the inspectors to require cleaning, they may choose to include it in the photo caption: "Minor sediment build-up was noted on some portions of the pond floor."



Figure 3-Example Condition Assessment Report.

6.3 Assembling the Report Bundle

Additional items, listed below, need to be attached to the CAR and PHOTOS.ppt to complete the mailing bundle for each site. Note that several of the additional attachments are only needed once per site (rather than for each facility). Those attachments should be included with only the first facility of the site, and then not listed at all on subsequent cover letters. The approved site plan, PMA, tax map, and GIS are usually only needed once per site. One copy of the maintenance guidelines is needed for each type of facility on the site, and should be included with the first facility of that type.

The following are the additional attachments that need to be attached to the report in accordance with the directions provided:

- 1. Cover letter: Standard templates for the cover letter (depending on whether a facility has a PMA or not and whether maintenance is required or not) can be found at J:\STW\SWM_Branch_Assets\Main\Private\Templates\Cover Letter. Be sure to include the facility ID in both places where it's called for, and check that the header on the second page, and all mail merge fields on the first page are properly updated. The Cover Letter should be date stamped once the electronic review is complete as discussed in section 6.6.
- 2. CAR: discussed in Section 6.2.
- 3. Photos with orientation sketch: discussed in Section 6.1.
- 4. Copy of Approved Plans: found in the electronic Fixed References folder. A discussion of which sheets should be included can be found in the Pre-Inspection Research guide.
- 5. Copy of PMA (if available): found in the electronic Fixed References folder. The PMA and the Maintenance Guidelines are the only documents in the bundle that should be stapled.
- 6. Tax Map: found in the electronic Fixed References folder.
- 7. GIS Aerial Photo: found in the electronic Fixed References folder.
- 8. Maintenance Guidelines: Standard maintenance guidelines for different facility types are saved in J:\STW\SWM_Branch_Assets\Main\Private\Templates\Maintenance Guidelines. Print these double-sided and staple. Proprietary devices will require manufacturer-provided guidelines which can be found on the manufacturer's website.
- 9. Maintenance Activity Report (MAR): The MAR should only be included for facilities with required or recommended maintenance. A MAR can be found at J:\STW\SWM_Branch_Assets\Main\Private\Templates\Maintenance Activity Report. The MAR should be printed double-sided; check that the mail merge fields are all updated accurately before printing.
- 10. Envelope for Certified Mail: Each report will require one large mailing envelope, three address labels to the facility owner, two return address labels from MSMD, one certified mail receipt, and one stiff 'green card'. The certified mail receipt and the green card may be obtained from the post office. Figure 8 below shows how to attach the labels to the green card and where to write the site ID and the contractor initials (for contractor reports) so that the card can be properly sorted when it comes back to MSMD. The green card provides proof of delivery. The large envelope should be fully addressed and have both the certified mail receipt and the green card attached prior to submittal.
- 11. *Brochure*: Include one standard "Owners Guide: Maintaining Your Stormwater Management Facility" brochure in each inspection report envelope.




Figure 4-Filling out the green card for a certified mailing.

All items for each facility should be clipped together in the order stated on the cover letter for that facility, and then the facilities for each site clipped together to the envelope. Clips for the reports should be kept to the top and left of the bundle, allowing for easy flipping through the pages to stamp and sign the cover letters.

6.4 Inaccessible Facilities

In some instances the inspection will not be able to be completed due to access issues or for other reasons that may not be able to be worked out with the owner verbally or through email prior to the inspection. In those cases a special cover letter should be used, following the "COVER LETTER – No Inspection" template. The completed letter should include the reason why the inspection could not be performed and any additional information needed, such as meeting the inspectors on site with a key or removing heavy vegetation that is blocking access to the facility.

Most report attachments are optional for the special no-access reports. A CAR is generally not included, but any available photos should be included. Including the GIS print and/or tax map may also be helpful.

6.5 Report Quality Assurance/Quality Control (QA/QC)

A final check of the report is recommended for quality assurance/quality control (QA/QC) of the entire package including individual report components to help confirm both the maintenance items marked and the report's overall wording and formatting. This final step provides one last opportunity to QA/QC the report before it is mailed to the owner.

Adhere to the following procedure for performing QA/QC on forms and documents completed by the field team as part of their inspection:

- Check that all of the documents are for the correct facility ID and appear to be formatted correctly.
- Read through all checked maintenance items and photo captions, checking for wording mistakes or inconsistencies.

 All maintenance problems visible in the photos are also noted in the captions and the CAR and are clearly described.

Any corrections should be made and the final package prepared for submittal.

6.6 Private Report Submittal

Once all changes have been made to the inspection package, the package should be submitted electronically to the proper staff at MSMD for review as detailed below, including updating Infor-EAMTM and updating of the inspection tracking spreadsheet. Once the electronic review is complete the cover letter is date stamped and the hardcopy submitted to the proper staff at MSMD for signature and mailing.

Electronic Documents

At the time of package submittal, the electronic inspection files for the privately maintained facilities must be filed by site ID and facility ID, in the facility's Inspection folder, by inspection year. For each inspection year, a "Photos" and "Report" folder should be created. The "Photos" folder will store all the photos (JPG files) and the photo log while the "Report" folder will house all other documents and files related to that year's inspection, including the owner's response (MAR) to it. Figure 5 and Table 6 below provide more information on electronic file organization and naming.

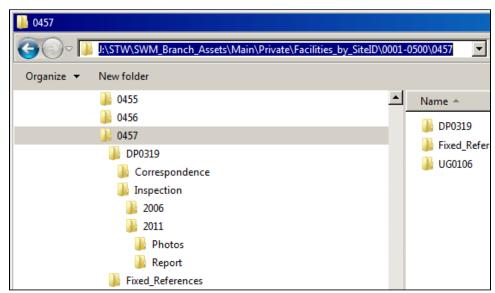


Figure 5-Where to save the inspection files, for example for the 2011 inspection of S0457 / DP0319.

Table 6	Mamina	acquantiana t	for privata	inapaction files
rable o-	Marrilli	conventions i	or private	inspection files

File	File Name	File Location
Inspection Form	SiteID_FacID_INSPECTION-FORM.pdf	Report
	SiteID_FacID_COVER.doc	
Cover Letter	SiteID_FacID_COVER.pdf	Report
OOVOI LOUGI	(signed letter, scanned after submittal and mailing as the start of the	Пороге
	Follow-up tracking work)	
CAR	SiteID_FacID_CAR.doc	Report
PowerPoint	SiteID_FacID_PHOTOS.ppt	Report
MAR	SiteID_FacID_MAR.doc	Report
Inspection Photos	SiteID_FacID_PHOTO_###.jpg	Photos
Photo Log	SiteID_FacID_PHOTO-LOG.pdf	Photos

Infor-EAM™ Updates for Private Facilities

At the time of package submittal, the following Infor-EAM™ updates must be completed for the inspected facility. The Maintenance Needed and Maintenance Observation fields are only required for the private facility inspections, and the Previous Inspection Comments is optional.

- Last Inspection Date: date of the inspection.
- Previous Inspection: cut the value that was in the Last Inspection Date field and paste here.
- Inspection Team: county inspectors enter their initials; contractors enter their company's initials.
- Maintenance Needed: yes or no.
- Maintenance Observation: maint. recommended, maint. required or no maint. required
- Previous Inspect Comments (optional): up to 40 characters describing the facility's current condition.

Occasionally the Comments tab or the Access Comments field may need to be updated as well, based on special conditions that the inspectors find in the field.

Entering the "CAR Cert Mail Sent" date begins the follow-up tracking process.

Inspection Tracking Spreadsheet

At the time of package submittal the private inspection tracking spreadsheet must be also updated. Private inspection tracking spreadsheets are to be saved in *J:\STW\SWM_Branch_Assets\Main\Private\Maintenance Tracking*. For each year the county has a spreadsheet and each contractor has a spreadsheet.

The tracking spreadsheet must be updated to include the following inspection and follow-up items for each facility:

- Site ID
- Facility ID
- Inspection Task Order (for contractors only)
- Inspection Date
- Comments related to this inspection / follow-up
- Is maintenance required? (Yes / No)
- MAR Received Date
- For the Report, 45-Day-Letter, and 90-Day-Letter...
 - Date Submitted to MSMD (for contractors only)
 - Date Mailed
 - Date Received
 - 45 days after receipt date, when the next letter may be submitted
- Date submitted to Enforcement

The following additional fields are optional:

- Plan Name and Plan Number
- Tax Map information
- PMA with Deed Book / Page
- Comments by MSMD Staff (for contractors only)
- Maintenance Needs Summary (useful for checking later owner responses)
- Follow-up Closed Date

As part of the private report submittal, the Inspection Date, Maintenance Needed, Maintenance Observation and Report Submitted Date should be updated in the appropriate inspection tracking spreadsheet. The next step, follow-up work will be detailed in a separate document.

7 Sample Bioretention Facility Inspection Form

		Bioretention Inspection F	orm	Insp	ector:		Cert ⊙	
	F	airfax County Maintenance and Stormwater Manageme	ent Division	Insp	ector:		Cert ⊙	
					Date:			
Site ID:		Facility ID: Fa	acility Name:					
Address:			ates / ParID :					
		Water	rshed:	Priority / Non-functi	District:			
		Functional? Yes No 0		rate Priority / Appro		-functional		
	T	Functional? Yes No		nority / Functional				
Sco	ore Totals:	1 2 3		ority / Continue Ro oplicable	outine Mainte	enance		
Notes / Spe	ecification	5: Facility Speci	ific Info:					
Facility Ty	/pe / Addl	Facility Info: Signs		Weather (Conditions			
SCORE	РНОТО	DESCRIPTION	Last Rainfall	Date:		Amount		
308		Facility Sign		Oata Saurce:				
3⊙⊗		Facility Labeling Acces	Current weather co	ond ition s?				
Access Co	mments:	Acces	ACCESS PROE	BLEMS (Circle)	NEXT	STEP (Circl	e One)	
New Acces	s Comme	nts for EAM:	Locked Ga			dinate with 0		
SCORE	РНОТО	DESCRIPTION	Heavy Ve Stuck/Bro			n for Re-insp st Photos fro		
1 ⊙⊗		Overall Facility Access	Equipment Need			Contact MSM		
1030⊗		Component Access:	Oth er:		Other	Other:		
SCORE	РНОТО	Pondin DESCRIPTION	y Area	COMMENTS /	DIMEN SION	S		
1 ⊙⊗		Standing Water in Basin						
0 ⊙⊗		Basin Area	Observed:		Specified:			
①	<u> </u>	Ponding Depth Trash / Debris / Sediment Description / Am ount	Observed:		Specified			
00000		Mulch Cover (2-3" min.)						
3230⊗		Erosion / Bare Spots Area:						
3330⊗ 3330⊗		Repair Filter Fabric Other: Description:						
00000	Plant Mat		Plants in Invento	ry:				
3030⊗		Trees Missing (20% < @ < 40% < @ < 60% < @)	Observed:	Specified:		Total %	of Plant	
				······		1		
0030⊗ 0030⊗		Shrubs Missing (see above)	Observed:	Specified:		Material (Co verage:	
1030⊗ 1030⊗ 1030⊗			Observed: Observed:	······		Material (Coverage:	
1030⊗ 1030⊗ 1030⊗		Shrubs Missing (see above) Groundcover Plants Missing (see above) Unhealthy / Damaged Overgrown / In vasive Vegetation		Specified:		Material (Coverage:	
0030⊗ 0030⊗	Observati	Shrubs Missing (see above) Groundcover Plants Missing (see above) Unhealthy / Damaged Overgrown / Invasive Vegetation Other: Description		Specified:		Material (Co verage:	
1030⊗ 1030⊗ 1030⊗	Observati	Shrubs Missing (see above) Groundcover Plants Missing (see above) Unhealthy / Damaged Overgrown / In vasive Vegetation		Specified:		Material (Coverage:	
10300 10300 10300 10300 10300	Observati	Shrubs Missing (see above) Groundcover Plants Missing (see above) Unhealthy / Damaged Overgrown / In vasive Vegetation Other: Description: on Well / Cleanout(s) Missing / Not Found Cap Missing / Stuck		Specified:		Material (Co verage:	
10300 10300 60300 10300 10300 100300	Observati	Shrubs Missing (see above) Groundcover Plants Missing (see above) Unhealthy / Damaged Overgrown / In vasive Vegetation Other: Description: on Well / Cleanout(s) Missing / Not Found		Specified:		Material (Co verage:	
10300 10300 10300 10300 10300	Observati	Shrubs Missing (see above) Groundcover Plants Missing (see above) Unhealthy / Damaged Overgrown / In vasive Vegetation Other: Description: on Well / Cleanout(s) Missing / Not Found Cap Missing / Stuck Water / Sediment Observed in Well?		Specified:		Material (Co verage:	
\$\\ \text{\$0.000}\$ \\ \text{\$0.000}\$ \\ \text{\$0.000}\$ \\ \text{\$0.000}\$ \\ \text{\$0.000}\$ \\ \text{\$0.000}\$ \\ \text{\$0.0000}\$ \\ \text{\$0.0000}\$ \\ \text{\$0.0000}\$ \\ \text{\$0.00000}\$ \\ \text{\$0.00000}\$ \\ \text{\$0.00000}\$ \\ \text{\$0.00000}\$ \\ \text{\$0.000000}\$ \\ \text{\$0.000000}\$ \\ \text{\$0.000000}\$ \\ \text{\$0.000000}\$ \\ \text{\$0.0000000}\$ \\ \text{\$0.0000000}\$ \\ \text{\$0.000000000}\$ \\ \$0.00000000000000000000000000000000000	Observati	Shrubs Missing (see above) Groundcover Plants Missing (see above) Unhealthy / Damaged Overgrown / In vasive Vegetation Other: Description: on Well / Cleanout(s) Missing / Not Found Cap Missing / Stuck Water / Sed iment Observed in Well? Vegetation / External Obstructions Damaged Description: Other: Description:	Observed:	Specified:		Material (Co verage:	
\$\\ \text{0} \\ \t		Shrubs Missing (see above) Groundcover Plants Missing (see above) Unheakthy / Damaged Overgrown / In vasive Vegetation Other: Description: on Well / Cleanout(s) Missing / Not Found Cap Missing / Stuck Water / Sed iment Observed in Well? Vegetation / External Obstructions Damaged Description: Other: Description:	Observed:	Specified: Specified:				
\$\\ \text{3} \cdot \text{4} \cdot \text{4} \cdot \text{4} \cdot \text{4} \cdot \text{5} \cdot \text{5} \cdot \text{5} \cdot \text{6} \cdot \t	Observati	Shrubs Missing (see above) Groundcover Plants Missing (see above) Unhealthy / Damaged Overgrown / In vasive Vegetation Other: Description: Inflo DESCRPTION Material / Size / Type:	Observed:	Specified: Specified:	4	Material (Coverage:	
00000 00000 00000 00000 00000 00000 0000		Shrubs Missing (see above) Groundcover Plants Missing (see above) Unhealthy / Damaged Overgrown / In vasive Vegetation Other: Description: on Well / Cleanout(s) Missing / Not Found Cap Missing / Stuck Water / Sed iment Observed in Well? Vegetation / External Obstructions Damaged Description: Inflo DESCRPTION Material / Size / Type: Blockage (\$\varphi\$ < 25% < \$\varphi\$ < \$\varphi\$ < \$\varphi\$	Observed:	Specified: Specified:	4			
\$\\ \$\\ \\ \\ \\ \\ \\ \\ \\ \\ \\ \\ \\ \\		Shrubs Missing (see above) Groundcover Plants Missing (see above) Unhealthy / Damaged Overgrown / In vasive Vegetation Other: Description: Other: Description: Other: Description: Other: Description: Missing / Not Found Cap Missing / Stuck Water / Sed iment Observed in Well? Vegetation / External Obstructions Damaged Description: Other: Description: Inflo DESCRIPTION Material / Size / Type:	Observed:	Specified: Specified:	4			
00000 00000 00000 00000 00000 00000 0000		Shrubs Missing (see above) Groundcover Plants Missing (see above) Unhealthy / Damaged Overgrown / In vasive Veg etation Other: Description: on Well / Cleanout(s) Missing / Not Found Cap Missing / Stuck Water / Sed iment Observed in Well? Vegetation / External Obstructions Damaged Description: Inflo DESCRIPTION Material / Size / Type: Blockage (@ < 25% < @ < 75% < @) Trash / Debris / Sediment Description / Am ount Erosion / Undermining Spalling / Deterioration	Observed:	Specified: Specified:	4			
\$\\ \$\\ \\ \\ \\ \\ \\ \\ \\ \\ \\ \\ \\ \\		Shrubs Missing (see above) Groundcover Plants Missing (see above) Unhealthy / Damaged Overgrown / In vasive Vegetation Other: Description: Other:	Observed:	Specified: Specified:	4			
00000 00000 00000 00000 00000 00000 0000		Shrubs Missing (see above) Groundcover Plants Missing (see above) Unhealthy / Damaged Overgrown / In vasive Vegetation Other: Description: Inflo DESCRIPTION Material / Size / Type: Blockage (@ < 25% < @ < 75% < @) Trash / Debris / Sediment Description / Am ount Erosion / Undermining Spalling / Deterioration Separation / Misslignment Overgrown Vegetation / Tree Removal	Observed:	Specified: Specified:	4			
\$\\ \$\\ \\ \\ \\ \\ \\ \\ \\ \\ \\ \\ \\ \\		Shrubs Missing (see above) Groundcover Plants Missing (see above) Unhealthy / Damaged Overgrown / In vasive Vegetation Other: Description: Inflo DESCRIPTION Material / Size / Type: Blockage (@ < 25% < @ < 75% < @) Trash / Debris / Sediment Description / Am ount Erosion / Undermining Spalling / Deterioration Separation / Misslignment Overgrown Vegetation / Tree Removal	Observed: W(s) 1 2	Specified: Specified:	4			
©300 ©3000 ©300	PHOTO Flow spreigh	Shrubs Missing (see above) Groundcover Plants Missing (see above) Unhealthy / Damaged Overgrown / In vasive Veg etation Other: Description: Inflo DESCRIPTION Material / Size / Type: Blockage (\$\phi < 25\phi < \phi < 75\phi < \phi) Trash / Debris / Sediment Description / Am ount Erosion / Undermining Spalling / Deterioration Separation / Misalignment Overgrown Vegetation / Tree Removal Other: Description: Pre-Treatment / E seder / Forebay / Gravel disphragm / Grass filter stip / Grass deter / Forebay / Gravel disphragm / Grass filter stip / Grass	W(s) 1 2	Specified: Specified: 3 Annual Control of the Con	Other:	5		
©©©⊙© ©©©⊙© ©©©⊙© ©©©©© ©©©©© ©©©©© ©©©©© ©©©©© ©©©©	PHOTO	Shrubs Missing (see above) Groundcover Plants Missing (see above) Unhealthy / Damaged Overgrown / In vasive Vegetation Other: Description: Inflo DESCRIPTION Material / Size / Type: Blockage (\$\phi < 25\psi < \phi < 75\psi < \phi) Trash / Debris / Sediment Description / Am cunt Erosion / Undermining Spalling / Deterioration Spalling / Deterioration Spalling / Other: Description: Overgrown Vegetation / Tree Removal Other: Description: Pre-Treatment / Edder / Forebay / Gravel disphragm/ Grass filter stip / Grass DESCRIPTION	W(s) 1 2	Specified: Specified:	Other:	5		
©300 ©3000 ©300	PHOTO Flow spreigh	Shrubs Missing (see above) Groundcover Plants Missing (see above) Unhealthy / Damaged Overgrown / In vasive Vegetation Other: Description: Inflo DESCRIPTION Material / Size / Type: Blockage (\$\phi < 25\psi < \phi < 75\psi < \phi) Trash / Debris / Sediment Description / Am cunt Erosion / Undermining Spalling / Deterioration Spalling / Deterioration Spalling / Other: Description: Overgrown Vegetation / Tree Removal Other: Description: Pre-Treatment / Edder / Forebay / Gravel disphragm/ Grass filter stip / Grass DESCRIPTION	W(s) 1 2	Specified: Specified: 3 Annual Control of the Con	Other:	5		
©©©⊙⊙ ©©©⊙⊙ ©©©⊙⊙ ©©©⊙⊙ ©©©⊙⊙ ©©©⊙⊙ ©©©⊙⊙ ©©©⊙⊙ ©©©⊙⊙ SCORE ©©©⊙⊙ ©©©⊙⊙ ©©©⊙⊙ Type(s): SCORE ©©©⊙⊙ ©©©⊙⊙ ©©©⊙⊙ ©©©⊙⊙ ©©©⊙⊙ ©©©⊙⊙ ©©©⊙⊙	PHOTO Flow spreigh	Shrubs Missing (see above) Groundcover Plants Missing (see above) Unhealthy / Damaged Overgrown / In vasive Vegetation Other: Description: Inflo DESCRIPTION Material / Size / Type: Blockage (\$\phi < 25\pi < \phi < \phi < \phi \) Trash / Debris / Sediment Description / Am ount Erosion / Undermining Spalling / Deterioration Separation / Misalignment Overgrown Vegetation / Tree Removal Other: Description Pre-Treatment / E sder / Forebay / Gravel disphragm/ Grass filter strip / Grass DESCRIPTION Inconsistent With Plans (Area, Verbical Prop. etc.) Damage / Deterioration Description Description:	W(s) 1 2 mergy Dissipators channel / Leaf screen	Specified: Specified: 3 Annual Control of the Con	Other:	5		
©©©⊙© ©©©⊙© ©©©⊙© ©©©©© ©©©©© ©©©©© ©©©©©©	PHOTO Flow spreigh	Shrubs Missing (see above) Groundcover Plants Missing (see above) Unhealthy / Damaged Overgrown / In vasive Vegetation Other: Description: Inflo OESCRIPTION Material / Size / Type: Blockage (© < 25% < © < 75% < ©) Trash / Debris / Sediment Description:	W(s) 1 2 mergy Dissipators channel / Leaf screen	Specified: Specified: 3 Annual Control of the Con	Other:	5		
©©©⊙⊙ ©©©⊙⊙ ©©©⊙⊙ ©©©⊙⊙ ©©©⊙⊙ ©©©⊙⊙ ©©©⊙⊙ ©©©⊙⊙ ©©©⊙⊙ SCORE ©©©⊙⊙ ©©©⊙⊙ ©©©⊙⊙ Type(s): SCORE ©©©⊙⊙ ©©©⊙⊙ ©©©⊙⊙ ©©©⊙⊙ ©©©⊙⊙ ©©©⊙⊙ ©©©⊙⊙	PHOTO Flow spreigh	Shrubs Missing (see above) Groundcover Plants Missing (see above) Unhealthy / Damaged Overgrown / In vasive Vegetation Other: Description: Inflo DESCRIPTION Material / Size / Type: Blockage (\$\phi < 25\pi < \phi < \phi < \phi \) Trash / Debris / Sediment Description / Am ount Erosion / Undermining Spalling / Deterioration Separation / Misalignment Overgrown Vegetation / Tree Removal Other: Description Pre-Treatment / E sder / Forebay / Gravel disphragm/ Grass filter strip / Grass DESCRIPTION Inconsistent With Plans (Area, Verbical Prop. etc.) Damage / Deterioration Description Description:	W(s) 1 2 mergy Dissipators channel / Lesf screen Observed:	Specified: Specified: 2 3 2 COMMENTS /	Other:	5		
©300 ©300	PHOTO Flow spreigh	Shrubs Missing (see above) Groundcover Plants Missing (see above) Unhealthy / Damaged Overgrown / In vasive Vegetation Other: Description: Inflo DESCRPTION Material / Size / Type: Blockage (\$\phi < 25\pmi < \phi < \phi \ \	W(s) 1 2 mergy Dissipators channel / Leaf screen Observed:	Specified: Specified: 2 3 2 COMMENTS /	Other: DIMEN SION Specified:	5		
© 3 ○ ○ ○ ○ ○ ○ ○ ○ ○ ○ ○ ○ ○ ○ ○ ○ ○ ○	PHOTO Flow sprei	Shrubs Missing (see above) Groundcover Plants Missing (see above) Unhealthy / Damaged Overgrown / In vasive Vegetation Other: Description: Other: Description: Other: Description: Other: Description: Missing / Not Found Cap Missing / Stuck Water / Sediment Observed in Well? Vegetation / External Ob structions Damaged Description: Other: Description: Inflo DESCRIPTION Material / Size / Type: Blockage (\$<25% < \$<75% < \$<6\$) Trash / Debris / Sediment Erosion / Undermining Spalling / Deterioration Separation / Misalignment Overgrown Vegetation / Tree Removal Other: Description: Description Pre-Treatment / External Other: Description: Description Missing / Non-Functional Inconsistent with Plans Damage / Deterioration Damage / Deterioration Damage / Deterioration Description: Description: Description / Am ount Other: Dam / Berm and C	W(s) 1 2 mergy Dissipators channel / Lesf screen Observed:	Specified:	Other: DiMEN SION Specified:	5		
©3000	PHOTO Flow sprei	Shrubs Missing (see above) Groundcover Plants Missing (see above) Unhealthy / Damaged Overgrown / In vasive Veg etation Other: Description: on Well / Cleanout(s) Missing / Not Found Cap Missing / Stuck Water / Sed iment Observed in Well? Vegetation / External Obstructions Damaged Description: Inflo DESCRIPTION Material / Size / Type: Blockage (® < 25% < ® < 75% < ®) Trash / Debris / Sediment Description: Separation / Misalignment Overgrown Vegetation / Tree Removal Other: Description: DESCRIPTION Missing / Non-Functional Description: Descripti	W(s) 1 2 mergy Dissipators channel / Leaf screen Observed:	Specified:	Other: DIMEN SION Specified:	5		
© 3 ○ ○ ○ ○ ○ ○ ○ ○ ○ ○ ○ ○ ○ ○ ○ ○ ○ ○	PHOTO Flow sprei	Shrubs Missing (see above) Groundcover Plants Missing (see above) Unhealthy / Damaged Overgrown / In vasive Vegetation Other: Description: Other: Description: Other: Description: Other: Description: Missing / Not Found Cap Missing / Stuck Water / Sediment Observed in Well? Vegetation / External Ob structions Damaged Description: Other: Description: Inflo DESCRIPTION Material / Size / Type: Blockage (\$<25% < \$<75% < \$<6\$) Trash / Debris / Sediment Erosion / Undermining Spalling / Deterioration Separation / Misalignment Overgrown Vegetation / Tree Removal Other: Description: Description Pre-Treatment / External Other: Description: Description Missing / Non-Functional Inconsistent with Plans Damage / Deterioration Damage / Deterioration Damage / Deterioration Description: Description: Description / Am ount Other: Dam / Berm and C	W(s) 1 2 mergy Dissipators channel / Leaf screen Observed:	Specified:	Other: DIMEN SION Specified:	5		
©3000	PHOTO Flow sprei	Shrubs Missing (see above) Groundcover Plants Missing (see above) Unhealthy / Damaged Overgrown / In vasive Vegetation Other: Description: on Well / Cleanout(s) Missing / Not Found Cap Missing / Stuck Water / Sediment Observed in Well? Vegetation / External Obstructions Damaged Description: Inflo DESCR PTION Material / Size / Type: Blockage (© < 25% < © < 75% < ©) Trash / Debris / Sediment Description / Am ount Erosion / Undermining Spalling / Deterioration Separation / Misalignment Overgrown Vegetation / Tree Removal Other: Description Pre-Treatment / Ei dder / Forebay / Gravel diaphragm / Grass filter strip / Grass Demage / Deterioration Demage / Description Missing / Non-Functional Inconsistent with Plans (Area, Vertical Drop, etc.) Damage / Deterioration Description / Description / Am ount Description / Trash / Debris / Sediment Description / Am ount Description / Description / Am ount Description / Description / Am ount Demage / Deterioration Description / Am ount Demage / Deterioration Description / Am ount Other: Dam / Berm and C DESCRPTION Missing Slope Erosion Area: Bare Spots Area:	W(s) 1 2 mergy Dissipators channel / Leaf screen Observed:	Specified:	Other: DIMEN SION Specified:	5		

unction:		Facility ID: Facility Name:		Page
unction:		Control Structure		
			tructure / Pipe End / W	eir / Other:
SCORE	РНОТО	DESCRIPTION	COMMENTS	/ DIMENSIONS
23⊙⊗		Damage / Deterioration Description:		
23∙⊗		Vegetation / External Obstructions		
23∙⊗		Other: Description:		
	Low-Flow	Orifice and Trash Rack Orifice Plate Missing / Non-Functional		
⊙⊗		Trash Rack Missing / Non-Functional		
0000		Blockage (② < 25% < ② < 75% < ②)		
2308		Damage / Deterioration Description:		
	Top Trasi	Rack and Anti-Vortex Plate		
•⊗		Pad Lock Missing		
)23⊙⊗		Blockage (② < 25% < ② < 75% < ①)		
023∙⊗		Damage / Deterioration Description:		
	Riser Inte			
030⊗		Trash / Debris / Sediment Description / Amount:		
0030⊗		Ladder / Steps Condition		
023∙⊗		Manhole Condition		
SCORE	РНОТО	Underdrain(s) and Principal Spillw DESCRIPTION UND	Vay Pipe DERDRAIN(S)	PRINCIPAL SPILLWAY PIPE
SCORE	РНОТО	Specified on Approved Plans?	DERDRAIN(S)	PRINCIPAL SPILLWAY PIPE
		Missing		
0000		Blockage (② < 25% < ② < 75% < ①)		
02308		Spalling / Deterioration		
02308		Separation / Misaligned Joints		
)23⊙⊗		Other:		
		Outfall Structure		
Material:		Size: End Type:		
SCORE	РНОТО	DESCRIPTION	COMMENTS	/ DIMENSIONS
023∙⊗		Blockage (② < 25% < ② < 75% < ①)		
)23⊙⊗		Trash / Debris / Sediment		
023∙⊗		Erosion / Undermining Area:		
0030⊗		Spalling / Deterioration		
00000		Separation / Misalignment		
)23⊙⊗)23⊙⊗		Overgrown Vegetation / Tree Removal Manhole Condition		
02308		Ladder / Steps Condition		
02308		Downstream Channel Condition		
02308		Other:		
		Other		
	РНОТО	DESCRIPTION	LOC	ATION
SCORE		Encroachments		
		Modifications		
023⊙⊗		Modifications		
SCORE 023•⊗ 023•⊗		Mosquito Habitat		
)23⊙⊗)23⊙⊗				

November 2015 Revised April 2017 Revised June 2021

Prepared by:



Fairfax County Department of Public Works and Environmental Services (DPWES)
Maintenance and Stormwater Management Division (MSMD)

10635 West Drive
Fairfax, Virginia 22030

In consultation with:



Rinker Design Associates, PC 9385 Discovery Blvd. Suite 200 Manassas, VA 20109

Table of Contents

1 Introduc	ction	1
2 Collecti	ion of Field Measurements	1
2.1 Sit	te Accessibility	2
2.2 St	ructure Accessibility	2
2.3 Fa	cility Sign	2
2.4 Fa	cility Labeling	2
2.5 Ris	ser Structure – Pad Lock Missing	2
2.6 Ris	ser Structure – Trash Rack Missing	3
2.7 Ris	ser Structure – Spalling	3
2.8 Ris	ser Structure – Joint Failure	3
2.9 Ris	ser Structure – Anti-Vortex Condition	3
2.10 R	Riser Structure – Trash Rack Blockage	3
2.11 R	Riser Structure – Orifice Blockage	3
2.12 R	Riser Structure – Top Trash Rack Blockage	3
2.13 R	Riser Structure – Manhole Condition	4
2.14 R	Riser Structure – Inside Riser Blockage	4
2.15 R	Riser Structure –Vegetation/External Obstructions	4
2.16 R	Riser Structure – Ladder/Steps Condition	4
2.17 R	Riser Structure – Other	5
2.18 P	Principal Spillway Pipe – Spalling	5
2.19 P	Principal Spillway Pipe – Blockage	5
2.20 P	Principal Spillway Pipe – Joint Failure	5
2.21 P	Principal Spillway Pipe – Misaligned Joints	5
2.22 P	Principal Spillway Pipe – Separation	5
2.23 P	Principal Spillway Pipe – Other	6
2.24 C	Dutfall Downstream – Spalling	6
2.25 C	Outfall Downstream – Undermining	6
2.26 C	Outfall Downstream – Separation	6
2.27 C	Outfall Downstream – Erosion	6
2.28 C	Outfall Downstream – Cave-In	7
2.29 C	Dutfall Downstream – Blockage	7
2.30 C	Dutfall Downstream – Displaced Rip-Rap	7
2.31 C	Outfall Downstream – Overgrown Vegetation	7
2.32 C	Dutfall Downstream – Downstream Blockage	7
2.33 C	Outfall Downstream – Handrail Status	8
2.34 C	Outfall Downstream – Tree Removal	8

2.35 Pond Floor – Silted-In/Debris 75%	8
2.36 Pond Floor – Trash/Debris Removal	8
2.37 Pond Floor – Tree/Vegetation Removal	8
2.38 Pond Floor – Other	8
2.39 Wetland Habitat – Trash and Debris	9
2.40 Wetland Habitat – Bare Spots	9
2.41 Wetland Habitat – Sediment Deposition	9
2.42 Wetland Habitat – Condition of Plants	9
2.43 Wetland Habitat – Erosion	9
2.44 Wetland Habitat – Ponding Water	9
2.45 Wetland Habitat – Undesired Vegetation	9
2.46 Wetland Habitat – Forebay Condition	10
2.47 Wetland Habitat – Marsh Condition	10
2.48 Wetland Habitat – Micropool Condition	10
2.49 Wetland Habitat – Posted Sign(s) Condition	10
2.50 Wetland Habitat – Tree Removal	10
2.51 Wetland Habitat – Other	10
2.52 Dam / Berm – Toe Soft Spots	10
2.53 Dam / Berm – Slope Erosion	10
2.54 Dam / Berm – Bare Spots	11
2.55 Dam / Berm – Cave-In	11
2.56 Dam / Berm – Animal Holes	11
2.57 Dam / Berm – Tree Removal	11
2.58 Dam / Berm – Overgrown Vegetation	11
2.59 Dam / Berm – Alterations	11
2.60 Dam / Berm – Other	11
2.61 Emergency Spillway – Erosion	11
2.62 Emergency Spillway – Bare Spots	11
2.63 Emergency Spillway – Overgrown Vegetation	11
2.64 Emergency Spillway – Blockage	12
2.65 Emergency Spillway – Tree Removal	12
2.66 Emergency Spillway – Other	12
2.67 Upstream Inflows – Spalling	12
2.68 Upstream Inflows – Undermining	12
2.69 Upstream Inflows – Separation	12
2.70 Upstream Inflows – Erosion	12
2.71 Upstream Inflows – Cave-In	12

2.72 Upstream Inflows – Blockage	12
2.73 Upstream Inflows – Displaced Rip-Rap	12
2.74 Upstream Inflows – Overgrown Vegetation	12
2.75 Upstream Inflows – Outflow Obstruction	13
2.76 Upstream Inflows – Handrail Status	13
2.77 Upstream Inflows – Misaligned Joints	13
2.78 Pond Flow Low Flow – Sedimentation	13
2.79 Pond Flow Low Flow – Detoured Flow Line	13
2.80 Pond Flow Low Flow – Obstructions	13
2.81 Pond Flow Low Flow – Erosion/Trenching/Roots	13
2.82 Encroachments / Modifications – Pond	13
2.83 Encroachments / Modifications – Embankments	14
2.84 Encroachments / Modifications – Spillway	14
2.85 Encroachments / Modifications – Modifications	14
2.86 Mosquito Habitat Location – Pond Floor	14
2.87 Mosquito Habitat Location – Outfall	14
2.88 Mosquito Habitat Location – Other	14
3 Preparation of the Scope of Work Narrative and Cost Estimate	15
3.1 Site Accessibility	16
3.2 Structure Accessibility	16
3.3 Facility Sign	16
3.4 Facility Labeling	16
3.5 Riser Structure – Pad Lock Missing	16
3.6 Riser Structure – Trash Rack Missing	17
3.7 Riser Structure – Spalling	17
3.8 Riser Structure – Joint Failure	17
3.9 Riser Structure – Anti-Vortex Condition	17
3.10 Riser Structure – Trash Rack Blockage	18
3.11 Riser Structure – Orifice Blockage	18
3.12 Riser Structure – Top Trash Rack Blockage	19
3.13 Riser Structure – Manhole Condition	19
3.14 Riser Structure – Inside Riser Blockage	19
3.15 Riser Structure –Vegetation/External Obstructions	19
3.16 Riser Structure – Ladder/Steps Condition	19
3.17 Riser Structure – Other	19
3.18 Principal Spillway Pipe – Spalling	19
3.19 Principal Spillway Pipe – Blockage	20

3.20 Principal Spillway Pipe – Joint Failure	20
3.21 Principal Spillway Pipe – Misaligned Joints	20
3.22 Principal Spillway Pipe – Separation	21
3.23 Principal Spillway Pipe – Other	22
3.24 Outfall Downstream – Spalling	22
3.25 Outfall Downstream – Undermining	22
3.26 Outfall Downstream – Separation	22
3.27 Outfall Downstream – Erosion	23
3.28 Outfall Downstream – Cave-In	23
3.29 Outfall Downstream – Blockage	23
3.30 Outfall Downstream – Displaced Rip-Rap	23
3.31 Outfall Downstream – Overgrown Vegetation	23
3.32 Outfall Downstream – Downstream Blockage	23
3.33 Outfall Downstream – Handrail Status	24
3.34 Outfall Downstream – Tree Removal	24
3.35 Pond Floor – Silted-In/Debris 75%	24
3.36 Pond Floor – Trash/Debris Removal	24
3.37 Pond Floor – Tree/Vegetation Removal	24
3.38 Pond Floor – Other	24
3.39 Wetland Habitat – Trash and Debris	24
3.40 Wetland Habitat – Bare Spots	25
3.41 Wetland Habitat – Sediment Deposition	25
3.42 Wetland Habitat – Condition of Plants	25
3.43 Wetland Habitat – Erosion	25
3.44 Wetland Habitat – Ponding Water	25
3.45 Wetland Habitat – Undesired Vegetation	25
3.46 Wetland Habitat – Forebay Condition	25
3.47 Wetland Habitat – Marsh Condition	25
3.48 Wetland Habitat – Micropool Condition	
3.49 Wetland Habitat – Posted Sign(s) Condition	26
3.50 Wetland Habitat – Tree Removal	26
3.51 Wetland Habitat – Other	26
3.52 Dam / Berm – Toe Soft Spots	26
3.53 Dam / Berm – Slope Erosion	26
3.54 Dam / Berm – Bare Spots	26
3.55 Dam / Berm – Cave-In	26
3.56 Dam / Berm – Animal Holes	27

3.57 Dam / Berm – Tree Removal	27
3.58 Dam / Berm – Overgrown Vegetation	27
3.59 Dam / Berm – Alterations	27
3.60 Dam / Berm – Other	27
3.61 Emergency Spillway – Erosion	27
3.62 Emergency Spillway – Bare Spots	27
3.63 Emergency Spillway – Overgrown Vegetation	27
3.64 Emergency Spillway – Blockage	27
3.65 Emergency Spillway – Tree Removal	27
3.66 Emergency Spillway – Other	28
3.67 Upstream Inflows – Spalling	28
3.68 Upstream Inflows – Undermining	28
3.69 Upstream Inflows – Separation	28
3.70 Upstream Inflows – Erosion	28
3.71 Upstream Inflows – Cave-In	28
3.72 Upstream Inflows – Blockage	28
3.73 Upstream Inflows – Displaced Rip-Rap	28
3.74 Upstream Inflows – Overgrown Vegetation	28
3.75 Upstream Inflows – Outflow Obstruction	28
3.76 Upstream Inflows – Handrail Status	28
3.77 Upstream Inflows – Misaligned Joints	29
3.78 Pond Flow Low Flow – Sedimentation	29
3.79 Pond Flow Low Flow – Detoured Flow Line	29
3.80 Pond Flow Low Flow – Obstructions	29
3.81 Pond Flow Low Flow – Erosion/Trenching/Roots	29
3.82 Encroachments / Modifications – Pond	29
3.83 Encroachments / Modifications – Embankments	30
3.84 Encroachments / Modifications – Spillway	30
3.85 Encroachments / Modifications – Modifications	30
3.86 Mosquito Habitat Location – Pond Floor	30
3.87 Mosquito Habitat Location – Outfall	30
3.88 Mosquito Habitat Location – Other	30
4 Submittal Procedure	
Appendix A – Scope of Work Narrative	32
Appendix B – Non-Routine Maintenance Cost Estimate	33
Appendix C – Public Pond Non-routine Maintenance Work Flow Process	34

1 Introduction

The overall purpose of this effort is to produce a scope of work narrative for distribution to either in-house maintenance crews or the general contractor(s) responsible for performing non-routine maintenance work orders. This scope of work narrative will be attached to the Work Order prepared by MSMD staff and will be distributed to those responsible for completing non-routine maintenance on public ponds. The scope of work narrative will specify the required maintenance items, and will include a brief description of the work to be performed with supporting photographs from the visual inspection. Using the scope of work narrative, the maintenance crew will then prepare and submit a cost proposal to MSMD to complete the necessary maintenance for each pond. A blank work order scope of work narrative may be found in Appendix A.

A visual inspection of each pond will identify the required non-routine maintenance items required for each facility. The role of the engineering contractor in this effort includes the collection of field measurements for each maintenance item identified during the visual inspection, the preparation of the scope of work narrative, and the completion of a cost estimate based upon the measurements gathered in the field. Each component for this effort is discussed further in the subsequent sections of this document. The overall goals of this document include the following:

- 1. to standardize the methodology for collecting field measurements during public facility visual inspections;
- to standardize the methods for converting the raw field data to line item descriptions included in the scope of work narratives;
- 3. to standardize the procedure amongst all engineering contractors involved in the inspection process in order to produce a uniform method of relaying information to MSMD staff and the maintenance team; and,
- 4. to develop a standard operating procedure in an effort to streamline the identification, documentation, and completion of non-routine maintenance on public ponds.

2 Collection of Field Measurements

The first goal of this document is to standardize the methodology for collecting field measurements. This section identifies the key measurements for each inspection item and outlines the procedure for collecting such measurements in the field. Items of note beyond basic measurements that may affect the ultimate maintenance costs are also discussed in each sub-section. While the following sub-sections attempt to outline the standard practice for collecting field measurements, inspection crews should adhere to this process to the extent feasible. Inspection crews should use sound judgment while in the field to adjust the procedure as necessary to ensure a complete and accurate estimate may be derived from the field data. It should be reiterated that all measurements and field practices must conform to Fairfax County's Confined Space Entry procedures; at no time under the Public Inspection Program should inspection crews enter a confined space or 'break the plane' of a confined space.

In an effort to reduce clutter on the inspection forms, field measurements should not appear on the form. Field measurements should be noted separately for incorporation into the scope of work narrative later. These additional field notes may be scanned and uploaded to the facility asset folder along with the inspection forms if deemed necessary by the engineering contractor. Simple measurements (areas, lengths, etc.) that are self-explanatory need not be uploaded for each facility; however, if measurements include calculations, assumptions were made in deriving the final measurements, or if non-standard items were included in the data, a scanned copy of the field notes should be uploaded for future reference. The scanned document should be uploaded to the facility asset folder and saved under the following naming convention: SITEID_FACILITYID_FIELD-NOTES.pdf.

Field work should be limited to obtaining the field measurements only. The derivation of areas, volumes, etc. required to prepare the scope of work narrative should not be performed in the field. Refer to Section 4 of this document for

further discussion on the conversion of the field measurements to data to be used in the preparation of the scope of work narrative and cost estimate.

2.1 Site Accessibility

The removal of anything impeding access to the facility should be included in the scope of work narrative and measured in the field, as long as it falls under the County's responsibility. The most common examples of this include trash and debris (e.g. fallen tress). Other examples include sediment deposition from nearby erosion, damaged or broken access gates, and failed/deteriorated road surfaces. Based upon field conditions, inspection crews should ensure adequate measurements and descriptions of the item(s) requiring removal on a case-by-case basis. Examples of such measurements may include the following: the approximate size a fallen tree; the total volume of trash, debris, and/or sediment; the area and depth of a damaged access road; or, the type, length, and height of a fence (or similar obstruction).

Examples of accessibility issues that would be noted on the inspection form but would not be the County's responsibility (i.e. the County's cost) include construction debris from a nearby private project or private vehicles parked in a manner that blocks access. In such cases, the access issues will be documented and the County will be notified, but the item(s) should not be included in the scope of work narrative.

2.2 Structure Accessibility

Specific items pertaining to structure accessibility are discussed in detail in subsequent subsections.

2.3 Facility Sign

Missing facility signs shall be recorded on a per sign basis and the measurement should include whether or not a post exists in the field. Damaged posts and/or signs should be deemed to be replaced as determined by the inspection crew based upon field conditions.

[Note: All public facilities require a minimum of one (1) facility sign with the facility ID and watershed label. The available plans of record should be reviewed to determine whether or not additional signs were shown to be installed in the field. Ponds may include additional facility signs for large ponds, ponds with multiple access points, water quality management area signs, reforestation signs, etc.]

2.4 Facility Labeling

No measurement/estimate is required for this item.

Facility and watershed labeling is included in a separate maintenance process and will not be included in the scope of work narrative.

2.5 Riser Structure – Pad Lock Missing

No measurement/estimate is required for this item.

The replacement/furnishing of missing pad locks and chains is included in a separate maintenance process and will not be included in the scope of work narrative.

2.6 Riser Structure – Trash Rack Missing

The top trash rack, low-flow trash rack, or both may be missing from a riser structure. When a detail of the missing trash rack is included in the plan of record, these dimensions should be used and included in the preparation of the

scope of work narrative. For facilities that lack a specified trash rack design, sufficient information for use in the fabrication of an appropriate trash rack should be obtained.

The following field measurements/observations will apply:

Top Trash Rack: geometry of riser structure (square, circular, etc.); dimensions of riser structure (length by width, diameter, etc.); any irregular shape, design, weir, etc.; is an anti-vortex device to be included; etc.

Low-Flow Trash Rack: orifice size and shape; available surface area to attach trash rack (e.g., width and height of head wall); will trash rack attach to flat surface (headwall, rectangular riser) or curved surface (circular riser); width/length of concrete apron; width/height/geometry of trickle ditch; etc.

2.7 Riser Structure – Spalling

The deterioration of concrete (spalling) is repaired through parging. Field measurements of the total surface area to be parged (length by width) should be taken for minor or superficial deterioration. For major spalling (deep cracking, structural failures, holes, crumbling, etc.) the depth of the area to be parged should also be measured.

2.8 Riser Structure - Joint Failure

Joint failure is similar to spalling and will be repaired through parging for concrete structures and/or pipes. The length of failure and gap width should be measured.

2.9 Riser Structure – Anti-Vortex Condition

This item applies to facilities that are missing an anti-vortex device. Typically, this only applies to dry and/or wet ponds with a circular riser structure, but the plans should be reviewed in all cases to determine whether or not an anti-vortex device is required. In cases where the riser's trash rack is present, but missing the anti-vortex device, the available height, width, and span of the area for the anti-vortex device should be measured. If there is no trash rack present, the dimensions for the trash rack should account for the inclusion of an anti-vortex device.

2.10 Riser Structure – Trash Rack Blockage

The removal and disposal of trash rack blockages will typically be estimated on a per facility basis. For typical blockages, inspections crews need only to note that there is a blockage to be removed. For facilities with an unusually large amount of debris causing the blockage, inspection crews should obtain an approximate volume of the blockage and include a short description of the type and condition of the material to be removed. This will help ensure additional trips to the pond to obtain necessary field measurements are avoided.

2.11 Riser Structure – Orifice Blockage

Orifice blockages should be measured and estimated in the same manner as trash rack blockages. Small blockages may be measured on a per facility basis. For large blockages, field measurements should be taken to obtain the total volume of material to be disposed. Additional items of note to consider include whether or not the facility will require dewatering operations in order to facilitate the removal of the orifice blockage. Additional items of note should be considered on a case-by-case basis as warranted by field conditions.

2.12 Riser Structure – Top Trash Rack Blockage

Measurements associated with top trash rack blockages should be performed in the same manner as Subsection 2.10.

2.13 Riser Structure - Manhole Condition

Any maintenance issues associated with a riser structure's point of access should be documented. While most commonly a standard manhole, access may also be in the form of Bilco Doors or custom design access doors. Damage may include a loose or damaged collar, a damaged or missing lid, or, in the case of Bilco Doors, a broken or damaged hinge. Measurements for these items should be item appropriate and include sufficient details to fully develop a scope of work. The total number of items should be noted as well as specific measurements as appropriate. For example, the field notes may include quantitative and qualitative descriptions such as: "Replace one (1) 4' diameter manhole lid", "Repair one (1) 5' diameter loose manhole collar", or "Repair four (4) 4"x8" steel hinges".

[Note: Notify MSMD staff immediately in all cases of missing or damaged manhole lids. MSMD staff will determine whether or not the work associated with the repair/replacement should be included in the scope of work narrative or will be performed by MSMD personnel (and, therefore, not included in the scope of work narrative)]

2.14 Riser Structure – Inside Riser Blockage

The total volume of material/debris to be removed from the structure should be measured in the field. However, due to the fact that the Public Inspection Program prohibits confined space entry, obtaining accurate measurements may prove difficult. Every effort should be made to obtain accurate estimates of the material(s) causing the blockage while ensuring inspection crews do not break the plane of the confined space. Tape measures should be used when feasible to determine the amount of material present (length of debris, depth of sediment, etc.). Existing features such as pipe diameters, riser diameters, etc. may be used to approximate the amount of material present, either through field measurements or the available plans of record. Visual observation of the blockage may be used to approximate the amount and/or type of material to obtain an acceptable estimate (for example, inspection crews may be able to visually estimate that eight (8) pieces of VDOT Class I rip-rap are inside the riser). Inspection crews should use their best judgment to obtain the most accurate measurements possible.

2.15 Riser Structure – Vegetation/External Obstructions

Vegetation and external obstructions that impede access to the riser should be estimated in an appropriate manner on a case by case basis. Standard measurements (length, width, height) of structural obstructions (e.g. walls, fences, etc.) should be taken, as well as any related observations that may affect the removal of such items. For example, nearby underground utilities, access issues, or significant footers that require equipment for their removal may affect the cost of a simple fence. In cases of external vegetation causing the obstruction, the condition, type, and amount of vegetation present should all be noted. The number and size of shrubs and trees should be noted and the diameters/heights of each measured. For additional information on the measuring of trees to be removed, please refer to Subsection 2.34.

[Note: It is important to distinguish between routine and non-routine maintenance in this instance. Routine maintenance for pond facilities should include the removal of woody stock, brush, and trees up to 2" in diameter from around all critical structures. Vegetation/external obstructions of the riser structure falling within this threshold should not be included in the scope of work narrative. MSMD staff should be notified through the mowing QC process and the obstructions should be removed under the standard Mow Package work.]

2.16 Riser Structure – Ladder/Steps Condition

Measurements associated damaged or missing ladders and steps include the following: total number of steps to be repaired and/or replaced; height and type of material of ladder; and, whether or not the ladder/steps are external to the structure or internal to the structure (and, therefore, require a confined space entry).

2.17 Riser Structure - Other

Any other non-routine maintenance items associated with the riser/control structure are included within this section. Field measurements (and the associated units of measurement used) should be appropriately selected based upon similar subsections discussed herein.

2.18 Principal Spillway Pipe - Spalling

Measurements associated with spalling on the Principal Spillway Pipe (PSP) should be performed in the same manner as Subsection 2.7.

2.19 Principal Spillway Pipe - Blockage

Blockages of the PSP should be measured in total volume of material to be removed and disposed. For small blockages at the end of the pipe, the volume may be estimated through direct measurements or visual observation. For example, an inspection crew may be able to measure the amount of sediment by sticking a tape measure within the pipe or estimating the amount of rip-rap observed. Field measurements for the diameter, length, and depth of material should be used when feasible. When field measurements are not feasible or attainable, information from the plans of record should be utilized. Only when no other information is available should pipe measurements be estimated. Similar to other items, field observations should also describe the type and condition of the material causing the blockage.

2.20 Principal Spillway Pipe - Joint Failure

Measurements associated with PSP joint failure should be performed in the same manner as Subsection 2.8.

2.21 Principal Spillway Pipe – Misaligned Joints

Inspection crews must first identify the degree of misalignment in order to determine the appropriate method of repair. Minor misalignment of joints (scored as a 3) may be repaired through parging. When possible, the width of the gap and diameter of the pipe should be measured. For those joints located within a confined space that preclude direct measurement, the total number of misaligned joints should be noted and estimates of the gap width provided to the fullest degree possible. [Since the misalignment in this case is within the PSP, it is important to note that in order to qualify as minor and be repaired through simple parging, the flow of water must not be impeded by the misaligned joints.]

Misaligned joints may be categorized as major (scored as a 2 or 1) because they either impeded the flow of water or the gap between the two pipe segments exceeds 3". Repair to correct these misaligned joints require substantial work. Field measurements required in these instances include the diameter of the pipe, the length of the misalignment (size of the gap), depth of the pipe/amount of backfill, and the segment length of the pipe on downstream end of the misalignment. Any other information that could prove useful to determine the cost to correct the misalignment should be included in the field measurements.

2.22 Principal Spillway Pipe – Separation

Separation within the PSP must first be identified in the field as minor (scored as a 3) or major (scored as a 2 or 1). Separation may be classified as minor if the separation gap is less than 3" and the separation occurred along the longitudinal axis of the pipe (i.e. the pipe has only pulled apart in a longitudinal manner so that both pipes are still at the same slope and there is no vertical drop between the pipes observed). In this case, the diameter of the pipe, the separation distance (gap), and pipe material should be noted when possible. For those joints located within a confined space that preclude direct measurement, the total number of misaligned joints should be noted and estimates of the gap width provided to the fullest degree possible.

Major separation occurs when one or more of the following conditions occur: the separation is greater than or equal to 3"; the pipes have separated vertically as well as longitudinally (i.e. there is a vertical drop across the pipes and the two pipes are now laying at different slopes); failure of the system is imminent; or additional deficiencies are present as a result of the separation (examples of this include a cave-in above the pipe or evidence of undermining beneath the pipe). Field measurements need to provide sufficient information to repair the deficiency based upon field conditions. These measurements include the PSP diameter, pipe material, downstream pipe segment length, separation distance (gap), and amount of backfill over the pipe.

2.23 Principal Spillway Pipe – Other

Any other non-routine maintenance items associated with the PSP are included within this section. Field measurements (and the associated units of measurement used) should be appropriately selected based upon similar subsections discussed herein.

2.24 Outfall Downstream - Spalling

Measurements associated with spalling on the downstream outfall structure should be performed in the same manner as Subsection 2.7.

2.25 Outfall Downstream – Undermining

The main measurements associated with undermining at the outfall structure are those required to determine the volume of material needed to stabilize the undermining. The void area under the structure should be measured directly in the field to determine the width, length, and depth. It is important to note that this area may extend either in front of the structure, underneath the structure, or both. Other information that should be noted by the inspection crews in the field include the condition of the receiving channel, the type of receiving channel (natural soil, rocky earth, concrete ditch), geometry of the receiving channel, and the condition of the structure itself. In the event that the undermining has caused deterioration or failure of the structure, additional measurements will be required. Minor deterioration/spalling/cracking that may be repaired through parging should be measured in accordance with Subsection 2.7. In instances where major repair or replacement of the structure is required, the structure type (end section, end wall, etc.) and size should be noted. If a concrete apron is present, the length, width, and thickness of the concrete should also be measured.

2.26 Outfall Downstream – Separation

Separation between the PSP and downstream outfall structure should be measured in a manner similar to Subsection 2.22. In the case of minor separation (scored as a 3), measurements should be taken to obtain the total surface area to be parged (width of gap and pipe diameter). Major separation (scored as a 2 or 1) must be evaluated in the field to determine the extent of damage and amount of necessary repairs. Instances where parging and/or slip-lining are not viable options to complete the repairs, the structure type, pipe size, and structure dimensions should be noted. Dimensions of the structure include width, height, and thickness.

The dimensions and geometry (angles) of any wing walls present should also be measured. Additional information gathered in the field should include access issues that exist, downstream outfall conditions (material/geometry of channel, presence of rip-rap, etc.), volume of excavation required, and any structural components present (e.g. handrail).

2.27 Outfall Downstream - Erosion

The area and depth of eroded areas should be measured in the field. Minor downstream erosion will likely be repaired through a combination of standard erosion control netting (e.g. jute mesh) and seeding. Therefore, minor erosion will often be measured only in terms of area to be stabilized (square yards). Measurements for significant areas of erosion

include the area to be stabilized (square yards), as well as the depth of erosion, to determine the amount of material in cubic yards required to stabilize the area. The material and condition of the area should be noted in the field and should include pertinent information such as channel type (natural, rip-rap, concrete, etc.) and channel geometry (V-ditch, trapezoidal ditch, etc.). Preparation of the scope of work narrative will include the determination as to whether or not temporary controls are required so the field notes should also provide qualitative descriptions of the erosion. Such descriptions may include whether or not the erosion is ongoing or has stabilized, condition of the downstream channel past the erosion, and descriptions of any potential downstream areas that are sensitive or may be impacted by the erosion (e.g. downstream structures or dwellings, streams, etc.).

2.28 Outfall Downstream - Cave-In

The size, depth, and location of any cave-ins encountered in the field should be noted in order to determine the amount of material required to fill and stabilize the area.

2.29 Outfall Downstream – Blockage

Often times a facility's PSP will outfall to a closed conduit system (e.g. manhole or curb inlet). The outfall pipe from this downstream structure should be evaluated as part of the visual assessment to determine whether or not downstream blockages are present within the system. If blockages are observed within the downstream outfall pipe, measurements should be performed in the same manner as Subsection 2.19.

2.30 Outfall Downstream – Displaced Rip-Rap

Field measurements should include the total area in need of rip-rap. The rip-rap that was displaced shall not be removed unless it obstructs a conveyance or structure. The length of rip-rap should be a minimum of 10' from the end of the structure; the minimum width of the rip-rap should be assumed to be 6'. For the various outfall types, the following measurements should be made in the field:

Pipe End: A minimum of 10' from the pipe end, unless additional area is needed based upon field

conditions. The width of the rip-rap should be 3 times the PSP diameter, but not less than

6' wide.

End-Section: A minimum of 10' from the end of the structure, unless additional area is needed based

upon field conditions. The width of the rip-rap should be 3 times the PSP diameter, but not

less than 6' wide.

End Wall: A minimum of 10' from the end of the structure, unless additional area is needed based

upon field conditions. The width of the rip-rap should be equal to the width of the structure.

but not less than 6'.

End Wall w/

Wing Walls: A minimum of 10' from the end of the wing walls, unless additional area is needed based

upon field conditions. The width of the rip-rap should be equal to the width of the structure from edge of wing wall to edge of wing wall. If no concrete apron is present, the area

'enclosed' by the structure should also be measured and included in the total area.

2.31 Outfall Downstream – Overgrown Vegetation

Overgrown vegetation in the vicinity of the outfall structure should be measured in the field in a manner similar to Subsection 2.15.

2.32 Outfall Downstream - Downstream Blockage

A downstream blockage usually refers to blockages in natural or man-made channels for facilities that outfall to daylight. Typical blockages consist of trash and debris, fallen trees, sediment deposition, and/or displaced rip-rap. The removal of downstream blockages should be determined on a case-by-case basis. Most often, the field measurements

associated with a downstream blockage will include the length, width, and depth (as appropriate) of the debris causing the blockage, as well as a short description of the condition of the material.

2.33 Outfall Downstream - Handrail Status

Damaged or missing handrail should be documented in the field. The extent of damage should be explicitly listed in the field notes. Typical measurements for damaged handrail may include the following: handrail type (e.g. HR-1, HR-2, etc.), diameter or rail; total linear feet of damaged or missing railing; number of loose or damaged joints, welds, or connections to structure; description of how handrail is attached to structure; and height of handrail. In cases where handrail is missing, the total linear footage and height required for installation is required.

2.34 Outfall Downstream - Tree Removal

The removal of tress greater than two inches (2") in diameter will be included in the non-routine maintenance scope of work narrative. The diameter and total number of trees to be removed should be noted. The diameter of all trees to be removed shall be measured in accordance with Section 12-0507.1A of the Fairfax County PFM, which states: "The diameter of all trees shall be measured at a height of 4.5 feet from the base of the trunk or as otherwise allowed in the latest edition of the Guide for Plant Appraisal, published by the International Society of Arboriculture."

Additional field observations associated with the removal of trees that should be noted include the accessibility to the trees and sensitive or critical items within the vicinity (e.g. power lines, nearby dwellings or structures, proximity of vehicular or pedestrian traffic, etc.) that may affect removal operations.

[Note: It should be noted that the removal of trees does not include the removal of the stump or associated root system. In most cases, the tree will be cut at ground level and the stump/roots left in place.]

2.35 Pond Floor – Silted-In/Debris 75%

This line item will be marked during the visual assessment of a facility only when approximately 75% or more of the total pond volume is silted in or full of debris. Typically, this maintenance item will not be included in the scope of work narrative as the work will be performed under a separate maintenance program involving pre- and post-sediment removal as-built surveys of the pond. Should inclusion of this maintenance item be included in the scope of work narrative, the total sediment to be removed should be estimated in cubic yards of material to be removed.

2.36 Pond Floor – Trash/Debris Removal

Trash and debris removal on the pond floor will vary by type, size, and amount. Trash/debris removal should be evaluated on a case-by-case basis. Most often, the field measurements associated with the removal of trash and debris include the total volume and a short description of the material to be removed.

2.37 Pond Floor - Tree/Vegetation Removal

Tree and vegetation on the pond floor that is deemed to be removed should be estimated in a similar manner to Subsection 2.34 and Subsection 2.15. It should be noted that trees and vegetation are allowed on the pond floors in most cases, as long as they are not impeding the flow of water or affecting the functionality of the facility.

2.38 Pond Floor - Other

Any other non-routine maintenance items associated with the pond floor are included within this section. Field measurements (and the associated units of measurement used) should be appropriately selected based upon similar subsections discussed herein.

2.39 Wetland Habitat - Trash and Debris

Trash and debris removal within wetland habitats should be estimated in manner similar to Subsection 2.26. Information contained in the plans of record (construction notes, maintenance specifications, etc.) should be reviewed to determine if any maintenance or disposal activities violate the intended design.

2.40 Wetland Habitat - Bare Spots

The location(s) of bare spots observed should be documented and the total area(s) of each measured. If the plans of record document a specific seed mix, this information should also be noted for quick reference during the preparation of the scope of work narrative.

2.41 Wetland Habitat – Sediment Deposition

The location(s) of sediment deposition should be documented and the size and depth of each measured to obtain the total volume of sediment present.

2.42 Wetland Habitat - Condition of Plants

Any plants within the habitat area that are dead, dying, damaged, or showing signs of poor health should be documented. Inspection crews should note the total number of plants in poor condition, as well as the species (may be identified through field observation or planting schedule), size, and extent of damage/deterioration for each.

2.43 Wetland Habitat - Erosion

Areas of erosion within the wetland habitat should be measured in a similar manner to Subsection 2.27.

2.44 Wetland Habitat – Ponding Water

Ponding water is not necessarily an item that will be measured. Instead, inspection crews should investigate the cause of the ponding water and determine the field measurements required in accordance with the appropriate subsection(s) contained herein. Causes of ponding water within a wetland habitat may include blockages, trash and debris, or sediment deposition. The plans of record should also be reviewed in this case to determine whether or not the wetland habitat and ponding water is actually a function of the design (i.e. the ponding water may be a sediment forebay and not an actual maintenance item).

2.45 Wetland Habitat - Undesired Vegetation

Overgrown vegetation, invasive species, and vegetation not included in the design may require removal. In the instance of easily identifiable plants, the total size and number of undesired plants should be noted.

In the event the undesired vegetation is a ground cover or vines (e.g. poison ivy), the total coverage area should be measured. A certified arborist may be required to prepare a removal plan, if the plantings cannot be confirmed with the plans of record. Further coordination with MSMD staff in these instances should occur.

[Note: Some undesired vegetation requires immediate notification to MSMD staff upon encountering them in the field. Giant Hogweed, for example, is toxic and poses a safety risk to inspection crews and the general public. In the event that Giant Hogweed is encountered, or thought possibly to be encountered, do not touch the plant and notify MSMD staff immediately.]

2.46 Wetland Habitat - Forebay Condition

Similarly to ponding water, forebay condition is not necessarily an item that will be measured. The field conditions of the forebay should be compared against the design information in the plans of record. Maintenance items and/or changes to the design should be documented in the field notes. Any deficiencies observed should be measured in accordance with the appropriate subsection(s) contained herein.

2.47 Wetland Habitat – Marsh Condition

The plans of record should be reviewed to determine the design and maintenance considerations associated with a designed marsh area. Similarly to Subsection 2.44 and Subsection 2.46, field measurements for any maintenance items within the marsh area should be in accordance with the appropriate subsection(s) contained herein.

2.48 Wetland Habitat – Micropool Condition

Similarly to ponding water, forebay condition, and marsh condition, the micropool condition is not necessarily an item that will be measured. The field conditions of the micropool should be compared against the design information in the plans of record. Maintenance items and/or changes to the design should be documented in the field notes. Any deficiencies observed should be measured in accordance with the appropriate subsection(s) contained herein. Plans should be reviewed in particular for any type of drawdown duration for the micropool to ensure the facility is holding water for the intended length of time.

2.49 Wetland Habitat – Posted Sign(s) Condition

Wetland habitat signage should be reviewed and measured in the field in a similar manner to Subsection 2.

2.50 Wetland Habitat - Tree Removal

Tree removal within the wetland habitat should be measured in accordance with Subsection 2.34.

2.51 Wetland Habitat - Other

Any other non-routine maintenance items associated with the wetland habitat are included within this section. Field measurements (and the associated units of measurement used) should be appropriately selected based upon similar subsections discussed herein.

2.52 Dam / Berm - Toe Soft Spots

Soft spots within 10' of the bottom of slope, or toe, of the dam/berm should be measured. The total area and location(s) of the soft spots should be documented. Inspection crews should also include a qualitative description of the area noting the degree of saturation, possible sources of water contributing to the soft spot, and whether or not the situation appears to be worsening.

2.53 Dam / Berm – Slope Erosion

Areas of erosion found on the dam/berm (or within 10' of the toe of the dam) should be measured in a similar manner to Subsection 2.27. Since the erosion in this case is located on the dam, all areas of erosion should be evaluated and measured in the field as though the erosion could be categorized as major. The area, depth, and a qualitative description (e.g. stabilized, worsening, etc.) of the erosion should be included.

2.54 Dam / Berm - Bare Spots

The location(s) of bare spots observed should be documented and the total area(s) of each measured. Field observations should also include the presence (or lack thereof) and condition of any topsoil in the area.

2.55 Dam / Berm - Cave-In

Cave-ins encountered on the dam/berm should be measured in a similar manner to Subsection 2.28.

2.56 Dam / Berm – Animal Holes

The size and location of all animal holes found on the dam/berm should be accurately depicted. The condition of the hole should also be noted, specifically whether or not it appears as though the hole is actively being used by an animal. Inspection crews should attempt to measure the depth of the animal hole.

2.57 Dam / Berm - Tree Removal

Tree removal on the dam/berm should be measured in the same manner as Subsection 2.34.

2.58 Dam / Berm - Overgrown Vegetation

The location(s) of any overgrown vegetation should be documented and measured in accordance with Subsection 2.15. Attention should be paid to this item to ensure routine maintenance is not included in the scope of work narrative as discussed in Subsection 2.15.

2.59 Dam / Berm - Alterations

Any alterations to the dam/berm not shown on the plans of record should be documented and measured in accordance with the most appropriate subsection(s) discussed herein.

2.60 Dam / Berm - Other

Any other non-routine maintenance items associated with the dam/berm are included within this section. Field measurements (and the associated units of measurement used) should be appropriately selected based upon similar subsections discussed herein.

2.61 Emergency Spillway - Erosion

Areas of erosion within the emergency spillway should be measured in a similar manner to Subsection 2.27. This is not applicable to combined principal/emergency spillway structures.

2.62 Emergency Spillway - Bare Spots

Bare spots observed within the emergency spillway should be measured in a similar manner to Subsection 2.54. This is not applicable to combined principal/emergency spillway structures.

2.63 Emergency Spillway – Overgrown Vegetation

The location(s) of any overgrown vegetation observed on the emergency spillway should be documented and measured in accordance with Subsection 2.15. Attention should be paid to this item to ensure routine maintenance is not included in the scope of work narrative as discussed in Subsection 2.15.

2.64 Emergency Spillway – Blockage

Depending upon the type of emergency spillway, the measurements associated with blockages differ slightly. Blockages of emergency spillways draining via overland flow should be measured in accordance with Subsection 2.32 and Subsection 2.10. Emergency spillways that are structures and drain via a closed conduit system should be evaluated and measured in accordance with Subsection 2.19.

2.65 Emergency Spillway – Tree Removal

Tree removal in the vicinity of the emergency spillway should be measured in a similar manner to Subsection 2.34.

2.66 Emergency Spillway – Other

Any other non-routine maintenance items associated with the emergency spillway are included within this section. Field measurements (and the associated units of measurement used) should be appropriately selected based upon similar subsections discussed herein.

2.67 Upstream Inflows - Spalling

Spalling on upstream inflows should be measured in a similar manner to Subsection 2.7.

2.68 Upstream Inflows – Undermining

Undermining observed at upstream inflows should be measured in a similar manner to Subsection 2.25.

2.69 Upstream Inflows – Separation

Separation associated with upstream inflows should be measured in a similar manner to Subsection 2.22 (separation observed inside the pipe) and Subsection 2.26 (separation observed between the structure and pipe).

2.70 Upstream Inflows – Erosion

Areas of erosion in the vicinity of any upstream inflows should be measured in a similar manner to Subsection 2.27.

2.71 Upstream Inflows – Cave-In

Cave-ins observed in the vicinity of any upstream inflows should be measured in a similar manner to Subsection 2.28.

2.72 Upstream Inflows – Blockage

Blockages observed within the pipes for any upstream inflow should be measured in a similar manner to Subsection 2.19.

2.73 Upstream Inflows - Displaced Rip-Rap

Displaced rip-rap observed at upstream inflows should be measured in a similar manner to Subsection 2.30.

2.74 Upstream Inflows – Overgrown Vegetation

Overgrown vegetation observed at any upstream inflow should be measured in a similar manner to Subsection 2.15.

2.75 Upstream Inflows – Outflow Obstruction

Outflow obstructions located at upstream inflows may be treated as downstream blockages and should be measured in a similar manner to Subsection 2.32.

2.76 Upstream Inflows - Handrail Status

The handrail status at upstream inflows should be evaluated in a similar manner to Subsection 2.3

2.77 Upstream Inflows – Misaligned Joints

Misaligned joints observed at upstream inflows should be measured in a similar manner to Subsection 2.21.

2.78 Pond Flow Low Flow - Sedimentation

Sedimentation with the low flow ditch system should be measured in order to determine the total volume of material to be removed. The total length of the sedimentation within the low flow ditch should be measured. Additional field observations/measurements should include the depth of the sediment to be removed, the geometry of the low flow ditch, any applicable measurements (bottom width, top width, height, etc.), and the vertical height difference between the top of the ditch and the top of the sediment.

2.79 Pond Flow Low Flow – Detoured Flow Line

A detoured flow line is not necessarily an item that will be measured. Instead, inspection crews should investigate the cause of the detoured flow line and determine the field measurements required in accordance with the appropriate subsection(s) contained herein. Causes of detoured flow lines may include blockages, trash and debris, sediment deposition, or overgrown vegetation. Once the cause of the detoured flow line is determined, field measurements should proceed in accordance with the appropriate subsection discussed herein.

2.80 Pond Flow Low Flow – Obstructions

Any obstructions impeding the flow of water within the low flow ditch system should be quantified under this section (the only exception being sediment since this will be measured in accordance with Subsection 2.78). Inspection crews should use discretion based upon field conditions to determine the most appropriate means of quantifying the obstruction. Examples of this include a damaged concrete trickle ditch that is causing a blockage or rip-rap that has washed down from an inflow.

2.81 Pond Flow Low Flow - Erosion/Trenching/Roots

Erosion observed along or beside a low flow ditch system should be measured in accordance with Subsection 2.27. Erosion that has progressed and is causing undermining and/or trenching along or underneath the ditch system should be measured in a similar manner to Subsection 2.25. Roots in the vicinity that are causing damage to the low flow ditch system, or impeding the flow of water within the ditch system, and have been deemed to be removed should be measured as well. The removal of the tree will be in accordance with Subsection 2.34. Inspection crews should measure the distance from the root damage back to the tree should account for the excavation required to remove the severed root. Field measurements should account for any other pertinent information including, but not limited to, the amount of backfill required and whether or not the stump requires removal as well.

2.82 Encroachments / Modifications - Pond

Encroachments and modifications to ponds are typically noted in the visual assessment so that MSMD personnel are aware of the conditions, but usually do not require any actual maintenance to be performed. Items that are causing

encroachments are typically privately owned and, therefore, would be adjusted, relocated, or removed at the owner's expense. Encroachments/modifications to the pond should be relayed to MSMD personnel and only included in the scope of work narrative when directed to do so by MSMD staff.

2.83 Encroachments / Modifications - Embankments

Encroachments and modifications to embankments are typically noted in the visual assessment so that MSMD personnel are aware of the conditions, but usually do not require any actual maintenance to be performed. Items that are causing encroachments are typically privately owned and, therefore, would be adjusted, relocated, or removed at the owner's expense. Encroachments/modifications to the embankment should be relayed to MSMD personnel and only included in the scope of work narrative when directed to do so by MSMD staff.

2.84 Encroachments / Modifications - Spillway

Encroachments and modifications to spillways (either principal or emergency) are typically noted in the visual assessment so that MSMD personnel are aware of the conditions, but usually do not require any actual maintenance to be performed. Items that are causing encroachments are typically privately owned and, therefore, would be adjusted, relocated, or removed at the owner's expense. Encroachments/modifications to the spillway should be relayed to MSMD personnel and only included in the scope of work narrative when directed to do so by MSMD staff.

2.85 Encroachments / Modifications – Modifications

Any modifications to a facility (or its associated components) that affect its design and/or functioning should be well documented in the field. Inspection crews should use their discretion when evaluating modifications to determine the method for obtaining field measurements in accordance with the most appropriate subsection discussed herein. In any case, MSMD staff should be notified of any modifications to a facility.

2.86 Mosquito Habitat Location - Pond Floor

Mosquito habitats usually present themselves due to a separate, underlying maintenance issue (e.g. a blockage is preventing the flow of water or a riser structure's floor is below the outfall invert). The area of ponding, however, may require treatment for the time between the visual assessment and the completion of the required maintenance. Therefore, all mosquito habitats should be measured to estimate the total volume of water to be treated. The surface area and average depth should be noted based upon field observations.

2.87 Mosquito Habitat Location – Outfall

Mosquito habitats usually present themselves due to a separate, underlying maintenance issue (e.g. a blockage is preventing the flow of water or a riser structure's floor is below the outfall invert). The area of ponding, however, may require treatment for the time between the visual assessment and the completion of the required maintenance. Therefore, all mosquito habitats should be measured to estimate the total volume of water to be treated. The surface area and average depth should be noted based upon field observations.

2.88 Mosquito Habitat Location – Other

Mosquito habitats usually present themselves due to a separate, underlying maintenance issue (e.g. a blockage is preventing the flow of water or a riser structure's floor is below the outfall invert). The area of ponding, however, may require treatment for the time between the visual assessment and the completion of the required maintenance. Therefore, all mosquito habitats should be measured to estimate the total volume of water to be treated. The surface area and average depth should be noted based upon field observations.

Following completion of the visual assessment, the inspection form and field notes should be quickly reviewed to ensure all necessary measurements have been obtained. It is recommended to keep a copy of this section in the field for reference while performing visual assessments. The completed inspection form, photos, and field notes will be used in development of the scope of work narrative and cost estimate, and should be reviewed to ensure accuracy and completeness.

3 Preparation of the Scope of Work Narrative and Cost Estimate

This section discusses the preparation of the scope of work narrative and cost estimate. Using the inspection forms and measurements obtained in the field by the inspection crews, the scope of work narrative outlines the required non-routine maintenance required for a facility. The narrative includes a qualitative description, a quantitative description, supporting photographs from the visual assessment for each maintenance item observed in the field, and will be used by the general contractor(s) to develop a proposals to perform the work. The cost estimate will provide MSMD staff an approximate cost of the maintenance work to compare against the cost proposals received from general contractors.

The preparation of the scope of work narrative begins following the QC review of the inspection form and photos for a facility. This will ensure the scope of work narrative includes all required non-routine maintenance items. The following outlines the steps for completing the scope of work narrative:

- 1. Copy the blank template (J:\STW\SWM_Branch_Assets\Main\Public\Templates\SOW-NARRATIVE.xlsx) to the facility asset folder and rename it to SITEID_FACILITYID_SOW-NARRATIVE.xlsx.
- 2. Update the facility ID number and date of inspection at the top of the worksheet.
- 3. Complete the "Visual Condition Assessment Results" section in the top left of the form. This section shall include a short description (qualitative) of each non-routine maintenance item. A photo from the visual assessment should be included in the narrative for each maintenance item listed. The description for each maintenance item should also include a reference to the corresponding photo showing the field conditions prompting the maintenance. [For example, "1. Spalling observed on riser (see photo 1)".]
- 4. Using the field measurements, a corresponding quantity for each maintenance item should be developed and included in the "Scope of Work Description" section of the worksheet. The description in this section should be very similar to the description provided under the Visual Condition Assessment Results section, but should also include the corresponding quantity [For example, "1. Parge 16 SF on face of riser].
- 5. Within the facility's electronic asset folder, save the completed scope of work narrative within the "Inspection" sub-folder.
- 6. Following completion of the scope of work narrative, the cost estimate should be prepared. A blank copy of the cost estimate should be saved from the public template folder (J:\STW\SWM_Branch_Assets\Main\Public\Templates\SiteID_FacilityID_Non-Routine Cost Estimate.xlsx) and saved to within the same "Inspection" sub-folder as the scope of work narrative.
- 7. Rename the template to include the Site ID and Facility ID for each pond. The top of the cost estimate worksheet should be updated to include the following information:
 - a. Site ID and Facility ID
 - b. Date of Inspection
 - c. Date of Estimate
 - d. Estimate Prepared by (Company Name/Abbreviation)

8. Complete the cost estimate worksheet to include all maintenance items required for the pond. Each item included in the scope of work narrative should be included in the cost estimate.

[Note: The cost estimate worksheet includes those maintenance line items most often observed in the field. In order to provide MSMD staff with the most accurate estimate possible, additional line items deemed necessary by the engineering contractor may be added to the worksheet. These line items should be included under a "Non-Std" line item at the end of the worksheet on a case-by-case basis.]

The deliverables for each public facility undergoing a visual assessment will include an electronic copy of the following:

- a. inspection form(s)
- b. inspection photos
- c. scope of work narrative
- d. cost estimate
- e. scanned copy of field notes/measurements (if determined necessary on a case-by-case basis by the engineering contractor)

Further discussion of the overall submittal procedure and schedule is included in Section 3.4 of this document.

As with the collection of the field measurements, the preparation of the cost estimate and derivation of the units of measure for each inspection form item varies slightly among the maintenance items. The following subsections discuss each inspection item in greater detail and provide the methodology to convert the field measurements obtained during the visual assessment to the standard units of measure required to complete the cost estimate.

3.1 Site Accessibility

It is difficult to apply a standard methodology to determine an associated cost for the site accessibility inspection item. It is difficult to predict all of the items that may preclude access to a facility. Engineering contractors must use sound engineering judgment while preparing the cost estimate for any non-routine maintenance items falling under this section. A damaged access road, for example, may be included in the cost estimate under line items #43, #44, and #45. Other items included under this section should be evaluated on a case-by-case basis and included in the cost estimate as deemed appropriate by the engineering contractor.

3.2 Structure Accessibility

Specific items pertaining to structure accessibility are discussed in detail in subsequent subsections.

3.3 Facility Sign

The replacement of missing or displaced facility signs will be estimated using cost estimate line items #39 or #40, depending upon whether or not a new sign post is required. This estimate is based on a per sign basis and may be taken directly from the field notes.

3.4 Facility Labeling

No estimate is required for this item. Facility and watershed labeling is included in a separate maintenance process and will not be included in the cost estimate.

3.5 Riser Structure - Pad Lock Missing

No estimate is required for this item. The replacement/furnishing of missing pad locks and chains is included in a separate maintenance process and will not be included in the cost estimate.

3.6 Riser Structure – Trash Rack Missing

Trash racks must be priced on a case by case basis. Based upon either the detail(s) included in the plans of record, the field measurements, or a combination of the two, the total amount of material (steel) used in the fabrication must be determined. The total amount of material should then be converted to a weight to determine the final pricing on a per pound basis.

Low-Flow Trash Rack Estimates: Most low-flow trash racks will need to be designed on an individual basis based upon the plan details or field constraints. The field measurements or plan detail(s) will be used to determine the total amount of steel used. The total amount of material used may be converted to a weight using a standard value equal to 490 lbs. / ft³. Once the weight is determined, the total price may be estimated using line item #36 from the cost estimate worksheet.

Top Trash Rack Estimates: When available, plan details and/or field measurements should be used to determine the most accurate estimate of the total amount of steel required to fabricate the missing top trash rack. Once the total amount of steel is known, the total cost may be determined in the same manner as above, with the weight of steel estimated to be 490 lbs. / ft³ and the average cost determined by using line item #37 from the cost estimate worksheet. When plan details are not readily available to determine the required trash rack design, an approximate total weight may be determined by using the VDOT Road & Bridge Standards. For a square riser with a 4'-0" interior dimension and a 5'-4" exterior dimension, the VDOT Road & Bridge Standards estimates the total weight of an acceptable steel trash rack to be 188 pounds. For circular riser structures, the VDOT Road & Bridge Standards estimates the following weights (in pounds):

Riser Interior Dia. (feet)	Approx. Weight of Trash Rack (pounds)
2	46
3	82
4	120
5	169
6	227
7	290
8	341

[Note: The assumed weights above do not include the associated weight of any anti-vortex devices that may be required. Required anti-vortex devices should be calculated separately in accordance with Subsection 3.9]

3.7 Riser Structure – Spalling

The cost to repair spalling on or inside the riser structure is estimated on a square footage basis using line item #19 on the cost estimate worksheet. The total area to be parged should be determined directly from the field measurements.

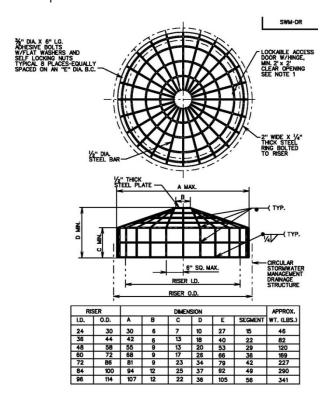
3.8 Riser Structure – Joint Failure

Similarly to Subsection 3.7, joint failure may be repaired through parging. The associated maintenance cost to perform the repairs is also estimated using line item #19 on the cost estimate worksheet. The total area to be parged should be determined directly from the field measurements.

3.9 Riser Structure – Anti-Vortex Condition

If required by the design but not installed in the field, an anti-vortex device should be included in the cost estimate using line item #37. The total amount of material may be calculated based upon the design of the trash rack, which

then may be converted to a total weight to determine the cost on a per pound basis. In the event that the riser structure is also missing the trash rack, the anti-vortex device must be included in addition to the cost of the trash rack. The assumptions made under Subsection 3.6 do not include an anti-vortex device.



Example: A standard 4' circular riser structure is missing its top trash rack. Based upon the design, an anti-vortex device is required. The plan lacks specific design details and only calls out for a "standard trash rack". Since the plans do not specify the trash rack design and there is no trash rack installed in the field to measure, assumptions will be made based upon the VDOT Road & Bridge Standards. The following detail and table is taken from Section 114.07 of the VDOT Road & Bridge Standards:

The total weight may be approximated by determining the total amount of steel:

Area = (48"x13")+[2x(1/2)(19.5")(7")]+(9"x7")

Area = 823.5 sq. in.

Assuming ½" thick plate, the volume equals:

 $V = (823.5 \text{ sq. in.}) \times (1/2^{\circ}) = 411.75 \text{ cu. in.}$

Converting this to cubic feet results in a total volume of steel equal to 0.238 cubic feet.

The total weight may then be approximated at $W = (0.238 \text{ cu. feet}) \times (490 \text{ lbs./ft}^3) = 116.75 \text{ lbs.}$

The total cost is then estimated to be 116.75 lbs. at a unit cost of \$10.50/lbs, or \$1,225.88.

3.10 Riser Structure -Trash Rack Blockage

For typical blockages, inspection crews will simply note in the field that removal of debris is required from the low-flow trash rack. These smaller, routine blockages should be included in the cost estimate on a per facility basis using line item #66. Typical blockages include minor sediment, leaves, grass clippings, trash, and small debris (sticks, branches, etc.).

Non-typical blockages should be included in the cost estimate using line item #17. Field measurements will include the necessary measurements in these instances to determine the total cubic feet of debris to be removed. Non-typical blockages estimated using line item #17 may include large debris (logs, fallen trees, etc.) or an unusually large amount of small debris. In cases where the blockage is a result of a large amount of sediment, the engineering contractor should use sound judgment based upon field conditions to evaluate whether or not the cost should be

estimated using line item #17 or additional costs should be accounted for through the use of line item #69.

3.11 Riser Structure -Orifice Blockage

Small orifice blockages may be estimated using cost estimate line item #66 in a similar manner to Subsection 3.10. Additional costs should also be evaluated to determine whether or not any non-standard items should be included in the cost estimate (for example, if the orifice blockage is preventing the pond from draining, costs for dewatering services may be warranted).

3.12 Riser Structure – Top Trash Rack Blockage

Estimate preparation associated with top trash rack blockages should be performed in the same general manner as Subsection 3.10. Typical top trash rack blockages should be distinguished from low-flow trash rack blockages by using line item #67 on the cost estimate worksheet in lieu of line item #66.

3.13 Riser Structure – Manhole Condition

Non-routine maintenance work associated with the "Riser Structure – Manhole Condition" inspection item varies in nature to the degree that the engineering contractor should use sound judgment to determine the most appropriate line item(s) on a case by case basis. Non-standard items should be included in the cost estimate as conditions warrant.

3.14 Riser Structure – Inside Riser Blockage

Inside riser blockages should be included in the cost estimate using line item #17. The total volume (cubic feet) of the blockage may be determined directly from the field measurements. When field conditions prevent inspection crews from obtaining direct measurements of the blockage, the engineering contractor should use their best judgment while preparing the scope of work narrative and cost estimate based upon field conditions, photos, and known data.

3.15 Riser Structure – Vegetation/External Obstructions

Removal of vegetation that prohibits or restricts access to the riser should be included in the cost estimate using line items #1 though #8 as applicable. General clearing of overgrown vegetation, woody stock, and/or trees up to 2" in diameter should be estimated using line item #1 on a per tenth-acre basis. The field measurements should include the total area (square feet) of the overgrown vegetation. Unit conversion may then be applied directly to the field measurements for inclusion in the cost estimate. Any trees greater than 2" in diameter should be estimated using line items #2 though #6 as applicable. Typical tree removal involves cutting the tree at ground level and leaving the stump in place; additional costs for stump removal should be included on a case-by-case basis as field conditions warrant.

Other external obstructions (e.g. fences, walls, etc.) should be included in the cost estimate using an appropriate line item. In cases where no line item is applicable, the engineering contractor should include a non-standard line item to account for the cost(s). Examples may include the removal and/or resetting of a fence (non-standard line item) or the removal of sediment or debris that has buried the access (line item #17).

3.16 Riser Structure – Ladder/Steps Condition

The repair to, or replacement of, access ladders and steps for a facility should be included in the scope of work narrative using appropriate units (e.g. total number of steps to install or repair; total height of ladder; etc.). Inclusion in the cost estimate will most likely be through the addition of a non-standard line item.

3.17 Riser Structure – Other

Engineering contractors should use sound judgment to include any maintenance items scored under this category using the appropriate line item(s) in the cost estimate worksheet. Non-standard line items should be added to the cost estimate as deemed necessary on a case-by-case basis.

3.18 Principal Spillway Pipe – Spalling

Estimate preparation associated with spalling on the Principal Spillway Pipe (PSP) should be performed in the same manner as Subsection 3.7.

3.19 Principal Spillway Pipe – Blockage

Blockages of the PSP should be estimated using cost estimate line item #17 on a per cubic yard basis. Field measurements of the diameter, length, and depth of material should be available when preparing the scope of work narrative and cost estimate. The volume of sediment may be estimated through the volume of a cylinder. Multiplying the total volume of the pipe by the percentage of the pipe blocked results in the volume of material to be removed within an acceptable tolerance.

Example: approximately 33% of a 65'-18" PSP is blocked with sediment. The blockage is observed at both the upstream and downstream end of the PSP indicating the pipe is blocked for its entire length.

Calculate the total volume of the pipe: $V = \pi r^2 l$

 $V = \pi(0.75^2)(65)$ $V = 114.86 \text{ ft}^3$

Multiply the percentage blocked by the total volume: V_{remove} = (33%)(114.86 ft³)

 $V_{remove} = 37.90 \text{ ft}^3$ $V_{remove} = \pm 38 \text{ ft}^3$ $V_{remove} = \pm 1.41 \text{ yd}^3$

This would result in an approximate cost of \$42.30 (1.41 yd3 x \$30.00/yd3)

Minor blockages of the PSP by materials such as sediment, leaves, and debris may be estimated using line item #18 (Power flush storm pipe) on a per linear foot basis. In these cases, the total length of the PSP should be used in the estimate.

3.20 Principal Spillway Pipe – Joint Failure

Estimate preparation associated with PSP joint failure should be performed in the same manner as Subsection 3.8.

3.21 Principal Spillway Pipe – Misaligned Joints

Pipes with minor misalignments (scored a 3) may be repaired through parging and the associated cost estimated on a square footage basis using line item #19 on the cost estimate worksheet. The total area to be parged should be determined from the field measurements (field measurements should include diameter of pipe and length of gap). It should be assumed that 1" on each side of the gap will also be parged. Therefore, the area to be parged may be determined by adding 2" to the gap width and multiplying this total width by the interior circumference of the pipe (where the interior circumference is $C=\pi d$).

Example: A 15" PSP is observed have misaligned joints that have a gap width equal to 1".

The total area to be parged is: $A = (1" + 2") \times (\pi \times 15")$ $A = (3") \times (47.12")$ A = 141.36 sq. in. A = 0.98 sq. ft.A = 1 sq. ft.

The cost may then be estimated to be approximately \$50.00 (unit cost equal to \$50.00 per sq. ft.)

Direct measurement of the misalignment is preferred; however, due to confined space entry restrictions, field crews are not always able to obtain direct measurements. In instances where the misalignment distance (gap width) is approximated, the cost estimate should still be prepared in the manner described above.

Furthermore, due to field limitations, misaligned joints may not be observed until returning to the office and editing the photos (i.e. a joint may not be readily visible in the field due to poor light, but a minor misalignment is revealed while processing/lightening the photos in the office). In this case, the gap width should still be approximated if feasible and the cost estimated in the manner described above. In those instances where a valid approximation of the total square footage to be parged may not be obtained, the repair should be estimated in accordance with cost estimate line item #20. The total cost will be estimated based upon a per joint cost equal to \$75.00.

Repair to pipes with major misaligned joints varies by the extent of repair necessary. Prior to preparation of the scope of work narrative, it is recommended the engineering contractor discuss the situation with MSMD staff. Major misalignments within the PSP for facilities with short pipe runs, small embankments, etc. will most likely be included in the scope of work narrative. Descriptions under the "Visual Condition Assessment Results" and "Scope of Work Description" should be limited to simple descriptions such as "Repair misaligned joints within PSP" so as to not prescribe means and methods to the contractor(s). The cost estimate portion, however, should include all required line items to complete the work. This may include line items to perform all aspects of the non-routine maintenance such as excavation, the removal and re-setting of the pipe, backfill, topsoil and seeding, restoration of disturbed areas, erosion control measures, etc. Guidance from MSMD staff regarding the approach to the preparation of the scope of work narrative is recommended in order to decrease unnecessary iterations of the estimate. The goal in this case would be to know prior to completion of the scope of work narrative whether a maintenance contractor would perform the work or if the repairs would require design and bidding under a MSMD project.

3.22 Principal Spillway Pipe – Separation

The minor separation of pipes (scored a 3) may be repaired through parging and the associated cost estimated on a square footage basis using line item #19 on the cost estimate worksheet. The total area to be parged should be determined from the field measurements (field measurements should include diameter of pipe and length of gap). It should be assumed that 1" on each side of the gap will also be parged. Therefore, the area to be parged may be determined by adding 2" to the gap width and multiplying this total width by the interior circumference of the pipe (where the interior circumference is $C=\pi d$).

Example: An 18" PSP is observed to be separated from the outfall structure by 2".

The total area to be parged is: $A = (2" + 2") \times (\pi \times 18")$ $A = (4") \times (56.55")$ A = 226.19 sq. in.A = 1.57 sq. ft.

The cost may then be estimated to be approximately \$78.50 (unit cost equal to \$50.00 per sq. ft.)

Similarly to Subsection 3.21, this is the preferred method of approximating the cost associated with the repair of minor pipe separation. However, due to confined space entry restrictions, field crews are not always able to obtain direct measurements. In instances where the separation distance (gap width) is approximated, the cost estimate should still be prepared in the manner described above.

Furthermore, due to field limitations, joints with separation may not be observed until returning to the office and editing the photos (i.e. a joint may not be readily visible in the field due to poor light, but a minor separation is revealed while

processing/lightening the photos in the office). In this case, the gap width should still be approximated if feasible and the cost estimated in the manner described above. In those instances where a valid approximation of the total square footage to be parged may not be obtained, the repair should be estimated in accordance with cost estimate line item #20. The total cost will be estimated based upon a per joint cost equal to \$75.00.

Repair to major separation varies by the extent of repair necessary and the PSP material type. Prior to preparation of the scope of work narrative, it is recommended the engineering contractor discuss the situation with MSMD staff. Major separation within the PSP for facilities with short pipe runs, small embankments, etc. will most likely be included in the scope of work narrative. Descriptions under the "Visual Condition Assessment Results" and "Scope of Work Description" should be limited to simple descriptions such as "Repair separation within PSP" so as to not prescribe means and methods to the contractor(s). The cost estimate portion, however, should include all required line items to complete the work. This may include line items to perform all aspects of the non-routine maintenance such as excavation, the removal and re-setting of the pipe, the installation of a pipe collar, backfill, topsoil and seeding, restoration of disturbed areas, erosion control measures, etc. Guidance from MSMD staff regarding the approach to the preparation of the scope of work narrative is recommended in order to decrease unnecessary iterations of the estimate. The goal in this case would be to know prior to completion of the scope of work narrative whether a maintenance contractor would perform the work or if the repairs would require design and bidding under a MSMD project.

3.23 Principal Spillway Pipe – Other

Engineering contractors should use sound judgment to include any maintenance items scored under this category using the appropriate line item(s) in the cost estimate worksheet. Non-standard line items should be added to the cost estimate as deemed necessary on a case-by-case basis.

3.24 Outfall Downstream - Spalling

Estimate preparation associated with spalling on the downstream outfall structure should be performed in the same manner as Subsection 3.7.

3.25 Outfall Downstream – Undermining

Minor undermining should be based upon the required volume of material required to stabilize the ground beneath the outfall structure. The total volume may be estimated directly from the field measurements. This volume should then be inflated by 10% to account for soil compaction/shrinking/swelling. The cost to repair the undermining may then be estimated using line item #11 on the cost estimate worksheet.

Severe undermining may require the inclusion of non-standard line items in addition to line item #11. The undermining may be severe enough that there is damage to the outfall structure and/or pipe. Additional items such as repair to, or replacement of, the outfall structure or pipe should be included in the cost estimate through a non-standard line item as field conditions warrant.

3.26 Outfall Downstream – Separation

Minor separation between the PSP and downstream outfall structure should be included in the cost estimate using line item #20 (Parge existing joints or junction to structure). Major separation must be evaluated on a case-by-case basis to include all required items (either standard or non-standard line items) in the cost estimate. Items included in addition to line item #20 may include the replacement of the outfall structure and/or pipe, controlled fill to stabilize the area, and erosion control measures.

3.27 Outfall Downstream - Erosion

Downstream erosion will most often be repaired through the installation of rip-rap in accordance with cost estimate line items #32 through #35. The area in need of repair may be obtained directly from the field measurements and estimated using a per square yard unit cost.

Other factors to consider while preparing the scope of work narrative and cost estimate for repair of eroded areas include:

- Minor areas of erosion to be stabilized through re-establishment of ground cover (e.g. minor erosion that may be repaired through seeding or sodding) should be included in the cost estimate using line items #56, #57, #58, and #59 as appropriate.
- The installation of erosion and sediment controls should be included in the cost estimate as warranted by field conditions. If deemed required, these items should be included using line items #51 #55 as appropriate.
- Areas of significant erosion to be stabilized through the import and compaction of soil (in lieu of rip-rap) should be included using line #11 and estimated on a volume (cubic yards) basis.
- Consideration to the use of grouted rip-rap should be given for locations subject to flow with large volumes or high velocities.
- Areas of erosion located along tributaries or perennial streams may also warrant consideration of gabion baskets using cost estimate line item #38.

3.28 Outfall Downstream – Cave-In

Cave-ins not located on the dam will most often be repaired and stabilized using controlled fill and may be included in the cost estimate using line item #11. The field measurements should be used to obtain the total volume of the cave-in. This volume should then be inflated by 10% to account for soil compaction/shrinking/swelling.

3.29 Outfall Downstream – Blockage

Estimate preparation associated with blockage within the downstream outfall pipe(s) should be performed in the same manner as Subsection 3.19.

3.30 Outfall Downstream – Displaced Rip-Rap

The area of rip-rap to be installed should be taken directly from the field measurements, converted to a total area in square yards, and included in the cost estimate using line item #32, #33, #34, or #35 as applicable.

3.31 Outfall Downstream – Overgrown Vegetation

Overgrown vegetation in the vicinity of the outfall structure should be measured in the field in a manner similar to Subsection 3.15.

3.32 Outfall Downstream – Downstream Blockage

The removal of downstream blockages should be included in the cost estimate using the most appropriate line item based upon the type of blockage. Blockages caused by trees and debris, for example, may be included in the cost estimate on a cubic yard basis using line item #17. Other cases may involve using line item #69 for blockages caused by excessive amounts of sediment or line item #70 for blockages caused by rip-rap. Sound judgment should be used to apply the most applicable cost estimate item based upon the type of blockage, field measurements, and field observations.

3.33 Outfall Downstream - Handrail Status

Replacement of handrail should be included in the cost estimate using the dimensions obtained in the field. The cost should be included in the estimate using either line item #46 or #47 for HR-1 or HR-2, respectively.

3.34 Outfall Downstream – Tree Removal

The descriptions included in the scope of work narrative for the removal of trees should provide the total number of trees to be removed and their associated diameters. Examples of such descriptions may be similar to "Remove 2-4" diameter trees at outfall" or "Remove 1-8" tree and 3-12" trees at outfall".

Standard costs for tree removals (based upon diameter size) are included in the cost estimate worksheet in line items #2 through #6. The total number of trees to be removed in each size range should be included based upon the field measurements.

[Note: It should be noted that the removal of trees does not include the removal of the stump or associated root system. In most cases, the tree will be cut at ground level and the stump/roots left in place. Individual cases requiring the removal of a tree's stump should be included in the cost estimate using line items #7 and/or #8 as applicable.]

3.35 Pond Floor – Silted-In/Debris 75%

Typically, this item will not be included in the scope of work estimate as the removal of sediment from a pond that is 75% silted in is performed under a separate MSMD project. Should MSMD staff determine a facility is in need of sediment removal, the maintenance shall be performed under a separate sediment removal project with pre- and post-removal as-built surveys. In the event that this maintenance item is included in the scope of work narrative and cost estimate, the total sediment to be removed should be estimated in cubic yards and included in the cost estimate using line item #69.

3.36 Pond Floor – Trash/Debris Removal

Trash and debris removal should be estimated using line item #17 on the cost estimate. The total cubic yards of material to be removed should be able to be directly obtained from the field measurements.

3.37 Pond Floor - Tree/Vegetation Removal

Estimate preparation for the removal of trees and vegetation on the pond floor should be performed in a similar manner to Subsection 3.15 and Subsection 3.34.

3.38 Pond Floor - Other

Engineering contractors should use sound judgment to include any maintenance items scored under this category using the appropriate line item(s) in the cost estimate worksheet. Non-standard line items should be added to the cost estimate as deemed necessary on a case-by-case basis.

3.39 Wetland Habitat - Trash and Debris

Trash/debris removal within a wetland habitat should be performed in a similar manner to Subsection 3.36.

3.40 Wetland Habitat - Bare Spots

The total area of the bare spot within the wetland habitat should be determined in square yards based upon field measurements. The cost estimate may then be prepared using line item #60 and line item #61 if the installation of topsoil is necessary based upon field conditions.

3.41 Wetland Habitat – Sediment Deposition

Estimate preparation for the removal of sediment within a wetland habitat should be performed in a similar manner to Subsection 3.35 and included in the cost estimate using line item #69.

3.42 Wetland Habitat - Condition of Plants

Field measurements should include a total count of dead and/or dying trees and shrubs. The replacement of these dead or dying trees and shrubs should be included in the cost estimate using line items #64 and #65.

3.43 Wetland Habitat – Erosion

Estimate preparation for erosion within a wetland habitat should be performed in a similar manner to Subsection 3.27.

3.44 Wetland Habitat - Ponding Water

Ponding water results from a separate, underlying maintenance item and should be included within the scope of work narrative and cost estimate under the applicable subsection(s) from this document.

3.45 Wetland Habitat – Undesired Vegetation

Undesired vegetation removal should be included in the scope of work narrative based on an area, which may be computed directly from field measurements. The removal of the undesired vegetation should be included in the cost estimate using line item #1 for general removal operations. Further coordination with MSMD staff is recommended for non-typical scenarios that may involve chemical treatment of the area or coordination with a certified arborist. Any additional items needed should be included in the cost estimate as a non-standard item.

3.46 Wetland Habitat – Forebay Condition

Similarly to Subsection 3.44, a facility's forebay condition is not necessarily an item that will be included in the scope of work. Any maintenance items observed should be included in the scope of work narrative using the appropriate subsection(s) contained herein and included in the cost estimate using an appropriate line item.

3.47 Wetland Habitat – Marsh Condition

The plans of record should be reviewed to determine the design and maintenance considerations associated with a designed marsh area. Similarly to Subsection 3.44 and Subsection 3.46, field measurements for any maintenance items within the marsh area should be in accordance with the appropriate subsection(s) contained herein.

3.48 Wetland Habitat – Micropool Condition

Similarly to ponding water, forebay condition, and marsh condition, the micropool condition is not necessarily an item that will be included in the scope of work. The field conditions of the forebay should be compared against the design information in the plans of record. Maintenance items and/or changes to the design documented in the field notes should be reviewed for inclusion in the scope of work in accordance with the appropriate subsection(s) contained herein

3.49 Wetland Habitat - Posted Sign(s) Condition

Estimate preparation associated with wetland habitat signage should be performed in a similar manner to Subsection 3.3. The replacement of missing or damaged water quality signs should be included in the cost estimate using line item #41.

3.50 Wetland Habitat - Tree Removal

Estimate preparation for the removal of trees within the wetland habitat should be performed in a similar manner to Subsection 3.34.

3.51 Wetland Habitat - Other

Engineering contractors should use sound judgment to include any maintenance items scored under this category using the appropriate line item(s) in the cost estimate worksheet. Non-standard line items should be added to the cost estimate as deemed necessary on a case-by-case basis.

3.52 Dam / Berm - Toe Soft Spots

Similarly to ponding water, forebay condition, marsh condition, and micropool condition, dam/berm soft spots is not necessarily an item that will be included in the scope of work since it is caused by a failure of something else. Maintenance associated with the repair of soft spots should be included in the scope of work in accordance with the appropriate subsection(s) contained herein. Associated costs included in the cost estimate should capture the necessary repairs to correct the problem(s) causing the toe soft spots and the repair/stabilization of the soft spots (line item #11).

3.53 Dam / Berm - Slope Erosion

Estimate preparation for the repair to slope erosion on the dam/berm should be performed in a similar manner to Subsection 3.27. Special attention should be to the plans of record to determine any geotechnical requirements associated with the fill/compaction associated with the dam.

3.54 Dam / Berm - Bare Spots

Bare spots located on the dam/berm will be repaired through either seeding or sodding. The total area (square yards) may be determined directly from the field measurements. Areas to be repaired through seeding should be included in the scope of work narrative and cost estimate using line item #58 or #59, while areas to be repaired through the installation of sod should be included using line item #56 or #57. Consideration should also be given to whether or not conditions warrant erosion control measures (such as straw, jute mesh, etc.).

3.55 Dam / Berm – Cave-In

Estimate preparation for cave-ins encountered on the dam/berm should be performed in a similar manner to Subsection 3.28. Since the cave-in is located on the dam/berm, the establishment of ground cover should be promoted. A minimum 6" of topsoil should be included using cost estimate line item #61 and seeding for the area should be included using line item #58. Since the cave-in is located on the dam embankment, structural integrity is critical. As conditions warrant, significant cave-ins should be repaired through the use of flowable fill (soil-cement slurry) and estimated using line item #12 in the cost estimate.

3.56 Dam / Berm - Animal Holes

The repair and stabilization of animal holes on the dam/berm will be repaired in the same manner as cave-ins. Therefore, this item should be prepared in a similar manner to Subsection 3.28 and Subsection 3.55.

3.57 Dam / Berm - Tree Removal

Estimate preparation for the removal of trees on the dam/berm should be performed in a similar manner to Subsection 3.34.

3.58 Dam / Berm - Overgrown Vegetation

Overgrown vegetation on the dam/berm should be described and estimated in a manner similar to Subsection 3.15.

3.59 Dam / Berm - Alterations

Any alterations to the dam/berm not shown on the plans of record should be documented and estimated in accordance with the most appropriate subsection(s) discussed herein.

3.60 Dam / Berm - Other

Engineering contractors should use sound judgment to include any maintenance items scored under this category using the appropriate line item(s) in the cost estimate worksheet. Non-standard line items should be added to the cost estimate as deemed necessary on a case-by-case basis.

3.61 Emergency Spillway – Erosion

Areas of erosion within the emergency spillway should be measured in a similar manner to Subsection 3.27. This is not applicable to combined principal/emergency spillway structures.

3.62 Emergency Spillway – Bare Spots

Bare spots observed within the emergency spillway should be measured in a similar manner to Subsection 3.54. This is not applicable to combined principal/emergency spillway structures.

3.63 Emergency Spillway – Overgrown Vegetation

The location(s) of any overgrown vegetation observed on the emergency spillway should be described and estimated in a manner similar to Subsection 3.15.

3.64 Emergency Spillway – Blockage

Depending upon the type of emergency spillway, the scope of work preparation associated with blockages differs slightly. Blockages of emergency spillways draining via overland flow should be prepared in accordance with Subsection 3.32 and Subsection 3.10. Emergency spillways that are structures and drain via a closed conduit system should be evaluated and estimated in accordance with Subsection 3.19.

3.65 Emergency Spillway – Tree Removal

Estimate preparation for the removal of trees on the emergency spillway should be performed in a similar manner to Subsection 3.34.

3.66 Emergency Spillway – Other

Engineering contractors should use sound judgment to include any maintenance items scored under this category using the appropriate line item(s) in the cost estimate worksheet. Non-standard line items should be added to the cost estimate as deemed necessary on a case-by-case basis.

3.67 Upstream Inflows - Spalling

Estimate preparation associated with spalling on upstream inflows should be performed in the same manner as Subsection 3.7.

3.68 Upstream Inflows – Undermining

Undermining observed at upstream inflows should be measured in a similar manner to Subsection 3.25.

3.69 Upstream Inflows – Separation

Separation associated with upstream inflows should be prepared in a similar manner to Subsection 3.22 (separation observed inside the pipe) and Subsection 3.26 (separation observed between the structure and pipe).

3.70 Upstream Inflows - Erosion

Areas of erosion in the vicinity of any upstream inflows should be described and prepared in a similar manner to Subsection 3.27.

3.71 Upstream Inflows – Cave-In

Estimate preparation for cave-ins observed in the vicinity of any upstream inflows should be performed in a similar manner to Subsection 3.28.

3.72 Upstream Inflows – Blockage

Blockages observed within the pipes for any upstream inflow should be described and estimated in a similar manner to Subsection 3.19.

3.73 Upstream Inflows – Displaced Rip-Rap

Displaced rip-rap observed at upstream inflows should be described and estimated in a similar manner to Subsection 3.30.

3.74 Upstream Inflows – Overgrown Vegetation

Overgrown vegetation observed at any upstream inflow should be described and estimated in a similar manner to Subsection 3.15.

3.75 Upstream Inflows – Outflow Obstruction

Outflow obstructions located at upstream inflows may be treated as downstream blockages and should be described and estimated in a similar manner to Subsection 3.32.

3.76 Upstream Inflows - Handrail Status

The handrail status at upstream inflows should be evaluated in a similar manner to Subsection 3.33.

3.77 Upstream Inflows - Misaligned Joints

Misaligned joints observed at upstream inflows should be described and estimated in a similar manner to Subsection 3.21.

3.78 Pond Flow Low Flow - Sedimentation

The volume of sediment present within the low flow ditch system may be determined directly from the field measurements (measurements should include the depth of sediment, the total distance the sediment is observed, and the ditch geometry). The total amount of sediment should be described in cubic yards in the scope of work narrative and included in the cost estimate using line item #69.

3.79 Pond Flow Low Flow - Detoured Flow Line

Detoured flow lines result from separate, underlying maintenance items and should be included within the scope of work narrative and cost estimate under the applicable subsection(s) from this document.

3.80 Pond Flow Low Flow - Obstructions

Obstructions in the low flow ditch system may be thought of as anything impeding the flow of water (the only exception being sediment since this will be prepared in accordance with Subsection 3.78). Obstructions should be described and estimated on a case-by-case basis. Inspection crews will need to use their discretion based upon field conditions to determine the most appropriate means of quantifying the obstruction. Descriptions and units of measure in the scope of work narrative and inclusion in the cost estimate should be done in accordance with the most appropriate subsection contained herein. Examples include, but are not limited to rip-rap (measured in square yards and estimated using cost estimate line item #70) and trash/debris (measured in cubic feet and estimated using cost estimate line item #17). Engineering contractors should use sound judgment to apply the most applicable line item(s) in the cost estimate based upon the nature of the obstruction.

3.81 Pond Flow Low Flow - Erosion/Trenching/Roots

Erosion observed along or beside a low flow ditch system should be described and estimated in accordance with Subsection 3.27. Erosion that has progressed and is causing undermining and/or trenching along or underneath the ditch system should be described and estimated in a similar manner to Subsection 3.25. Roots in the vicinity that are causing damage to the low flow ditch system, or impeding the flow of water within the ditch system, will require removal. The removal of the tree should be prepared in accordance with Subsection 3.34, but will not include any estimate associated with the removal of the root system. For estimating purposes, it should be assumed the root(s) causing the maintenance item will be cut 10' from the ditch and removed.

The cost estimate should include any required excavation (line items #9 and #10), backfill (line item #11), and stump removal if warranted by field conditions (line item #7 or #8).

3.82 Encroachments / Modifications - Pond

Items under this category falling under the County's maintenance responsibility should be included in the scope of work narrative and cost estimate under the most applicable line item(s). However, it is important to note that encroachments and modifications to ponds are typically noted in the visual assessment so that MSMD personnel are aware of the conditions, but usually do not require any actual maintenance to be performed. Encroachments are typically privately owned and, therefore, would be adjusted, relocated, or removed at the owner's expense. Encroachments/modifications to the pond should be relayed to MSMD personnel and only included in the scope of work narrative when directed to do so by MSMD staff.

3.83 Encroachments / Modifications - Embankments

Items under this category falling under the County's maintenance responsibility should be included in the scope of work narrative and cost estimate under the most applicable line item(s). However, it is important to note that encroachments and modifications to embankments are typically noted in the visual assessment so that MSMD personnel are aware of the conditions, but usually do not require any actual maintenance to be performed. Encroachments are typically privately owned and, therefore, would be adjusted, relocated, or removed at the owner's expense. Encroachments/modifications to the pond should be relayed to MSMD personnel and only included in the scope of work narrative when directed to do so by MSMD staff.

3.84 Encroachments / Modifications - Spillway

Items under this category falling under the County's maintenance responsibility should be included in the scope of work narrative and cost estimate under the most applicable line item(s). However, it is important to note that encroachments and modifications to spillways are typically noted in the visual assessment so that MSMD personnel are aware of the conditions, but usually do not require any actual maintenance to be performed. Encroachments are typically privately owned and, therefore, would be adjusted, relocated, or removed at the owner's expense. Encroachments/modifications to the pond should be relayed to MSMD personnel and only included in the scope of work narrative when directed to do so by MSMD staff.

3.85 Encroachments / Modifications – Modifications

Engineering contractors should use sound judgment to include any maintenance items scored under this category using the appropriate line item(s) in the cost estimate worksheet. Non-standard line items should be added to the cost estimate as deemed necessary on a case-by-case basis.

3.86 Mosquito Habitat Location – Pond Floor

Engineering contractors should use sound judgment to include any maintenance items scored under this category using the appropriate line item(s) in the cost estimate worksheet. Non-standard line items should be added to the cost estimate as deemed necessary on a case-by-case basis. Conditions should be evaluated to determine whether an area requires treatment/mosquito control or if the situation is being caused by an underlying maintenance item. Areas of mosquito habitat to be treated should be added to the cost estimate using a non-standard line item. Coordination with MSMD staff in these situations is recommended.

3.87 Mosquito Habitat Location – Outfall

Engineering contractors should use sound judgment to include any maintenance items scored under this category using the appropriate line item(s) in the cost estimate worksheet. Non-standard line items should be added to the cost estimate as deemed necessary on a case-by-case basis. Conditions should be evaluated to determine whether an area requires treatment/mosquito control or if the situation is being caused by an underlying maintenance item. Areas of mosquito habitat to be treated should be added to the cost estimate using a non-standard line item. Coordination with MSMD staff in these situations is recommended.

3.88 Mosquito Habitat Location – Other

Engineering contractors should use sound judgment to include any maintenance items scored under this category using the appropriate line item(s) in the cost estimate worksheet. Non-standard line items should be added to the cost estimate as deemed necessary on a case-by-case basis. Conditions should be evaluated to determine whether an area requires treatment/mosquito control or if the situation is being caused by an underlying maintenance item. Areas of mosquito habitat to be treated should be added to the cost estimate using a non-standard line item. Coordination with MSMD staff in these situations is recommended.

4 Submittal Procedure

The fourth goal of this document is to standardize the procedure for identifying non-routine maintenance needs at County owned and maintained facilities. It is the goal of Fairfax County MSMD to streamline the identification, documentation, scheduling, and completion of non-routine maintenance at these facilities. It is the intent of this standard procedure to reduce the time between the completion of routine maintenance and the scheduling and completion of non-routine maintenance. In order to do so, there are a number of milestones that must be met by those involved (namely the general contractor, engineering contractor, and MSMD staff). The following outlines the steps from the completion of routine maintenance to the scheduling of any required non-routine maintenance, and duration of each, so that the entire process is limited to approximately two (2) months:

- 1. Routine maintenance is performed by general contractor under the County assigned mow package.
- Within seven (7) days of the completion of the routine maintenance, the engineering contractor completes the visual assessment for the facility, completes the inspection forms, and obtains all field measurements/data required for the preparation of the scope of work narrative and cost estimate. [Cumulative time = 7 days or 0.25 month]
- 3. Following completion of the visual assessment field work, the engineering contractor prepares the scope of work narrative and cost estimate and submits all deliverables to MSMD staff for review. Electronic submittal of all deliverables should be made within 14 21 days from the date of inspection. [Cumulative time = 28 days or 1.0 month]
- 4. MSMD personnel review the inspection form, photos, scope of work narrative, and cost estimate within seven (7) days of receiving the electronic submittals from the engineering contractor. Following review and approval, MSMD personnel distribute the scope of work narrative in accordance with the routing method determined by MSMD staff. [Cumulative time = 35 days or 1.17 months]
- 5. MSMD receives cost proposal from general contractor(s) within seven (7) days of distribution. [Cumulative time = 42 days or 1.40 months]
- 6. Within seven (7) days from receipt, MSMD staff finalizes authorization for completion of the work and notifies the landowner on which the work is to be performed. [Cumulative time = 49 days or 1.63 months]
- 7. Fourteen (14) days from final authorization the non-routine maintenance work is scheduled for completion. [Cumulative time = 63 days or 2.10 months]

A graphical representation of this Public Pond Non-Routine Maintenance Work Flow Process may be found in Appendix C.

Appendix A: Scope of Work Narrative



Fairfax County Maintenance and Stormwater Management Division Non-Routine Maintenance Scope of Work



0000DP 00/00/1900

Routing	<u></u>
VISUAL CONDITION ASSESSMENT RESULTS	SCOPE OF WORK DESCRIPTION
1. (See photo -)	1
2. (See photo -)	2
3. (See photo -)	3
4. (See photo -)	4
5. (See photo -)	5
6. (See photo -)	6
Photo 1	Photo 4
Bhata 2	Photo 5
Photo 2	Prioros
Photo 3	Photo 6

Appendix B: Non-Routine Maintenance Cost Estimate



NON-ROUTINE MAINTENANCE COST ESTIMATE

XXXXS / XXXXDP

Mow Package # XXX (FYXX)

Date of Inspection: xx/xx/20xx

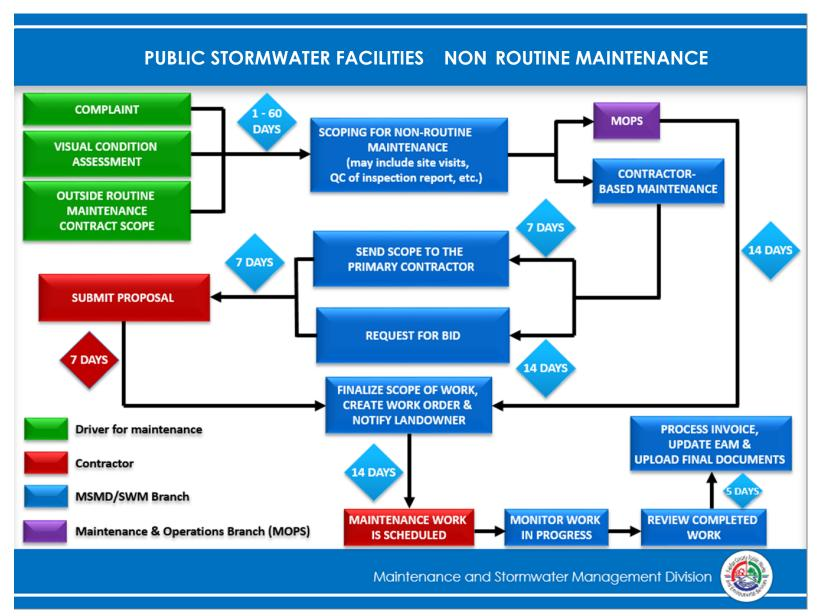
Date of Estimate: xx/xx/20xx

Estimate Prepared by: XXX



EM NO.	DESCRIPTION	QUANTITY	UNIT	UNI	T PRICE		COST
	Mowing / Clearing		0.1.000		74.00		
1	(includes removal & proper disposal of all woody stock, brush, & trees up to 2-inch diameter)		0.1 acre	\$	74.00	\$	
	Pond Control Structure/Riser Clearing			\vdash		_	
_	(includes removal & disposal of trash, debris, floatables, &			١.			
2	other material from directly around and on top of the		CY	\$	30.00	\$	
	control structure/riser)						
	Pond Low-Flow Channel Clearing (25' Radius)						
3	(includes removal & disposal of trash, debris, floatables, &		EA	\$	181.00	Ś	
•	other material from pond channels & trash rack within 25'			7	101.00	~	
	radius of control structure/riser)						
	Shoreline Clean-Up				750.00	_	
4	(includes removal & disposal of trash & debris from 15' of wet side and 15' of dry side of WSE)		0.1 acre	\$	750.00	\$	
5	Trash/Debris Removal & Disposal		CY	\$	164.00	\$	
6			EA	\$	247.00	Š	
	Repair/Replace Facility Sign			<u> </u>			
7	Repair/Replace Facility Sign and Post Installation		EA	\$	329.00	\$	
16	Hydroseeder (400 - 600 Gallon) with Upland Seed Mix		HR	\$	217.00	\$	
17	Hydroseeder (400 - 600 Gallon) with Wetland Seed Mix		HR	\$	411.00	\$	
18	Hydroseeder (400 - 600 Gallon) w/ Co. Supplied Seed Mix		HR	\$	90.00	\$	
	Pond Low-Flow Channel Clearing (per 25')						
29	(includes removal & disposal of sediment, trash, debris,		25 FT	\$	156.00	\$	
	floatables, & other material using handheld equipment from the pond low-flow channel)						
20							
30	Tree Removal (2" to 6" DBH)		EA	_	1,316.00	\$	
31	Tree Removal (7" to 12" DBH)		EA	<u> </u>	2,961.00	\$	
32	Tree Removal (13" to 24" DBH)		EA	-	4,930.00	\$	
33	Tree Removal (25" to 36" DBH)		EA	\$ (6,250.00	\$	
34	Stump Removal & Grinding (up to 12")		EA	\$	576.00	\$	
	Excavation of Sediment						
39	(includes removal & disposal of sediment from the bottom		CY	\$	150.00	\$	
	of the existing pond using mechanical means; assumed						
	potentially hazardous waste)						
40	Animal Burrow Repair		EA	<u> </u>	1,316.00	\$	
53	VDOT Class I Rip-Rap with Fabric Liner		TON	\$	156.00	\$	
54	VDOT Class II Rip-Rap with Fabric Liner		TON	\$	176.00	\$	
58	Concrete Removal and Disposal		SF	\$	39.00	\$	
59	Grouting Cracks and Joints		LF	\$	189.00	\$	
62	Parging (per 50lb bag)		EA	\$	452.00	\$	
70	Seed Mix		0.1 acre	\$	286.00	\$	
79	(includes straw mulch and water) Topsoil (3")		CY	\$	74.00	\$	
	Remove & Dispose of Sediment / Debris from Inside			<u> </u>		-	
N/A	Drainage Structures and Pipes		CF	\$	30.00	\$	
N/A	Install Grouted Class I Rip-Rap		SY	\$	90.00	\$	
N/A	Install Grouted Class II Rip-Rap		SY	\$	141.00	\$	
N/A	Fabricate & Install Low-Flow BMP Plate		EA	\$	500.00	\$	
N/A	Fabricate & Install Low-Flow Trash Rack		EA	\$	500.00	\$	
N/A	Install HR-2 Handrail		LF	\$	100.00	\$	
N/A	Install Access Road Gate		EA	\$ 2	2,100.00	\$	
N/A	Install Post and Cable Barrier		EA	\$	750.00	\$	
B 1 C B	Install Removable Locking Bollard		EA	\$	950.00	\$	
N/A						4	
N/A				Sub-	Total =	\$	
N/A			Mobili		Total = n (5%) =		

Fairfax County Department of Public Works and Environmental Services Maintenance and Stormwater Management Division



Fairfax County 2023 MS4 Program Plan and Annual Report

Appendix P11

List of the number of impervious, pervious and total acres served by the MS4 for each Fairfax County local watershed, sixth order HUC and Chesapeake Bay segment, as well as the number of impervious, pervious and total acres treated by stormwater controls.

VSMP Permit Number VA0088587 9-29-2023

Fairfax County 2023 MS4 Program Plan and Annual Report Appendix P11

A list of the number of impervious, pervious and total acres served by the MS4 for each Fairfax County local watershed, sixth order HUC and Chesapeake Bay segment, as well as the number of impervious, pervious and total acres treated by stormwater controls can be found in the tables below.

Area Served by the MS4 as of March 31, 2019

Table 1. Local Watershed (acres)

Table 1. Local waters	nea (aeres)		
Watershed	Impervious	Pervious	Total
Accotink Creek	3,491.0	6,927.8	10,418.7
Belle Haven	172.6	375.7	548.2
Bull Neck Run	72.0	307.3	379.3
Bull Run	4.5	20.7	25.2
Cameron Run	2,303.8	5,844.5	8,148.2
Cub Run	2,963.0	5,607.4	8,570.4
Dead Run	256.5	600.5	857.0
Difficult Run	2,722.0	8,430.0	11,152.0
Dogue Creek	984.7	2,512.6	3,497.4
Four Mile Run	336.2	338.8	675.0
Horsepen Creek	754.2	1,614.8	2,369.0
Johnny Moore Creek	26.7	225.9	252.6
Kane Creek	3.6	11.4	15.0
Little Hunting Creek	779.3	1,955.8	2,735.0
Little Rocky Run	591.0	1,508.7	2,099.7
Mill Branch	220.8	604.4	825.2
Nichol Run	42.5	341.0	383.5
Occoquan	21.4	119.7	141.0
Pimmit Run	755.4	2,002.1	2,757.4
Pohick Creek	2,316.6	6,068.3	8,385.0
Pond Branch	49.1	347.7	396.7
Popes Head Creek	194.3	948.0	1,142.3
Sandy Run	18.0	113.9	131.9
Scotts Run	482.4	737.2	1,219.6
Sugarland Run	654.0	1,729.8	2,383.9
Turkey Run	39.7	119.3	159.0
Wolf Run	10.0	66.5	76.5

Fairfax County 2023 MS4 Program Plan and Annual Report Appendix P11

Table 2. Sixth Order Hydrologic Unit Code (HUC) (acres)

VAHU6	Impervious	Pervious	Total
PL18	776.0	1,661.7	2,437.7
PL21	647.6	1,697.7	2,345.3
PL22	2,738.0	8,441.8	11,179.8
PL23	945.1	2,459.8	3,404.8
PL24	752.6	1,995.2	2,747.8
PL25	336.2	338.8	675.0
PL26	2,383.5	5,964.7	8,348.2
PL27	983.8	2,520.5	3,504.3
PL28	873.4	2,210.2	3,083.6
PL29	2,322.0	6,075.7	8,397.7
PL30	3,474.6	6,909.0	10,383.6
PL44	4.5	20.7	25.2
PL45	2,873.5	5,401.5	8,275.0
PL46	881.2	2,868.2	3,749.4
PL47	28.0	180.4	208.4
PL48	245.3	733.6	978.9

Table 3. Chesapeake Bay Segment (acres)

Chesapeake Bay Segment	Impervious	Pervious	Total
POTTF_DC	747.4	1,975.2	2,722.6
POTTF_MD	5,149.0	14,390.4	19,535.9
POTTF_VA	14,369.8	33,116.4	47,486.2

Table 4. Countywide (acres)

Impervious		Pervious		Total	
	20,265.3		49,479.5		69,744.8

Fairfax County 2023 MS4 Program Plan and Annual Report Appendix P11

Area Treated by Stormwater Controls as of March 31, 2019

Table 5. Countywide (acres)

Impervious	Pervious	Total
12,651.3	17,018.7	29,670.0

Fairfax County 2023 MS4 Program Plan and Annual Report

Appendix P12

Standard Operating Procedures for the MS4 Wet Weather Screening Program



Department of Public Works and Environmental Services POLICIES AND PROCEDURES Memorandum No.: SWPD16-01

SUBJECT: Standard Operating Procedures for the MS4 Wet Weather-Spreening Program

Effective: 01/29/2016

Revised: 12/21/2020

Approval:

I. Purpose

Under the MS4 permit, Fairfax County is required to investigate and address areas that are suspected to be contributing excess levels of pollutants to the MS4 by conducting wet weather screening. Sampling stormwater runoff from areas that may be contributing excess pollution is a method used as a first step to locate, isolate, and remediate areas that may be responsible for polluted stormwater discharges that may ultimately impact the quality of receiving waters. This SOP describes Fairfax County's program for wet weather screening.

Fairfax County's 2015 Virginia Stormwater Management Program (VSMP) Municipal Separate Storm Sewer System (MS4) permit includes the following provisions for wet weather screening (Part I, Section B.2.1.2):

Wet Weather Screening Program: In addition to the monitoring required in Part I.C., the permittee shall continue to investigate, and address areas within their jurisdiction that are suspected to be contributing excessive levels of pollutants to the MS4. No later than 12 months after the effective date of this permit, the permittee shall develop written procedures for a wet weather screening program which shall include standard operating procedure to be used for initial screening and follow-up purposes. The written procedures shall be incorporated as part of the MS4 Program Plan.

SPECIFIC REPORTING REQUIREMENTS:

- No later than 12 months after the effective date of the state permit, the permittee shall submit to the Department the written procedures for wet weather screening.
- Beginning with the annual report due October 1, 2017, each annual report shall include a list of locations upon which wet weather screening was conducted, the results, weather conditions at the time sample was collected to include date and approximate time of most recent storm event preceding sample collection, long term trends analyses, and any follow-up actions including maintenance and/or repair of infrastructure or outfalls performed as a result of the wet weather screening.

This Wet Weather Screening Program Standard Operating Procedure (SOP) describes Fairfax County's site selection, field reconnaissance, and wet weather screening protocols for evaluating areas that may be contributing stormwater pollution to the County's MS4 and provides a framework for full compliance with the above MS4 permit requirements.

This document contains the following:

- Site Selection and Priority Determination
- Field Protocol for Wet Weather Outfall Screening
- Data Management/Quality Control
- Notification/Follow-Up Procedures
- Monitoring Reports
- References.

II. Site Selection and Priority Determination

a. General Factors for Identifying Candidate Sites

Fairfax County seeks to identify and monitor the most likely sources of excessive levels of pollutants entering the MS4 system. The County uses available data to target appropriate sites for investigation and possible wet weather screening. Categories of criteria that are used to identify suitable areas for wet weather screening during the desktop GIS analysis are described below.

i. MS4 Service Area

The County focuses wet weather screening activities on those areas that are regulated under its VSMP MS4 discharge permit. The County's MS4 service area consists of those drainage areas that discharge to an MS4 outfall that is owned or operated by Fairfax County. An MS4 outfall is defined as a point of discharge from a man-made channel or conveyance to surface waters of the State.

ii. Categorization of Parcels using Land Use

One key factor in selecting candidate areas for monitoring is land use, as represented by the County's land use codes for parcels. These codes are assigned when individual parcels are created. Each code has been assigned an index value ranging from 1 to 4 (Versar 2006) that represents the relative potential for parcels with that code to discharge pollutants during wet weather (Appendix A). A brief description of the index appears in Table 1. Index values have been assigned based on general expectations for a land use class, to provide a practical means for targeting field investigations to areas of greatest concentrations of land use classes that are most likely to be sources of pollution via runoff. This has been done to facilitate a countywide approach to priority service area selection using GIS. For example, in general, an automotive repair facility (Index Value 3) would be a more likely source of runoff pollution than a single-family residence (Index Value 1).

Land uses are organized into index values according to the predominant activities occurring on the parcel that consist of (a) transferring, storing, or employing hazardous materials in an industrial, manufacturing, or treatment process (Index Value 4), (b) occurrences of drips, spills, or deposits of petroleum or commercial products on impervious areas that are exposed to precipitation and can be subsequently carried to the MS4 (Index Value 3), c) permanent storage of retail inventory or commercial waste in centralized, exposed areas and which may leach onto impervious surfaces (Index Value 2), and d) occasional exterior use and storage of household chemicals and waste (Index Value 1).

Examples of sites that could contribute polluted runoff to a given service area include carwashes, gas stations, other automotive repair facilities, scrap yards, truck stops, shopping centers, restaurants, golf courses, home improvement retailers, plant nurseries and garden centers, research and testing facilities, industrial parks, mass transit terminals and maintenance facilities, pipeline rights-of-way and pressure control stations, and

manufacturers. Information to identify such sites within the county's jurisdiction is available from several sources.

Table 1: General index of potential for pollutant discharge during wet weather based on land use

Index Value	Description
1	No or insignificant potential (e.g., residences, schools, offices)
2	Slight risk (e.g., department stores, supermarkets, and other retail outlets with no obvious potential to pollute)
3	Moderate risk (e.g., warehouses, mass transit rights-of-way and terminals, restaurants, golf courses, and gasoline stations)
4	High risk (e.g., manufacturing, industry, waste treatment and disposal, utility rights-of-way)

iii. Easement

Maintenance and repair easements are required to allow the County to legally enter the storm drain network for the purpose of conducting monitoring of runoff. The easements allow the County and its agents to access portions of the MS4 on private property for the purposes of this work.

iv. Industrial and Commercial Facilities

The County has identified industrial and commercial facilities (ICFs) that operate within its boundaries. When businesses are established, they are assigned a standard industrial classification (SIC) code that describes the nature of the business. As part of this site selection methodology, certain SIC codes have been identified that have an elevated potential for discharge of polluted stormwater runoff from the premises. Examples of businesses that have the SIC codes of elevated concern are: automobile service and repair, recreation, wholesale chemicals and cleaning, retail shopping centers, industrial processes, and appliance repair. The list of SIC codes that occur within the Fairfax County MS4 service areas and have been included in the wet weather site selection process can be found in Appendix B.

b. Site Selection Protocol

The wet weather screening program employs a multi-factored scoring procedure to identify specific MS4 drainage areas that have the greatest potential for contributing polluted runoff. The method uses a variety of GIS data and supplemental information to rank parcels. Table 2 lists Fairfax County's GIS data relevant to this effort.

i. Site Selection Metrics

Table 2: GIS layers and data to be used to select and prioritize industrial/commercial parcels for monitoring

Description	Dataset Name
MS4 service area	MS4_Service_Area
Industrial and commercial facilities	STWMGR_IHRR_FACILITIES_SITES
Orthophotography	2017_orthophoto_1ft.sid
Fairfax hydrography layer	StormNet
Current land use	IPLS_IPLS_GENER_EXIST_LAND_USE
Landcover	landcover_2015_fairfaxcounty.tif
Easements	StormNet
Stormwater network - arcs	StormNet
Stormwater network - point features	StormNet
VPDES industrial permitted facilities	VPDES_parcels
Major transportation areas (% Roadways)	Roadways_Bridges
Minor transportation areas (% Roadways)	DrivewaysParking_Lots

The goal of the site selection process is to target areas that have the greatest potential for discharging excessive levels of pollutants to the MS4. Incorporating a systematic strategy in the selection process increases the likelihood of finding possible pollution sources while reducing the amount of staff time spent at unlikely sites. Four distinct metrics were selected to prioritize potentially problematic MS4 drainage areas:

- a. <u>ICF Points</u> Industrial and commercial facilities represent a broad class of businesses and land uses with the potential to pollute stormwater.
- b. <u>Index Value Parcels</u> –Index values ranging from 1 to 4 were assigned to each parcel in an extensive review of land use codes (LUC) with Value 4 parcels having the greatest potential to contribute pollution to the MS4 (Table 3). While LUCs should be updated based on the most up-to-date data, the original LUC value assignment determinations conducted by Versar and the County in 2006 remains applicable for this site selection process.
- c. <u>Impervious and Turf</u>—Imperviousness is a well-established metric for measuring the impact of land use changes on aquatic systems. Areas of turf and grass can also exhibit high concentrations of pollutants such as pesticides and nutrients. Combining these two land coverage types creates a metric focused on evaluating the scale of land use changes within each drainage area.
- d. <u>Roadways</u> Percentage of major and minor roadways and parking lots within each drainage area. This variable serves as a proxy for vehicle use and storage, as well salt application and storage, as elevated conductivity levels in local streams has been found to be linked to high road density.

Table 3: Index value 4 land uses within Fairfax County MS4 service areas

Land Use Code	Description
111	Planned industrial park
112	Industrial conglomeration
121	Durable manufacturing
131	Nondurable manufacturing
135	Printing and publishing
140	Research and test, where not in office building or office park
160	Contract construction
190	Other industrial NEC
221	Electric, including transmission rights-of-way, generation plants, regulating
222	Gas, including pipeline rights-of-way, treatment plants, storage, irrigation distributional channels, pressure control stations, etc.
223	Water, including pipeline rights-of-way, treatment plants, storage, irrigation distributional channels, pressure control stations, etc.
224	Sewage, including treatment plants, pressure control stations, etc.
226	Pipeline rights-of-way and pressure control stations, NEC (such as petroleum)

ii. Site Selection Prioritization Process

The site selection procedure is detailed below. This procedure may be modified over time as additional data are gathered or as the needs of Fairfax County's program change. A graphical illustration of the site selection process is provided in Appendix C.

Part 1: Calculate selection metric values.

- 1. Overlay MS4 drainage areas with metrics:
 - a. ICF Points
 - **b.** Index Value Parcels
 - c. Impervious and Turf
 - d. Major and Minor Roadways
- 2. Conduct a spatial join with the ICF Points (metric **a**). Count the points within each drainage area and divide the count by the acreage to calculate a metric density for each drainage area.

Result: ICF Density

- 3. Conduct a spatial join for the Index Values Parcels (metric **b**). Count the number of each Index Value (1-4) within each drainage area. To prioritize higher pollution potential parcels, create a weighted sum of the parcels in each drainage area, using the following weights for each index value, and divide the count by the acreage to calculate a metric density for each drainage area:
 - i. Value 4 weight 1.00
 - ii. Value 3 weight 0.50
 - iii. Value 2 weight -0.25
 - iv. Value 1 weight -0.00

Result: Weighted Index Value Density

4. Conduct a spatial join with the Impervious and Turf and Major and Minor Roadways land use and land cover layers (metric **c** & **d**). Estimate the acreage within each drainage and divide by the total area to calculate the percent of the total drainage composed by metric.

Result: Percent Impervious and Turf; Percent Roadway

Part 2: Metric value scaling.

Scaling each metric so that it ranges from 0-1 allows each of the four metrics to be compared with each other directly by looking at their values relative to their range. From Part 1, for values in each metric, subtract the minimum value of the metric and then divide by the difference between the maximum and minimum of the metric. When the minimum value of a metric is 0, this simplifies to dividing each value by the maximum value of the metric.

Part 3: Assign weighted values to each metric.

Assign weights to each of the four metric values calculated in Part 2. Weights allow for different scenarios that highlight sites more suitable to monitor for different pollutants. Weights for each metric must be between 0 and 1.0, and sum to 1.0. Even weights of 0.25 for each metric were chosen for site selection.

Part 4: Calculate the final suitability score.

The sum of the four weighted metric scores represents the final suitability score that is used to evaluate the results of the desktop selection process.

Part 5: Refine MS4 drainage area selection layer.

Smaller drainage areas generate less flow during storm events which makes these outfalls difficult to monitor. Because of this, MS4 outfalls with drainage areas under 10 acres are removed from prioritization.

c. Field Reconnaissance Protocol

The top fifteen sites identified as candidates for screening according to the site selection protocol are visited to determine suitability for monitoring and ease of access. Information gained from field reconnaissance is used to select priority sites for wet weather screening. This work may occur in and/or around confined spaces. Staff shall be trained in confined space awareness and identification per OSHA guidelines. For work that involves entry into a confined space, the County (or an approved contractor) will mobilize a (minimum) two-person, permit-required, confined space certified crew with appropriate equipment to the site, and enter the facility adhering to applicable OSHA requirements for confined space entry. Standard operating procedures relevant to safety and health considerations for these monitoring activities are maintained under separate cover in the Fairfax County Stormwater Safety Manual.

Field maps prepared for reconnaissance include streams, watersheds, outfalls, the storm sewer network, and major and minor roads. The candidate sites are photographed. All observations will be recorded on the Wet Weather Monitoring Site Evaluation Form (Appendix E). The field reconnaissance protocol consists of the following steps:

- 1. <u>Location and Land Use Characterization:</u> Gather data from site selection process (Section II.b) including drainage basin size, land use, and percent impervious drainage area for each candidate site. Have this information on hand during the field reconnaissance.
- 2. <u>Pollution Potential:</u> In the field, evaluate the subbasin visually for the presence of trash, poor maintenance practices, suspicious spills or stains, and the presence (or absence) and condition of secondary controls (USEPA 2005).
- 3. <u>Safety:</u> Assess safety concerns at the site including security, proximity to traffic, biological hazards, and confined space entry concerns. Determine if there is a need for personnel trained and certified to work in confined spaces.
- 4. <u>Infrastructure Configuration:</u> Document information on the infrastructure configuration. Locate outfall(s) and verify orifice diameter to enable calculation of flow rate (discharge) using appropriate Manning's coefficients.
- 5. Access: Evaluate site accessibility including property ownership, easements, terrain, vegetation, and setup accessibility. If access to the outfall is impeded by dangerous terrain or fences, or it is not visible due to immersion in receiving waters or blocked by sediment, then a manhole up-network from the outfall can be considered as an alternative sampling point. The location of non-outfall monitoring locations should be within County easements. Traffic control authorization and training may be required.
- 6. <u>Equipment Setup:</u> Open manholes and determine the suitability of placing a compact automated sampler within the manhole or at-grade adjacent to the manhole. Identify any required inserts for monitoring equipment (spring ring, scissors ring, or weir).

The results of the field reconnaissance are reviewed to determine the best sites for monitoring. Factors considered in Steps 2 through 6 of the Field Reconnaissance Protocol could hinder monitoring or eliminate a site from consideration (e.g., inaccessibility, relative lack of security). Two sites will be selected for each five-year MS4 permit term. The County may have to obtain permission from the landowner to access selected monitoring sites. The selected wet weather screening sites will be revisited and prepared for monitoring according to procedures outlined in Section III and Appendix F. Selected monitoring sites and alternate sites are reviewed below.

d. Monitoring Sites

i. Fairfax Water, Chantilly Location; STMN0442033318

This outfall drains to the recently restored reach of Flatlick Branch adjacent to Fairfax Water's property yard. The highest ranked site, this outfall drains an area that is greater than 20 acres and about 75% impervious. This outfall drains several parking lots and various commercial facilities. It is also adjacent to a large landscaping materials yard. Some businesses included within the drainage area to this outfall include auto repair and detailing shops, a fleet fueling station, and a restaurant. The land use and drainage area contributing to this outfall increases the potential for actionable follow-up in the event of exceedances.

ii. Bren Marr Park, near I-395; STMN0811453764

This outfall drains over 76 acres to Backlick Run and is located near both Edsall Road and I-395. This outfall drains numerous industrial and commercial facilities. Some businesses included within the drainage area to this outfall include concrete and construction materials suppliers (Vulcan Materials), auto repair, tiling, electrical work, and construction. A portion of I-395 also drains to this outfall.

e. Alternate Monitoring Sites

i. Hill Park Dr, Lorton; STMN0992487877

This outfall drains to Long Branch adjacent to Fairfax Water's property yard. This outfall drains over 28 acres. It is located adjacent to another highly ranked outfall (STMN0992487937), however this outfall is much better situated for equipment deployment. This outfall drains large institutional and commercial facilities. Some businesses included within the drainage area are auto repair, tiling, landscaping and outdoor materials storage, and food distribution. It also drains residential areas and roadways.

ii. Towerview Rd, Herndon; STMN0242014003

This outfall drains to Horsepen Creek. The upstream drainage network drains parking lots for six commercial buildings, as well as street drainage from Park Center Road, Redskin Drive, and Towerview Road. The outfall receives approximately 15 acres of drainage, made up of over 75% impervious surface coverage. This site ranked within the top ten on the list of prioritized outfalls, and the land use and small drainage area to this outfall would increase the potential for actionable follow-up to exceedances. Some businesses located within the drainage area to this outfall include an equipment rental yard, truck rental and towing, glass product manufacturer, screen printing, and construction materials warehouses.

iii. Cinderbed Rd. and Hill Park Dr, Newington; STMN0992487937

This outfall is within 100 yards of another recommended monitoring site (STMN0992487877) and also drains to Long Branch. It receives drainage from primarily commercial sites but does not receive any residential drainage (unlike the neighboring monitoring site). The drainage area is comprised of 75% impervious surfaces, consisting of a smaller drainage network. The outfall is positioned in an entrenched orientation within the spillway, which would require greater length of suction line for monitoring installations.

iv. Terminal Rd, Lorton; STMN0993495633

This outfall drains a parking area serving a number of ICFs and drains to a ditch alongside a railroad tracks. The drainage area is 15.6 acres (consisting of 85% impervious area), with a singular pipe network contributing to most drainage. The parking areas were mostly full, with employee vehicles as well as customer vehicles awaiting repairs. Additionally, there were many trash receptacles stored near inlets and drains within the parking area. Sediment accumulation within the spillway downstream of the outfall has caused a pool of standing water to form. This could present a challenge during sampling events.

This section provides details of the protocols to be followed during wet weather monitoring deployments and includes descriptions of sampling equipment, analytes, sampling frequency, and antecedent condition requirements. Specific instructions for sampling procedures are provided in Appendix F.

a. Sampling Methods

The preferred sampling method is an electronic, automated sampler, which collects discrete samples of runoff at specific intervals throughout a storm. The County uses automated samplers and electronic flow logging techniques to sample runoff from potentially high-polluting areas that may adversely impact waters of the State. Stenstrom and Lee (2005) emphasize that monitoring runoff throughout an entire storm with automated sampling is preferable because pollutant concentrations may vary over time based on the rate and duration of rainfall. This approach also allows for unattended monitoring which is useful when storms occur overnight (Harmel et al. 2006). Automated sampling and associated continuous flow-logging also enable researchers to calculate pollutant loads.

flush and composite samples before delivering samples to the laboratory. analytes listed in Table 4. Field technicians measure pH and specific conductance in the first at each sampling point and transported to an approved analytical laboratory to be tested for the weighted composite sample. One composite sample and one first flush sample will be obtained Individual samples from the total storm collection will be combined into a discharge volumealso factor into the expected rainfall accumulation, and anticipated storm event hydrograph. depending on the goals of the sampling or the expected duration of the storm. Seasonality will rainfall accumulation by trailing limb allowance (in hours). This time interval may vary storm period. The sample interval can be calculated by multiplying the total sum of expected the total storm collection, collecting at fixed time intervals for the remainder of the forecast the first flush. This requires the collection of 5 liters of flow. The sampler will then proceed with storm event. When flow levels exceed a trigger point, the sampler will initiate the collection of logging apparatus is secured (e.g., with a scissors ring) within the pipe for the duration of each accurate representation of the overall concentration of a given analyte in the runoff. The flowenable flow-weighted compositing of samples. A flow-weighted composite sample provides an located within or terminating a target service area. Flow rates are logged at all sampling points to Field technicians sample storm runoff flows by attaching automated samplers to MS4 outfalls

b. Analytes

Categories of pollutants that provide information about suspended material transport, contamination of specific pollutants that provide information about suspended material transport, contamination of impervious surfaces from heavy metals, and deposition and mobilization of nutrients commonly used in detergents and fertilizers. This analyte suite consists of pollutants shown to be weather runoff from these kinds of areas within Fairfax County. Water hardness (as mg/L CaCO3) is monitored so that analytical results can be directly compared to Virginia surface water criteria. Monitoring will be conducted according to procedures approved under 40 CFR Part 136 or alternate methods approved by the U.S. Environmental Protection Agency. Samples must be analyzed at a certified non-commercial (e.g., in accordance with 1VAC30-45) or accredited commercial laboratory (e.g., in accordance with 1VAC30-45).

Table 4: Laboratory analytes, detection limits, and current analytical methods for Fairfax

County's wet weather screening program.

Parameter	Detection Limit	Method
Ammonia	0.01 mg/L	EPA 350.1
Cadmium	2.0 μg/L	EPA 200.8
Calcium	2.0 μg/L	EPA 200.8
Chemical Oxygen Demand (COD)	10 mg/L	SM 5220 D
Chloride	0.02 mg/L	EPA 300
Chromium (Total)	2.0 μg/L	EPA 200.8
Copper	2.0 μg/L	EPA 200.8
Fluoride	0.01 mg/L	EPA 300
Iron	2.0 μg/L	EPA 200.8
Lead	2.0 μg/L	EPA 200.8
Magnesium	2.0 μg/L	EPA 200.8
Manganese	2.0 μg/L	EPA 200.8
Nickel	2.0 μg/L	EPA 200.8
Nitrate + Nitrite	0.02 mg/L	EPA 353.2
Orthophosphate	0.01 mg/L	EPA 365.1
рН	<u>-</u>	SM 4500
Phosphorus (Total)	0.01 mg/L	EPA 365.1
Potassium	0.3 mg/L	EPA 200.8
Silica	2.0 μg/L	EPA 200. 8
Sodium	2.0 μg/L	EPA 200. 8
Specific Conductance		EPA 120.1
Sulfate	0.02 mg/L	EPA 300
Total Dissolved Solids	10 mg/L	SM 2540 C
Total Kjeldahl Nitrogen	0.5 mg/L	EPA 351.2
Total Suspended Solids	1.0 mg/L	SM 2540 D
Total Water Hardness	1.0 mg/L	SM 2340
Zinc	0.02 mg/L	EPA 200.8

c. Correcting for baseflow

The monitoring sites at Bren Mar Park and Fairfax Water, Chantilly may experience continuous or intermittent baseflow. Up to four baseflow samples will be collected at these sites to quantify baseflow rates and the pollutant load contributions during periods of dry weather, with an antecedent dry period of at least 48 hours, or immediately prior to forecasted storm events. This will allow for accurate characterization of pollutant loads above baseline levels during storm events.

d. Sampling Frequency

The County's 2015 MS4 permit does not specify a sampling frequency or duration for areas of interest. Wet weather sampling of MS4 service areas is intended to support the County in identifying and addressing sources of water quality pollution.

The program is designed for monitoring two areas concurrently four times a year, approximately quarterly, for five years to capture seasonal and interannual variation in pollution concentrations. This sampling frequency results in 8 first flush and 8 composite storm samples per MS4 reporting year, assuming external factors that reduce the availability of predictable, qualifying events (e.g., extended dry periods, scattered thunderstorms) or equipment failure do not prevent sample collection. Any samples missed throughout the year will be re-collected as soon as practically possible. Collections from these storm events may be supplemented with baseflow sampling at the Bren Mar Park and Fairfax Water, Chantilly sites, as mentioned in Section III c.

e. Antecedent Dry Period and Rainfall Criteria

Sampling after a dry period is beneficial because it reduces the possibility of sampling immediately after surfaces have been washed relatively clean by a prior storm. Antecedent dry periods required by discharge permits typically range from 48 hours for BMP effectiveness studies to 72 hours for standard discharge permit monitoring programs (USEPA 1992). Experience has shown that attempting to wait for a 72-hour antecedent dry period may preclude timely storm sampling, especially during periods of frequent storms (i.e., daily, generally in summer months). A 48-hour antecedent dry period is required for wet-weather monitoring (USEPA 2002) and will be observed in Fairfax County's screening program. The weather conditions at the time of sample collection are recorded as well as the date and approximate time of the most recent storm event preceding the sample collection. This information can be gathered from meteorological databases such as Weather Underground.

Storms that are forecast to deliver 0.3 inches or more of rain within 24 hours are eligible for monitoring. A rainfall depth of 0.3 in. represents a moderate quantity that should produce sufficient runoff to allow automated sampling. The minimum rainfall depth may be revised if it provides insufficient runoff for automated sampling or during extended dry periods.

Eligible storms are identified by field staff that monitor the National Weather Service forecast for storms expected to deliver at least 0.3 in. of rainfall at a targeted service area monitoring location. Rainfall depth delivered by a given storm is estimated from regional rainfall accumulation as determined by Doppler radar or from a local rain gauges in the County.

f. Health and Safety

Ensuring the health and safety of field personnel is the responsibility of every member of the staff for the project. The collective effort of all staff members in providing a healthy and safe work environment helps to minimize or eliminate the potential for accidents. This work may occur in and/or around confined spaces. Staff shall be trained in confined space awareness and identification per OSHA guidelines. For work that involves entry into a confined space, the County (or an approved contractor) will mobilize a (minimum) two-person, permit-required, confined space certified crew with appropriate equipment to the site, and enter the facility adhering to applicable OSHA requirements for confined space entry. Standard operating

procedures relevant to safety and health considerations for these monitoring activities are maintained under separate cover in the Fairfax County Stormwater Safety Manual.

The following procedures from the Safety Manual are highlighted for field staff:

- Perform field work in teams of at least two.
- Bring mobile phone and first aid kit on all field site visits.
- Exercise caution when encountering any wildlife and hazardous plants. In addition, many outfalls are located in remote areas that may be near gathering places for homeless or transient individuals. Do not enter a potentially hostile area.
- Use common sense during electrical storms and/or when severe conditions (e.g., high wind, hail) develop. The safety of field staff overrides all other considerations.
- Storm sewers contain a variety of water-borne bacteria and other harmful chemicals. Wash hands or use anti-bacterial wipes or hand gels liberally, especially prior to lunch breaks, etc.

IV. Quality Control

a. Documentation of Field Monitoring

Documentation of the wet weather screening effort includes the following:

- results of field reconnaissance in preparation for the wet weather screening
- construction, orientation, and size of the MS4 conduit that is the sampling point for the site of interest
- the unique ID and physical location of the outfall or manhole being accessed (if any)
- GPS coordinates of the outfall or manhole being accessed if it is not on Fairfax County's stormwater infrastructure GIS layer
- description of hardware inserted into the pipe at sampling point

For storm events, a dedicated data sheet (Appendix G) is used to document sample location, rainfall depth, date of sampling initiation, serial numbers of automated sampler and flow module, names of field crew, discrete sample interval, discharge volume represented by each discrete sample, proportional aliquot of discrete sample used in compositing, and date and time of sample composite.

b. Chain of Custody

Chain of custody (COC) forms, used for all samples, are a permanent record of transfer of sample custody. Custom COC forms for this project are preprinted with the analytes and partial laboratory numbers particular to the activity at hand (e.g., composite; Appendix H). Field staff need only to complete the laboratory numbers, complete the columns designated for other information, line out any samples that will not be submitted, and sign the form. When picking up the samples for delivery to the laboratory, the laboratory courier signs and dates the COC form in the "Received By" box and leaves a photocopy for project records. Copies of the COC form are provided with certificates of analysis from the laboratory.

c. ISCO Model 6712 Portable Automated Sampler

The sampler assembly consists of a keypad, pump, tubing, and sample bottle container which holds 24 plastic bottles. The first five bottles in the series will be used for a first flush analysis, and the remaining 19 are used to contain the discrete samples collected at intervals throughout the storm. Required maintenance involves checking the integrity of the suction tubing, checking to see that suction tubing is securely attached to the pump tubing (when sampler is attached), making sure that pump tubing is properly threaded through the distributor arm, running the internal electronic maintenance cycle (includes electronic tests of RAM and ROM, mechanical tests of sample pump and distributor arm), and making sure the knurled knob that holds the distributor arm to the frame is tight. Quarterly maintenance consists of running the sample pump to check for suction line integrity. The suction line at a sampling point is replaced when the apparatus is moved to a new site upon completion of sampling. The pump tubing is replaced annually. A step is included in the automated sampler program to rinse the suction tubing with sample water prior to sampling.

V. Notification/Follow-Up Procedures

Standard laboratory analysis reporting time is two weeks; the field staff forward all monitoring results by email to the Wet Weather program manager within three business days of results receipt with a notification of results that exceed the criteria in Table 5. The Wet Weather program manager reviews the results and coordinates with the Stormwater Pollution Inspections Section to determine appropriate follow-up actions in accordance with the "Standard Operating Procedures for Industrial High Risk Runoff Program MS4 Point of Connection and Facility Inspections". The Stormwater Pollution Inspections section ensures that any discharges or findings of non-compliance that meet the conditions specified in Part II.G, H or I of the MS4 permit are reported to DEQ and notifies any other county agencies, as necessary. The County's water quality Stormwater "Who to Call List" outlines the appropriate individuals and agencies to be notified for various water quality incidents and concerns and is utilized in this process.

Note: If a hazardous material spill is suspected, field staff will immediately call the county's Fire and Rescue Hazardous Material Investigative Service (703-246-2300) and the appropriate staff (referenced above) in the County Stormwater Planning Division.

Table 5: Laboratory analytes and detection limits for Fairfax County's wet weather screening

and industrial/high risk runoff programs

Parameter	Detection Limit	Exceedance Criterion
Ammonia ^(a)	0.01 mg/L	10 mg/L
Cadmium ^{(b) (c)}	2.0 μg/L	2.1 μg/L
Calcium	2.0 μg/L	N.A.
Chemical Oxygen Demand (COD)(b)	10 mg/L	120 mg/L
Chloride ^(d)	0.02 mg/L	860 mg/L
Chromium (Total) (b)	2.0 μg/L	1.1 mg/L
Copper ^{(b) (c)}	2.0 μg/L	18 μg/L
Fluoride ^(a)	0.01 mg/L	75 mg/L
Iron ^(b)	2.0 μg/L	1.0 mg/L
Lead ^{(b) (c)}	2.0 μg/L	120 μg/L
Magnesium ^(b)	2.0 μg/L	64 μg/L
Manganese ^(e)	2.0 μg/L	50 μg/L
Nickel ^{(b) (c)}	2.0 μg/L	470 μg/L
Nitrate + Nitrite ^(f)	0.02 mg/L	1.85 mg/L
Orthophosphate	0.01 mg/L	N.A.
$pH^{(d)}$		< 6.0, > 9.0
Phosphorus (Total)	0.01 mg/L	2 mg/L
Potassium ^(g)	0.3 mg/L	20 mg/L
Silica	2.0 μg/L	N.A.
Sodium	2.0 μg/L	N.A.
Specific Conductance ^(g)	·	2,000 μS/cm
Sulfate	0.02 mg/L	N.A.
Total Dissolved Solids ^(d)	10 mg/L	500 mg/L
Total Kjeldahl Nitrogen ^(b)	0.5 mg/L	1.5 mg/L
Total Suspended Solids ^(b)	1.0 mg/L	100 mg/L
Total Water Hardness ^(g)	1.0 mg/L	< 10 mg/L, > 2,000 mg/L
Zinc ^{(a) (c)}	0.02 mg/L	0.2 mg/L

⁽a) Virginia Pollutant Discharge Elimination System (VPDES) industrial general permit numeric effluent limit

⁽b) Virginia Pollutant Discharge Elimination System (VPDES) industrial general permit benchmark concentration

⁽c) Acute water quality criterion for metals is hardness-dependent. Values above reflect hardness standardized to 100 mg/L as CaCO3. See Virginia Water Quality Standard 9VAC25-260-140 for explanation of factors used to adjust acute criterion based on hardness for specific metals.

⁽d) Virginia Water Quality Standards for surface water 9VAC25-260-140.

⁽e) EPA secondary drinking water standards

⁽f) Municipal Action Levels from waste discharge requirements for Los Angeles County MS4 (Order No. R4-2012-0175, as amended by Order WQ 2015-0075)

⁽g) Benchmark concentration from Illicit Discharge Detection and Elimination, A Guidance Manual for Program Development and Technical Assessments

N.A. = No EPA or Virginia acute standard available

VI. Monitoring Reports

For the Wet Weather Screening Program, Fairfax County produces individual storm reports and permit yearly reports (for all activities within an annual MS4 reporting cycle) to document permit compliance data collection efforts.

a. Event Monitoring Report

For each storm event monitored, an event monitoring report is created for all sites monitored during that event. A data table is prepared that includes the following information:

- Site evaluation and reconnaissance data:
- Site setup and antecedent rainfall information;
- Storm setup and sample collection information;
- Sample analysis results;
- Continuous flow rate and rainfall data (in 10-minute intervals);
- Discrete volume worksheet;
- Pass/fail screening status; and
- Reference values for exceedance criteria.

The event monitoring report also includes a PDF of the laboratory certificate of analysis. The laboratory provides analytical results within two weeks.

b. Monitoring Yearly Report

At the end of each MS4 reporting year (July 1 – June 30), a report on wet weather screening of potential pollution runoff areas is prepared for use in the development of the County's annual MS4 report to VA DEQ. The report contains narratives of each area screened and briefly describes results. The yearly report includes the following:

- locations where wet weather screening was conducted;
- weather conditions at the time each sample was collected including the date and approximate time of the most recent storm event preceding sample collection,
- compilation of analytical results, flow, and rainfall data for each site;
- narratives of each site screened and brief descriptions of results;
- statement addressing permit requirement regarding long term trend analysis of the results;
- follow-up actions performed as a result of the wet weather screening; and
- summary spreadsheet containing analytical results (identifying any exceedances), flow, and rainfall data (see example spreadsheet format in Appendix J)

Year 2 through Year 5 reports include comparisons to prior years monitoring efforts and results. The Year 5 report will also include an overall summary of the five years of monitoring and recommendations for future wet weather screening efforts.

VII. References

- Harmel, R., K. King, B. Haggard, D. Wren, and J. Sheridan. 2006. Practical Guidance For Discharge And Water Quality Data Collection On Small Watersheds. Transactions of the American Society of Agricultural and Biological Engineers, Vol. 49, p. 4.
- Stenstrom, M. K. and H. Lee. 2005. Industrial Storm Water Monitoring Program: Existing Statewide Permit Utility and Proposed Modifications. January.
- USEPA. 2005. Unified Subwatershed And Site Reconnaissance: A User's Manual, Version 2.0, Prepared for Office of Water Management, U.S. Environmental Protection Agency by Center for Watershed Protection, Ellicott City, MD.
- USEPA. 2002. Urban Stormwater BMP Performance Monitoring: Guidance Manual for Meeting the National Stormwater BMP Database Requirements. EPA-821-B-02-001. U.S. Environmental Protection Agency, Office of Water, Washington D.C. April.
- USEPA. 1992. NPDES Storm Water Sampling Guidance Document. EPA 833-B-92-001. U.S. Environmental Protection Agency, Office of Water, Washington D.C. July.
- Versar, Inc. 2006. Fairfax County Wet Weather Screening and Industrial/High Risk Monitoring Program: 2006 Site Selection and Screening Plan. Prepared for Fairfax County Department of Public Works and Environmental Services by Versar, Inc., Springfield, VA. December.
- Virginia State Water Control Board. 2009. General VPDES Permit for Industrial Activity Storm Water Discharges, Permit No. VAR05 Fact Sheet. Virginia Department of Environmental Quality, Richmond, VA. April.
- Virginia State Water Control Board. 2011. 9VAC25-260 Virginia Water Quality Standards, With Amendments Effective January 6, 2011. Virginia Department of Environmental Quality, Richmond, VA. January.

VIII. Administrator of the SOP

This SOP document is administered by the Stream Monitoring Section within the Stormwater Planning Division. For more information about this document, please call the Stormwater Planning Division at (703) 324-5500.

IX. Appendices

- A. Land Use Codes and Index Values for Wet Weather Pollutant Discharge Potential
- B. Selected SIC Codes that Occur Within Fairfax County MS4 Service Areas
- C. Graphical representation of site selection process
- D. Maps and Photos of Selected and Alternative MS4 Service Areas
- E. Wet Weather Monitoring Site Evaluation Form
- F. Equipment Installation, Operation and Sampling Procedures
- G. Example Wet Weather Screening Field Data Sheet
- H. Chain of Custody Form

Appendix A: Land Use Codes and Index Values for Wet Weather Pollutant Discharge Potential

Land uses and attached index of potential wet weather pollution discharge (1=least, 4=most risk for contributing excess pollutants via wet weather discharge) for parcels in Fairfax County, Virginia. Note that codes were established only for three-digit land use codes. Land use codes were obtained from Fairfax County Department of Tax Administration.

Land Use Code	Description	Index
0	Residential	
3	Retail Trade	1
1	Single-family, Detached or Semidetached	
11	Single-family, detached	1
12	Single-family, semidetached or garden court	1
13	Two or more single-family, detached on single parcel (including guest house or unit in detached auxiliary building)	1
14	Single-family structure NEC	1
15	Single-family residences located in an area where value may be influenced by commercial or industrial properties.	1
2	Two-family	
21	Duplex, either vertical or horizontal	1
29	Two-family NEC	1
3	Townhouse or Multiplex	
31	Townhouse, in ownership development	1
32	Townhouse, in condominium development	1
33	Townhouse, in rental development	1
34	Multiplex (except duplex) in ownership development	1
35	Multiplex (except duplex) in condominium development	1
36	Multiplex (except duplex) in rental development	1
37	Combination of structure types, predominantly townhouses and/or multiplexes	1
39	Townhouse or multiplex structures NEC, including cooperatives	1
4	Apartments	
40	Garden apartments, rental (up to and including 4 stories)	1
41	Garden apartments, condominium (up to and including 4 stories)	1
42	Medium rise apartments, rental (5 to 8 stories)	1
43	Medium rise apartments, condominium (5 to 8 stories)	1
44	High rise apartments, rental, without commercial/professional (9 or more stories)	1
45	High rise apartments, condominium, without commercial/ professional (9 or more stories)	1
46	High rise apartments, rental, with commercial/professional (9 or more stories)	1

Land Use Code	Description	Index
47	High rise apartments, condominium, without commercial/ professional (9 or more stories)	1
48	Combination of structure types, predominantly apartments	1
49	Apartments, NEC, including cooperatives	1
5	Mobile Homes	
51	Mobile homes in park or court	1
52	Mobile homes not in park or court	1
6	Residential Structures (originally designed for hotels and motels but now primarily used as dwelling units)	
60	Residential hotels and motels	1
7	Group Quarters	
71	Rooming and boarding houses	1
72	Membership lodgings	1
73	Residence halls and dormitories	1
74	Retirement homes and orphanages	1
75	Religious quarters	1
76	Nursing homes	1
79	Other group quarters NEC (except military and correctional)	1
8	Transient Lodging	
81	Motel without restaurant and/or other commercial amenities	1
82	Motel with restaurant and/or other commercial amenities	1
83	Hotel without restaurant and/or other commercial amenities	1
84	Hotel with restaurant and/or other commercial amenities	1
85	Tourist Home	1
89	Other transient lodging NEC	1
9	Other Residential	
91	Garage, barn, outhouse, shed, etc., on separate but adjacent parcel from unit	4
92	Private open space, swimming pool, tennis courts, private roads, parking areas,	2
93	Private open space, swimming pool, tennis courts, private roads, parking areas,	2
99	Other residential NEC	1
1	Industrial	
11	Industrial Park or Conglomeration	
111	Planned industrial park	4
112	Industrial conglomeration	4
12	Durable Manufacturing, where not in industrial parks	
121	Durable manufacturing	4
126	Durable manufacturing (where in a condominium development)	4
127	Durable manufacturing (where in a cluster development)	4
13	Nondurable Manufacturing, where not in industrial parks	

Land Use Code	Description	Index
131	Nondurable manufacturing	4
135	Printing and publishing	4
136	Nondurable manufacturing (where in a condominium development)	4
137	Nondurable manufacturing (where in a cluster development)	4
14	Research and Testing, where not in industrial parks	
140	Research and test, where not in office building or office park	4
146	Research and testing (where in a condominium development)	4
147	Research and testing (where in a cluster development)	4
15	Wholesale, Warehousing and Storage, where not in industrial parks	
150	Wholesale, warehousing and storage	3
151	Mini-warehouses	3
156	Wholesale, warehousing and storage (where in a condominium development)	3
157	Wholesale, warehousing and storage (where in a cluster development)	3
16	Contract Construction, where not in industrial parks	
160	Contract construction	4
166	Contract construction (where in a condominium development)	4
167	Contract construction (where in a cluster development)	4
19	Other Industrial NEC	
190	Other industrial NEC	4
2	Transportation, Utilities, Communications (operating facilities not including offices)	
21	Transportation	
211	Railroad, including right-of-way, terminals, maintenance	3
212	Rail rapid transit, including right-of-way, terminals, maintenance	3
213	Bus, including terminals, maintenance and special rights-of-way	3
214	Motor freight transportation	3
215	Street and highway right-of-way	3
216	Auto parking	3
217	Air including runways, terminals and maintenance	3
218	Marine terminals	3
219	Other transportation NEC (including freight forwarding services and taxi	3
22	Utilities	
221	Electric, including transmission rights-of-way, generation plants, regulating	4
222	Gas, including pipeline rights-of-way, production plants, storage and distribution	4
223	Water, including pipeline rights-of-way, treatment plants, storage, irrigation	4
224	Sewage, including treatment plants, pressure control stations, etc.	4
225	Solid waste disposal including refuse incineration, garbage grinding stations,	4
226	Pipeline rights-of-way and pressure control stations, NEC (such as petroleum)	4
229	Other utilities, NEC	3

Land Use Code	Description	
23	Communications	
231	Telephone and telegraph	3
232	Radio and television	3
239	Other communications, NEC 3 Retail Trade	3
31	Shopping Centers (a group of commercial establishments with on-site parking which are planned, developed, owned and managed as a unit, and related in	
311	Neighborhood Center	2
312	Specialty Center - consists of numerous small tenants with no anchor tenant.	2
313	Community Center	2
314	Regional Center	2
315	Super Regional Center	2
316	Promotional Center	2
317	Town Center	2
318	Condo Center	2
32	Building Materials, Hardware, Farm Equipment (where not included in shopping centers)	
320	Building materials, hardware, farm equipment	3
33	General Merchandise, Apparel, Home Furnishings, Drugs (where not included in shopping centers)	
331	Department stores	2
332	Discount stores	2
333	Variety or junior department stores	2
334	Apparel and accessories	2
335	Furniture, house furnishings	2
336	Drug stores	2
337	Condo Retail - Specialty type store located in a predominantly office or	2
34	Food Stores (where not included in shopping centers)	
341	Supermarket	2
342	Supermarket plus general merchandise	2
343	Convenience grocery	2
349	Other food NEC (including fruit, meat, fish, etc.)	2
35	Eating and Drinking (where not included in shopping centers)	
351	Restaurant with alcohol	3
352	Restaurant without alcohol	3
353	Carry-out Kitchen	3
354	Carry-out with seating	3
36	Automotive, Marine, Aircraft and Accessories (where not included in shopping centers)	
361	Motor vehicle sales (new and used)	2

Land Use Code	Description	Index
362	Gasoline and Service Station	3
363	Gasoline Sale Only	3
364	Gasoline Sales and Car Wash	3
365	Service Station out of operation, but not yet converted to another use. Service	2
369	Other automotive, marine, aircraft and accessories NEC	3
39	Other Retail NEC (where not included in shopping centers)	
390	Other retail NEC	2
4	Office Buildings and Office Parks	
41	Office Park	
410	Office Park	1
42	Low Rise Office (up to and including 4 stories)	
421	General low rise office	1
422	Medical and/or dental low rise office	1
423	Government leased low rise office (90% or more floor area leased to	1
424	Government owned low rise office	1
425	Condominium Office (General, Low Rise)	1
426	Condominium Office (Medical and/or Dental, Low Rise)	1
427	Cluster Office (General, Low Rise)	1
428	Cluster Office (Medical and/or Dental, Low Rise)	1
429	Converted Residential Office (ex-dwellings which have been totally converted	1
43	Medium and High Rise Offices (5 or more stories)	
431	General medium or high rise office	1
432	Medical and/or dental medium high rise office	1
433	Government leased medium or high rise office (90% or more floor area leased to	1
434	Government owned medium or high rise office	1
435	Condominium Office (General, Medium or High Rise)	1
436	Condominium Office (Medical and/or Dental, Medium or High Rise)	1
49	Other Office NEC	
490	Other office NEC	1
5	Consumer and Business Service land uses (where not included in office buildings or shopping centers; usually in converted houses or converted stores)	
510	Finance, insurance, real estate and professional services	1
520	Personal services including laundry, photo, beauty, barber, funeral, apparel,	1
530	Motor vehicle repair when provided separately from motor vehicle sales dealers and gasoline stations.	3
540	Other repair services NEC	1
550	Veterinary hospitals	1
590	Other consumer and business service land uses NEC	1

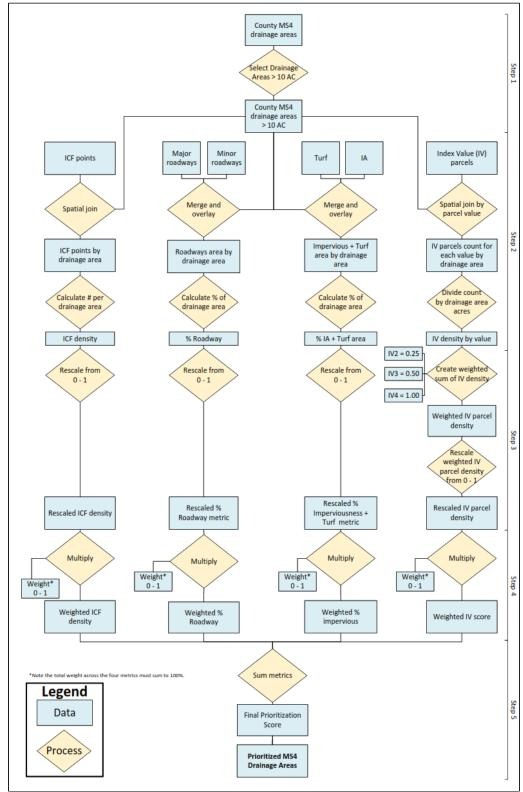
Land Use Code	Description	Index
6	Public and Quasi Public Service land uses (where not included in office buildings or shopping centers)	
610	Cemeteries	1
620	Hospital and health facilities (except nursing homes)	1
630	Post offices	1
640	Police stations	1
650	Fire and rescue stations	1
660	Correctional institutions	1
670	Military institutions	1
680	Welfare and charitable services	1
690	Other public and quasi public service land uses NEC	1
7	Cultural, Educational and Entertainment Service	
71	Churches, Synagogues	
710	Churches, synagogues	1
72	Civic, Social, Fraternal, Professional, Business Associations	
720	Civic, social, fraternal, professional, business associations	1
73	Libraries	
730	Libraries	1
74	Permanent Exhibition	
740	Permanent exhibitions including museums, art galleries, monuments, planetaria,	1
75	Education	
751	Nursery schools (may include kindergarten)	1
752	Public elementary, intermediate, secondary, high and special class schools	1
753	Private schools; kindergarten through 12 or combination of these grades; may	1
754	College, universities, including junior colleges and professional schools (law,	
755	Special training schools including vocational and trade schools, business,	1
759	Other educational services NEC	1
76	Public Assembly, Both Indoor and Outdoor	
760	Places of public assembly including theaters, stadiums, auditoriums, exhibition	1
79	Other Cultural and Entertainment Service land uses NEC	
790	Other cultural and entertainment service land uses NEC	1
8	Recreation	
81	Recreation Facilities and Parks - Outdoor (except golf courses and except swimming pools not in public parks)	
811	Private (except for homeowner association facilities)	1
812	Commercial - open to public	1
813	Government-owned - open to public with or without fee	1
82	Recreation Facilities - Indoor (except swimming pool)	
821	Private	1

Land Use Code	Description	Index
822	Commercial - open to public	1
823	Government-owned - open to public with or without fee	1
83	Golf Courses	
831	Private	3
832	Commercial	3
833	Government-owned	3
84	Swimming Pools (except homeowners association pools).	
841	Swimming pools - outdoor	3
842	Swimming pools - indoor	3
85	Boat Slips	
850	Boating Marinas - public and private	2
851	Condominium Boat Slips - private for sale	2
9	Resource Uses and Undeveloped Areas	
91	Agricultural Activities	
910	Agricultural activities and related services	3
92	Forestry Activities and Related Services	
920	Forestry activities and related services	3
93	Horticulture Activities	
930	Horticulture activities and related services	3
94	Resource Production and Extraction	
941	Sand and gravel quarrying	3
949	Other resource production and extraction	3
95	Permanent Conservation Areas	
950	Permanent conservation areas, including wildlife preserves	1
96	Water Areas	
960	Water areas	1
97	Vacant Land	
971	Vacant land	1
972	Improved land with dilapidated structure of no visible use, incidental shed, etc.	1
99	Other Resource Uses and Undeveloped Area NEC	
990	Other resource uses and undeveloped area NEC	1

Appendix B: Selected SIC Codes that within Fairfax County MS4 Service Areas

SIC	Description
241	Dairy Farms
751	Livestock Grooming
752	Dog Training/Pet Boarding Sitting & Kennels/Pet Services/Pet Funeral Servies/Pet Training/Pet Washing & Grooming
1311	Oil & Gas Producers
1611	Paving Contractors
2752	Printers (Mfrs)
2841	Soaps, Detergents, and Cleaning Preparations
2851	Paint Removers-Manufacturers
2911	Oil Refiners (Mfrs)/Petroleum Products-Manufacturers
2951	Asphalt Paving Mixtures and Blocks
4119	Limousine Service
4212	Hauling Debris Removal
4953	Garbage Collections/Junk Removal/Landfills- Sanitary/Pet Waste Removal/Refuse Systems/Waste Disposal-Hazardous/Medical
5015	Automobile Wrecking (Whls)
5084	Printer Cartridges (Whls)
5093	Recycling Centers (Whls)/Scrap Metals & Iron (Whls)
5169	Chemicals (Whls)/Chemicals-Storage & Handling (Whls)/Cleaning Compounds/Lubricants-Synthetic (Whls)/ Sealers-Asphalt, Concrete, Etc (Whls)
5171	Petroleum Bulk stations and Terminals
5172	Oils-Lubricating-Wholesale/Oils-Petroleum (Whls)
5191	Animal Health Products (Whls)/ Feed-Dealers (Whls)/Fertilizers (Whls)
5211	Building Materials
5261	Garden Centers/Mulches/Nurserymen
5511	Automobile Dealers-New Cars/Used Cars/ Limousine-Dealers
5541	Oils-Lubricating-Retail/Service Stations-Gasoline & Oil
5571	Mopeds/Motorcycles & Motor Scooters-Accessories/Dealers/Supplies
5999	Pet Supplies & Foods-Retail
6512	Shopping Centers & Malls
7342	Deodorizing & Disinfecting/Pest Control
7349	Janitor Service
7359	Carpet Rug & Cleaning Equipment-Rental/Contractors-Equipments Supls-Renting
7514	Automobile Renting
7532	Automobile Body-Repairing & Painting/Automobile Customizing
7533	Mufflers & Exhaust Systems-Engine
7536	Glass Coating and Tinting
7537	Transmissions-Automobile
7538	Automobile Repairing & Servicing/Automobile Machine Shop Service/Truck Repairing & Service
7539	Automobile Radiator Repair/Automotive Repair Shops/Brake Service/Carburetors
7542	Automobile Detail & Clean-Up Service/Car Washing & Polishing
7549	Automobile Lubrication Service/Automobile Inspection Stations New/Used/Wrecker Service
7623	Refrigerating Equip-Commercial-Service/Refrigerators & Freezers-Service/Repair
7933	Bowling Centers
7992	Golf Courses
7997	Swimming Pools-Private
7999	Golf Courses-Miniature/Golf Instruction/Golf Practice Ranges/7999 – Swimming Pools-Public

APPENDIX C: Graphical representation of site selection process



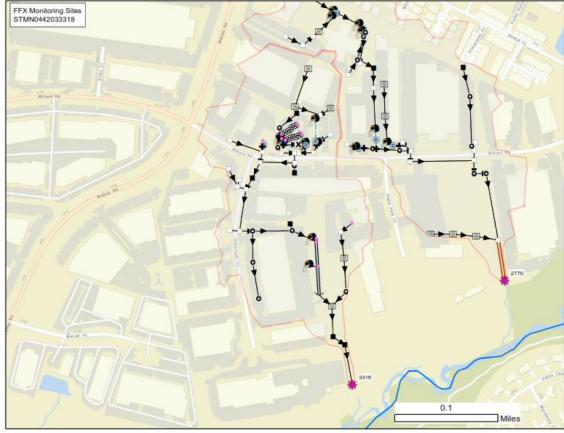
APPENDIX D: Maps and Photos of Selected and Alternative MS4 Service Areas

Selected Monitoring Sites

1. Fairfax Water, Chantilly Location; STMN0442033318







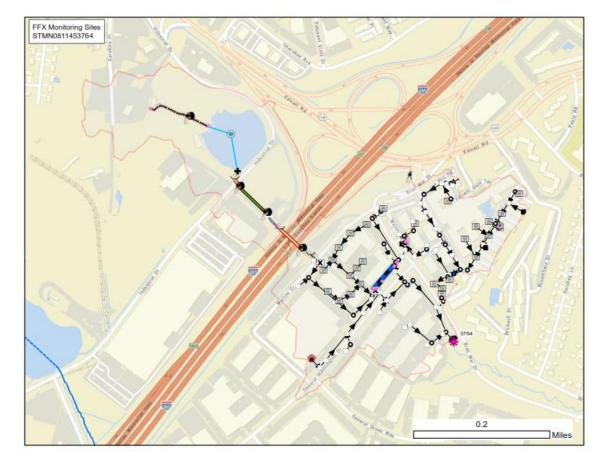
DPWES POLICIES AND PROCEDURES

27

2. Bren Marr Park, near I-395; STMN0811453764





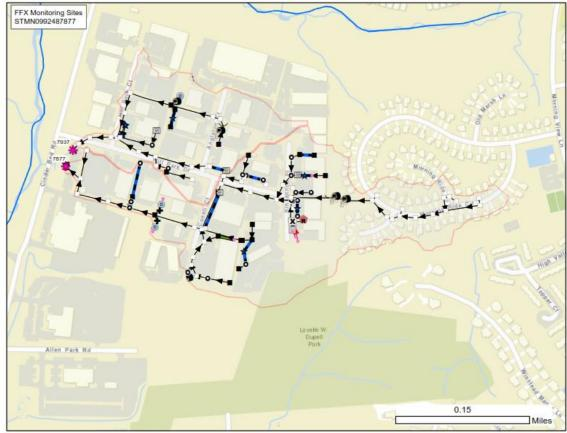


Alternate Monitoring Sites

1. Hill Park Dr, Lorton; STMN0992487877



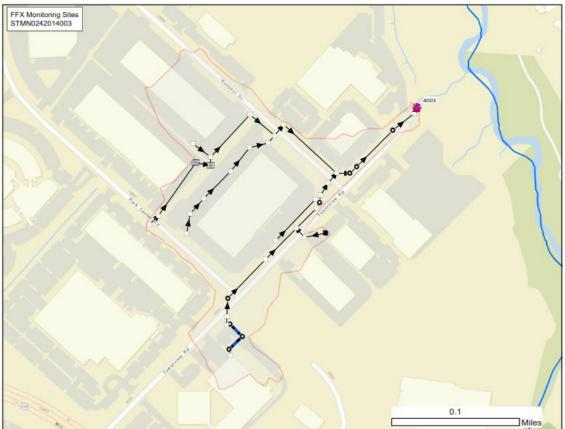




2. Towerview Rd, Herndon; STMN0242014003



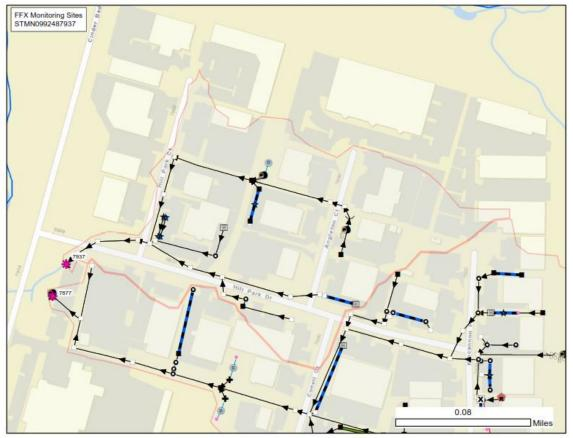




3. Cinderbed Rd. and Hill Park Dr, Newington; STMN0992487937



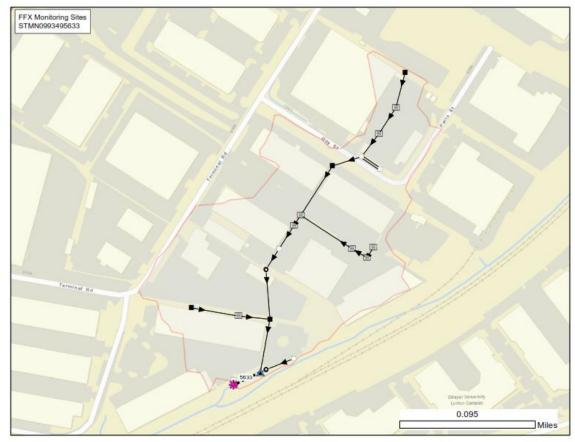




4. Terminal Rd, Lorton; STMN0993495633







Appendix E: Wet Weather Monitoring Site Evaluation Form

WET WEATHER MONITORING SITE EVALUATION				
	FIELD DATA CO	DLLECTION FORM		
Date/Time:		Lat/Long:		
Evaluator Initials:		Adjacent Cross Streets:		
Outfall ID: STMN		Predominant Land Use:		
	LAND USE CH	ARACTERIZATION		
Percent breakdown of: Resident	tial Commer	cial Industrial Institutional		
Businesses/Organizations Nearby:				
	POLLUTIO	N POTENTIAL		
Check any that apply: ☐ Outdoor material storage (uncovered, hazardous, leaking)		☐ Parking lot stains		
		☐ Uncovered outdoor vehicle or equipment maintenance		
☐ Waste management (open/l blowing trash)	eaking dumpster,	☐ Outdoor vehicle fueling		
and an adding		☐ Outdoor industrial processes		
		☐ Other		
Description of items selected from	om above list:			
Description of stormwater				
controls on site (none, few, pervasive):				
Other:				
	SA	FETY		
Site Security (personnel and/or equipment):				

WET WEATHER MONITORING SITE EVALUATION			
Proximity to Traffic (traffic control needed?):			
Biological Hazards:			
Confined Space Entry Concerns:			
Other:			
	INFRASTRUCTURE CON	FIGURATION	
Check any that apply:			
☐ Concrete Ditch	☐ Pond/Scour Pool	Present? ☐ Subme	rged?
☐ Pipe Conduit	☐ Pipe Shape	☐ Other	
☐ Natural Channel	☐ Irregular Outfall	Shape	
Describe configuration and accessibility of feeder outfalls to natural channel or concrete ditch, if applicable:			
Pipe Diameter/Dimensions (in):			
Pipe Slope (%):			
Pipe Conditions (sediment, organic material):			
Receiving Waterbody:			
	ACCESS		
Site located on private property?			
Slope/Terrain/Overgrown Veg:			
Fencing/Security (gate key/combo needed?):			
Travel Time:			
Suitable parking/egress?		stance from site to truck rking (approx.):	

WET WEATHER MONITORING SITE EVALUATION										
Other:										
Sketch property layout:										
EQUIPMENT SETUP										
Access via Outfall or										
Manhole (if manhole, can										
tubing be routed with										
manhole cover in place?):										
	Proximity to									
Backwater Concerns:	bends/confluences in									
	pipe:									
Sedimentation concerns:	Other concerns from flow:									
Age of										
Infrastructure/Proximity to										
new development:										
Public Exposure/Visibility:										
Describe the proposed site										
layout:										
Other:										
Sketch equipment setup:										

Appendix F: Equipment Installation, Operation and Sampling Procedures

Wet weather screening equipment

The automated sampler to be employed will be an ISCO Model 6712 portable sampler capable of collecting up to 24 1000-mL water samples. The samples are contained in Propak liners constructed of polyethylene which are inserted into plastic frames to provide rigidity. The size of the samples and number of bottles will assure that several bottles will be filled corresponding to all portions of the storm event hydrograph. The automated sampler will be transported to the sampling sites prior to the storm event and removed after event conclusion. During the event, each sampler will be covered by a lid to protect it from the effects of weather. The samplers will be powered by 12 volt 100Ah rechargeable marine batteries. The sampler will be secured against theft when practical using bicycle locks attached to fixed objects such as fence posts.

Should site conditions require, an ISCO Model 6712C compact portable sampler may be used. This sampler is of a size and configuration that will allow it to be inserted and retrieved from a manhole and suspended using a pro-hanger and appropriate harness (for manholes 18 to 24 inches in diameter). Alternatively, the samplers may be secured using rebar loops inserted into the ground and combination bicycle locks to discourage theft.



Automated sampler placed in manhole using hanger and spring ring

AV Module The flow module measures water level within the pipe based on overlying water pressure exerted on bubbles pumped from the module that exit the bubbler tubing at the base of the pipe. Flow rates are calculated from the water level measurements based on Manning's Equation. The bubbler line is mounted to a "spring ring" or "scissors ring" that is secured within the pipe. If backwater conditions

exist at an outfall or within the MS4, an ISCO Model 750 area-velocity flow module and appropriate probe may be substituted in order to accurately determine flow rate.

On-site equipment installation

Materials, Equipment and Supplies:

- Confined Spaces entry apparatus (if necessary) consisting of tripod, winch, lanyard, harness, oxygen meter.
- Scissors ring or spring ring with appropriate extensions, where applicable
- Remote installation tool
- Bubbler line or area-velocity probe
- Suction line and stainless steel low-flow strainer
- Ratchet set, English
- Sensor carrier
- Cable ties
- Batteries and container

This work may occur in and/or around confined spaces. Staff shall be trained in confined space awareness and identification per OSHA guidelines. For work that involves entry into a confined space, the County (or an approved contractor) will mobilize a (minimum) two-person, permit-required, confined space certified crew with appropriate equipment to the site, and enter the facility adhering to applicable OSHA requirements for confined space entry. Standard operating procedures relevant to safety and health considerations for these monitoring activities are maintained under separate cover in the Fairfax County Stormwater Safety Manual. Confined-spaces entry-certified personnel and apparatus are to be used if installation is to be within a pipe inlet to a below-grade junction (pipes greater than > 15" diameter only; for pipes less than 15", see step 3).

- 1. Measure outfall pipe and assemble scissors ring with designated extensions. Retract brace by rotating nut counter-clockwise with ratchet.
- 2. Install sensor carrier and attach bubbler line or AV module to sensor carrier. Attach suction line to low-flow strainer and attach strainer to sensor carrier using cable ties. Insert scissors ring in pipe just upstream of outlet orifice; orient scissors ring so that metal bubbler line outlet is in the invert of pipe, pointing downstream.
- 3. In the case of 15" diameter or less pipes for within-network installations (i.e., not at an outfall), a remote, street-level installation tool can be used. Sensor carrier, strainer, and tubing are to be attached as described above.
- 4. The tubing can be secured by attaching to fixed objects such as tree roots or fencing to prevent tubing from laying in the waterway where it may become a target of debris snags. For within-network installations, the tubing can be tied off at the upper step of the closed manhole or threaded through manhole cover and secured on nearby brush until such time as storm event is monitored.

Preparation for storm event

Materials, Equipment, and Supplies:

- Programmable, automated sampler equipped with flow module
- 24 1,000-mL bottle configuration (or 500 mL, if applicable)
- Pro-hanger and harness for automated sampler, if applicable
- Ιcε
- Bike locks or chain and padlocks
- 12 volt 100Ah Marine battery

Meteorology

Obtain a storm forecast (e.g., from NOAA, Weather Underground, the Weather Channel, or Dark Skies). The meteorologist should be, beforehand, made aware of antecedent dry-time criteria (48 hours); minimum rainfall depth requirement (0.3 inches); and lead time required to gather sampling equipment, travel to the site, obtain ice, and place and program sampler. Such lead time will vary with distance from equipment storage.

- 1. Attach bubbler line (or area-velocity probe) and suction tubing to sampler. Attach suction line (other end) to low-flow strainer in pipe (if not already).
- 2. Make sure sampler is level.
- 3. Place ice in center of sampler.
- 4. When putting sampler back on top of bottom, make sure straps are outside, so distributor arm doesn't catch (or slip straps between bottle carrier and sampler bottom)
- 5. Program sampler to capture entire flow event. Program duration should reflect both the duration of the rain and estimated time allowance for sampling of trailing limb (rule of thumb for highly impervious catchments: 4 hours). To determine sample interval in minutes, multiply sum of the rainfall and trailing limb allowance in hours by 2.5.
- 6. Secure samplers to fencing or manhole steps using bike lock. Stabilize with line if necessary.
- 7. Attach sampler cover. Be sure that neither the suction line nor the bubbler tubing is pinched between the cover and sampler body. Also check the lines to be sure there are no holes.
- 8. If placing sampler in manhole using pro-hanger and harness, replace manhole cover by gently sliding horizontally over the hole. If the angle of the manhole is too great as it nears seating, it may press down on the pro-hanger with enough force to dislodge it and cause the sampler to drop to the bottom of the manhole.

Storm sample compositing

Materials, Equipment, and Supplies:

- 1. Laptop PC running Flowlink software
- 2. Discrete sample bottle caps
- 3. Ice
- 4. Graduated cylinders (100-mL and 500 mL)
- 5. Composite container

Methodology:

- 1. Open sampler body and examine bottles for presence of liquid. Cap each discrete bottle if containing liquid. Replenish with ice if necessary. Close sampler body and transport it to office/laboratory for sample processing.
- 2. Download sampler data to laptop PC. Create hydrograph of downloaded level data covering the time that the sampler was onsite in the field. Convert continuous level data to flow rate using Manning's equation and input appropriate coefficients for the specific pipe.
- 3. Export combined level and flow rate data into.csv file (e.g., "sitename levelflow [date of storm].csv").
- 4. Import level and flow rate data (name of level & flow files will appear as sites).
- 5. Construct table of discharges in the usual way, using flow rate data just imported and appropriate sample interval.
- 6. Export table of discharges to another .csv file (e.g., "sitename discharge [date of storm].csv").
- 7. Open discharge export file in spreadsheet. Copy 1st 24 bottles and times to template file. The template file will automatically calculate discrete volumes (volumes to add to composite bottle) once the formula is corrected to reflect volume at peak discharge [discrete volume = 1,000 mL or 500 mL for compact sampler].
- 8. Save the discrete volume file just created in Excel as a new file (e.g., "sitename discrete [date of storm].xls"). Print the spreadsheet and refer to it when compositing. Reduce discrete volumes by a proportional amount if the total volume is greater than the capacity of the 4-L bottle.
- 9. Use graduated cylinders to measure discrete aliquots.
- 10. After compositing, wash and rinse plastic bottles with phosphate free soap, 10% nitric acid solution, and deionized water.

Note: because of variations in water level in pipe over time, a discrete sample may be low or nonexistent despite a measurable discharge volume represented by the discrete sample as measured by the flowmeter. This is due to the fixed time frame that the sampler takes samples. At the time that the sampler takes the sample, there may be insufficient water in the pipe despite the fact that there was sufficient water at a different time during the interval between discrete samplings.

Appendix G: Example Wet Weather Screening Field Data Sheet

STORM EVENT FAIRFAX COUNTY WET WEATHER SCREENING FIELD DATA

CREW Setup Comp. STATION SVC AREA ID:	YEAR MONTH DAY
STORM DURATION (hr) SAMPLE INTERVAL (min)	SAMPLE BEGIN TIME
TOTAL STORM PRECIP (in)	SAMPLE END
SLOPE: DIAMETER: CONSTRUC. MAT'L: ROUGHNESS: HYDROGRAPH/COMPOSITE INFORMATION:	COMPOSITE SAMPLES
Bottle Time Interval discharge (cf) Discrete vol	DATE/TIME OF COLLECTION
3 4 5	
6	INSERT TYPE:
1 0 1 1 1 1 1 2	LATITUDE:
1 3 1 4 1 5	SAMPLER SERIAL:
1 6 1 7 1 8	MODULE SERIAL:
1 9 2 0 2 1	Sp. Cond.:
2 2 2 2 3 2 4 3 3 4 4 4 4 4 4 4 4 4 4 4	
REVIEWED BY DATE:	TSJ 03/14

Appendix H: Chain of Custody Form

Pace Analytical*	CHAIN-	N-OF-CUSTODY Analytical Request Document							nt LAB USE ONLY- Affix Workorder/Login Label Here or List Pace Workorder Number or MTJL Log-in Number Here														
Chain-of-Custody is a LEGAL DOCUMENT - Complete all relevent fields																							
Company:			Billing Information:										ALI	L SH	ADE	D AF	REA	Sare	e for LA	B USE ONLY			
Address:										Container Preservative						**			Lab Projec	Project Manager:			
Report To: Email To:																				odium hydroxide, (5) zinc a bic acid, (8) ammonium sulf			
Copy To: Site Collection				ction Info/	fo/Address:						ium hyd		(D) TS	P, (U) U					Lab Profile				
Customer Project Name/Number:	omer Project Name/Number: State: County/C				City: Time Zone Collected:					Г			Ana	yses					Lab Sa	tyune: mple Receipt Check by Seals Present/In			
Phone:	Site/Facility ID #:				Compliance Monitoring?														Custod	y Signatures Prese	nt	Y N NA	
Email:					[] Yes [] No														Bottle	tor Signature Pres a Intact		Y N NA	
Collected By (print):	Purchase Orde Quote #:	er#:			DW PWS ID #: DW Location Code:					L									Suffic	t Bottles Hent Volume		Y N NA Y N NA	
Collected By (signature):	Turnaround D	ate Requir	ed:		Immediately Packed on Ice:					L									VOA -	s Received on Ice Headspace Acceptab Segulated Soils	10		
	- 1				[] Yes [] No Field Filtered (if applicable):														Sample	s in Holding Time		Y N NA	
Sample Disposal: [] Dispose as appropriate [] Return	Sample Disposal: 1 Dispose as appropriate [Return [Same Day [] Next Day				Field Filte	red (if appli	cable):													al Chlorine Presentips:	-	Y N NA	L.
[] Archive:	[] 2 Day [] 3 Day	[] 4 Day			()														pH Acceptable		Y N NA	L.
[] Troid: (Expedite Charges Apply)																			Sulfid	e Present		Y N NA	k.
* Matrix Codes (Insert in Matrix box below): Drinking Water (DW), Ground Water (GW), Wastewater (WW), Product (P), Soil/Solid (SL), Oil (OL), Wipe (WP), Air (AR), Tissue (TS), Bioassay (B), Vapor (V), Other (OT)									L										cetate Strips:		_		
Customer Sample ID	Composite Ford						# of Ctns		l									Lab Sa	mple # / Comments:				
			Date	Time	Date	Time	-	+		-		-						\vdash			_		
			-		-	-		+		-		-		Н				\vdash			_		
					-			+	\vdash	Н		\vdash		Н		\vdash		\vdash					
								+													_		
								\vdash		Т		П		П									
							$\overline{}$	\top															
								\top															
Customer Remarks / Special Condit	Type of Ic	Type of Ice Used: Wet Blue Dry None						SHO	ORT HO	LDS PF	RESEN	T (<72	hours): Y	N	N/A		Lab Sample Temperatu					
Pac				Packing Material Used:						Lab Tracking #:										Temp Blank Received: Y N NA Therm ID#:			
	Radchem	Radchem sample(s) screened (<500 cpm): Y N NA						Samples received via:								acc C	ourler	Cooler 1 Therm Cor	r. Fact	or:	oc		
Relinguished by/Company: (Signature) Date/Time:				Received by/Company: (Signature)						PEDEX UPS Client Date/Time:					Courier Pace Courier MTJL LAB USE ONLY				Cooler 1 Corrected Comments:	remp:		oc	
Date			vinne. Necessed by/company: (signature)								Lane, Time.				Tab	le #:							
Relinquished by/Company: (Signature) Date,		e/Time: Received by/Company: (Signature)							Date/1	lime:			Acct	num:									
Dalinguistics of Company, Esginature			neceived by/company, (signature)							bate/ fille.						plate:				Trip Blank Received: Y N NA HCL MeOH TSP Other			
Relinguished by/Company: (Signature) Da			e/Time:	/Time: Received by/Company: (Signature)							Date/1	Time:			-	ogin:					_		
															PM: PB:					Non Conformance(s): YES / NO		ige:	



Fairfax County 2023 MS4 Program Plan and Annual Report

Appendix P13

Standard Operating Procedures for the MS4 Biological Stream Monitoring Program

VSMP Permit Number VA0088587 9-29-2023



Department of Public Works and Environmental Services POLICIES AND PROCEDURES Memorandum No.: SWPD16-07

SUBJECT: Standard Operating Procedures for the MS4 Biological Stream Monitoring

Program

Effective: 09/01/2016

Revised:

Approval:

I. Purpose

Fairfax County's (renewed) 2015 Virginia Stormwater Management Program (VSMP) Municipal Separate Storm Sewer System (MS4) permit includes provisions to evaluate the condition of select streams within the county by conducting biological stream monitoring. The applicable requirement of the permit (Part I, Section C.1) states:

The permittee shall continue to implement a biological stream monitoring program to evaluate the condition of select stream sites within Fairfax County as follows:

- Five (5) stream sites within Fairfax County shall be selected for monitoring during the term of this permit.
- Monitoring shall be conducted twice per year with one sample collected between July 1st and December 31st and one sample collected between January 1st and June 30th each year at each "selected stream site."
- The permittee shall use a biological stream monitoring approach based on "USEPA's Rapid Bioassessment Protocols for Use in Streams and Wadeable Rivers" or other method approved by the Department, and shall include an assessment of the benthic macroinvertebrate community and habitat assessment.

SPECIFIC REPORTING REQUIREMENTS:

- The annual report due October 1, 2016 shall include the list of sites to be monitored during the term of the state permit and monitoring protocols.
- Beginning with the annual report due October 1, 2017, each annual report shall include a summary of the monitoring results and analyses and an interpretation of that data with respect to long-term patterns/trends.

This Biological Stream Monitoring Program Standard Operating Procedure (SOP) describes Fairfax County's site selection and sampling protocols for executing this program and provides a framework for full compliance with the above MS4 permit requirements.

This document contains the following:

- Site Selection Protocol
- Field and Lab Protocols for Biological Stream Monitoring
- Data Management/Quality Control
- Products of the Program
- References
- Appendices

II. MS4 Biological Stream Monitoring Program

A. Program Goals

Since 2007, Fairfax County has been conducting an extensive monitoring program in partnership with the United States Geological Survey (USGS). This program was designed by USGS and Fairfax County Stormwater Planning staff to accomplish the following objectives:

- Generate long-term monitoring data to describe:
 - o Current water-quality (sediment and nutrients) and quantity conditions
 - o Trends in water-quality and quantity
 - Nutrient and sediment loads and yields
 - o Current biological (benthic macroinvertebrate) conditions
 - o Trends in biological (benthic macroinvertebrate) conditions
- Evaluate relationships between observed conditions/trends and stormwater best management practice (BMP) implementation throughout Fairfax County.
- Transfer the understanding gained from intensively monitored watersheds to less-intensively monitored ones.

To utilize the existing monitoring program network to support the MS4 Permit, Fairfax County will continue ongoing benthic macroinvertebrate sampling at selected sites while adhering to the monitoring frequency specified in the MS4 Permit. The robust dataset already collected can provide significant value to assist with data interpretation with respect to long-term patterns and trends.

B. Site Selection Protocol

For the MS4 Permit, Fairfax County has chosen the five most intensely monitored sites within the existing partnership study with USGS. The site selection was based on available watershed characterization data, the presence of a Board of Supervisors-adopted watershed management plan, the timetable for BMP implementation, and local knowledge of the watersheds. In general, an effort was made to limit the size of basins to 6 mi² or smaller to ensure that changes in the basins were detectable. Watershed characterization data from the Fairfax County watershed management plans along with other available datasets were used to classify and evaluate all potential monitoring basins. Ultimately, the primary factors used in the analysis and site selection process were:

- Land Use (10 land use classes)
- Presence of water quality and/or quantity controls (and % area served by controls within each basin)
- Existing Index of Biotic Integrity (IBI) scores
- Percent impervious cover in each basin
- Average basin slope
- Planned stormwater BMP implementation

The goal is to ensure that the monitoring network effectively characterizes the range of watershed conditions within Fairfax County. To accomplish this goal, a cluster analysis was performed (using the statistical package SPLUS) to group the basins into similar types and to select representative sampling sites from the resultant clusters. Hierarchical clustering was performed, and the complete linkage approach was used for joining clusters because little was known about the variance and sample size for each cluster. Land use was shown to be the most influential factor in the cluster analysis.

Table 1: Site Name and Characterization for Fairfax County MS4 Biological Stream Monitoring Program.

Site Name	Watershed	Drainage Area (mi²)	% Impervious Area
Dead Run	Dead Run	2.09	30.97
Difficult Run	Difficult Run	5.47	27.61
Flatlick Branch	Cub Run	4.26	28.60
Long Branch	Accotink Creek	3.79	25.66
South Fork Little Difficult Run	Difficult Run	2.71	14.02

A map of the five biological stream monitoring locations is in Appendix A.

III. Field Protocol for MS4 Biological Stream Monitoring Program

This section provides details of the protocols to be followed during biological stream monitoring and includes descriptions of safety procedures, sampling frequency, proper sampling equipment, and sampling protocols.

A. Health and Safety

Ensuring the health and safety of field personnel is the responsibility of every member of the staff for the project. The collective effort of all staff members in providing a healthy and safe work environment helps to minimize or eliminate the potential for accidents. In general, the following safety protocol is followed to protect the field staff:

- Perform field work in teams of at least two.
- Bring mobile phone and first aid kit on all field site visits.
- Exercise caution when encountering any wildlife and hazardous plants.
- Use common sense during electrical storms and/or when severe conditions (e.g., high wind, hail) develop. The safety of field staff overrides all other considerations.

Additional information on Health and Safety may be found in Appendix B, including information on field staff conduct, personal protective equipment, confined space entry, dangerous flora and fauna, unknown hazardous substances and wastes, blood-borne pathogens, remote areas, weather-related hazards, and heat and cold stress.

B. Sampling Frequency

As specified by the permit, monitoring shall be conducted twice per year with sampling windows between July 1st to December 31st and January 1st to June 30th at each of the 5 established monitoring locations. Fall sampling will be conducted in the October/November timeframe and the spring sampling will be conducted in the March/April timeframe to coincide with Fairfax County's current biological monitoring window.

C. Field Work Preparation

A. Equipment Checklist

Before heading out into the field, staff should assemble the following equipment:

- Standard D-frame dip net, 500-micrometer (μ m) opening mesh, 0.3-meter (m) width (\sim 1.0 ft. frame width)
- Sieve bucket, with 500 μm opening mesh
- Large polyethylene wash tray
- Sieve with 500 μm opening mesh
- 2-liter (L) HDPE Nalgene® sample jars, lids
- Forceps
- Packing tape
- Pencils, clipboard & calculator
- Benthic Macroinvertebrate Field Sheet (Appendix C)
- Habitat assessment form (Appendix D)
- Site maps
- Waders and insulated neoprene gloves
- Weatherproof labels for bottles
- Chemical proof labels for inside bottles
- Permanent/indelible markers

D. Benthic Macroinvertebrate Sample Collection

Benthic macroinvertebrate communities are a major component of any healthy stream system. They are an important link in the aquatic food web, forming the core diet of many stream fishes and other aquatic life forms. These organisms are also useful indicators of water quality, due to their short life spans and their varying tolerances to disturbance, including chemical, organic, and sediment pollution.

A. Benthic Field Sampling

Selected sites will sampled in the early spring between March and April (prior to the spring/summer emergence of many adult aquatic insects). The 100-m sampling reaches will be sampled using the "20-Jab" or "multi-habitat" Mid-Atlantic Coastal Streams Workgroup (MACS) method (USEPA, 1997). This method was developed specifically for streams with variable habitat structure and adopted for use in USEPA's Rapid Bioassessment Protocol II (RBP II) for benthic macroinvertebrate sampling in streams and wadeable rivers (Barbour et al., 1999). Observed habitats within the sample reach are proportionally sampled using twenty 0.5-m- "jabs" with the D-frame net. Habitats are designated as vegetated (undercut) banks, submerged macrophytes (aquatic vegetation), sand, cobble, and snags. Samples collected in the field have the larger organic debris removed and then are placed in 2L HDPE Nalgene® jars. Sample jars are labelled both internally and externally with the site code, collection date and time, sample number and the collection team's initials. The collecting team members should ensure that the information on the internal and external labels match each other, as well as the information on the site map and field data sheet. Labeled jars are then transported to a laboratory where they are logged in on the Benthic Macroinvertebrate Sample Log-In Sheet (Appendix E), preserved with 95% denatured ethanol and stored in flameproof cabinets for later subsampling and taxonomic identification. Samples selected for processing (subsampling, sorting and enumeration) by an outside contractor are also logged in on the Fairfax County Benthic Macroinvertebrate Sample Chain-of-Custody Sheet (Appendix F).

B. Benthic Macroinvertebrate Subsampling and Identification

The following laboratory equipment will be used to subsample, sort, enumerate and identify benthic macroinvertebrate samples:

- Previously collected benthic sample in 2L HDPE Nalgene® jars(s)
- 8-inch diameter sieve with 500-µm mesh
- Benthic sample sorting grid (30 squares) with 500-µm mesh
- Polyethylene wash tray
- Dissecting microscopes (stereoscopes)
- Fiber-optic light source
- 95% ethanol (denatured)
- 20 milliliter (ml) screw top glass specimen vials (with TeflonTM lids) and label tape
- 9-unit laboratory counter with grand total counter
- Petri dishes & extra-fine/jewelers forceps
- Benthic Macroinvertebrate Sorting Log-In Sheet (Appendix G)
- Benthic Macroinvertebrate Identification Form (Appendix H)

Field samples selected for in-house subsampling, sorting and enumeration are logged in on the Benthic Macroinvertebrate Sorting Log-in Sheet. Each sample is rinsed and spread over the surface of a 30 x 36-centimeter (cm), 500-µm mesh sample sorting grid (Caton, 1991) [very large volume samples may be divided into two sorting grids]. The sorting grid is placed in enough water to cover the sample and allowed to hydrate for at least 10 minutes. A subsample of individuals is picked or "sorted" from a randomly selected square subdivision marked on the grid's surface (30 total squares). The sorting is accomplished by removing debris and organisms from the randomly selected square, placing this mixture into a water-filled white plastic tray which is illuminated via fiber optic lights, and carefully removing all organisms (a microscope is not used for subsampling but may be used to verify an organism). It is quite helpful to inspect and remove larger debris from the tray. Once that square is fully picked, another randomly selected square is then picked until a minimum of 200 (not to exceed 240) organisms are obtained. If picking through an entire grid is likely to result in a subsample of greater than 240 organisms, then that grid is subsampled in the same manner as before to decrease the likelihood of exceeding 240 organisms. Subsampling is accomplished by spreading the contents of a grid into another gridded pan and further sorting by picking grids one at a time until the target number is reached. If a specimen lies across 2 squares, it belongs to the square containing its head.

Specimens fall into one of three groups; 1) Chironomidae, 2) Oligochaeta, and 3) all others. Organisms that are not counted in the sample include vertebrates (e.g. salamanders, newts, fish), zooplankton (i.e. copepods), non-aquatic macroinvertebrates (e.g. adult dipterans), or aquatic macroinvertebrate individuals too damaged to identify (e.g. lacking a head). Organisms from each site's subsample are tallied by group and transferred to one of three sample vials (one vial for each respective group), preserved with 95 percent ethanol, and labeled with the following information:

- Site code
- Date collected (found on sample jar label)
- Date sorted

- Sorted by (sorter's initials)
- Particular sample group (C = Chironomidae, O = Oligochaeta, = others).
- Number of organisms in the particular group vial
- Total number of organisms in the sub-sample (200 < n < 240)

The total number of "squares" from the sorting grid that were picked to reach the 200 organism target number is recorded on the Benthic Macroinvertebrate Lab Bench Sheet. In compliance with protocols, after laboratory processing is completed for a given sample, all sieves, pans, trays, etc., that have come in contact with the current sample will be rinsed thoroughly, examined carefully, and picked free of organisms or debris. Any organisms found are added to the sample residue, which is then re-preserved in 95% ethanol.

Once site samples are subsampled, sorted and labeled, taxonomic identifications will then be made to the genus level (whenever possible) using microscopes. Genus level classification of macroinvertebrate samples will be performed using select taxonomic keys (e.g. Pennak, 1989, Peckarsky et al., 1990, Wiggins, 1996, Merritt et al., 2008, Stewart and Stark, 2002). Certain specimens may be physically damaged to such an extent that accurate genus-level identification is not possible. In these situations, the lowest possible taxonomic identification will be noted on the data sheet. Time constraints prevent the more detailed examinations required to identify taxa such as aquatic worms (Oligochaeta) and midge larvae (Chironomidae) to this level. Therefore, oligochaetes will be identified at the class level, and chironomids will be identified at the family level. The representatives in each respective taxonomic grouping will be enumerated, recorded and summed on the Benthic Macroinvertebrate Identification Form (Appendix H). The final total number of organisms will be recorded along with the date the identification was completed and the taxonomist's initials. All individuals from the subsample will then be returned to the 95 percent ethanol solution and held for at least one year.

E. Habitat Assessment

Habitat assessments will be conducted at each monitoring location using the USEPA's Habitat Assessment Form (Appendix D). The assessments will be conducted in conjunction with the benthic macroinvertebrate sampling and will be a collaborative effort between the members of the sampling team.

F. Data Analysis

Each annual report shall include a summary of the monitoring results and analyses and an interpretation of that data with respect to long-term patterns/trends. The Virginia Stream Condition Index (VASCI) (Burton, 2003) will be used with the benthic macroinvertebrate data to assess site conditions and long term trends of biological health.

IV. Data Management/Quality Control

A. Documentation of Field Monitoring

A dedicated sample label (Figure 1) will be created in the field and applied to sample containers for each collected sample. The label will include the following information:

- Site Name
- Sample Date

- Sample Time
- Investigators
- Number of sample containers
- Any comments relevant to the stream conditions

Fairfax County WPAB Benthic Sample					
Site ID:			Sample #	of	
Collected by: Date:					
QC site: Yes No Time: AM / PM					
Comments	i:				
Warning: Sample contains 95% Ethanol as a preservative.					
Please se	e the SD	S for safe	ety instructions.		

Figure 1: Benthic sample jar label

B. Chain of Custody

Chain of custody (COC) forms (Appendix F), are a permanent record of transfer of sample custody. Custom COC forms for this project are located at the Springfield Lab and are filled out when samples are delivered and when they are processed.

C. Quality Control

Training for benthic macroinvertebrate sampling, lab protocols and habitat assessment will occur on a yearly basis to refresh current field personnel and teach new field staff the protocols used.

V. Anticipated Products of the Program

A. Biological Stream Monitoring Yearly Report

• A report on biological stream monitoring will be prepared for use in the development of the County's annual MS4 report to VA DEQ at the end of each MS4 reporting year (July 1 – June 30). The annual report due October 1, 2016 will include the list of sites to be monitored during the term of the state permit and monitoring protocols. Beginning with the annual report due October 1, 2017, each annual report shall include a summary of the monitoring results and analyses and an interpretation of that data with respect to long-term patterns/trends.

VI. Administrator of the SOP

This SOP document is administered by the Stream Monitoring Section within the Stormwater Planning Division. For more information about this document, please call the Stormwater Planning Division at (703) 324-5500.

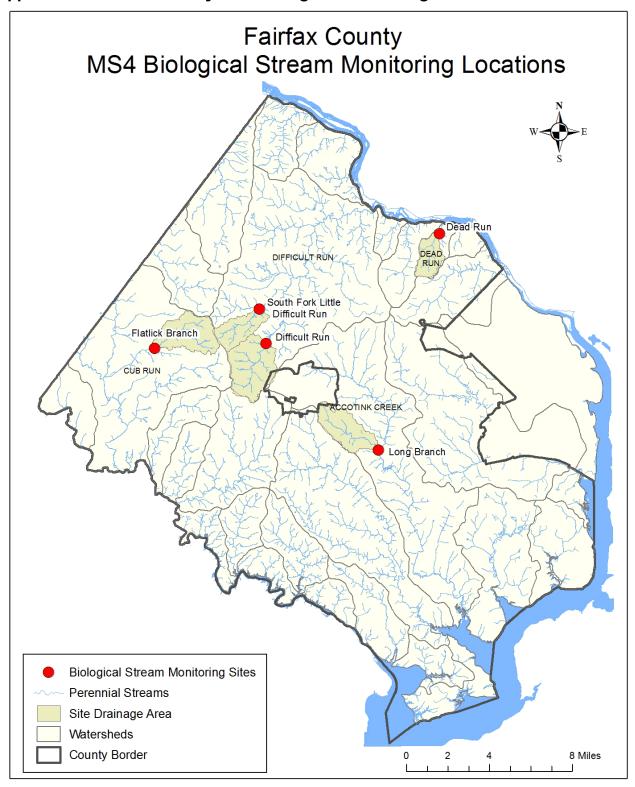
VII. References

- Barbour, M. T., J. Gerritsen, B. D. Snyder, and J. B. Stribling. 1999. Rapid Bioassessment Protocols for Use in Streams and Wadeable Rivers: Periphyton, Benthic Macroinvertebrates and Fish, Second Edition. EPA 841-B-99-002. U.S. Environmental Protection Agency; Office of Water; Washington, D.C.
- Burton, J. and J. Gerritsen. (2003). A Stream Condition Index for Virginia Non-coastal Streams. Tetra Tech Inc., Owings Mill, MD
- Caton, L. W. 1991. Improving subsampling methods for the EPA "Rapid Bioassessment" benthic protocols. *Bulletin of the North American Benthological Society* 8(3):317-319.
- Merritt, R. W., K. W. Cummins, and M. B. Berg. 2008. An Introduction to the Aquatic Insects of North America. Fourth Edition. Kendall Hunt Publishing Company. Dubuque, IA
- Peckarsky, B. L., P. Fraissinet, M. A. Penton, and D. J. Conklin, Jr. 1990. Freshwater macroinvertebrates of Northeastern North America. Cornell University Press. Ithaca, NY
- Pennak, R. W. 1989. Fresh-water invertebrates of the United States. 3rd Edition. John Wiley and Sons, Inc. New York.
- Stewart, K. W. and B. P. Stark. 2002. Nymphs of North American Stonefly Genera. Second Edition. The Caddis Press. Columbus, Ohio.
- US Environmental Protection Agency; 1997; "Field and laboratory methods for macroinvertebrate and habitat assessment of low gradient nontidal streams"; Mid-Atlantic Coastal Streams Workgroup, Environmental Services Division, Region 3, Wheeling, WV; 23 pages with appendices.
- Wiggins, G. B. 1996. Larvae of the North American Caddisfly Genera (Trichoptera). Second Edition. University of Toronto Press Incorporated. Toronto, Ontario.

VIII. Appendices

- A. Fairfax County MS4 Biological Monitoring Locations
- B. Health and Safety Guidance for Biological Stream Monitoring Field Work
- C. Benthic Macroinvertebrate Field Sheet
- D. Habitat Assessment Form
- E. Benthic Sample Log-In Sheet
- F. Benthic MS4 Chain of Custody Form
- G. Benthic Macroinvertebrate Sorting Log-In Form
- H. Benthic Macroinvertebrate Identification Form

Appendix A: Fairfax County MS4 Biological Monitoring Locations





Dead Run USGS Sites Tax Map 21-2







Difficult Run USGS Sites Tax Map 47-1





Matlick and Frog Branches (Cub Run) USGS Sites Tax Map 44-2





Long Branch (Accotink Creek) USGS Site Tax Map 70-3

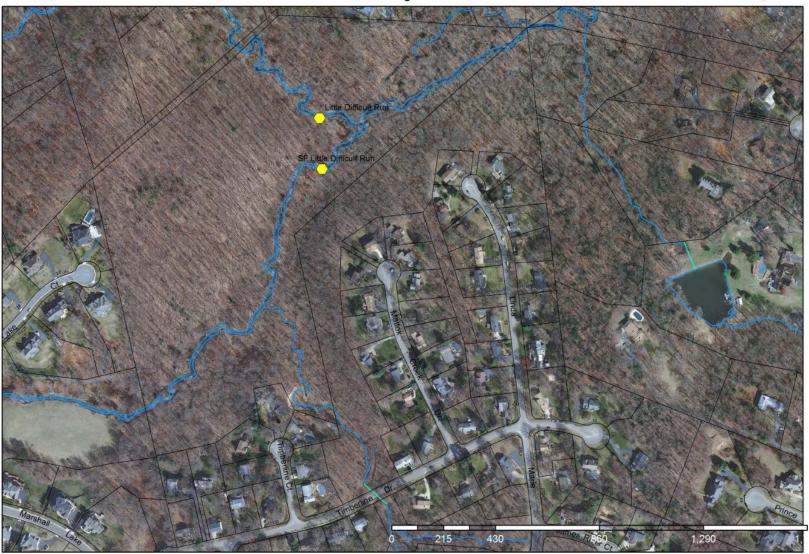






N. & S. Fork Little Difficult Run USGS Sites Tax Map 36-2





Appendix B: Health and Safety Guidance for Biological Stream Monitoring Field Work

General

Health and safety responsibility and accountability involves every employee. The collective effort of all employees in providing a healthy and safe work environment will minimize or eliminate the potential for accidents. In general, field sampling will require the following safety protocols to protect the field staff:

- 1. Perform field work in teams of at least two.
- 2. Bring cell phone and first aid kit on all field site visits.
- 3. Exercise caution when encountering any wildlife and hazardous plants. In addition, many outfalls are located in remote areas that may be near gathering places for homeless or transient individuals. Do not enter a potentially hostile area.
- 4. Take proper precautions (e.g. seek shelter) during electrical storms and/or when severe conditions (e.g., high wind, hail) develop. The safety of field staff overrides all other considerations.
- 5. Streams may contain a variety of water-borne bacteria and other harmful chemicals. Wash hands or use anti-bacterial wipes or hand gels liberally, especially prior to lunch breaks, etc.

Conduct

All field staff are expected to:

- Understand and comply with health and safety policies. Each employee is not only responsible and accountable for his/her own actions, but for those others around him/her.
- All employees shall show professional courtesy to fellow employees, clients, subcontractors, regulators, the general public and visitors.
- Understand and follow good health and safety practices.
- Horseplay, practical joking, inattention to work or other inappropriate accident-causing behavior will not be tolerated.
- Use of alcohol or controlled substances is prohibited.
- While traveling to and from the job site, employees shall: obey all federal, state and local regulations regarding seat belt use, all traffic laws, and any other laws regarding proper conduct in public areas.

Personal protective equipment (PPE)

Engineering and administrative controls will be used as the primary means of exposure control, as required by OSHA standards. However, PPE may also be necessary to further minimize potential employee exposure. All employees shall dress appropriately for the tasks to be performed. Specialized health and safety equipment, including PPE, monitoring equipment, and other devices designed to protect the employee shall be issued to the employee on an as-needed basis.

Employees performing field activities and certain laboratory functions have the potential of coming in contact with hazardous materials. Many of these hazardous materials can cause significant injury or illness through acute or chronic exposures. For field work (including industrial operations), all field employees are required to wear the following basic PPE:

- Appropriate work clothing
- ANSI-approved steel-toed, steel-shank boots
- ANSI-approved safety glasses
- ANSI-approved hard hat (when overhead hazards exist)
- Hearing Protection (when appropriate)
- Rain Gear (when appropriate)

Confined space entry program

A confined space is any location not intended for human occupation, has limited or no ventilation, has the potential for containing dangerous or lethal atmospheres, and has limited ingress/egress. OSHA has addressed confined space entry requirements and procedures in 29 CFR 1910.146 (Permit Required Confined Spaces) and 1926.651 (Excavations). Confined space entry will not be performed under any circumstances during this monitoring.

Dangerous flora and fauna

During the course of field activities, employees may come in contact with a wide range of dangerous or toxic animals and plants. Dangerous animals may include: black widow and brown recluse spiders; fire ants; mosquitoes and biting flies; bees, wasps and hornets; ticks and chiggers; microbial organisms (e.g., found in water, soil, and air and on carrier/host organisms); dogs; rabid mammals; and poisonous snakes. Dangerous plants may include: thorny plants; poison ivy, oak, and sumac; and molds, mildews, and fungi (which may cause allergic reactions). Contact with these organisms can cause effects from simple discomfort (such as from thorny bush scratches) to severe allergic reactions and possibly death. If interactions do occur, take appropriate actions related to specific interaction and individual response to interaction. Appropriate, suitable PPE is provided to all field staff (e.g. insect repellant, first aid kits, etc.)

Blood borne pathogens (BBP)

Exposure to BBP is possible in the case of certain emergency situations. Personnel may be exposed to body fluids such as blood, saliva, vomit, mucus or others. These fluids could contain pathogens that have the potential for causing disease in humans. Should personnel be required to administer life-saving procedures, such as CPR, the following procedures will be followed to minimize the potential for exposure:

- 1. Wear disposable gloves when hand contact with blood, mucus membranes, non-intact skin or other potentially infectious materials could be involved;
- 2. Use disposable mouthpieces, pocket masks or other ventilation devices for administering artificial ventilation:
- 3. Wash hands with soap and water after administering first aid;
- 4. In the case of eye contact, flush eyes using an eye wash for at least 15 minutes;
- 5. Remove garments contacted by blood or other body fluids as soon as possible;
- 6. Do not eat, drink, smoke or handle contact lenses in areas with possible BBP exposure; and
- 7. Persons cleaning up an accident scene should not pick up broken glass or other sharp objects by hand. All clothes and other items at the first aid scene should be safely secured prior to leaving.

Employees who may have been exposed to BBPs should report the incident at once.

Remote areas

The sampling team may be located in areas not readily accessible by vehicle. Radio or phone communication will be maintained from the sampling team to a base station in the event of an emergency.

Heavy lifting

It may be necessary to carry sampling equipment (e.g., coolers, sampling containers, and equipment) during the course of the field activities. Care must be taken to avoid injury while carrying equipment to the sampling locations.

Hand tools

Some of the field activities and sampling procedures may require the use of hand tools with sharp edges including machetes, scissors, clippers, knives, and razor blades. Care must be taken during their use to prevent injuries from cuts.

Weather related hazards

Weather-related hazards include the potential for heat or cold stress, electrical storms, treacherous weather-related working conditions, high winds, and limited visibility. These hazards correlate with the season in which site activities occur. Field sampling will not take place in the event of adverse weather conditions.

Heat stress

Heat stress is a significant potential hazard during the warmer months. Heat stress manifests itself as one of three conditions: heat cramps, heat exhaustion, or heat stroke. Heat cramps are brought about by a prolonged exposure to heat. As an individual sweats, water and salts are lost by the body, triggering painful muscle cramps. The signs and symptoms of heat cramps include:

- Severe muscle cramps, usually in the legs and abdomen;
- Exhaustion, often to the point of collapse; and
- Dizziness or periods of faintness.

First aid treatment includes shade, rest, and fluid replacement. If the individual has not recovered within ½ hour, then he/she will be transported to the hospital for medical attention.

Heat exhaustion usually occurs in a healthy individual who has been exposed to excessive heat while working or exercising. Blood collects near the skin in an effort to rid the body of excess heat. The signs and symptoms of heat exhaustion include:

- Rapid and shallow breathing;
- Weak pulse;
- Cold and clammy skin, with heavy perspiration;
- Skin appears pale;
- Fatigue, weakness, and/or dizziness; and

• Elevated body temperature.

First aid treatment includes cooling the victim, elevating the feet, and replacing fluids. If the individual has not recovered within ½ hour, he/she will be transported to the hospital for medical attention.

Heat stroke occurs when an individual is exposed to excessive heat, and their body systems become overwhelmed by heat and begin to stop functioning. This condition is a medical emergency, requiring the immediate cooling of the victim and transport to the hospital immediately. The signs and symptoms of heat stroke include:

- Victim has stopped sweating;
- Dry, hot, red skin;
- Body temperature approaching or above 105° F;
- Dilated (large) pupils; and
- Loss of consciousness; victim may lapse into a coma.

Local weather conditions may produce an environment which will require restricted work schedules in order to protect employees. The Field Team Leader will observe workers for any potential symptoms of heat stress. Adaptation of work schedules and training in recognition of heat stress conditions will help prevent heat-related illnesses from occurring.

Cold stress

Cold stress is a danger at low temperatures and when the wind chill factor is low. Cold stress is generally described as a local cooling (frost nip, frost bite, and freezing) or a general cooling (hypothermia). Personnel working outdoors in temperatures at or below freezing may be subject to local cooling. Areas of the body that have a high surface area-to-volume ratio, such as fingers, toes, and ears, are the most susceptible. The three categories of local cooling include:

- Frost nip characterized by a blanching or whitening of the skin;
- Frost bite skin has a waxy or white appearance and is firm to the touch, but the tissue beneath is resilient; and
- Freezing skin tissue is cold, pale, and solid.

Frost nip and frost bite first aid includes covering the affected area with warmth and retreating to a warm area. Frozen tissue is a medical emergency, and the victim will be transported to the hospital immediately.

General cooling (hypothermia) occurs when exposure to cold reduces body temperature. With prolonged exposure, the body becomes unable to maintain its proper internal temperature. Without treatment, hypothermia will lead to stupor, collapse, and death. The signs and symptoms of mild hypothermia include:

- Shivering;
- Numbness; and
- Drowsiness.

First aid for mild hypothermia includes using heat to raise the individual's body temperature. Heat may be applied to the victim in the form of heat packs, hot water bottles, and blankets.

The signs and symptoms of severe hypothermia include:

- Unconsciousness:
- Slowed respiration or respiratory arrest;
- Slowed pulse or cardiac arrest;
- Irrational or stuporous state; and
- Muscular rigidity.

First aid for severe hypothermia includes handling the victim very gently; rough handling may set off an irregular heartbeat. Do not attempt to re-warm the severely hypothermic victim; re-warming may cause the development of an irregular heartbeat. Severe hypothermia is a medical emergency, and the victim will be transported to the hospital immediately.

Prevention of cold stress is a function of whole body protection. Adequate insulated clothing will be worn when the air temperature drops below 50 °F. Reduced work periods may be necessary in extreme conditions to allow adequate periods in a warm area.

Appendix C: Benthic Macroinvertebrate Field Sheet (Page 1) Site Code: **Benthic Macroinvertebrate Sampling Data Sheets** Watershed: Start Time: Date: Stream Order: Recorder: Finish Time: QC Site: Investigators: Yes No Habitat Types: Field Duplicate Collected Yes / No (circle) Tally # of Jabs: Sand Snags Cobble Vegetated Banks Submerged Macrophytes # of jabs = tally/total number of tallies x 20 *If habitat type is less than 5% of area, do not count it toward jabs **Water Quality** Weather Temperature °C Today: storm/heavy rain showers (intermittent) % Saturation % rain (steady) sunny Dissolved Oxygen cloudy mg/l partly cloudy Conductivity Past 24 hrs storm/heavy rain showers (intermittent) µS/cm (µS/cm)/c^o Specific Conductance rain (steady) sunny рΗ partly cloudy cloudy Local Streambank and Riparian Zone/ **Predominant Surrounding Landuse** Instream Features Forest Commercial **Channel Bottom Erosion** Field/Pasture Industrial None Low Moderate Heavy Agricultural Golf Course Residential Other Riparian Zone Width (ft) LB RB **Canopy Cover** 0-25 0-25 Moderate Heavy Open 25-50 25-50 50-75 50-75 Channelized? 75-100 75-100 Yes No 100+ 100+ Possible impairments to benthics (i.e. golf course, industrial area) Other Comments:

Appendix C: Benthic Macroinvertebrate Field Sheet (page 2)

Cobble (hard substrate) - Cobble will be prevalent in the riffles (and runs), which are a common feature throughout most mountain and piedmont streams. In many high-gradient streams, this habitat type will be dominant. However, riffles are not a common feature of most coastal or other low-gradient streams. Sample shallow areas with coarse (mixed gravel, cobble or larger) substrates by holding the bottom of the dip net against the substrate and dislodging organisms by kicking the substrate for 0.5 m upstream of the net.

Snags - Snags and other woody debris that have been submerged for a relatively long period (not recent deadfall) provide excellent colonization habitat. Sample submerged woody debris by jabbing in medium-sized snag material (sticks and branches). The snag habitat may be kicked first to help dislodge organisms, but only after placing the net downstream of the snag. Accumulated woody material in pool areas are considered snag habitat. Large logs should be avoided because they are generally difficult to sample adequately.

Vegetated banks - When lower banks are submerged and have roots and emergent plants associated with them, they are sampled in a fashion similar to snags. Submerged areas of undercut banks are good habitats to sample. Sample banks with protruding roots and plants by jabbing into the habitat. Bank habitat can be kicked first to help dislodge organisms, but only <u>after</u> placing the net downstream.

Submerged macrophytes - Submerged macrophytes are seasonal in their occurrence and may not be a common feature of many streams, particularly those that are high-gradient. Sample aquatic plants that are rooted on the bottom of the stream in deep water by drawing the net through the vegetation from the bottom to the surface of the water (maximum of 0.5 m each jab). In shallow water, sample by bumping or jabbing the net along the bottom in the rooted area, avoiding sediments where possible.

Sand (and other fine sediment) - Usually the least productive macroinvertebrate habitat in streams, this habitat may be the most prevalent in some streams. Sample banks of unvegetated or soft soil by bumping the net along the surface of the substrate rather than dragging the net through soft substrates; this reduces the amount of debris in the sample.

Appendix D: Habitat Assessment Form (Page 1)

US EPA RBP Habitat Assessment Reference Sheet for Piedmont/Triassic Areas (modified)

(front)						
Habitat		Cate	egory			
Parameter	Optimal	Suboptimal	Marginal	Poor		
1) Epifaunal Substrate/ Availible Cover	>70% of substrate favorable for epifaunal colonization & fish cover; mix of snags, submerged logs, undercut banks, cobble or other stable habitat and at stage to allow full colonization potential (I.e. logs/snags that are not new fall and not transient).	40-70% mix of stable habitat; well-suited for full colonization potential; adequate habitat for maintenance of populations; presence of additional substrate in the form of newfall, but not yet prepared for colonization (may rate at high end of scale).	20-40% mix of stable habitat; habitat availablity less than desirable; substrate frequently disturbed or removed.	<20% stable habitat; lack of habitat is obvious; substrate unstable/lacking		
Score	20 19 18 17 16	15 14 13 12 11	10 9 8 7 6	5 4 3 2 1 0		
2) Embedded- ness	Gravel, cobble & boulder particles in riffles and runs are 0-25% surrounded by fine sediment. Layering of cobble provides diversity of niche space.	Gravel, cobble & boulder in riffles and runs particles are 25-50% surrounded by fine sediment.	Gravel, cobble & boulder particles in riffles and runs are 50-75% surrounded by fine sediment.	Gravel, cobble & boulder particles in riffles and runs are >75% surrounded by fine sediment.		
Score	20 19 18 17 16	15 14 13 12 11	10 9 8 7 6	5 4 3 2 1 0		
3) Velocity/Depth Regime	All four velocity/depth regimes present (slow-deep, slow-shallow, fast-deep & fast-shallow, relative to stream size).	Only 3 of the 4 regimes present (if fast-shallow is missing, score lower than if missing other regimes.	Only 2 of the 4 regimes present (if fast-shallow or slow-shallow are missing, score lower).	Dominated by 1 velocity/ depth regime (usually slow-deep).		
Score	20 19 18 17 16	15 14 13 12 11	10 9 8 7 6	5 4 3 2 1 0		
4) Sediment Deposition	<5% of the bottom affected by sediment deposition, little or no enlargement of islands or point bars.	5-30% of the bottom affected; slight deposition in pools; may be some new increase in bar formation, mostly from gravel, sand or fine sediment;	30-50% of the bottom affected; sediment deposits at obstructions, constrictions & bends; moderate deposition of pools prevalent; may be moderate deposition of new gravel, sand or fine sediment on old & new bars.	>50% of the bottom affected; heavy deposits of fine material, increased bar development; score lower if pools absent due to substantial sedimentation.		
Score	20 19 18 17 16	15 14 13 12 11	10 9 8 7 6	5 4 3 2 1 0		
5) Channel Flow Status	Water reaches base of both lower banks and fills >75% of channel, minimal amount of channel substrate is exposed.	Water fills 75-50% of the available channel; or <50% of channel substrate is exposed	Water fills 50-25% of the available channel, and/or riffle substrates are mostly exposed.	Very little water in channel and mostly present as standing pools, water fills <25% of channel.		
Score	20 19 18 17 16	15 14 13 12 11	10 9 8 7 6	5 4 3 2 1 0		

Appendix D: Habitat Assessment Form (Page 2)

US EPA RBP Habitat Assessment Reference Sheet for Piedmont/Triassic Areas (modified)

US LI A KBI	Habitat Assessifier	(back)	ioi i lealiloily i lass	nc Areas (mounteu)
6) Channel	Channelization or	Some channelization	Channelization	Banks shored with
Alteration	dredging absent or	present, 10-40% of	extensive; shoring	gabion or cement;
,	minimal, <10% of reach	reach channelized or	sturctures present on	>80% of the stream
	disrupted; no obvious	disrupted; may be	both banks; 40-80% of	reach channelized &
	shoring structures; may	recovering from past	stream reach	disrupted, stream is a
	have recovered from	channelization, stream	channelized &	straight channel.
	past channelization;	is developing a normal	disrupted; stream does	Instream habitat greatly
	stream with normal	pattern.	not have a normal	altered or removed
	pattern.	pattorn.	pattern.	entirely.
Score	20 19 18 17 16	15 14 13 12 11	10 9 8 7 6	5 4 3 2 1 0
7) Frequency of	Occurrence of riffles	Occurrence of riffles	Occasional riffle or	Generally all flat water
riffles (or bends)	relatively frequent; ratio	infrequent; distances	bend; bottom contours	or shallow riffles; poor
illies (or bends)	of distance between	between riffles divided	provide some habitat;	habitat; distance
	riffles divided by stream	by stream width is	distance between riffles	between riffles divided
	width is <7:1 (generally	between 7 to 15.		stream width is a ratio
	5 to 7); variety of habitat		divided by stream width is between 15 to 25.	
	is key. In streams		is between 15 to 25.	of >25.
	where riffles are			
	continuous, placement			
	of boulders or other			
	large, natural obstruction is important.			
	obstruction is important.			
Score	20 19 18 17 16	15 14 13 12 11	10 9 8 7 6	5 4 3 2 1 0
8) Bank Stablity	Banks stable; evidence	Moderately stable;	Moderately unstable; 30-	
	of erosion or bank	infrequent, small areas	60% of bank in reach	areas; "raw" areas
	failure absent/minimal;	of erosion mostly	has areas of erosion;	frequent along straight
	little potential for future	healed over. 5-30% of	high erosion potential	sections and bends;
	problems. <5% of bank	bank in reach has areas	during floods.	obvious bank slouging;
	affected.	of erosion.		60-100% of bank has
				erosional scars.
Score (RB)	Right bank 10 9	8 7 6	5 4 3	2 1 0
Score (LB)	Left bank 10 9	8 7 6	5 4 3	2 1 0
9) Bank	>90% of the	70-90% of the	50-70% of the	<50% of the
Vegetative	streambank surfaces	streambank surfaces	streambank surfaces	streambank surfaces
Protection	covered by native	covered by native	covered by vegetation;	covered by vegetation;
	vegetation, including	vegetation, but one	disruption obvious;	disruption of
	trees, understory	class of plants is not	patches of bare soil or	streambank vegetation
	shrubs, or nonwoody	well-represented;	closely cropped	Is very high; vegetation
	macrophytes; vegetative disruption through	disruption evident but	vegetation common;	has been removed to 5
	' ~	not affecting full plant	less than one-half of the	centimeters or less in
	grazing or mowing minimal or not evident;	growth potential to any	potential plant stubble	average stubble height
	'	great extent; more than	height remaining.	
	almost all plants	one-half of the potential		
	allowed to grow	plant stubble height		
Score (PP)	naturally. Right bank 10 9	remaining.	5 4 3	2 1 0
Score (RB)		8 7 6 8 7 6	5 4 3 5 4 3	2 1 0
Score (LB) 10) Riparian	Left bank 10 9 Width of riparian zone	Width of riparian zone	Width of riparian zone	Width of riparian zone
Vegetative Zone	>40 meters; human	40-20 meters; human	20-10 meters; human	<10 meters; little or no
Width	activities (parking lots,	activities have impacted	· · · · · · · · · · · · · · · · · · ·	riparian vegetation due
VVIGUI	roadbeds, clear-cuts,	zone only minimally.	zone a great deal.	to human activities
	lawns or crops) have not		Zone a great ucai.	TO HUMAN ACTIVITIES
	impacted zone.			
Score (PP)		0 7 6	5 1 2	2 1 0
Score (RB) Score (LB)	Right bank 10 9 Left bank 10 9	8 7 6 8 7 6	5 4 3 5 4 3	2 1 0
<u> </u>	LOIL DAIN TO 3	0 1	1 5 7 5	

Appendix E: Benthic Sample Log-In Sheet

	Benthic Macroinvertebrate Sample Log-in Sheet						
	Site ID	Watershed	Date collected	Date delivered to lab	Initials	# of containers	
1							
2							
3							
4							
5							
6							
7							
8							
9							
#							
#							
#							
#							
#							
#							
#							
#							
#							
#							
#							
#							
#							
#							
#							
#							
#							
#							
#							
#							
#							
#							
#							
#							
#							
#							
#							
#							

BENTHIC MS4 SAMPLE CHAIN OF CUSTODY FORM

Frione Number: 703-324-3300				S Water Quality Lab pringfield, VA 22151		OF FAIRLY			
Date Sampled	Time Sampled AM/PM	Site	e ID	Sample Location Stream Name Sample Type			1742 VIRGINIA		
				Ben		Benthic			
Collected/				Collected/Reli	inquis	hed by:			
Print Name Signature			re		Date/Time Collecte	d	Date/Time Relinquished		
Relinquished to:									
Print Name Signatur		re Date Relinquished		l	Time Relinquished				
				·	Delivered to L	abora	tory by:		
P	rint Name			Signatu	re		Date Delivered		Time Delivered

Appendix F: Benthic Chain of Custody Form

Appendix G: Benthic Sorting Log-In Sheet

lotal Number	Other	Oligochaetes Chironomidae	Oligochaetes	Sorter(s)	# squares picked	Sort Date	Sampling Date	Site ID
1	2	961	Log-In She	Benthic Wacroinvertebrate Sorting Log-In Sneet	ic Wacroinve	Bentn	:	? 5
		1	2 2 2	10 h	0 1000000000	D > 545		

Appendix H: Benthic Macroinvertebrate Identification Form (Page 1)

SITE ID:							
	Benthic Macroinvertebrate Identification Sheet						
Taxonomist:	Taxonomist: Identification Start Date: Identification Finish Date:						
Watershed:							
QC Sample? Y N	QC Site? Y N	Sorting Date(s):					
Order	Organisms Family	Genus	#	Tally	Exc?		
Oligochaeta		- Comuc					
Chironomidae							
Hirudinea							
Isopoda							
Amphipoda							
Апрпроца							
Decapoda							
Ephemeroptera							
Ерпешегориега							
Plecoptera							
Trichoptera							
		Subtot	al:				

Appendix H: Benthic Macroinvertebrate Identification Form (Page 2)

SITE ID:							
Benthic Macroinvertebrate Identification Sheet							
Order	Organisms Family	Genus	#	Tally	Exc		
Odonata	- ummy	Jonac					
Hemiptera					-		
Lepidoptera							
Megaloptera							
Coleoptera							
Diptera							
Gastropoda							
Bivalves							
Acariformes							
Other							
					#		
		Subtotal:					
		Total from front:					
·		Grand Total:					

Fairfax County 2023 MS4 Program Plan and Annual Report

Appendix P14

Standard Operating Procedures for the MS4 In-Stream Monitoring Program

VSMP Permit Number VA0088587 9-29-2023



Department of Public Works and Environmental Services POLICIES AND PROCEDURES Memorandum No.: SWPD16-06

SUBJECT: Standard Operating Procedures for the MS4 In-Stream Monitoring Program

Effective: 07/01/2016

Revised:

Approvat

I. Purpose

Fairfax County's (renewed) 2015 Virginia Stormwater Management Program (VSMP) Municipal Separate Storm Sewer System (MS4) permit includes provisions to evaluate the condition of select streams within the county by conducting in-stream monitoring. The applicable requirement of the permit (Part I, Section C.2) states:

The permittee shall continue to implement an in-stream monitoring program to evaluate the condition of select streams within Fairfax County as follows:

- Five (5) stream sites within Fairfax County shall be selected for monitoring during the term of this permit.
- Monitoring shall be conducted once per two months between January 1st and December 31st at each monitoring location.
- Monitoring shall be performed for the following parameters:
 - \circ pH
 - o Dissolved Oxygen
 - o Temperature
 - o Total Suspended Solids
 - o Ammonia as Nitrogen
 - o Nitrate plus Nitrite Nitrogen
 - o Total Kjeldahl Nitrogen
 - o Total Nitrogen (calculated)
 - o Dissolved Phosphorus
 - o Total Phosphorus
 - o Escherichia coli
- Monitoring for the parameters listed in Part I.C.2.c) shall be in accordance with Part II.A of this state permit.
- The permittee may replace a sampling location with a new proposed location after 15 samples are collected and analyzed. Written notification of the monitoring plan revisions shall be given to the Department in writing and shall include a statistical analysis of the monitoring results, conclusions regarding the data, the proposed new monitoring location, and the reasoning for site location choice.

SPECIFIC REPORTING REQUIREMENTS:

- The annual report due October 1, 2016 shall include the list of sites to be monitored during the term of the state permit and monitoring protocols.
- Beginning with the annual report due October 1, 2017, each annual report shall include a summary of the monitoring results and analyses and an interpretation of that data with respect to long-term patterns/trends.

This In-Stream Monitoring Program Standard Operating Procedure (SOP) describes Fairfax County's site selection and sampling protocols for executing this program and provides a framework for compliance with the above MS4 permit requirements.

This document contains the following: -

- Site Selection Protocol -
- Field Protocol for In-Stream Monitoring -
- Documentation/Reporting Procedures -
- Appendices -

II. Site Selection for MS4 In-Stream Monitoring Program

Since 2007, Fairfax County has been conducting an in-stream monitoring program in partnership with the United States Geological Survey (USGS). This program was designed by USGS and Fairfax County Stormwater Planning staff to accomplish the following objectives:

- Generate long-term monitoring data to describe:
 - o Current water-quality (sediment and nutrients) and quantity conditions,
 - o Trends in water-quality and quantity,
 - Nutrient and sediment loads and yields.
- Evaluate relationships between observed conditions/trends and best management practice (BMP) implementation throughout Fairfax County.
- Transfer the understanding gained from intensively monitored watersheds to less-intensively monitored ones.

In order to utilize an existing network to support the MS4 Permit requirements, Fairfax County will supplement this study with all required parameters and adhere to the monitoring frequency as stated in the MS4 Permit. The dataset already collected will provide significant value in satisfying the permit in regard to data interpretation with respect to long-term patterns and trends. If this long-term study with USGS would cease due to some unforeseen reason, the sites chosen for MS4 monitoring would continue to be monitored by Fairfax County to ensure consistency.

A. Site Selection Protocol

For the MS4 Permit, Fairfax County has chosen the five most intensely monitored sites within the existing partnership study with USGS. The site selection was based on available watershed characterization data, the presence of a (Board of Supervisors-adopted) watershed management plan, the timetable for BMP implementation, and local knowledge of the watersheds. In general, an effort was made to limit the size of basins to 6 mi² or smaller to ensure that changes in the basins were detectable. Watershed characterization data from the Fairfax County watershed management plans along with other available datasets were used to classify and evaluate all potential monitoring basins. Ultimately, the primary factors used in the analysis and site selection process were:

- Land Use (10 land use types)
- Presence of water quality and/or quantity controls (and % area served by controls within each basin) -
- Existing Index of Biotic Integrity (IBI) scores -
- Percent impervious cover in each basin -
- Average basin slope -

• Planned stormwater BMP implementation

The goal is to ensure that the monitoring network effectively characterizes the range of watershed conditions within Fairfax County. In order to accomplish this, a cluster analysis was performed (using SPLUS) to group the basins into similar types and to select representative sampling sites from the resultant clusters. Hierarchical clustering was performed, and the complete linkage approach was used for joining clusters because little was known about the variance and sample size for each cluster. Land use was shown to be the most influential factor in the cluster analysis. Table 1 displays the name and watershed characterization for each selected site.

Table 1: Site Name and Characterization for Fairfax County In-Stream Monitoring Program.

Site Name	Watershed	Drainage Area (mi ²⁾	% Impervious
Dead Run	Dead Run	2.09	30.97
Difficult Run	Difficult Run	5.47	27.61
Flatlick Branch	Cub Run	4.26	28.60
Long Branch	Accotink	3.79	25.66
South Fork Little Difficult Run	Difficult Run	2.71	14.02

A map of the five in-stream monitoring sites, along with site-specific maps of each location, can be found in Appendix A.

III. Field Protocol for MS4 In-Stream Monitoring Program

This section provides details of the protocols to be followed during in-stream monitoring events and includes descriptions of safety procedures, sampling frequency, proper sampling equipment, and sampling protocols.

A. Health and Safety

Ensuring the health and safety of field personnel is the responsibility of every member of the staff for the project. The collective effort of all staff members in providing a healthy and safe work environment helps to minimize or eliminate the potential for accidents. In general, the following safety protocol is followed to protect the field staff:

- Perform field work in teams of at least two. -
- Bring mobile phone and first aid kit on all field site visits. -
- Exercise caution when encountering any wildlife and hazardous plants.
- Take proper precautions (e.g. seek shelter,) during electrical storms and/or when severe conditions (e.g., high wind, hail) develop. The safety of field staff overrides all other considerations.

Additional information on Health and Safety may be found in Appendix B, including information on field staff conduct, personal protective equipment, confined space entry, dangerous flora and fauna, unknown hazardous substances and wastes, bloodborne pathogens, remote areas, hand tool safety, weather-related hazards, and heat and cold stress.

B. Sampling Frequency

As specified by the permit, monitoring shall be conducted once per two months between January 1st and December 31st at each monitoring location. In order to characterize the full range of possible water quality conditions, this sampling shall be a scheduled event to be conducted in dry or wet conditions, unless otherwise noted due to severe weather. It is imperative that County staff head out into the field as early as possible in order to deliver samples to lab in within the established holding times (See Table 2).

C. Field Work Preparation

1. Equipment Checklist

Before heading out into the field, staff should assemble the following equipment:

- Field Form
- Chain of Custody
- Weatherproof Labels for Bottles
- Coolers and ice for samples
- Sharpies/Pens
- Thermometer
- Multi-Parameter Water Quality Sonde
- Nitrile Gloves
- Paper Towels
- Clipboard

2. Water Quality Sonde Calibration

Calibration of the water quality sonde must be completed prior to sample collection. Calibration procedures can be found in Appendix C and provide a step-by-step guide to ensure accuracy of the sonde. A few steps to follow prior to calibration:

- All buffers and standards should be at a similar temperature as the stream in order to ensure accurate calibrations. For winter months, this requires staff to either keep them on ice or place them in the refrigerator the night before.
- Check to make sure that the sonde has a charged battery for backup, bring 4 'C' batteries in the field.

The sonde can be calibrated either in the office or from the back of the vehicle prior to leaving for the sampling run. Calibration readings should be entered on the back of the field form (Figure 1) for the first site – the site name should then be referenced on each subsequent field form instead of re-entering the calibration values. Values for all field form sections within this SOP are included for illustrative purposes as not all fields are used for this monitoring program. Blank field forms are generated for each new sampling run as the routes are randomized in consultation with USGS.

Figure 1: Calibration Entry Multiparameter Meter Serial Number 12E100835 Make/Model YSI 6920 Calibrated at (site name) today **Turbidity Calibration** SC Calibration Std. Value Std. Value 50 250 1000 Temp 11.37 Temp 10,95 13.05 12.87 12.91 Initial Initial 0.4 98.3 250 998 50 0.0 Adjusted Adjusted 1000 100.0 Lot# DIW 82180 Lot# 1206469 1203394 1206479 **Exp Date** 6/14 Exp Date 6/13 12/13 9/13 In standard $\geq 167~\mu S/em$, calibrate if probe reads \pm 3% from expected value. In standard < 167 $\mu S/em$, calibrate if probe reads \pm 5 $\mu S/em$ from expected In standard ≥ 40 NTU, calibrate if probe reads ± 5% from expected value. In standard < 40 NTU, calibrate if probe reads ± 2 NTU from expected value, pH Calibration **DO** Calibration pH4 Temp. 11.38 BP 754 pH 7 pH 10 Theo. pH 7.05 4.00 Initial Adjusted 0.14 99.1 Temp 12.24 12.18 DO % 12.27 97.7 0.68 Initial 7.04 10.12 3.97 DO mg/L 10.85 7.05 Adjusted DO charge 10.14 3.99 Lot# Chart DO 2206313 2207301 2207 13 9 0,7 Exp Date 1/14 6/14 6/14 Changed Membrane? VES NO Value in zero D.O. sol'n: O. 20 Calibrate if probe reads ± 0.1 units from expected value Calibrate if probe reads ± 0.3 mg/L from expected value

D. Sample Collection

This section will describe the steps to be completed and the areas of the form to be filled out. Please see Appendix D for a copy of the field form.

1. Field Measurements

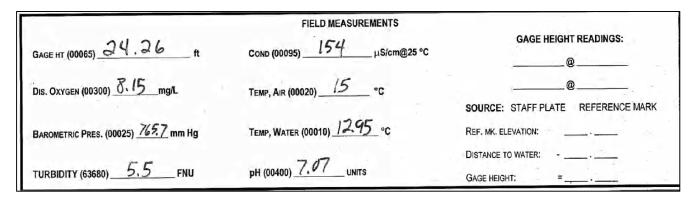
Some basic tips for using the water quality sonde in field monitoring:

- The unit should be on for about 10 minutes before readings are taken.
- Place the sonde guard on the unit to protect the probes during readings.
- Ensure the probes are fully immersed in flowing water upstream of any other collection activity.

- Allow the readings to stabilize before taking a reading, especially in winter months.
- Always write out measurements to the full precision of the instrument.

Figure 2 shows how to fill out the field measurements on the form. Gage height readings (as seen on form) are not necessary for the collection of these measurements.


Figure 2: Field Measurements



2. Sampling Information

Located just below the field measurements is a section to describe the environment being sampled. Ideally, all samples should be taken in the center of the stream along a riffle or other flowing water. This information, along with water and weather conditions should be transcribed in the sampling information section. Figure 3 is an example of how to fill out this section.

Figure 3: Sampling Information



3. Grab Samples

Three grab samples are to be collected at each site. All grab sample labels should include the following information:

- Sample Date
- Sample Time
- Sample Location
- Sample Collector

All samples should be taken in a reach with well mixed, flowing water. Be sure that grab samples are taken downstream of water quality measurements to ensure accuracy. Be aware of any disturbed sediments from sonde placement and avoid collection of this water. For nutrient samples, rinse bottle with sample water three times before filling. Sediment and E. coli bottles should not be rinsed prior to collection.

The nutrient, bacteria and sediment samples should be given the same time. *Always round the sample time to the nearest 15 minute increment - XX:00, XX:15, XX:30, XX:45.* For a regular field sample, staff must fill out both the time and the sample type on the field form. For a regular sample, the sample type is '9'. As noted on the field form, if a replicate sample is collected, staff must label both the regular and replicate '7'. The sample times should be noted 15 minutes apart, even if they are taken concurrently. Figures 4 and illustrates both examples below.

Figure 4: Regular Sample Time and Type

Sample Type: A	ax replicates 15 minut regular sample is Samp d, label the blank Sam	ole Type 9. If	f a replicate is colle	nks 5 minutes before re ected, label both regula- ole Sample Type 9.	gular samples, r and replicate 7. If
Sample Type	Time	Medium	Sample Type	Dupl, Type 99105	
Regular	1000	ws	9		
Replicate		WSQ	7	30 (split)	

Figure 5: Replicate Sample Time and Type

Time: Label Fairfax replicates 15 minutes past regular samples and blanks 5 minutes before regular samples. Sample Type: A regular sample is Sample Type 9. If a replicate is collected, label both regular and replicate 7. If a blank is collected, label the blank Sample Type 2 and the regular sample Sample Type 9.

Sample Type	Time	Medium	Sample Type	Dupl, Type 99105	
Regular	1215	ws	7		
Replicate	1270	WSQ	7	30 (split)	

All nutrient and bacteria samples should be stored in a cooler with wet ice. Sediment bottles can be stored without ice. As an additional precaution, be sure that the bottles remain upright in the cooler, as it is possible that the lids are not completely sealed.

4. Sample Drop-off

Once all sites in the sampling route have been completed, staff will immediately transport samples to the Fairfax County Environmental Monitoring Laboratory at the Noman M. Cole, Jr., Pollution Control Plant. This lab is certified under the Virginia Environmental Laboratory Accreditation Program (VELAP). The samples will then be processed according to the analyte suite listed in Table 2 within the applicable holding times.

5. Analytes

Per the permit requirements, parameters to be tested are sediment, bacteria and a suite of nutrients. These parameters will provide information about suspended material transport, the presence of pathogenic material, and deposition and mobilization of nutrients commonly used in detergents and fertilizers. The analyte suite is shown below in Table 2.

Table 2: Field and Laboratory Analytes with Method Detection and Reporting Limits for Fairfax County In-Stream Monitoring Program.

Parameter	Method Detection Limit	Reporting Limits	Method	Holding Time
рН	NA	NA	Field Measurement	Analyze at collection
Dissolved Oxygen	NA	NA	Field Measurement	Analyze at collection
Temperature	NA	NA	Field Measurement	Analyze at collection
Total Suspended Solids	0.1 mg/L	1.0 mg/L	SM 22 nd Ed 2540 D	7 Days
Ammonia as Nitrogen	0.047 mg/L	0.1 mg/L	EPA 350.1	28 Days
Nitrate plus Nitrite Nitrogen	0.026 mg/L	0.1 mg/L	EPA 353.2	28 Days
Total Kjeldahl Nitrogen	0.056 mg/L	0.2 mg/L	EPA 351.2	28 Days
Total Nitrogen	NA	NA	Calculated	NA
Dissolved Phosphorus	0.0080 mg/L	0.03 mg/L	SM 22 nd Ed. 4500 P-E	28 Days
Total Phosphorus	0.0080 mg/L	0.03 mg/L	SM 22 nd Ed. 4500 P-E	28 Days
Escherichia coli	<1 MPN/100 mL	1 MPN/100 mL	Colilert MPN	8 Hours

IV. Documentation/Reporting Procedures

A. Documentation of Field Monitoring

For sample events, a dedicated field form (Appendix D) is used to document the following information:

• Site Name

- Sample Date -
- Sample Time -
- Field crew -
- Stream Condition -
- Field Measurements -

B. Chain of Custody

Chain of custody (COC) forms, used for all samples, are a permanent record of transfer of sample custody. Custom COC forms for this project are preprinted with the site names and sample date. Field staff need only to complete the sample time during collection and indicate laboratory delivery date and time during drop-off of samples. Chain of custody should also be signed by receiving laboratory once samples are delivered. Field staff should make a copy of signed chain of custody and retain for their records.

V. In-Stream Monitoring Reports

For the In-Stream Monitoring Program, Fairfax County will produce an annual report that shall include a summary of the monitoring results and analyses for the five selected sites. Along with this information, an interpretation of the data with respect to long-term patterns and trends will be initiated and built upon with each additional year of data.

A. Monitoring Yearly Report

At the end of each MS4 reporting year (July 1 – June 30), a report on in-stream monitoring is prepared for use in the development of the County's annual MS4 report to VA DEQ. The yearly report includes the following:

- The list of locations where in-stream monitoring was conducted
- Sample date for each collection
- A compilation of analytical results for each site

Year 2 through Year 5 reports will include comparisons to prior years monitoring efforts and results. The Year 5 report will also include an overall summary of the five years of monitoring with respect to any developing patterns or trends discerned in the data.

VI. Administrator of the SOP

This SOP document is administered by the Stream Monitoring Section within the Stormwater Planning Division. For more information about this document, please call the Stormwater Planning Division at (703) 324-5500.

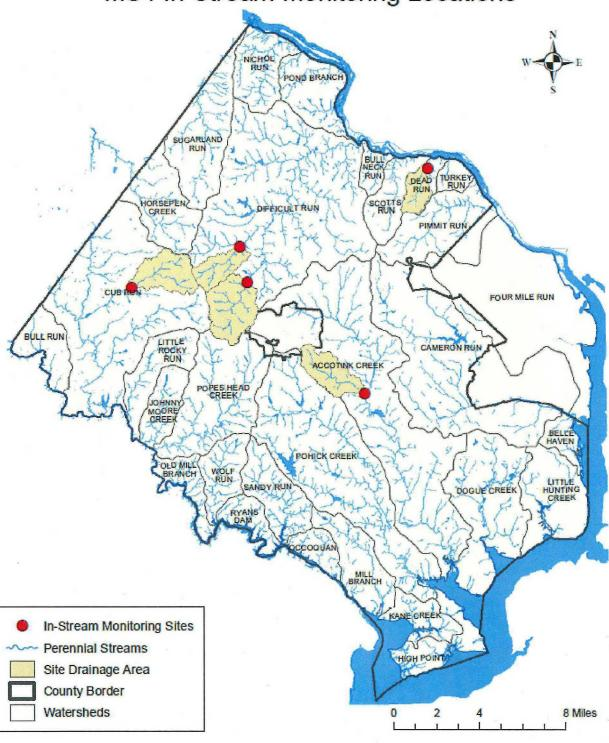
VII. Appendices

- A. Fairfax County MS4 In-Stream Monitoring Locations
- B. Health and Safety Guidance for In-Stream Monitoring Field Work
- C. Calibration Procedures for Water Quality Field Instruments
- **D. In-Stream Monitoring Field Form**

.....

Appendix A: Fairfax County MS4 In-Stream Monitoring Locations





DPWES POLICIES AND PROCEDURES



Dead Run USGS Sites Tax Map 21-2

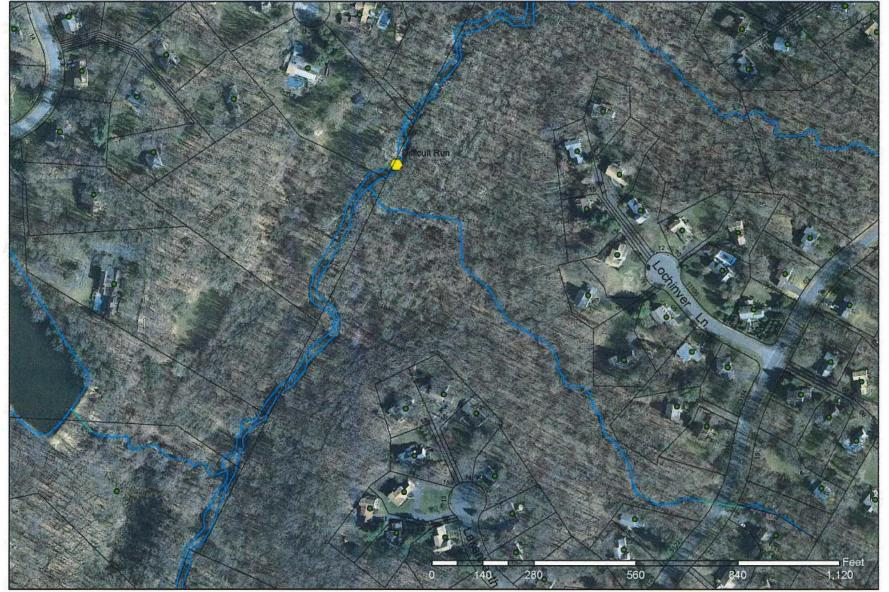






Difficult Run USGS Sites Tax Map 47-1





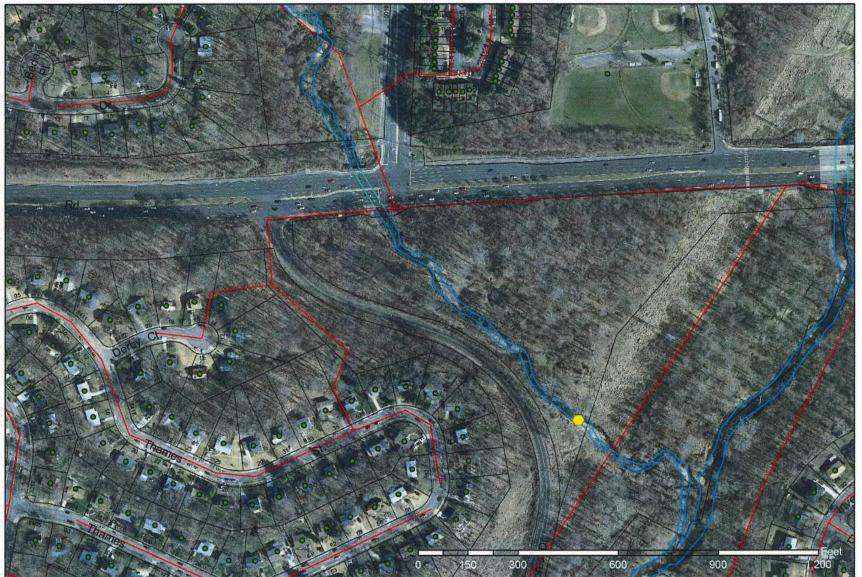
Tax Map 44-2





Long Branch (Accotink Creek) USGS Site Tax Map 70-3







N. & S. Fork Little Difficult Run USGS Sites Tax Map 36-2





Appendix B: Health and Safety Guidance for In-Stream Monitoring Field Work

General

Health and safety responsibility and accountability involves every employee. The collective effort of all employees in providing a healthy and safe work environment will minimize or eliminate the potential for accidents. In general, field sampling will require the following safety protocol to protect the field staff:

- 1. Perform field work in teams of at least two.
- 2. Bring cell phone and first aid kit on all field site visits.
- 3. Exercise caution when encountering any wildlife and hazardous plants. In addition, many outfalls are located in remote areas that may be near gathering places for homeless or transient individuals. Do not enter a potentially hostile area.
- 4. Take proper precautions (e.g. seek shelter) during electrical storms and/or when severe conditions (e.g., high wind, hail) develop. The safety of field staff overrides all other considerations.
- 5. Storm sewers contain a variety of water-borne bacteria and other harmful chemicals. Wash hands or use anti-bacterial wipes or hand gels liberally, especially prior to lunch breaks, etc.

Conduct

All field staff are expected to:

- Understand and comply with health and safety policies. Each employee is not only responsible and accountable for his/her own actions, but for those others around him/her.
- All employees shall show professional courtesy to fellow employees, clients, subcontractors, regulators, and visitors.
- Understand and follow good health and safety practices.
- Horseplay, practical joking, inattention to work or other inappropriate accident- causing behavior will not be tolerated.
- Smoking, eating, drinking and chewing shall be conducted only in designated areas.
- Use of alcohol or controlled substances is prohibited.
- While traveling to and from the job site, employees shall: obey all federal, state and local regulations regarding seat belt use, all traffic laws, and any other laws regarding proper conduct in public areas.

Personal protective equipment (PPE)

Engineering and administrative controls will be used as the primary means of exposure control, as required by OSHA standards. However, PPE may also be necessary to further minimize potential employee exposure. All employees shall dress appropriately for the tasks to be performed. Specialized health and safety equipment, including personal protective equipment, monitoring equipment, and other devices designed to protect the employee shall be issued to the employee on an as-needed basis.

Employees performing field activities and certain laboratory functions have the potential of coming in contact with hazardous materials. Many of these hazardous materials can cause significant injury or illness through acute or chronic exposures. For field work (including industrial operations), all field employees are required to wear the following basic PPE:

- Appropriate work clothing
- ANSI-approved steel-toed, steel-shank boots
- ANSI-approved safety glasses
- ANSI-approved hard hat (when overhead hazards exist)
- Hearing Protection (when appropriate)
- Rain Gear (when appropriate)

Confined space entry program

A confined space is any location not intended for human occupation, has limited or no ventilation, has the potential for containing dangerous or lethal atmospheres, and has limited ingress/egress. OSHA has addressed confined space entry requirements and procedures in 29 CFR 1910.146 (Permit Required Confined Spaces) and 1926.651 (Excavations). Confined space entry, if necessary, will be performed in accordance with OSHA confined space entry procedures, industry-standard practices, and will be performed by confined space trained personnel.

The Team Leader will provide ongoing, real time ambient air monitoring of the locations to be sampled to determine the need for personal protection. Entry of the sampling personnel will be allowed if the following criteria are met:

- Oxygen level greater than 19.5%. Atmospheres with oxygen concentrations less than 19.5% are considered oxygen deficient and must be treated as Immediately Dangerous to Life and Health (IDLH) atmospheres.
- Lower explosive limit (LEL) reading is less than 3%

Dangerous flora and fauna

During the course of field activities, employees may come in contact with a wide range of dangerous or toxic animals and plants. Dangerous animals may include: black widow and brown recluse spiders; fire ants; mosquitoes and biting flies; bees, wasps and hornets; ticks and chiggers; microbial organisms (e.g., found in water, soil, and air and on carrier/host organisms); rabid mammals; and poisonous snakes. Dangerous plants may include: thorny plants; poison ivy, oak, and sumac; and molds, mildews, and fungi (which may cause allergic reactions). Contact with these organisms can cause effects from simple discomfort (such as from thorny bush scratches) to severe allergic reactions and possibly death. If interactions do occur, take appropriate actions related to specific interaction and individual response to interaction.

Unknown hazardous substances and wastes

The nature of environmental consulting often times requires the investigation of hazardous substances or wastes whose identity is not known. Because of the serious personal and environmental consequences of unintentional release of chemicals, very specific health and safety procedures must be implemented to monitor ambient conditions, mitigate releases to the environment, and protect workers from exposure. Most of these procedures dovetail with site investigation, sampling, and remediation techniques outlined by EPA policy and should be included in the project comprehensive work plan.

Bloodborne pathogens

Exposure to bloodborne pathogens (BBP) is possible in the case of certain emergency situations. Personnel may be exposed to body fluids such as blood, saliva, vomit, mucus or others. These fluids could contain pathogens that have the potential for causing disease in humans. Should personnel be required to administer lifesaving procedures, such as CPR, the following procedures will be followed to minimize the potential for exposure:

- 1. Wear disposable gloves when hand contact with blood, mucus membranes, non-intact skin or other potentially infectious materials could be involved;
- 2. Use disposable mouthpieces, pocket masks or other ventilation devices for administering artificial ventilation;
- 3. Wash hands with soap and water after administering first aid;
- 4. In the case of eye contact, flush eyes using an eye wash for at least 15 minutes;
- 5. Remove garments contacted by blood or other body fluids as soon as possible;
- 6. Do not eat, drink, smoke or handle contact lenses in areas with possible BBP exposure; and
- 7. Persons cleaning up an accident scene should not pick up broken glass or other sharp objects by hand. All clothes and other items at the first aid scene should be safely secured prior to leaving.

Employees who may have been exposed to BBPs should report the incident at once.

Remote areas

The sampling team may be located in areas not readily accessible by vehicle. Radio communication will be maintained from the sampling team to a base station in the event of an emergency.

Heavy lifting

It may be necessary to carry sampling equipment (e.g., coolers, sampling containers, and equipment) during the course of the field activities. Care must be taken to avoid injury while carrying equipment to the sampling locations.

Hand tools

Some of the field activities and sampling procedures may require the use of hand tools with sharp edges including machetes, scissors, clippers, knives, and razor blades. Care must be taken during their use to prevent injuries from cuts.

Weather related hazards

Weather-related hazards include the potential for heat or cold stress, electrical storms, treacherous weather-related working conditions, high winds, and limited visibility. These hazards correlate with the season in which site activities occur. In the event of adverse weather conditions, the Field Team Leader will determine if work can continue without endangering the health and safety of site personnel.

Heat stress

Heat stress is a significant potential hazard during the warmer months. Heat stress manifests itself as one of three conditions: heat cramps, heat exhaustion, or heat stroke. Heat cramps are brought about by a

prolonged exposure to heat. As an individual sweats, water and salts are lost by the body, triggering painful muscle cramps. The signs and symptoms of heat cramps include:

- Severe muscle cramps, usually in the legs and abdomen;
- Exhaustion, often to the point of collapse; and
- Dizziness or periods of faintness.

First aid treatment includes shade, rest, and fluid replacement. The individual will drink electrolyte-replacement fluids (e.g., Gatorade, Squencher, 10-K), which will be made available to field personnel. If the individual has not recovered within ½ hour, then he/she will be transported to the hospital for medical attention.

Heat exhaustion usually occurs in a healthy individual who has been exposed to excessive heat while working or exercising. Blood collects near the skin in an effort to rid the body of excess heat. The signs and symptoms of heat exhaustion include:

- Rapid and shallow breathing;
- Weak pulse;
- Cold and clammy skin, with heavy perspiration;
- Skin appears pale;
- Fatigue, weakness, and/or dizziness; and
- Elevated body temperature.

First aid treatment includes cooling the victim, elevating the feet, and replacing fluids. If the individual has not recovered within ½ hour, he/she will be transported to the hospital for medical attention.

Heat stroke occurs when an individual is exposed to excessive heat, and their body systems become overwhelmed by heat and begin to stop functioning. This condition is a medical emergency, requiring the immediate cooling of the victim and transport to the hospital immediately. The signs and symptoms of heat stroke include:

- Victim has stopped sweating;
- Dry, hot, red skin;
- Body temperature approaching or above 105° F;
- Dilated (large) pupils; and
- Loss of consciousness; victim may lapse into a coma.

Local weather conditions may produce an environment which will require restricted work schedules in order to protect employees. The Field Team Leader will observe workers for any potential symptoms of heat stress. Adaptation of work schedules and training in recognition of heat stress conditions will help prevent heat-related illnesses from occurring.

Cold stress

Cold stress is a danger at low temperatures and when the wind chill factor is low. Cold stress is generally described as a local cooling (frost nip, frost bite, and freezing) or a general cooling (hypothermia). Personnel working outdoors in temperatures at or below freezing may be subject to local cooling. Areas of

the body that have a high surface area-to-volume ratio, such as fingers, toes, and ears, are the most susceptible. The three categories of local cooling include:

- Frost nip characterized by a blanching or whitening of the skin;
- Frost bite skin has a waxy or white appearance and is firm to the touch, but the tissue beneath is resilient; and
- Freezing skin tissue is cold, pale, and solid.

Frost nip and frost bite first aid includes covering the affected area with warmth and retreating to a warm area. Frozen tissue is a medical emergency, and the victim will be transported to the hospital immediately.

General cooling (hypothermia) occurs when exposure to cold reduces body temperature. With prolonged exposure, the body becomes unable to maintain its proper internal temperature. Without treatment, hypothermia will lead to stupor, collapse, and death. The signs and symptoms of mild hypothermia include:

- Shivering; -
- Numbness; and -
- Drowsiness. -

First aid for mild hypothermia includes using heat to raise the individual's body temperature. Heat may be applied to the victim in the form of heat packs, hot water bottles, and blankets.

The signs and symptoms of severe hypothermia include:

- Unconsciousness; -
- Slowed respiration or respiratory arrest; -
- Slowed pulse or cardiac arrest; -
- Irrational or stuporous state; and -
- Muscular rigidity. -

First aid for severe hypothermia includes handling the victim very gently; rough handling may set off an irregular heartbeat. Do not attempt to re-warm the severely hypothermic victim; re-warming may cause the development of an irregular heartbeat. Severe hypothermia is a medical emergency, and the victim will be transported to the hospital immediately.

Prevention of cold stress is a function of whole body protection. Adequate insulated clothing will be worn when the air temperature drops below 50 °F. Reduced work periods may be necessary in extreme conditions to allow adequate periods in a warm area.

Appendix C: Calibration Procedures for Water Quality Field Instruments

The following is the typical order in which field staff should calibrate a sonde in preparation for a day of water quality sampling. The order in which individual probes are calibrated is not important, but we recommend calibrating the SC probe before the pH probe – pH standards have a very high specific conductance (an order of magnitude higher than SC standard), and any standard accidentally left in the calibration cup could throw off the SC calibration.

Try to keep your standards within 5 °C of expected stream temperatures to ensure accurate calibrations. This may require putting the standards in the vehicle the day before calibrating to cool them overnight or placing the standards in a refrigerator overnight. Do not allow standards to freeze. It is recommended to bring standards into the field in order to recalibrate the field meter should some issue arise while away from the office.

Dissolved Oxygen

Make sure the instrument is turned on and the sonde is running. To calibrate DO% in water saturated air, pour a small amount of water (1/8 inch) in the plastic storage cup. Make sure there are no water droplets on the DO membrane or temperature sensor. Then install the storage sleeve over the sensor. Screw it on to the cable and then disengage one or two threads to ensure atmospheric venting. Wait approximately 5-15 minutes to allow the chamber to equilibrate and become completely saturated.

Go through the calibration steps from the main menu screen. **Be sure to calibrate only to one point at 100% saturation.** Return to the sonde run screen.

Specific Conductivity

Remove the black cap from the cal cup and pour a small amount of $1000~\mu\text{S/cm}$ standard onto the SC probe (the probe with 2 open holes and the metal thermistor protruding from the plastic probe body). Cap the cup and shake vigorously to cover all interior surfaces with standard. Discard this standard and repeat twice more (a "triple rinse"). Then, pour in enough standard to submerge the SC probe and replace the black cap. Record this SC value along with the standard temperature, standard lot number, and standard expiration date. (Also record the lot numbers and expiration dates of the other SC standards used). If the reading is $\pm 3\%$ from the expected value, the probe needs to be calibrated. It is recommended to calibrate if the sonde is reading $\pm 1.5\%$ from the expected value. **The specific conductivity probe is only ever calibrated to 1000~\mu\text{S/cm}**, and any readings in other standards are just to confirm that the calibration was a valid calibration. Record the temperature and SC after the probe is calibrated. Return to the sonde run screen.

Triple rinse in 250 μ S/cm standard, then record the reading in the same standard. Repeat for 50 μ S/cm standard. The reading in 250 μ S/cm standard should be within 3%, and the reading in 50 μ S/cm should be within 5 μ S/cm.

If either of these is off, go back and calibrate in $1000~\mu\text{S/cm}$ standard (if not already done) and repeat the checks in 250 and 50 $\mu\text{S/cm}$ standard. If the values continue to be off, try to troubleshoot the probe – clean the probe ports with an SC probe brush, rinse with DIW before using the SC standard, or open fresh bottles of standard

In winter months, follow all of this up with a check reading in 10,000 μ S/cm standard to make sure the SC probe is operating well in the high SC range.

pН

Triple rinse with pH 7 standard and record the standard temperature as well as a reading from the pH probe. Take this opportunity to write down hypothetical pH values for the 7, 10, and 4 pH standards, all lot numbers, and all expiration dates of the standards. You may need to let the pH probe equilibrate for a few minutes if the standards are cold before recording the first reading. It is recommended that the pH probe is calibrated every time it is used, and the manufacturer recommends that the probe be calibrated if it gives readings \pm 0.2 units from the hypothetical pH value.

To calibrate, follow the steps for a three point pH calibration from the main menu. Triple rinse with each standard before actually calibrating, and enter the hypothetical pH values as the values to which the probe should be calibrated. **Always start by calibrating to pH 7**, then calibrate to pH 10 and pH 4 (the order of these two standards is not important). Be sure to record the reading after the probe is actually calibrated. Once fully calibrated, return to the sonde run screen.

Your water quality field instrument is ready for use in the field.

Appendix D: Field Form for In-Stream Monitoring

STATION NO: 016	15704	SAMPLI	E DATE: 9/21/2012	PURPOSE OF S	SITE VISIT (50280) _1	001
STATION NAME : D	Micuit Run Above For	Lake Nr Fairla	c, VA ME	EAN SAMPLE TIME (CL	Control of the Contro	The second secon
PROJECT NO.: GO	13LM009RO3500	PROJECT	NAME: FAIRFAX I		100	EVENT 9 HYDRO COND 9
SAMPLING TEAM:	JKMcCulla, JDJastrar	n		TEAM LEAD SIG	SNATURE COM	4-16 DATE 09,22,2012
				Stratistically arranged was		
samples. Sample Type: A	regular sample is	Sample Typ	e 9. If a replicate	and blanks 5 minute is collected, label to 2 and the regular sar	ooth regular and	Analysis Source5_ Collecting Agency <u>USGSVAWC</u>
Sample Type	Time	Medium	Sample Type	Dupl. Type 99105		
Regular	1045	ws	90	and the second		SAMPLES COLLECTED
Replicate		wsQ	7	30 (split)		SUSP. SED. X NUTRIENTS X
Lab Split		WSQ	7	200 (lab-split)		OTHER:
Blank		OAQ	2			
Reference		OAQ	6			
Other		2500/-00				
BAROWETRIC PRES.	0) 8 12 6 mg/L (00025) 756 mm	279 2 01		010) 19.5 °C	7-71	URCE: STAFF PLATE HER: (REASON:)
				PLING INFORMATION		
Sampler Type (Sampler ID	GRAB		N.A. A.C.	
Stream Width:	Material: <u>PLASTIC</u> T ft mi Left Bank			de Material: PLASTIC T in Depth: It lice		Nozzle Size: 3/16" 1/4" 5/16" ve. lce Thickness in.
Sampling Points:	CENTROID SAMPLE		VE EQUIDISTANT ST.		outer to A	TC- 4CC 110L0000000
	WADING BRIDGE U			APPROXIMATION OF THE PERSON OF	(above) below at ga	ge
Sampling Site: FOO	REFLE OPEN CHA	MIEL BANDED I	SACKWATER BOTTOM	BEDROCK ROCK DOB	ELE GRAVEL SAND S	оксиете отнен
Stream Color: 690/	WI GREEN BLUE GR	AY CLEAR OTH	ERSt	ream Mixing Well MIX	ED STRATIFIED POOR	LY-MIKED UNKNOWN OTHER
Weather: SKY CLEA	PARILY CLOUDY CL	OUDY PRECIP-	LIGHT MEDIUM HEAV	Y SNOW RAIN MET W	VIND CALM LIGHT BREE	EZE GUSTY WINDY EST, WIND SPEED
		-		USING FALLING PEAK		
Sampling Method (6	2398) EWI [10] GR	AB [70] SING	LE VERTICAL [30]	MULT VERTICAL [40]		
OMPILED BY:			CHECKED BY	1		DATE:

Fairfax County 2023 MS4 Program Plan and Annual Report

Appendix P15

Floatables Monitoring Standard Operating Procedures



Department of Public Works and Environmental Services POLICIES AND PROCEDURES Memorandum No.: SWPD17-01

SUBJECT: Standard Operating Procedures for the MS4 Floatables Monitoring Program

Effective: 3/30/2017 Revised: 11/14/2019 Approval:

Clean Fairfax Council Approval:

I. Purpose

Under the MS4 permit, Fairfax County is required to develop and implement a floatables monitoring program to determine the loading of floatables from the MS4 to streams within Fairfax County. This SOP describes Fairfax County's program for floatables monitoring.

Fairfax County's (renewed) 2015 Virginia Stormwater Management Program (VSMP) Municipal Separate Storm Sewer System (MS4) permit includes the following provisions for floatables monitoring (Part I, Section C.3):

No later than 24 months after the effective date of the permit, the permittee shall develop and implement a floatables monitoring program. The intent of the monitoring program is to determine the loading of floatables from the MS4 to streams within Fairfax County. The permittee will implement the floatables monitoring program as follows:

- a. Monitoring shall be conducted at five (5) monitoring sites located at MS4 outfalls and/or streams receiving discharges from the MS4.
- b. Monitoring shall be conducted once per quarter after program implementation.
- c. The monitoring program shall include the count of floatables visually observed and length or area of sites assessed.

SPECIFIC REPORTING REQUIREMENTS:

- The annual report due October 1, 2016 shall include an update on the development of the floatables monitoring program.
- The annual report due October 1, 2017 shall include the monitoring protocols for the floatables monitoring program.
- Beginning with the annual report due October 1, 2018, each following annual report shall
 include a list of sites monitored, a summary of the monitoring protocols used, and a
 summary of the monitoring results and analyses.

This Floatables Monitoring Program Standard Operating Procedure (SOP) describes Fairfax County's site selection, field reconnaissance, and floatables monitoring protocols for evaluating the loading of floatables from the County's MS4 and provides a framework for full compliance with the above MS4 permit requirements. This SOP may be modified over time as additional data are gathered or as the needs of Fairfax County's program change.

This document contains the following sections:

- Project Management
- Site Selection and Priority Determination
- Field Protocol for Floatables Monitoring
- Data Management and Reporting
- · Public Education and Outreach

II. Project Management

The MS4 Program Coordination Section (MPCS) of the Stormwater Planning Division (SWPD) of the Department of Public Works and Environmental Services (DPWES) has partnered with the Clean Fairfax Council, Inc. (CFC) to conduct the floatables monitoring required by the MS4 permit and to develop a litter prevention public education and outreach plan. All major project decisions are made jointly by CFC and the MPCS, and CFC is responsible for conducting field work, data entry, ensuring data quality, and preparing reports. The site selection procedure is detailed below.

Floatables monitoring is used to assess the effectiveness of the County's litter prevention program by documenting trends in trash discharged from the MS4. More specifically, the project will determine the floatables loading rates at monitoring locations selected to be representative of the County's MS4 service area.

III. Site Selection and Priority Determination

a. Criteria for Identifying Candidate Sites

The intent of the floatables monitoring program is to determine the loading of floatables from the MS4 to streams within Fairfax County. The County used the data listed in Table 1 to target appropriate sites for floatables monitoring. The way these data sources were used to identify suitable areas for floatables monitoring during the desktop GIS analysis is described below.

Table 1: GIS layers used to select floatable sites for monitoring

GIS Layer	Dataset Name
MS4 service area	FairfaxCounty_MS4ServiceArea_2016
Land use	IPLS.IPLS_GENER_EXIST_LAND_USE
Fairfax hydrography layer	GISMGR.HYDRO_EDGES
Easements	STWMGR.EASEMENTS_POLYGONS

Floatable monitoring activities are focused on those areas that are regulated under the County's VSMP MS4 discharge permit. The County's MS4 service area consists of those drainage areas that discharge to an MS4 outfall that is owned or operated by Fairfax County. An MS4 outfall is defined as a point of discharge from a man-made channel or conveyance to surface waters of the State.

One key factor in selecting candidate areas for monitoring is land use, as represented by the County's land use codes for parcels. Additional factors to be considered when determining representative monitoring locations are geographic location within the county, and the contributing drainage area (size).

1. Land Cover

Detailed land uses categories are organized into generalized index values according to the predominant activities occurring on the parcel that consist of agricultural, commercial, industrial, institutional, recreational, open land, low density residential (LDR), medium density residential (MDR), and high density residential (HDR). Appendix A contains a list of all of the detailed land use categories in the county and

their corresponding generalized values (or types). The distribution of land use types in the County's MS4 service area is presented in Table 2.

Table 2: Distribution of Land Use Types in the County's MS4 Service Area

Rank	Land Use Type	Acres	Percentage (%)
1	Low Density Residential	39,122.1	56.4
2	Open Land	10,203.1	14.7
3	Commercial	4,517.3	6.5
4	Institutional	4,272.4	6.2
5	Medium Density Residential	3,244.6	4.7
6	High Density Residential	2,779.3	4.0
7	Recreational	2,687.4	3.9
8	Industrial	1,459.3	2.1
9	Utilities	580.2	0.8
10	Public	428.2	0.6
11	Agricultural	20.0	0.03
	Total	69,313.8	100.0

The top six land uses (low density residential (LDR), open land, commercial, institutional, medium density residential (MDR), and high density residential (HDR)) comprise the majority (92.5%) of the County's MS4 service area. Because there is no target audience for litter prevention messaging in open land areas, and they are not likely to be a significant source of litter, this land use type is not included in the land uses targeted for site selection. As a result, the five land use types initially recommended for candidate monitoring locations are HDR, MDR, LDR, institutional, and commercial.

2. Contributing Area

In addition to characterizing land use, monitoring locations should be selected to be representative of the service area in other aspects, such as the contributing drainage area. Initial monitoring locations, selected to characterize land cover classes, ranged in size from 11.1 to 28.7 acres (average = 18.7). However, an examination of the distribution of sizes for the entire population of individual service areas (figure 1.) shows that 71% of MS4 outfalls drain less than 10 acres of land. Monitoring locations should be selected to ensure that loading rates from these smaller drainage areas are adequately represented and analysis should clearly specify what population of the MS4 service area a location is intended to characterize.

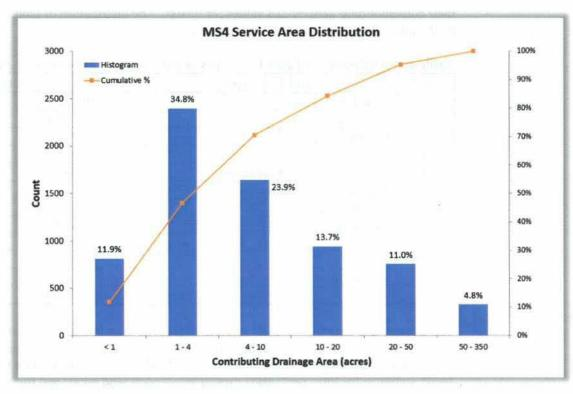


Figure 1. MS4 Service Area Size Distribution

3. Identification of Stream Segments

The County's hydrography layer is used to identify stream segments that receive stormwater discharges from MS4 service areas and are of sufficient length for sampling.

4. Easements

Maintenance and repair easements are required to allow the County to legally access portions of the storm drain network on private property for the purpose of conducting monitoring. The presence of easements is therefore another key factor in selecting candidate areas for monitoring.

b. Site Selection Protocols

The goal of the floatables monitoring program is to characterize the loading rate of floatables from the County's MS4. The most prevalent land uses in the MS4 service area were identified and prioritized for site selection as described in the previous section. This approach allows the floatables data collected at each site to be used to help target litter prevention outreach to each drainage area, and to detect any changes in the floatables loading from each area following targeted outreach efforts.

Level 1: Desktop Analysis

<u>Step 1:</u> Overlay the County MS4 service area and land use layers to determine the proportions of each land use type for individual service areas.

Step 2: Identify the predominant land use for the contributing drainage area of each MS4 outfall.

<u>Step 3:</u> Select monitoring location segments that are minimally impacted by other outfalls and tributaries with upstream floatable sources.

<u>Step 4:</u> Identify the watershed and supervisor district where sites are located to ensure sites are distributed across the County and therefore more likely to be representative of the floatables loads from each land use type.

Step 5: Identify any nearby community groups that may help conduct stream cleanups, if needed.

<u>Step 6:</u> Coordinate with internal stakeholders to ensure that candidate sites are not scheduled for outfall repair, stream restoration activities, or trash collection device installation.

Level 2: Field Reconnaissance

<u>Step 7:</u> Candidate sites from the site selection protocol are visited to assess suitability for monitoring, accessibility, safety, cooperative residents, and presence of a flowing stream.

- 1. Confirm that the MS4 outfall discharges to a flowing stream, preferably headwaters.
- Evaluate site accessibility, landowner permission, and safety of the area for the purpose of conducting stream cleanups. If access to the outfall is impeded by dangerous terrain or fences, then choose another site.
- Confirm that the source of floatables observed is from the MS4 (not illegal dumping or direct discharges from overland sources).
- 4. Confirm (if possible) that the monitoring data is representative of the location and that the monitoring is providing useful information.

c. Adaptive Management

As specified in the MS4 permit, the floatables monitoring program will evaluate effectiveness of the program on an annual basis to ensure that program goals are being met by program standard operating procedures. If annual monitoring indicates that site locations are not providing representative data needed to estimate floatable loading rates, staff will address the issue, update the procedures, and document the rationale and corrective measure in the MS4 Annual Report or Program Plan.

d. Site Characterization for Floatables Loading Analysis

For each monitoring site, the following information is used to characterize the location in the GIS data layer:

- 1. Outfall Stormnet ID
- Predominant Land Use Type
- 3. MS4 contributing drainage area in acres
- 4. Percentage of each land use type
- Location description (address or street intersection)
- 6. Magisterial District
- 7. Watershed
- 8. Receiving waterbody stream name
- 9. Community Association (for targeted outreach, support with clean ups)

IV. Field Protocol for Floatables Monitoring

This section provides details of the protocols to be followed during floatables monitoring deployments and includes descriptions of sampling equipment, sampling frequency, and antecedent condition requirements.

a. Health and Safety

Ensuring the health and safety of field personnel is the responsibility of every member of the staff for the project. The collective effort of all staff members in providing a healthy and safe work environment helps to minimize or eliminate the potential for accidents. Safety protocols designed to protect the field staff are outlined in Appendix B of this document.

- STW are to sign out on the board near the administration staff.
- Attempt to perform field work in teams of at least two. If field work must be completed
 by one person, ensure that the itinerary is shared with staff and confirm check-in on
 return to the office by phone or in-person.
- Wear hi-visibility vest.
- Bring mobile phone and first aid kit on all field site visits.
- Exercise caution when encountering any wildlife and hazardous plants. In addition, many outfalls are located in remote areas that may be near gathering places for homeless or transient individuals. Do not enter a potentially hostile area.
- Do not conduct sampling during electrical storms and/or when severe conditions (e.g., high wind, hail) develop. The safety of field staff overrides all other considerations.
- Storm sewers contain a variety of water-borne bacteria and other harmful chemicals.
 Wash hands or use anti-bacterial wipes or hand gels liberally, especially prior to lunch breaks, etc.

Additional information on Health and Safety may be found in Appendix B, including information on field staff conduct, personal protective equipment, dangerous flora and fauna, unknown hazardous substances and wastes, blood borne pathogens, remote areas, hand tool safety, weather-related hazards, and heat and cold stress.

b. Sampling Methods

Monitoring at all five sites is conducted exclusively by SWPD and/or CFC staff. Staff performing monitoring for the first time will be trained in the implementation of this protocol.

1. Site Establishment

At each of the five monitoring sites, staff measure and mark off 100 linear feet of the stream receiving discharge from the MS4. Staff place additional flags at the midpoint (50 feet) of the monitoring area, as well as determine and mark off the bank full width at each site. Staff photograph markings for inclusion in program documentation and to ensure consistency of the monitored area at each site. On monitoring events, all trash is enumerated within the marked area; which consists of the bank full width along the 100-foot stream segment.

2. Site Visits and Monitoring

Field staff use the MS4 Floatables Monitoring data sheets to tally and summarize counts of trash within the sampling area marked at each site. The datasheets consist of:

- Cover sheet with detailed site identification and a floatable count summary of individual tally sheets on the reverse side, and
- 2. Tally sheet(s) with floatable subcategory type definitions on the reverse side.

The MS4 Floatables Monitoring data sheets were created through coordination with the MPCS and CFC. Where possible, efforts were made to be consistent with the Metropolitan Washington Council of Governments' Anacostia Watershed Trash Survey form. The tally sheet is organized by five major categories:

- 1. Food and beverage,
- 2. Household items,
- 3. Recreation equipment and advertising,
- 4. Hazardous materials, and
- 5. Other trash items.

Each of the major categories contains a series of more detailed subcategory options that are included on the tally sheets. The cover sheet and tally sheet are included in Appendix C.

For each monitoring event, the following occurs:

- 1. The designated crew chief fills out the cover sheet for the monitoring event.
- The crew chief determines the number of data recorders needed to enumerate the floatables for the monitoring event and distributes data sheets to the recorders.
- When a site is subdivided into more than one monitoring area, the crew chief assigns data recorders to clearly delineated sections for each subarea.
- Data recorders fill out each item in the header section of the datasheet; no items are
 to be left blank. Slashes, zeros or "N/A" are used for any item as needed, to confirm
 that there has not been an omission.
- Data recorders tally the types (subcategories) of floatables observed in the monitoring area on the datasheet in pencil. In order to ensure legibility, mistakes are crossed out instead of erased.
- Data recorders review the subcategory definitions on the reverse side of the form if there are any questions about the appropriate category for an item.
- 7. After counting all of the floatables in the monitoring area, data recorders reconvene and identify the total number of data sheets that have been used. Each sheet is then numbered individually, starting with the cover sheet, and including the total number of sheets that have been used.

- 8. On the tally sheet(s), data recorders count all tally marks and summarize the total numbers for each detailed subcategory of trash in the total column.
- Data recorders exchange tally sheets and perform independent reviews of each
 other's datasheet(s) for completeness, and to check the calculation of totals by
 subcategory and category. The reviewer initials the "Reviewed by" section to
 document that the review is complete.
- 10. On the 'Floatable Count Summary' (rear of the cover sheet), the crew chief summarizes the totals for each subcategory of trash from each datasheet to determine the overall total. This summary includes the arithmetic used to determine overall totals.
- The following digital photographs are taken on each monitoring event and numbered on the cover sheet.
 - a. Photo of cover sheet to identify site and subsequent photos
 - b. Photo of the MS4 outfall
 - Photo of the survey area from the downstream end facing upstream.
 - d. Photo of the survey area from the outfall looking downstream.
 - e. Additional photos of any notable observations
- 12. The file names of the digital photos are recorded on the cover sheet in the photo documentation section.
- 13. The crew chief confirms that tally sheets have been reviewed, and reviews the Floatable Count Summary and Cover sheets for completeness and accurate arithmetic.
- 14. After the site visit, the crew chief scans the completed and reviewed datasheet(s) and saves them on the MS4 SharePoint site using the conventions described in Section V.b (Field Sheet Retention and Storage).

Steps 12 through 14 are conducted when the team returns to the office.

c. Sampling Frequency

The County's permit specifies sampling must take place four times per year at five sites. Under this protocol, sampling is performed once per quarter during a yearly monitoring period at each floatables monitoring site.

The program is designed to monitor immediately downstream from five outfalls on a quarterly basis. Cleanup events are conducted after each monitoring event. Additional outreach and cleanup events are planned to engage local communities and provide education and outreach to target audiences in the monitored sewershed. The Floatable Monitoring Cover sheet includes a section to record the date of the last clean up event, since these events can impact the amount of floatables observed.

d. Rainfall Criteria

Sampling shall not take place if it has rained 0.2 inches or more in the 48 hours preceding the sampling event. This is intended to ensure staff safety and to minimize the possibility of turbid conditions in receiving waters that could interfere with the sampling crew's ability to detect trash items. The Floatable Monitoring Cover sheet includes a section to record the total amount of precipitation within the 48 hours preceding the monitoring event to confirm

adherence to this requirement. Rainfall data is obtained from the National Weather Service weather station at Washington/Dulles International Airport.

V. Data Management and Quality Control

Quality control is designed to ensure a high level of quality for the data collected through the floatables monitoring protocol. This includes the actions necessary to verify and control the quality of the data collected, with an overall goal of producing dependable data. The following elements of the floatables monitoring protocol are implemented in order to ensure data quality:

a. Reliability and Consistency of Recording

In an effort to minimize discrepancies in the recorded data that may stem from interpersonal variability of the field staff, data recorders periodically conduct duplicate surveys of a monitoring area. Staff then compare results and discuss any differences in counts due to differences in the categorization of floatables or other ways that counts were recorded. Staff review the subcategories of floatables (and their descriptions) and repeat these duplicate surveys until consistent results are achieved. Staff clearly identify the datasheets from these exercises as QA/QC, retain them, and file them appropriately.

The process described in Section IV.b.2 provides details on the multiple reviews that are intended to minimize the recording of illegible writing, arithmetic errors, and other oversights. The section also includes procedures intended to minimize the possibility of lost or missing datasheets and misinterpretation of blank values.

b. Field Sheet Retention and Storage

The following processes are used to digitize and store original datasheets to maintain data integrity and to support the necessary reporting requirements.

- Paper data sheets are used in the field and scanned within 3 business days in the office. Scanned sheets are named using the convention: SITE-QUARTER-MMDDYYYY (e.g. HDR-Q2-03262017 (High Density Residential, 2nd quarter, March 26, 2017), LDR-3-06012017 (Low Density Residential, 3rd quarter, June 1st, 2017)).
- Digital Photos are re-named using the convention: SITE-QUARTER-MMDDYYYY-# (e.g. COM-Q2-03262017-1 (Commercial, 2nd quarter, March 26th, 2017, 1st photo)).
- 3. Scanned datasheets and digital photos are uploaded to the MS4 Coordination SharePoint site (http://fairfaxnet.fairfaxcounty.gov/dept/DPWES/ms4) for the floatable monitoring program into the appropriate directory. The naming convention used for directories is YEAR-QUARTER (e.g. 2016-Q2 (second quarter of 2016).
- 4. Original datasheets are delivered to the MS4 Program Coordination Section and filed by the MS4 program staff.
- 5. The final, reviewed counts are entered into ArcGIS Collector with seven (7) business days of the monitoring event.

Typically, data entry is completed by CFC. QA/QC of the data entry is performed by comparing the data entered into ArcGIS Collector with the scanned data sheets. In the event that CFC is unable to complete the QA/QC for the data entry, County staff from SWPD will perform it. Tables and figures used in the annual reports are reviewed for accuracy by the MPCS prior to use in the reports.

c. Monitoring Reports Retention and Storage

Floatables Monitoring Program data are stored in ArcGIS Collector. Annually, this data is exported from ArcGIS and analyzed. All analyzed data is placed on the MS4 Coordination SharePoint site. The analysis of this data allows staff to define a target audience and message to conduct public outreach and education, as well as estimate the loading rate of floatables from the MS4. CFC will provide quarterly progress reports via email that include a brief summary of progress and identify any barriers the project has encountered. Annual reports will be created by the MPCS. CFC and the MPCS will retain all data reports for 5 years after the permit expiration date.

d. Monitoring Yearly Report

Annual reporting is conducted by the MPSC at the end of each MS4 reporting cycle (July 1 – June 30) as part of the County's Annual MS4 report to VA DEQ. For permit years two and three, reports will include the monitoring protocols for the floatables monitoring program and data collected using the protocols. For permit years four and five, reports will include comparisons to previous years monitoring efforts and results. The year five report will also include an overall summary of the floatables monitoring program and recommendations for future floatables screening efforts. The report will contain narratives for each area monitored and briefly describe results. The yearly report includes the following:

- a list of the sites monitored,
- · a summary of the monitoring protocols used; and
- a summary of the monitoring results and analyses.

VI. Public Education and Outreach

Clean Fairfax Council identifies community gathering places (libraries, churches, community centers, businesses, shopping centers, etc.) located within the area draining to each monitoring site using existing County GIS overlays and field verification. Whenever possible, efforts are made to involve community members in developing solutions to a litter problem. Also, community members are encouraged to join available environmental stewardship programs such as watershed "Friends of" groups.

Outreach and education may include the following:

- Litter prevention educational outreach messages that are specific to each monitored location
 using compelling and easy-to-understand information about the short- and long-term effects
 of floatables pollution. This could include articles and/or pictures for newsletters, bulletin
 board posters, flyers, website postings, and the use of social media.
- Distribution of free reusable water bottles and/or grocery bags, depending on what is the most frequently found item in the monitored area
- CFC will conduct location-specific presentations once per year, following one monitoring/clean up event to engage citizens in their own backyard
- Yearly participant survey to determine changes in attitude and/or behavior regarding litter/recycling and the use of reusable materials
- Installation of additional trash and/or recycling receptacles, anti-littering signage, etc.

VII. Contacts

Agency	Contact	Phone
MS4 Program Coordination Section	Heather Ambrose	703-324-5816
MS4 Program Coordination Section	Marty Hurd	703-324-5644
MS4 Program Coordination Section	Emily Burton	703-324-5637
Clean Fairfax Council, Inc.	Jen Cole	703-324-5471
Clean Fairfax Council, Inc.	Zach Huntington	804-214-1905

VIII. Administrator of the SOP

This SOP document is administered by the MPCS within the SPWD. For more information about this document, please call the Stormwater Planning Division at (703) 324-5500.

IX. Appendices

- A. Land Use Codes and Descriptions
- B. Health and Safety Guidance for Floatables Monitoring Field Work
- C. Floatables Monitoring Field Data Sheets

Appendix A: Land Use Codes (LUC) and Descriptions.

LUC	Detailed Land Use Description	Generalized Value	Sub Category
910	Agriculture activities and related services	AGRICULTURAL	Industrial
920	Forestry activities and related services	AGRICULTURAL	Industrial
930	Horticultural activities	AGRICULTURAL	Industrial
081	Motel w/o restaurant and/or other commercial amenity	COMMERCIAL	Retail
082	Motel w/ restaurant and/or other commercial amenity	COMMERCIAL	Retail
083	Hotel w/o restaurant and/or other commercial amenity	COMMERCIAL	Retail
084	Hotel w/ restaurant and/or other commercial amenity	COMMERCIAL	Retail
085	Tourist home	COMMERCIAL	Retail
089	Other Transient Lodging, NEC	COMMERCIAL	Retail
311	Neighborhood shopping center	COMMERCIAL	Retail
312	Specialty shopping center	COMMERCIAL	Retail
313	Community shopping center	COMMERCIAL	Retail
314	Regional shopping center	COMMERCIAL	Retail
315	Super regional shopping center	COMMERCIAL	Retail
316	Promotional shopping center	COMMERCIAL	Retail
317	Town shopping center	COMMERCIAL	Retail
318	Condo shopping center	COMMERCIAL	Retail
320	Building materials, hardware, farm equipment	COMMERCIAL	Retail
331	Department stores	COMMERCIAL	Retail
332	Discount stores	COMMERCIAL	Retail
333	Variety or junior department stores	COMMERCIAL	Retail
334	Apparel and accessories	COMMERCIAL	Retail
335	Furniture, house furnishings	COMMERCIAL	Retail
336	Drug stores	COMMERCIAL	Retail
337	Condo retail	COMMERCIAL	Retail
341	Supermarket	COMMERCIAL	Retail
342	Supermarket plus general merchandise	COMMERCIAL	Retail
343	Convenience grocery	COMMERCIAL	Retail
349	Other food NEC (including fruit, meat, fish, etc.)	COMMERCIAL	Retail
351	Restaurant with alcohol includes a wide range of b	COMMERCIAL	Retail
352	Restaurant without alcohol typified by a high rat	COMMERCIAL	Retail
353	Carry-out Kitchen distinguishing characteristic is	COMMERCIAL	Retail
354	Carry-out with seating generally a fast food opera	COMMERCIAL	Retail
359	Other eating and drinking NEC	COMMERCIAL	Retail
361	Motor vehicle sales (new and used)	COMMERCIAL	Retail
362	Gasoline and service station	COMMERCIAL	Retail
363	Gasoline sale only	COMMERCIAL	Retail
364	Gasoline sales and car wash	COMMERCIAL	Retail
365	Service station out of operation, but not yet conv	COMMERCIAL	Retail

LUC	Detailed Land Use Description	Generalized Value	Sub Category
	Other automotive, marine, aircraft, and		
369	accessories	COMMERCIAL	Retail
390	Other retail NEC	COMMERCIAL	Retail
410	Office Park	COMMERCIAL	Office
421	General low rise office	COMMERCIAL	Office
422	Medical and/or dental low rise office	COMMERCIAL	Office
425	Condominium office (general, low rise)	COMMERCIAL	Office
120	Condominium office (medical and/or dental, low		
426	ris	COMMERCIAL	Office
427	Cluster office (general, low rise)	COMMERCIAL	Office
428	Cluster office (medical and/or dental, low rise)	COMMERCIAL	Office
	Converted residential office (ex-dwellings which		
429	h	COMMERCIAL	Office
431	General medium or high rise office	COMMERCIAL	Office
432	Medical and/or dental medium or high rise office	COMMERCIAL	Office
	Condominium office (general, medium or high		
435	rise)	COMMERCIAL	Office
	Condominium office (medical and/or dental,		
436	medium	COMMERCIAL	Office
490	Other office NEC	COMMERCIAL	Office
510	Finance, insurance, real estate and professional s	COMMERCIAL	Retail
520	Personal services	COMMERCIAL	Retail
	Motor vehicle repair when provided separately		
530	from	COMMERCIAL	Retail
540	Other repair services	COMMERCIAL	Retail
490	Other office NEC	COMMERCIAL	Office
338	Comm Use in Res Condo Dev	COMMERCIAL	
		HIGH DENSITY	
040	Garden apartments, rental	RESIDENTIAL	Multi-family
		HIGH DENSITY	
041	Garden apartments, condominium	RESIDENTIAL	Multi-family
2002		HIGH DENSITY	STATE OF THE PARTY
042	Medium rise apartments, apartments rental	RESIDENTIAL	Multi-family '
0.42	N. P	HIGH DENSITY	N. 10. C . 11
043	Medium rise apartments, condominium	RESIDENTIAL HIGH DENSITY	Multi-family
044	High rise apartments, rental, without commercial/p	RESIDENTIAL	Multi-family
044	High rise apartments, condm, without	HIGH DENSITY	With-failing
045	commercial/p	RESIDENTIAL	Multi-family
	High rise apartments, rental, with	HIGH DENSITY	
046	commercial/prof	RESIDENTIAL	Multi-family
-0.10%	New 2017 (1970)	HIGH DENSITY	
047	High rise apartments, condm, with commercial/p	RESIDENTIAL	Multi-family
	Combination of structure types, predominantly	HIGH DENSITY	
048	apts.	RESIDENTIAL	Multi-family
	5 50 50 a	HIGH DENSITY	
049	Apartments, NEC, including cooperatives	RESIDENTIAL	Multi-family
		HIGH DENSITY	
071	Rooming and boarding houses	RESIDENTIAL	Government/Institution

LUC	Detailed Land Use Description	Generalized Value	Sub Category
		HIGH DENSITY	C printed the Control
072	Membership lodgings	RESIDENTIAL	Single Family
	ligent) trikin i a	HIGH DENSITY	IVE PRINTED IN THE REAL PR
073	Residence halls and dormitories	RESIDENTIAL	Multi-family
	wall facilities and the second	HIGH DENSITY	
074	Retirement homes and orphanages	RESIDENTIAL	Multi-family
075	Delicious ausatom	HIGH DENSITY	Community and the attention
075	Religious quarters	RESIDENTIAL HIGH DENSITY	Government/Institution
076	Nursing homes	RESIDENTIAL	Government/Institution
070	Other group quarters NEC (except. Military &	HIGH DENSITY	Government institution
079	Correc	RESIDENTIAL	Government/Institution
111	Planned industrial park	INDUSTRIAL	Industrial
112	Industrial conglomeration	INDUSTRIAL	Industrial
121	Durable manufacturing	INDUSTRIAL	Industrial
121	Durable manufacturing (where in a	I DOUTHLE	Thousand The Control of the Control
126	condominium devl	INDUSTRIAL	Industrial
127	Durable manufacturing (where in a cluster devl.)	INDUSTRIAL	Industrial
131	Nondurable manufacturing	INDUSTRIAL	Industrial
135	Printing and publishing	INDUSTRIAL	Industrial
136	Nondurable manufacturing (where in a condo devl.)	INDUSTRIAL	Industrial
150	Nondurable manufacturing (where in a cluster	n Dooridi E	Hiddottili
137	devel	INDUSTRIAL	Industrial
140	Research and testing, where not in office bldg or	INDUSTRIAL	Industrial
146	Research and testing (where in condo devl.)	INDUSTRIAL	Industrial
147	Research and testing (where in cluster devl.)	INDUSTRIAL	Industrial
150	Wholesale, warehousing and storage	INDUSTRIAL	Industrial
151	Mini-warehouses	INDUSTRIAL	Retail
	Wholesale, warehousing and storage (where in a		
156	con	INDUSTRIAL	Industrial
	Wholesale, warehousing and storage (where in a		
157	clu	INDUSTRIAL	Industrial
160	Contract construction	INDUSTRIAL	Industrial
166	Contract construction (where in condo devl.)	INDUSTRIAL	Industrial
167	Contract construction (where in cluster devl.)	INDUSTRIAL	Industrial
190	Other industrial NEC	INDUSTRIAL	Industrial
941	Sand and gravel quarrying	INDUSTRIAL	Industrial
949	Other resource production and extraction	INDUSTRIAL	Industrial
550	Veterinary hospitals	INSTITUTIONAL	Retail
610	Cemeteries	INSTITUTIONAL	Government/Institution
620	Hospital and health facilities (except nursing home	INSTITUTIONAL	Government/Institution
660	Correctional institutions	INSTITUTIONAL	Government/Institution
670	Military institutions	INSTITUTIONAL	Government/Institution
680	Welfare and charitable services	INSTITUTIONAL	Government/Institution
	Other public and quasi public service land uses		
690	NE	INSTITUTIONAL	Government/Inst

LUC	Detailed Land Use Description	Generalized Value	Sub Category
710	Chruches, synagogues	INSTITUTIONAL	Government/Institution
720	Civic, social, fraternal, professional, business a	INSTITUTIONAL	Government/Institution
730	Libraries	INSTITUTIONAL	Government/Institution
740	Permanent exhibitions	INSTITUTIONAL	Government/Institution
751	Nursery schools	INSTITUTIONAL	Government/Institution
/31	Public elementary, intermediate, secondary, high	INSTITUTIONAL	Government/Institution
752	a	INSTITUTIONAL	Government/Institution
753	Private schools	INSTITUTIONAL	Government/Institution
754	College, universities	INSTITUTIONAL	Government/Institution
755	Special training schools	INSTITUTIONAL	Government/Institution
	Other educational services NEC		1 1 1 1 1 1 1 1 1 1 1 1 1 1 1 1 1 1 1
759	Other cultural and entertainment service land	INSTITUTIONAL	Government/Institution
790	. 아이에 유럽 생생한 보고 있는 것을 하면 없는 것이 하는 것이 되었습니다. 그런 것이 되었습니다. 그런 사람이 있는 그것은 사람이 없는 것이다. 그것이다. 그것이다. 그것이다. 그것이다. 그것이다.	INSTITUTIONAL	C
790	uses	LOW-DENSITY	Government/Institution
011	Single-family, detached	RESIDENTIAL	Single Eamily
011	Shighe-family, detached	LOW-DENSITY	Single Family
012	Single-family, semidetached or garden court	RESIDENTIAL	Townhouse
012	Single-rainity, semidetactica of garden court	LOW-DENSITY	Townhouse
051	Mobile homes in park or court	RESIDENTIAL	Multi-family
031	Without homes in park of court	LOW-DENSITY	Widiti-Talliny
052	Mobile homes not in park or court	RESIDENTIAL	Single Family
0.5.2	Without Homes not in park of court	LOW-DENSITY	Single Failing
060	Residential hotels and motels	RESIDENTIAL	Multi-family
000	Testacitus notes and motes	LOW-DENSITY	Low Density Single
091	Other residential on separate but adjacent parcel	RESIDENTIAL	Fam
0.5.1	Siller resident and separate saving across parties	LOW-DENSITY	Low Density Single
099	Other residential NEC	RESIDENTIAL	Fam
	Two or more single-family, detached on single	MEDIUM-DENSITY	
013	parcel	RESIDENTIAL	Single Family
		MEDIUM-DENSITY	
014	Single-family structure NEC	RESIDENTIAL	Single Family
	Single-family residences located in an area	MEDIUM-DENSITY	
015	where	RESIDENTIAL	Single Family
		MEDIUM-DENSITY	
021	Duplex, either vertical or horizontal	RESIDENTIAL	Townhouse
		MEDIUM-DENSITY	
029	Two-family NEC	RESIDENTIAL	Townhouse
		MEDIUM-DENSITY	
031	Townhouse, in ownership development	RESIDENTIAL	Townhouse
		MEDIUM-DENSITY	
032	Townhouse, in condominium development	RESIDENTIAL	Townhouse
		MEDIUM-DENSITY	
033	Townhouse, in rental development	RESIDENTIAL	Townhouse
	Multiplex (except duplex) in ownership	MEDIUM-DENSITY	
034	development	RESIDENTIAL	Multi-family
	Multiplex (except duplex) in ownership	MEDIUM-DENSITY	
035	development	RESIDENTIAL	Multi-family
		MEDIUM-DENSITY	
036	Multiplex (except duplex) in rental development	RESIDENTIAL	Multi-family

LUC	Detailed Land Use Description	Generalized Value	Sub Category
	Combination of structure types, predominantly	MEDIUM-DENSITY	ellanni .
037	townh	RESIDENTIAL	Townhouse
	Townhouse or mutiplex structures NEC,	MEDIUM-DENSITY	971. 7
039	including co	RESIDENTIAL	Townhouse
	Private open space with a planned development	OPEN LAND, NOT	tern or field to
092	or	FORSTED OR DEVELOPED	Private Open Space
002	Private open space, not in a planned	OPEN LAND, NOT	D: 0 0
093	development	FORSTED OR DEVELOPED OPEN LAND, NOT	Private Open Space
950	Permanent conservation areas	FORSTED OR DEVELOPED	Private Open Space
930	Fermanent conservation areas	OPEN LAND, NOT	Filvate Open Space
971	Vacant land	FORSTED OR DEVELOPED	Vacant Land
972	"Improved lands with dilapidated structure of no	OPEN LAND, NOT FORSTED OR DEVELOPED	Vacant Land
912	V	OPEN LAND, NOT	v acant Land
990	Other resource uses and undeveloped are NEC	FORSTED OR DEVELOPED	Vacant Land
423	Government leased low rise office	PUBLIC	Government/Institution
424	Government owned low rise office	PUBLIC	Government/Institution
433	Government leased medium or high rise office	PUBLIC	Office
434	Government owned medium or high rise office	PUBLIC	Government/Institution
630	Post offices	PUBLIC	Government/Institution
640	Police Stations	PUBLIC	Government/Institution
650	Fire and rescue stations	PUBLIC	Government/Institution
760	Places of public assembly	PUBLIC	Government/Institution
811	Private recreation facilities and parks outdoor	RECREATION	Private Open Space
011	Commercial recreation facilities and parks	RECIENTION	Tittute Open Space
812	Outdoor	RECREATION	Private Open Space
	Government owned open to public with or	THE RESERVE AND ADDRESS OF THE PARTY OF THE	The second second
813	without fe	RECREATION	Public Recreation
821	Private recreation facilities INDOOR	RECREATION	Retail
822	Commercial recreation facilities and parks INDOOR o	RECREATION	Private Recreation
	Government owned open to public without fee	I THE SECOND EXTENSION	X
823	INDOO	RECREATION	Government/Institution
831	Private golf course	RECREATION	Private Recreation
832	Commercial golf course	RECREATION	Private Recreation
833	Government owned golf course	RECREATION	Private Recreation
841	OUTDOOR swimming pools (except HOA pools)	RECREATION	Private Recreation
842	INDOOR swimming pools (except HOA pools)	RECREATION	Private Recreation
850	Boating Marinas	RECREATION	Government/Institution
851	Condominium Boat slips	RECREATION	Government/Institution
094		RECREATION	2 1 1081
211	Railroad	UTILITIES	Government/Institution
212	Rail rapid transit	UTILITIES	Government/Institution
213	Bus	UTILITIES	Government/Institution
214	Motor freight transportation	UTILITIES	Industrial
215	Street and highway right-of-way	UTILITIES	Industrial

LUC	Detailed Land Use Description	Generalized Value	Sub Category
216	Auto parking	UTILITIES	Industrial
217	Air	UTILITIES	Government/Institution
218	Marine terminals	UTILITIES	Industrial
219	Other transportation NEC	UTILITIES	Industrial
221	Utilities, Electric	UTILITIES	Government/Institution
222	Utilities, Gas	UTILITIES	Government/Institution
223	Utilities, Water	UTILITIES	Government/Institution
224	Utilities, Sewage	UTILITIES	Government/Institution
225	Utilities, Solid waste disposal	UTILITIES	Government/Institution
226	Pipeline rights-of-way and pressure control station	UTILITIES	Government/Institution
229	Other Utilities	UTILITIES	Government/Institution
231	Telephone and telegraph	UTILITIES	Industrial
232	Radio and television	UTILITIES	Industrial
239	Other communications, NEC	UTILITIES	Industrial



General

Health and safety responsibility and accountability involves every employee. The collective effort of all employees in providing a healthy and safe work environment will minimize or eliminate the potential for accidents. In general, field sampling will require the following safety protocol to protect the field staff:

- 1. Stormwater staff will sign in/out on the board near the administration staff.
- 2. Perform field work in teams of at least two.
- 3. Bring cell phone and first aid kit on all field site visits.
- 4. Exercise caution when encountering any wildlife and hazardous plants. In addition, many outfalls are located in remote areas that may be near gathering places for homeless or transient individuals. Do not enter a potentially hostile area.
- 5. Use common sense during electrical storms and/or when severe conditions (e.g., high wind, hail) develop. The safety of field staff overrides all other considerations.

Conduct

All field staff are expected to:

- Understand and comply with health and safety policies. Each employee is not only responsible and accountable for his/her own actions, but for those others around him/her.
- All employees shall show professional courtesy to fellow employees, clients, contractors, regulators, and visitors.
- Understand and follow good health and safety practices.
- Horseplay, practical joking, inattention to work or other inappropriate accident- causing behavior will not be tolerated.
- Smoking, eating, drinking and chewing shall be conducted only in designated areas.
- Use of alcohol or controlled substances is prohibited.
- While traveling to and from the job site, employees shall: obey all federal, state and local regulations regarding seat belt use, all traffic laws, and any other laws regarding proper conduct in public areas.

Personal protective equipment (PPE)

Fairfax County high visible vest shall be worn during all monitoring. All employees shall dress appropriately for the tasks to be performed. Specialized health and safety equipment, including personal protective equipment, monitoring equipment, and other devices designed to protect the employee shall be issued to the employee on an as-needed basis.

Dangerous flora and fauna

During the course of field activities, employees may come in contact with a wide range of dangerous or toxic animals and plants. Dangerous animals may include: black widow and brown recluse spiders; fire ants; mosquitoes and biting flies; bees, wasps and hornets; ticks and chiggers; microbial organisms (e.g., found in water, soil, and air and on carrier/host organisms); rabid mammals; and venomous snakes. Dangerous plants may include: thorny plants; poison ivy, oak, and sumac; and molds, mildews, and fungi (which may cause allergic reactions). Contact with these organisms can cause effects from

simple discomfort (such as from thorny bush scratches) to severe allergic reactions and possibly death. If interactions do occur, take appropriate actions related to specific interaction and individual response to interaction.

Unknown hazardous substances and wastes

The nature of environmental consulting often times requires the investigation of hazardous substances or wastes whose identity is not known. Because of the serious personal and environmental consequences of unintentional release of chemicals, very specific health and safety procedures must be implemented to monitor ambient conditions, mitigate releases to the environment, and protect workers from exposure. Most of these procedures dovetail with site investigation, sampling, and remediation techniques outlined by EPA policy and should be included in the project comprehensive work plan.

Bloodborne pathogens

Exposure to blood borne pathogens (BBP) is possible in the case of certain emergency situations. Personnel may be exposed to body fluids such as blood, saliva, vomit, mucus or others. These fluids could contain pathogens that have the potential for causing disease in humans. Should personnel be required to administer lifes aving procedures, such as CPR, the following procedures will be followed to minimize the potential for exposure:

- Wear disposable gloves when hand contact with blood, mucus membranes, non-intact skin or other potentially infectious materials could be involved;
- Use disposable mouthpieces, pocket masks or other ventilation devices for administering artificial ventilation;
- 3. Wash hands with soap and water after administering first aid;
- 4. In the case of eye contact, flush eyes using an eye wash for at least 15 minutes;
- 5. Remove garments contacted by blood or other body fluids as soon as possible;
- 6. Do not eat, drink, smoke or handle contact lenses in areas with possible BBP exposure; and
- Persons cleaning up an accident scene should not pick up broken glass or other sharp objects by hand. All clothes and other items at the first aid scene should be safely secured prior to leaving.

Employees who may have been exposed to BBPs should report the incident at once.

Weather related hazards

Weather-related hazards include the potential for heat or cold stress, electrical storms, treacherous weather-related working conditions, high winds, and limited visibility. These hazards correlate with the season in which site activities occur. In the event of adverse weather conditions, the Field Team Leader will determine if work can continue without endangering the health and safety of site personnel.

Heat stress

Heat stress is a significant potential hazard during the warmer months. Heat stress manifests itself as one of three conditions: heat cramps, heat exhaustion, or heat stroke. Heat cramps are brought about by a prolonged exposure to heat. As an individual sweats, water and salts are lost by the body, triggering painful muscle cramps. The signs and symptoms of heat cramps include:

- · Severe muscle cramps, usually in the legs and abdomen;
- · Exhaustion, often to the point of collapse; and
- Dizziness or periods of faintness.

First aid treatment includes shade, rest, and fluid replacement. The individual will drink electrolyte-replacement fluids (e.g., Gatorade, Squencher, 10-K), which will be made available to field personnel. If the individual has not recovered within ½ hour, then he/she will be transported to the hospital for medical attention.

Heat exhaustion usually occurs in a healthy individual who has been exposed to excessive heat while working or exercising. Blood collects near the skin in an effort to rid the body of excess heat. The signs and symptoms of heat exhaustion include:

- Rapid and shallow breathing;
- Weak pulse;
- Cold and clammy skin, with heavy perspiration;
- Skin appears pale;
- · Fatigue, weakness, and/or dizziness; and
- Elevated body temperature.

First aid treatment includes cooling the victim, elevating the feet, and replacing fluids. If the individual has not recovered within ½ hour, he/she will be transported to the hospital for medical attention.

Heat stroke occurs when an individual is exposed to excessive heat, and their body systems become overwhelmed by heat and begin to stop functioning. This condition is a medical emergency, requiring the immediate cooling of the victim and transport to the hospital immediately. The signs and symptoms of heat stroke include:

- Victim has stopped sweating;
- Dry, hot, red skin;
- Body temperature approaching or above 105° F;
- Dilated (large) pupils; and
- Loss of consciousness; victim may lapse into a coma.

Local weather conditions may produce an environment which will require restricted work schedules in order to protect employees. The Field Team Leader will observe workers for any potential symptoms of heat stress. Adaptation of work schedules and training in recognition of heat stress conditions will help prevent heat-related illnesses from occurring.

Cold stress

Cold stress is a danger at low temperatures and when the wind chill factor is low. Cold stress is generally described as a local cooling (frost nip, frost bite, and freezing) or a general cooling (hypothermia). Personnel working outdoors in temperatures at or below freezing may be subject to local cooling. Areas of the body that have a high surface area-to-volume ratio, such as fingers, toes, and ears, are the most susceptible. The three categories of local cooling include:

- Frost nip characterized by a blanching or whitening of the skin;
- Frost bite skin has a waxy or white appearance and is firm to the touch, but the tissue beneath is resilient; and
- Freezing skin tissue is cold, pale, and solid.

Frost nip and frost bite first aid includes covering the affected area with warmth and retreating to a warm area. Frozen tissue is a medical emergency, and the victim will be transported to the hospital immediately.

General cooling (hypothermia) occurs when exposure to cold reduces body temperature. With prolonged exposure, the body becomes unable to maintain its proper internal temperature. Without treatment, hypothermia will lead to stupor, collapse, and death. The signs and symptoms of mild hypothermia include:

- Shivering;
- Numbness; and
- Drowsiness.

First aid for mild hypothermia includes using heat to raise the individual's body temperature. Heat may be applied to the victim in the form of heat packs, hot water bottles, and blankets.

The signs and symptoms of severe hypothermia include:

- Unconsciousness:
- · Slowed respiration or respiratory arrest;
- Slowed pulse or cardiac arrest;
- · Irrational or stuporous state; and
- Muscular rigidity.

First aid for severe hypothermia includes handling the victim very gently; rough handling may set off an irregular heartbeat. Do not attempt to re-warm the severely hypothermic victim; re-warming may cause the development of an irregular heartbeat. Severe hypothermia is a medical emergency, and the victim will be transported to the hospital immediately.

Prevention of cold stress is a function of whole body protection. Adequate insulated clothing will be worn when the air temperature drops below 50 °F. Reduced work periods may be necessary in extreme conditions to allow adequate periods in a warm area.

Appendix C: Floatables Monitoring Field Data Sheet

Fairfax County MS4 Floatables Monitoring Survey Cover Page



Date	
Fiscal Quarter	
Date of Last Cleanup	
Total Precipitation in last 48 hours (inches)	
Crew Conducting Survey	
Reviewer Initials	
Start Time	
End Time	

Monitoring Site					
STORMNET #	General Land Use	Check Site Monitoring is Being Conducted			
STMN0212404236	Low Density Residential				
STMN0402414843	Medium Density Residential				
STMN0791456509	High Density Residential				
STMN0293016090	Commercial				
STMN0583435398	Institutional				

General Site Description	
Total of Photos Taken	
V-1	

Total Number of Observed Items				
Food & Beverage				
Household Items				
Recreation Equipment & Advertising				
Hazardous Materials				
Other Trash Items				
TOTAL				

Indicate total number of sheets for a given monitoring event and number of current sheet

Page 1 of

Floatables Monitoring Program - DATA COLLECTION

Site: Name:

Date:

Photos Taken (Y/N): Reviewed by:

DIRECTIONS:

- Add all tally sheets for each category and place category total count in colored box.
- Have reviewer check totals and sign at top.

FOOD & BEVERAGE	TOTAL:	
Plastic Bags (SHOPPING):		
Plastic Bags (GARBAGE):		
Plastic Bags (OTHER):		
Wrappers:		
Water Bottles(PLASTIC):		
Other Beverage <u>Bottles(</u> PLASTIC):		
Glass Beverage Bottles:		
Beverage Cans:		
Disposable cups/lids/plates/cutlery/straws:		
Metal Food Cans:		
Fast Food To-Go Containers/Bags:		
Juice Boxes:		1981
Beverage Boxes/6-Pack Rings:		
Brands/Comments/Other:		
HOUSEHOLD ITEMS	TOTAL:	
Boxes/Cardboard:		
Packing Materials:		
Clothing/Fabric/Carpeting:		
Misc. (PLASTIC, METAL, GLASS):		
Newspapers/Magazines:		
Hangers:		
Brands/Comments/Other:		
RECREATION EQUIPMENT & ADVERTISING	TOTAL:	
Balls/ Toys/ Balloons:		
Fishing:		
Signs/Flyers:		
Brands/Comments/Other:		
HAZARDOUS MATERIALS:	TOTAL:	
Smoking Products:		
Paint Cans:		
Medical Waste:		
Auto Chemicals and Parts:		C (100)
Bio-Waste:		
Brands/Comments/Other:		Company of the contract of the
OTHER TRASH ITEMS:	TOTAL:	
Tires:		
Shopping Carts:		
Bikes:		30.00
Furniture:		
Electronics/Appliances:		
Construction Debris:		
Intact Bricks		
Brands/Comments/Other:		

Indicate total number of sheets for a given monitoring event and number of current sheet

Page ___ of ___

Floatables Monitoring Program - DATA COLLECTION

Site: Name: Date:

Photos Taken (Y/N): Reviewed by:

FOOD & BEVERAGE

Plastic Bags (SHOPPING): grocery bags and department store bags; indicate brands below

Plastic Bags (GARBAGE): usually large black or clear bags

Plastic Bags (OTHER): newspaper bags, sandwich, quart and gallon size bags, dry cleaner bags, etc.

Wrappers: chip bags, candy wrappers, labels from bottles, bits of foil

Water Bottles(PLASTIC):

Other beverage bottles(PLASTIC):

Glass Bottles: count each collection of broken shards as one bottle; count partial bottle if mostly intact

Beverage Cans: soda, beer, etc.

Disposable cups/lids/plates/cutlery/straws: count straw separate from lid. lid separate from cup

Metal Food Cans: soup, canned meats, etc.

Fast Food To-Go Containers/Bags: note brand below

Juice Boxes:

Beverage Boxes/6-Pack Rings:

Brands/Comments/Other: Indicate locally traceable brands /Explain as needed/ Add count of unlisted items

HOUSEHOLD ITEMS

Boxes/Cardboard:

Packing Materials: count each large piece; Styrofoam; bubble wrap; and package bindings

Clothing/Fabric/Carpeting: include shoes; count each large piece of fabric

Misc. (PLASTIC, METAL, GLASS): include toiletry and cleaning product containers; bins; cooloware; lids

Newspapers/Magazines:

Hangers:

Brands/Comments/Other: indicate locally traceable brands /Explain as needed/ Add count of unlisted items

RECREATION EQUIPMENT & ADVERTISING

Balls/Toys/ Balloons: include bike parts and pieces of toys

Fishing:

Signs/Flyers: nate origin below

Brands/Comments/Other:

HAZARDOUS MATERIALS:

Smoking Products: for large collections of cigarette butts, estimate number

Paint Cans:

Medical Waste: rubber tubing, rubber gloves, syringes, etc.

Auto Chemicals and Parts: containers from automotive chemical products; smaller auto parts not tires

Bio-Waste: dirty diapers, sanitary napkins, tampons, dog waste; count plastic bags separately above

Brands/Comments/Other: Indicate locally traceable brands /Explain as needed/ Add count of unlisted items

OTHER TRASH ITEMS

Tires:

Shopping Carts:

Bikes:

Furniture:

Electronics/Appliances:

Construction Debris: cinder blocks, large cement chunks, lumber etc.

Intact Bricks: Count mostly intact bricks

Brands/Comments/Other: Indicate locally traceable brands /Explain as needed/ Add count of unlisted items

Indicate total number of sheets for a given monitoring event and number of current sheet

Page of

Fairfax County 2023 MS4 Program Plan and Annual Report

Appendix R1

FY 2024 Fairfax County Adopted Budget Plan (Vol.2), Stormwater Services Budget

Fund 40100: Stormwater Services

Mission

To develop and maintain a comprehensive watershed and infrastructure management program to protect property, health, and safety; to enhance the quality of life; and to preserve and improve the environment for the benefit of the public. To plan, design, construct, operate, inspect, and maintain stormwater infrastructure; perform environmental assessments through coordinated stormwater and maintenance programs in compliance with all government regulations utilizing innovative techniques, customer feedback and program review; and to be responsive and sensitive to the needs of the residents, customers, and public partners.

Connection to the Countywide Strategic Plan

The Fairfax County Board of Supervisors adopted the first-ever Countywide Strategic Plan on October 5, 2021. The Countywide Strategic Plan serves as a road map to help guide future work, focusing on the 10 Community Outcome Areas that represent the issues of greatest importance to the community. In February of 2023, the first Annual Report on the work of the strategic plan was released to the public. The report contains point-in-time progress highlights for each of the proposed plan strategies, plus a sample data dashboard and data story that is being replicated across all of the outcome areas, and a number of additional initiatives to embed the elements of the plan within department-level work. The report also includes a Year Two Implementation Model, which focuses on identifying the specific strategies that will move forward to implementation under the guidance of the Board of Supervisors. For more information on the Countywide Strategic Plan. please visit www.fairfaxcounty.gov/strategicplan. Fund 40100, Stormwater Services, primarily supports the following Community Outcome Areas:



Community Outcome Area	Vision Statement					
Environment and Energy	All people live in a healthy sustainable					
	environment.					
Mobility and Transportation	All residents, businesses, visitors and goods					
	can move efficiently, affordably and safely					
	throughout the county and beyond via our well-					
	designed and maintained network of roads,					
	sidewalks, trails and transit options.					

Focus

Stormwater Services are essential to protect public safety, preserve property values, and support environmental mandates such as those aimed at protecting the Chesapeake Bay and the water quality of local jurisdictional waterways. Projects in this fund include repairs to stormwater infrastructure; measures to improve water quality such as stream stabilization, rehabilitation, safety upgrades of state regulated dams, repair and rehabilitation of underground pipe systems and surface channels, flood mitigation, site retrofits and best management practices (BMP); and other stormwater improvements.

The Board of Supervisors approved a special service district to support the Stormwater Management Program and provide a dedicated funding source for both operating and capital project requirements by levying a service rate per \$100 of assessed real estate value, as authorized by Code of Virginia Ann. Sections 15.2-2400. Since this fund was established, staff has made significant progress in the implementation of watershed master plans, public outreach efforts, stormwater monitoring activities, water quality and flood mitigation project implementation, and operational maintenance programs related to existing storm drainage infrastructure including stormwater conveyance and regulatory requirements.

Staff continues to assess the appropriate service rate required to fully support the stormwater program in the future and address the growth in inventory and other community needs. Some of the additional community needs under evaluation include debt service to support the dredging of Lake Accotink, the anticipation of additional flood mitigation requirements, and strengthening the role and financial support for the implementation of stormwater requirements associated with Fairfax County Public Schools sites under renovation. This enhanced program may require incremental changes to the rate over time and may result in a higher rate to fully support the program. Staff continues to evaluate these requirements, as well as the staffing to support them, and analyze the impact of increased real estate values on revenue projections.

One of the recent initiatives being funded by the Stormwater Services Fund is the new Stormwater/Wastewater facility which will consolidate operations and maximize efficiencies between the Stormwater and Wastewater Divisions. Stormwater operations are currently conducted from various locations throughout the County, and a new colocation of Stormwater and Wastewater staff will provide efficiencies and sharing of resources.

While staff continues to further evaluate the impact of recent initiatives and the long-term requirements for the Stormwater Program, the FY 2024 rate will remain the same as the FY 2023 Adopted Budget Plan level of \$0.0325 per \$100 of assessed value. However, based on capital project costs and projected revenues, it is anticipated that in the next several years, incremental rate increases will be required based on continued growth of stormwater facilities and infrastructure that must be inspected and maintained by the County, the implementation of flood mitigation projects, and additional requirements in the forthcoming Municipal Separate Storm Sewer System (MS4) Permit. On an annual basis, staff will continue to evaluate the program, analyze future requirements, and develop Stormwater operational and capital resource needs.

The FY 2024 levy of \$0.0325 will generate \$100,802,650, supporting \$29,460,043 for staff and operational costs; \$69,942,607 for capital project implementation including, infrastructure reinvestment, regulatory requirements, dam safety, emergency and flood response and contributory funding requirements; and \$1,400,000 transferred to the General Fund to partially offset central support services such as Human Resources, Purchasing, Budget and other administrative services supported by the General Fund, which benefit this fund.

Stormwater Services Operational Support

Stormwater Services operational support includes funding for staff salaries, Fringe Benefits, and Operating Expenses for all stormwater operations. In addition, Fund 40100 includes positions related to transportation operations maintenance provided by the Maintenance and Stormwater Management Division. All funding for the transportation related salary expenses and equipment previously supported by Agency 87, Unclassified Administrative Expenses - Public Works Programs, are supported by capital projects in Fund 30010, General Construction and Contributions, as they do not qualify for expenses related to the stormwater service district. Funding for these programs

within Fund 30010, General Construction and Contributions, provides more transparency and the carryforward of balances at year-end.

Fund 40100 also supports the Urban Forestry Management Division (UFMD). The UFMD was established to mitigate tree loss and maximize tree planting during land development, enforce tree conservation requirements and monitor and suppress populations of Gypsy Moth, Emerald Ash Borer, and other forest pests. The UFMD also implements programs needed to sustain the rich level of environmental, ecological, and socio-economic benefits provided by the County's tree canopy. The UFMD is aligned with the mission of Stormwater Services as it strives to "improve water quality and stormwater management through tree conservation." Tree canopy and forest soils function to mitigate significant levels of water pollution and stormwater runoff. Thirteen merit positions and two temporary positions were transferred from the UFMD in Fund 40100, Stormwater Services, to Fund 40200, Land Development Services, in FY 2023 to better align resources and achieve efficiencies.

FY 2024 Stormwater Capital Project Support

Conveyance System Inspections, Development and Rehabilitation

The County owns and operates approximately 1,614 miles of underground stormwater pipes and improved channels, with an estimated replacement value of over one billion dollars. County staff continues to perform internal inspections of all the stormwater pipes. The initial results show that approximately 5 percent of the pipes exhibit conditions of failure, and an additional 5 percent require



maintenance or repair. MS4 Permit regulations require inspection and maintenance of these 1,614 miles of existing conveyance systems, 68,000 stormwater structures, and a portion of the immediate downstream channel at the 7,000 regulated pipe outlets. Acceptable industry standards indicate that one dollar reinvested in infrastructure saves seven dollars over the asset's life and 70 dollars if asset failure occurs. The goal of this program is to inspect pipes on a 20-year cycle and rehabilitate pipes and improve outfall channels before total failure occurs. Total funding in the amount of \$10.0 million is included for Conveyance System Inspections, Development and Rehabilitation in FY 2024, including \$3.0 million for inspections and development and \$7.0 million for rehabilitation and outfall restoration.

Dam Safety and Facility Rehabilitation

There are approximately 8,200 stormwater management facilities in service that range in size from small rain gardens to large state-regulated flood control dams. The County is responsible for inspecting approximately 5,800 privately-owned facilities and maintaining over 2,400 County-owned facilities. This inventory increases annually and is projected to continually increase as new development and redevelopment occurs in the County. This initiative also includes the removal of sediment that occurs in both wet and dry stormwater management facilities to ensure that adequate capacity is maintained to treat the stormwater. The program results in approximately 50 projects annually that require design and construction management activities as well as contract

management and maintenance responsibilities. This program maintains the structures and dams that control and treat the water flowing through County-maintained facilities. This program improves dam safety by supporting annual inspections of 20 state-regulated dams and the Huntington Levee and by developing Emergency Action Plans required by the state. The Emergency Action Plans are



updated annually. In addition, these plans include annual emergency drills and exercises, and flood monitoring for each dam. Total funding in the amount of \$17.0 million is included in FY 2024, including \$6.0 million for maintenance and \$11.0 million for rehabilitation.

Stormwater/Wastewater Facility

This project will provide funding for a Stormwater/Wastewater Facility which will consolidate operations and maximize efficiencies between the Stormwater and Wastewater Divisions. Currently, Stormwater operations are conducted from various locations throughout the County, with the majority of staff located at the West Drive facility. Facilities for field maintenance operations and for field/office-based staff are inadequate and outdated for the increased scope of the stormwater program, and inadequate to accommodate future operations. This project is currently in construction and is scheduled to be completed in late 2025. The facility is financed by EDA bonds with the Stormwater Services Fund and Wastewater Fund supporting the debt service. Funding in the amount of \$4.2 million is included in FY 2024 to support the debt service for the Stormwater/Wastewater Facility.

Emergency and Flood Response Projects

This program supports flood control projects for unanticipated flooding events that impact storm systems and structural flooding. The program provides annual funding for scoping, design, and construction activities related to flood mitigation projects. Funding in the amount of \$7.0 million is included for the Emergency and Flood Response Projects in FY 2024.

Enterprise Asset Management-Work Order System

This project will provide funding for the transition from an Enterprise Asset Management (EAM) system to a more functional Asset Management Program (AMP). This funding will support the acquisition of software, servers, and consultant services to migrate asset management and related work order management into the new system. The current system tracks assets, inspections, daily work management, and associated contractor costs. Features of the replacement system include geographic information system (GIS) integration and field mobility. The Department of Public Works and Environmental Services (DPWES) Information Technology staff have collaborated with the Stormwater Management and the Wastewater Management staff to promote interagency capabilities, optimize performance, and improve system lifecycle management for the new system. This new system will meet future expectations for both divisions and optimize service delivery for DPWES. Funding in the amount of \$0.64 million is included in Capital Projects and an amount of \$0.66 million is included in Operating Expenses for this project in FY 2024.

Stormwater-Related Contributory Program

Contributory funds are provided to the Northern Virginia Soil and Water Conservation District (NVSWCD) and the Occoquan Watershed Monitoring Program (OWMP). The NVSWCD is an independent subdivision of the Commonwealth of Virginia that provides leadership in the conservation and protection of Fairfax County's soil and water resources. It is governed by a fivemember Board of Directors - three members are elected every four years by the voters of Fairfax County and two members are appointed by the Virginia Soil and Water Conservation Board. Accordingly, the work of NVSWCD supports many of the environmental goals established by the Board of Supervisors. The goal of the NVSWCD is to continue to improve the guality of the environment and general welfare of the citizens of Fairfax County by providing them with a means of dealing with soil, water conservation, and related natural resource problems. It provides County agencies with comprehensive environmental evaluations for proposed land use changes with particular attention to the properties of soils, erosion potential, drainage, and the impact on the surrounding environment. NVSWCD has consistently been able to create partnerships and leverage state, federal and private resources to benefit natural resources protection in Fairfax County. FY 2024 funding of \$0.6 million is included in Fund 40100 for the County contribution to the NVSWCD.

The OWMP and the Occoquan Watershed Monitoring Laboratory (OWML) were established to ensure that water quality is monitored and protected in the Occoquan Watershed. Given the many diverse uses of the land and water resources in the Occoquan Watershed (agriculture, urban residential development, commercial and industrial activity, water supply, and wastewater disposal), the OWMP plays a critical role as the unbiased interpreter of basin water quality information. FY 2024 funding of \$0.2 million is included in Fund 40100 for the County contribution to the OWMP.

Contributory funding also supports additional projects selected through the successful NVSWCD-administered Conservation Assistance Program (CAP) and Virginia Conservation Assistance Program (VCAP) as approved by the Board of Supervisors on September 4, 2021. CAP and VCAP provide cost share and technical assistance for the voluntary installation of environmental best management practices (BMP). The programs align with the County's watershed management plans that suggest establishing a cost share program with property owners on BMP projects located on private land. The BMPs installed under CAP and VCAP help address private drainage and erosion issues, improve water quality, and support long-term stewardship of the County watersheds by building awareness of the importance of watershed protection. FY 2024 funding of \$0.25 million is included in Fund 40100 for the first year of this contribution to NVSWCD.

Stormwater Allocation to Towns

On April 18, 2012, the State Legislature passed SB 227, which entitles the Towns of Herndon and Vienna to all revenues collected within their boundaries by Fairfax County's stormwater service district. An agreement was developed whereby the Towns remain part of the County's service district and the County returns 25 percent of the revenue collected from properties within each town. This allows for the Towns to provide services independently, such as maintenance and operation of stormwater pipes, manholes, and catch basins. The remaining 75 percent remains with the County and the County takes on the responsibility for the Towns' Chesapeake Bay Total Maximum Daily Load (TMDL) requirements as well as other TMDL and MS4 requirements. This provides for an approach that is based on watersheds rather than on jurisdictional lines. Funding in the amount of \$1.25 million is included for the Stormwater Allocations to Towns project in FY 2024.

Regulatory Program

The County is required by federal law to operate under the conditions of a state-issued MS4 Permit. Stormwater staff annually evaluates funding required to meet the increasing federal and state

regulatory requirements pertaining to the MS4 Permit, and state and federal mandates associated with controlling water pollution delivered to local streams and the Chesapeake Bay. The MS4 Permit allows the County to discharge stormwater from its stormwater systems into state and federal waters. There are approximately 15,000 stormwater outfalls in the County and 7,000 are regulated outfalls covered by the permit. The most recent permit was issued to the County in April 2015 and expired in April 2020. The County is operating under an Administrative Continuance until a new permit is issued. The permit requires the County to document the stormwater management facility inventory, enhance public outreach and education efforts, increase water quality monitoring efforts, and provide stormwater management and stormwater control training to all appropriate County employees. The permit requires the County to implement sufficient stormwater projects that will reduce the nutrients and sediment to comply with the Chesapeake Bay and local stream TMDL requirements. Funding in the amount of \$4.0 million is included for the Stormwater Regulatory Program in FY 2024.

Stream and Water Quality Improvements

This program funds water quality improvement projects necessary to mitigate the impacts to local streams and the Chesapeake Bay resulting from urban stormwater runoff. This includes water quality projects such as construction and retrofit of stormwater management ponds, implementation of green stormwater infrastructure facilities, stream restoration, and water quality projects identified in the



completed Countywide Watershed Management Plans. These projects will aid in the reduction of pollutants and improve water quality in County streams that are considered to be in fair to very poor condition and likely do not meet Federal Clean Water Act water quality standards. In addition, TMDL requirements for local streams and the Chesapeake Bay are the regulatory drivers by which pollutants entering impaired water bodies must be reduced. The Chesapeake Bay TMDL was established by the EPA and requires that MS4 communities, as well as other dischargers, implement measures to significantly reduce the nitrogen, phosphorous, and sediment loads in waters that drain to the Chesapeake Bay by 2025. MS4 Permit holders must achieve 35 percent of the required reductions within the current five-year permit cycle and 60 percent of the required reductions in the next five-year permit cycle. In addition, compliance with the Chesapeake Bay TMDL requires that the County undertake construction of new stormwater facilities and retrofit existing facilities and properties. The EPA continually updates the Chesapeake Bay compliance targets and credits. It is anticipated that the changes to the assigned targets as well as how projects are credited will likely impact future compliance requirements. In addition to being required to meet the Chesapeake Bay TMDL targets, the current MS4 Permit requires the County to develop and implement action plans to address local impairments. Most of the 1,900 watershed management plan projects contribute toward achieving the Chesapeake Bay and local stream TMDL requirements. Funding in the amount of \$24.8 million is included for Stream and Water Quality Improvements in FY 2024.

Organizational Chart



^{*}Denotes functions that are included in both Fund 30010, General Construction and Contributions, and Fund 40100, Stormwater Services.

Budget and Staff Resources

Category	FY 2022 Actual	FY 2023 Adopted	FY 2023 Revised	FY 2024 Advertised	FY 2024 Adopted		
FUNDING							
Expenditures:							
Personnel Services	\$21,994,682	\$24,580,634	\$24,580,634	\$26,019,550	\$26,824,362		
Operating Expenses	3,002,806	4,010,636	4,386,236	3,870,636	3,870,636		
Capital Equipment	1,519,045	652,000	1,019,268	895,000	895,000		
Capital Projects	56,797,439	65,879,740	257,786,068	70,747,419	69,942,607		
Subtotal	\$83,313,972	\$95,123,010	\$287,772,206	\$101,532,605	\$101,532,605		
Less:							
Recovered Costs	(\$1,547,199)	(\$2,129,955)	(\$2,129,955)	(\$2,129,955)	(\$2,129,955)		
Total Expenditures	\$81,766,773	\$92,993,055	\$285,642,251	\$99,402,650	\$99,402,650		
AUTHORIZED POSITIONS/FU	LL-TIME EQUIVA	LENT (FTE)					
Regular	200 / 200	208 / 208	194 / 194	208 / 208	194 / 194		

FY 2024 Funding Adjustments

The following funding adjustments from the <u>FY 2023 Adopted Budget Plan</u> are necessary to support the FY 2024 program. Included are all adjustments recommended by the County Executive that were approved by the Board of Supervisors, as well as any additional Board of Supervisors' actions, as approved in the adoption of the Budget on May 9, 2023.

Employee Compensation

\$2,275,938

An increase of \$2,275,938 in Personnel Services includes \$1,272,723 for a 5.44 percent market rate adjustment (MRA) for all employees and \$405,184 for performance-based and longevity increases for non-uniformed merit employees, both effective July 2023. The remaining increase of \$598,031 is included to support employee retention and recruitment efforts that will reduce pay compression and align the County's pay structures with the market based on benchmark data.

Other Post-Employment Benefits

(\$32,210)

A decrease of \$32,210 in Personnel Services reflects required adjustments associated with providing Other Post-Employment Benefits (OPEBs) to retirees, including the Retiree Health Benefits Subsidy. For more information on Other Post-Employment Benefits, please refer to Fund 73030, OPEB Trust, in Volume 2 of the FY 2024 Adopted Budget Plan.

Asset Management Program

(\$140,000)

Funding of \$660,000 in Operating Expenses, a decrease of \$140,000 from the FY 2023 Adopted Budget Plan, will support a new Asset Management Program (AMP). Funding will support the acquisition of software, servers, and consultant services to migrate asset management and related work order management into the new system. This new system will meet the future expectations for both Stormwater and Wastewater divisions and optimize service delivery for the Department of Public Works and Environmental Services.

Capital Equipment \$243,000

Funding of \$895,000 in Capital Equipment, an increase of \$243,000 over the FY 2023 Adopted Budget Plan, is included for new equipment and replacement equipment that has outlived its useful life. Replacement equipment in the amount of \$195,000 includes: \$175,000 to replace two equipment trailers and one forklift that support all maintenance and emergency response programs in transporting construction materials, light duty and snow removal equipment; and \$20,000 to replace two backpack electrofishers that are used to support the Countywide comprehensive biological monitoring program to assess the ecological health of watersheds and to satisfy regulatory requirements of the Municipal Separate Storm Sewer System (MS4) permit issued by the state (and mandated by the Clean Water Act). In addition, new equipment in the amount of \$700,000 includes: \$350,000 to retrofit older trucks with new spreader controllers and a GPS enabled system to optimize the County's winter weather operations; \$250,000 to purchase a heavy equipment simulator package that is capable of training operators on backhoes, wheel loaders, excavators, skid steers, and bulldozers; and \$100,000 to purchase a web-based GPS location system for the County's assets in order to instantly locate and check the status of all machinery, equipment, and tools.

Capital Projects \$4,062,867

Funding of \$69,942,607 in Capital Projects, an increase of \$4,062,867 over the <u>FY 2023 Adopted Budget Plan</u>, has been included in FY 2024 for priority stormwater capital projects.

Changes to
FY 2023
Adopted
Budget Plan

The following funding adjustments reflect all approved changes in the FY 2023 Revised Budget Plan since passage of the <u>FY 2023 Adopted Budget Plan</u>. Included are all adjustments made as part of the FY 2022 Carryover Review, FY 2023 Third Quarter Review, and all other approved changes through April 30, 2023.

Carryover Adjustments

\$192,712,809

As part of the *FY 2022 Carryover Review*, the Board of Supervisors approved funding of \$192,712,809 based on the carryover of unexpended project balances in the amount of \$190,278,892 and a net adjustment of \$2,433,917. This adjustment included the carryover of \$742,868 in operating and capital equipment encumbrances and an increase to capital projects of \$1,691,049. The adjustment to capital projects was based on the appropriation of higher than anticipated Stormwater tax revenues of \$841,515; actual Economic Development Authority (EDA) Bonds of \$376,033 and interest earnings of \$154,900 associated with the Stormwater/Wastewater Facility; operational savings of \$247,858; revenues of \$195,570 received in FY 2022 as a reimbursement from the Metropolitan Washington Council of Governments; revenues of \$30,583 collected for tree preservation and planting projects in FY 2022; revenues received in FY 2022 from the sale of capital equipment in the amount of \$24,340; and the appropriation of \$1,796, which was the result of a reconciliation of fund balances to the County's financial statements. The adjustment to capital projects was partially offset by a decrease of \$181,546 due to the transfer of Civil Penalties Fees to Fund 40200, Land Development Services.

Position Adjustments

\$0

In order to better support the Department of Public Works and Environmental Services' (DPWES) four core business areas and enhance department-wide initiatives, 1/1.0 FTE position was transferred from Fund 40100, Stormwater Services, to Agency 25, Business Planning and Support, in FY 2023 to serve as a Sustainability Officer and provide enterprise-level coordination and high-level policy related to the County's sustainability efforts. The funding related to this position will be provided as part of the *FY 2023 Carryover Review*. In addition, 13/13.0 FTE positions were transferred from Fund 40100, Stormwater Services, to Fund 40200, Land Development Services, in FY 2023 to better align resources and achieve efficiencies.

Position Detail

The FY 2024 Adopted Budget Plan includes the following positions:

STORM	WATER SERVICES – 194 Positions		
	Administration (10 positions)		
1	Director, Maintenance and SW	1	Safety Analyst I
1	HR Generalist II	1	Administrative Assistant IV
1	HR Generalist I	4	Administrative Assistants III
1			/ tariii iloti ativo / toolotarito III
	ector's Office/Stormwater (1 position)		
1	, , , , , , , , , , , , , , , , , , , ,		
Finance	e – Wastewater and Stormwater (4 positions)		
1	, , , , , , , , , , , , , , , , , , , ,	1	Financial Specialist I
1	Financial Specialist II	1	Administrative Assistant III
Contrac	cting Services/Material Support (5 positions)		
1	Material Mgmt. Specialist III	1	Financial Specialist II
2	Contract Analysts I	1	Inventory Manager
Dam Sa	fety and Maintenance Projects/Projects and LID	D/Inspection	on and Maintenance (18 positions)
1	Public Works-Env. Serv. Manager	5	Engineering Technicians III
1	Engineer IV	2	Engineering Technicians II
1	Senior Engineer III	1	Project Manager II
2	Engineers III	2	Project Managers I
1	Ecologist III	1	Assistant Project Manager
1	Ecologist II		
Field O	perations (74 positions)		
2		3	Masons
1	Public Works-Env. Serv. Manager	1	Vehicle Maintenance Coordinator
3	Public Works-Env. Bus. Ops. Managers	5	Engineering Technicians III
2	Public Works-Env. Serv. Specialists	2	Engineering Technicians II
8	Senior Maintenance Supervisors	1	Carpenter II
5	Maintenance Supervisors	2	Equipment Repairers
2	Maintenance Crew Chiefs	1	Welder II
15	Senior Maintenance Workers	1	Welder I
10	Heavy Equipment Operators	1	Trades Supervisor
9	Motor Equipment Operators		
	rater Infrastructure Branch (16 positions)		
1	Public Works-Env. Serv. Manager	1	Senior Engineering Inspector
4	Engineers IV	2	Engineering Technicians II
1	Senior Engineer III	2	Engineering Technicians I
4	Engineers III	1	Project Manager I
	ortation Infrastructure Branch (7 positions)	_	Desired Managers I
1	Engineer V	3	Project Managers I
1	Engineer IV	1	Engineering Technician II
1	Project Manager II		

Stormw	ater Planning Division (56 positions)		
1	Director, Stormwater Planning	1	Emergency Mgmt. Specialist III
1	Engineer V	1	Planner IV
4	Engineers IV	1	Planner III
1	Senior Engineer III	2	Landscape Architects III
9	Engineers III	1	Engineering Technician III
4	Project Managers II	1	Management Analyst II
2	Project Managers I	2	Code Specialists II
4	Ecologists IV	1	Financial Specialist II
5	Ecologists III	1	Financial Specialist I
3	Ecologists II	1	Contract Specialist II
2	Ecologists I	1	Assistant Contract Specialist
3	Project Coordinators	3	Administrative Assistants III
1	Public Works-Env. Serv. Manager		
Urban F	orestry (3 positions)		
1	Director, Urban Forestry Division	1	Project Manager I
1	Urban Forester III		

Performance Measurement Results by Community Outcome Area

Environment and Energy

The objective to receive no MS4 Permit violations related to inspection and maintenance of public and private stormwater management facilities was met in FY 2020, FY 2021 and FY 2022. It is expected that this objective will also be met in FY 2023 and FY 2024. The objective to update 100 percent of the Stormwater emergency action plans was also met in prior years. It is expected that this trend will continue in both FY 2023 and FY 2024.

Mobility and Transportation

The objective to keep 100 percent of the commuter facilities operational for 365 days was met in prior years. It is expected that this goal will be met in FY 2023 and FY 2024.

	FY 2020	FY 2021	FY 2022	FY 2022	FY 2023	FY 2024
Community Outcome Area	Actual	Actual	Estimate	Actual	Estimate	Estimate
Environment and Energy						
Promoting Air, Water and Land Quality						
MS4 permit violations received	0	0	0	0	0	0
Percent of Emergency Action Plans current	100%	100%	100%	100%	100%	100%
Mobility and Transportation						
Infrastructure Condition, Sustainability and Environmental Impact						
Percent of commuter facilities available 365 days per year	100%	100%	100%	100%	100%	100%

A complete list of performance measures can be viewed at https://www.fairfaxcounty.gov/budget/fy-2024-adopted-performance-measures-pm

FUND STATEMENT

Category	FY 2022 Actual	FY 2023 Adopted Budget Plan	FY 2023 Revised Budget Plan	FY 2024 Advertised Budget Plan	FY 2024 Adopted Budget Plan
Beginning Balance	\$90,246,043	\$0	\$192,147,379	\$0	\$0
_					
Revenue:					
Stormwater Service District Levy	\$88,017,253	\$94,393,055	\$94,393,055	\$100,802,650	\$100,802,650
Sale of Bonds ¹	93,376,033	0	0	0	0
Interest on Investments ²	154,900	0	0	0	0
Stormwater Local Assistance Fund (SLAF) Grant ³	2,967,180	0	629,613	0	0
Tree Preservation/Planting Fund4	30,583	0	0	0	0
Miscellaneous ⁵	247,160	0	81,000	0	0
Total Revenue	\$184,793,109	\$94,393,055	\$95,103,668	\$100,802,650	\$100,802,650
Total Available	\$275,039,152	\$94,393,055	\$287,251,047	\$100,802,650	\$100,802,650
Expenditures:					
Personnel Services	\$21,994,682	\$24,580,634	\$24,580,634	\$26,019,550	\$26,824,362
Operating Expenses	3,002,806	4,010,636	4,386,236	3,870,636	3,870,636
Recovered Costs	(1,547,199)	(2,129,955)	(2,129,955)	(2,129,955)	(2,129,955)
Capital Equipment	1,519,045	652,000	1,019,268	895,000	895,000
Capital Projects ⁶	56,797,439	65,879,740	257,786,068	70,747,419	69,942,607
Total Expenditures	\$81,766,773	\$92,993,055	\$285,642,251	\$99,402,650	\$99,402,650
Transfers Out:					
General Fund (10001) ⁷	\$1,125,000	\$1,400,000	\$1,400,000	\$1,400,000	\$1,400,000
Land Development Services (40200)8	0	0	208,796	0	0
Total Transfers Out	\$1,125,000	\$1,400,000	\$1,608,796	\$1,400,000	\$1,400,000
Total Disbursements	\$82,891,773	\$94,393,055	\$287,251,047	\$100,802,650	\$100,802,650
Ending Balance ⁹	\$192,147,379	\$0	\$0	\$0	\$0
Tax Rate Per \$100 of Assessed Value	\$0.0325	\$0.0325	\$0.0325	\$0.0325	\$0.0325

¹ In FY 2022, an amount of \$93.4 million in Economic Development Authority (EDA) Bonds was issued to support the construction of the Stormwater/Wastewater Facility to consolidate operations and maximize efficiencies between the Stormwater and Wastewater Divisions.

² Interest on Investments revenue represents interest earned associated with the Stormwater/Wastewater Facility project.

³ Represents previously approved Virginia Department of Environmental Quality (VDEQ) Stormwater Local Assistance Fund (SLAF) grants to support stream and water quality improvement projects. An amount of \$2,967,180 was received in FY 2022 and an amount of \$629,613 is anticipated in FY 2023 and beyond.

⁴ Reflects revenues collected through the land development process that will support tree preservation and planting projects in FY 2023.

⁵ Miscellaneous revenues in FY 2022 represent an amount of \$195,570 received as a reimbursement from the Metropolitan Washington Council of Governments for emergency flood response projects, an amount of \$27,250 collected in civil penalties, and an amount of \$24,340 received from the sale of capital equipment. In addition, an amount of \$81,000 is carried forward to FY 2023 to support the Paul Springs Stream Restoration project at Hollin Hills. The existing pipes will be replaced, and the Virginia Department of Transportation (VDOT) has agreed to reimburse Fairfax County for expenses up to \$81,000.

⁶ In order to account for revenues and expenditures in the proper fiscal year, audit adjustments were reflected as an increase of \$63,612.94 to FY 2022 Capital Projects to record expenditure accruals. This impacted the amount carried forward resulting in a decrease of \$63,612.94 to the FY 2023 Revised

Fund 40100: Stormwater Services

Budget Plan. The projects affected by this adjustment were 2G25-006-000, Stormwater Regulatory Program, and SD-000031, Stream and Water Quality Improvements. The Annual Comprehensive Financial Report (ACFR) reflects all audit adjustments in FY 2022. Details of the audit adjustments were included in the FY 2023 Third Quarter Package.

⁷ Funding in the amount of \$1,400,000 is transferred to the General Fund to partially offset central support services supported by the General Fund, which benefit Fund 40100. These indirect costs include support services such as Human Resources, Purchasing, Budget and other administrative services.

⁸ Funding in the amount of \$208,796 was transferred to Fund 40200, Land Development Services, to reflect all revenues and expenditures associated with civil penalty activities in the new Special Revenue fund.

⁹ Capital projects are budgeted based on the total project costs. Most projects span multiple years, from design to construction completion. Therefore, funding for capital projects is carried forward each fiscal year, and ending balances fluctuate, reflecting the carryover of these funds.

SUMMARY OF CAPITAL PROJECTS

D	Total Project	FY 2022 Actual	FY 2023 Revised	FY 2024 Advertised	FY 2024 Adopted
Project CAP/VCAP Grant Contribution to	Estimate	Expenditures	Budget	Budget Plan	Budget Plan
NVSWCD (2G25-011-000)	\$250,000	\$0.00	\$0.00	\$250,000	\$250,000
Conveyance System Inspection/Development					
(2G25-028-000)	16,725,000	1,643,450.33	5,090,929.65	3,000,000	3,000,000
Conveyance System Rehabilitation					
(SD-000034)	72,034,135	6,044,388.77	11,878,259.71	7,000,000	7,000,000
Dam and Facility Maintenance (2G25-031-000)	41,194,841	5,652,284.47	11,770,027.95	6,000,000	6,000,000
Dam Safety and Facility Rehabilitation (SD-000033)	68,576,104	5,039,029.28	12,188,745.52	11,000,000	11,000,000
Debt Service for					
Stormwater/Wastewater Facility (2G25-117-000)	13,358,875	1,293,366.22	7,885,633.78	4,179,875	4,179,875
Emergency and Flood Response	10,000,010	1,233,300.22	1,000,000.10	4,173,073	4,173,073
Projects (SD-000032)	43,881,661	1,263,804.43	20,389,681.87	7,000,000	7,000,000
Enterprise Asset Management-Work Order System (SD-000044)	3,040,000	349,952.00	2,050,048.00	640,000	640,000
Flood Prevention-Huntington Area-2012	44.750.000	400,000,00	0.400.740.00	٥	0
(SD-000037) Lake Accotink Dredging (SD-000041)	41,750,000 5,000,000	199,282.02 816,946.24	2,460,742.22 3,606,866.14	0	0
NVSWCD Contributory (2G25-007-000)	7,139,388	554,811.00	609,346.00	609,346	609,346
Occoquan Monitoring Contributory	7,139,300	554,611.00	009,340.00	009,340	009,340
(2G25-008-000)	1,940,079	177,799.00	183,437.00	189,438	189,438
Stormwater Allocation to Towns (2G25-027-000)	8,494,829	839,132.79	1,054,987.13	1,250,000	1,250,000
Stormwater Civil Penalties Fees					
(2G25-119-000)	4,204	4,204.03	0.00	0	0
Stormwater Proffers (2G25-032-000)	56,500	2,500.00	54,000.01	0	0
Stormwater Regulatory Program (2G25-006-000)	68,014,584	3,083,566.07	8,337,212.29	4,000,000	4,000,000
Stormwater/Wastewater Facility (SD-000039)	102,270,933	12,048,546.30	82,119,862.28	0	0
Stream and Water Quality Improvements (SD-000031)	280,302,473	17,160,729.68	86,559,775.25	25,628,760	24,823,948
Towns Grant Contribution (2G25-029-000)	5,805,976	600,097.34	1,306,485.83	0	0
Tree Preservation and Plantings	0,000,310	000,037.34	1,000,700.00	U	Ü
(2G25-030-000)	339,499	23,548.79	240,027.57	0	0
Total	\$780,179,081	\$56,797,438.76	\$257,786,068.20	\$70,747,419	\$69,942,607

Fairfax County 2023 MS4 Program Plan and Annual Report

Appendix R2

List of All County Lands and Applicable Acreage on Which Nutrients Are Applied to More Than One Contiguous Acre and Status of Implementation of Nutrient Management Plans

NMP Annual Report - Appendix R2

of Facilities/Fields: 177

Total Acreage: 998.99 acres Acreage Covered: 998.99 acres

Percent Covered: 100.00%

Facility	NMP ID	Acres	Longitude	Latitude	NMP Completed
Alabama Drive Park	NMP-014-520	1.41	-77.3999023	38.96794891	Yes
Alabama Drive Park	NMP-014-329	1.48	-77.3998032	38.96947098	Yes
Annandale HS	NMP-018-171	2.41	-77.2110967	38.82265292	Yes
Baron Cameron Park	NMP-023-333	1.15	-77.3361206	38.97399139	Yes
Baron Cameron Park	NMP-023-336	1.66	-77.3386765	38.97761154	Yes
Baron Cameron Park	NMP-023-292	1.58	-77.3364182	38.97502899	Yes
Baron Cameron Park	NMP-023-330	1.58	-77.3366089	38.97605133	Yes
Baron Cameron Park	NMP-023-523	1.24	-77.3361588	38.97740936	Yes
Baron Cameron Park	NMP-023-334	1.25	-77.3371735	38.97491074	Yes
Baron Cameron Park	NMP-023-522	1.68	-77.33741	38.97615051	Yes
Baron Cameron Park	NMP-023-335	1.59	-77.3378067	38.97771835	Yes
Beulah Park	NMP-027-413	1.52	-77.1553803	38.76099014	Yes
Beulah Park	NMP-027-414	1.32	-77.1557922	38.76156998	Yes
Blake Lane Park	NMP-028-273	1.76	-77.2936707	38.87582016	Yes
Braddock Park	NMP-031-488	1.44	-77.4105911	38.82904053	Yes
Braddock Park	NMP-031-489	1.41	-77.4108963	38.82802963	Yes
Braddock Park	NMP-031-484	1.43	-77.4087219	38.82645035	Yes
Braddock Park	NMP-031-485	1.45	-77.4085007	38.82712936	Yes
Braddock Park	NMP-031-548	1.43	-77.4072495	38.82738113	Yes
Braddock Park	NMP-031-487	1.42	-77.4078217	38.82828903	Yes
Burke Center	NMP-038-113	1.36	-77.2776343	38.78312235	Yes
Burke Lake GC	NMP-039-300	64.54	-77.308956	38.76459158	Yes
Centreville HS	NMP-051-173	2.39	-77.40886	38.82526225	Yes
Chandon Park	NMP-052-525	1.17	-77.3972931	38.95932007	Yes
Chantilly HS	NMP-053-175	2.48	-77.4078236	38.87864363	Yes
Clarks Crossing	NMP-058-526	2.79	-77.2873077	38.92235184	Yes
Clermont Park	NMP-061-417	1.29	-77.1045609	38.79301071	Yes
Collingwood Park	NMP-065-423	1.17	-77.0520325	38.73514938	Yes
Collingwood Park	NMP-065-422	1.62	-77.0533218	38.73522186	Yes
Colvin Run ES	NMP-067-375	1.13	-77.2655258	38.94727441	Yes
Colvin Run ES	NMP-067-386	1.10	-77.2660346	38.94762316	Yes
Cub Run ES	NMP-071-442	1.68	-77.4581236	38.86444235	Yes
Cunningham	NMP-072-353	1.81	-77.2510605	38.89162064	Yes
Dowden Terrace Park	NMP-077-387	1.08	-77.1281281	38.84070969	Yes
Dulles Corner Park	NMP-079-527	2.03	-77.4275589	38.951931	Yes
Dunn Loring Center	NMP-080-540	1.49	-77.2276416	38.89638369	Yes
E.C. Lawrence Park	NMP-081-290	1.36	-77.4358673	38.85747147	Yes
E.C. Lawrence Park	NMP-081-291	1.73	-77.4384384	38.8588295	Yes
E.C. Lawrence Park	NMP-081-496	1.39	-77.438652	38.86101151	Yes
Eakin Community Park	NMP-083-388	2.66	-77.2398834	38.85210037	Yes
Edison HS	NMP-085-177	2.22	-77.1315797	38.7808758	Yes
Fairfax HS	NMP-086-230	1.71	-77.2892515	38.86128118	Yes
Fairfax HS	NMP-086-231	1.76	-77.2881681	38.86187167	Yes

Date Printed: 9/1/2023 Page 1 of 4

Falls Church HS NMP-090-233	Facility	NMP ID	Acres	Longitude	Latitude	NMP Completed
Filent Hill ES NMP-091-611 1.38 -77.2860574 88.29662842 Yes Front Hunt Park NMP-098-6124 1.07 -77.70675736 38.778394833 Yes Franconia District NMP-100-427 1.54 -77.1623754 38.789313116 Yes Franconia District NMP-100-313 1.65 -77.1623745 38.789133116 Yes Franconia District NMP-100-313 1.65 -77.1623764 38.789030964 Yes Franchina District NMP-100-313 1.65 -77.1623764 38.789030964 Yes Franchina District NMP-100-324 1.00 -77.1629374 38.789030964 Yes Franchina Farm Park NMP-102-324 1.00 -77.1629374 38.3890120056 Yes Fred Crabtree Park NMP-102-324 1.00 -77.2287848 38.91027056 Yes Frededom Hill ES NMP-116-653 1.19 -77.2287848 38.91097076 Yes Great Falis Grange NMP-111-6161 1.39 -77.328795 38.99913005 Yes Great Falis Grange NMP-114-618 1.54 -77.2851563 38.99921036 Yes Great Falis Nike NMP-115-537 1.59 -77.3287063 38.99921036 Yes Great Falis Nike NMP-115-535 2.15 -77.3286168 38.99931305 Yes Great Falis Nike NMP-115-205 1.56 -77.3286285 38.99931305 Yes Greenbriar Park NMP-117-202 1.84 -77.405093 38.86643937 Yes Greenbriar Park NMP-117-325 1.06 -77.71246393 38.86639354 Yes Greenbriar Park NMP-119-302 1.19 -77.1164931 38.77080794 Yes Grist Mill Park NMP-119-302 1.10 -77.71164931 38.77080794 Yes Grist Mill Park NMP-120-431 2.77 -77.1164931 38.77080794 Yes Grist Mill Park NMP-124-315 1.63 -77.11009 38.77080794 Yes Grist Mill Park NMP-124-315 1.63 -77.11009 38.77080794 Yes Grist Mill Park NMP-124-315 1.63 -77.11009 38.77080794 Yes GW RecCenter NMP-125-61 1.97 -77.71164932 38.77080794 Yes GW RecCenter NMP-125-81 1.97 -77.71164932 38.77080794 Yes Herricon NMP-125-81 1.97 -77.71164932 38.77087994 Yes Herricon NMP-125-81 1.97 -77.71164932 38.77087994 Yes Herricon NMP-125-81 1.97 -77.711						
Fort Hunt Park Firanconia District NMP-100-427 1.54 7-71.627579 38.78981833 Yes Franconia District NMP-100-427 1.54 7-71.627579 38.78981833 Yes Franconia District NMP-100-426 1.57 7-71.629334 38.78913116 Yes Franconia District NMP-100-324 1.00 7-71.4159938 38.91250956 Yes Fred Crabtree Park Fred Crabtree Park Fred Crabtree Park NMP-105-295 1.75 7-73.613856 38.91250951 Yes Fred Crabtree Park NMP-105-295 1.75 7-73.613856 38.91255951 Yes Fred Crabtree Park Fred Crabtr	Flint Hill ES					
Franconia District NMP-100-427 1.54 -77.1627579 8.8.78884833 Ves Franconia District NMP-100-426 1.57 -77.1623764 38.788013116 Ves Franconia District NMP-100-313 1.65 -77.1623764 38.78800964 Ves Franconia District NMP-100-313 1.65 -77.1623764 38.78800964 Ves Franconia District NMP-100-314 1.00 -77.4159088 38.91220856 Ves Franconia District NMP-100-324 1.00 -77.4159088 38.91220856 Ves Freedom Hill ES NMP-106-653 1.19 -77.287848 38.91097076 Ves Grand Hampton NMP-112-616 1.39 -77.2887868 38.91097076 Ves Grand Hill ES NMP-106-653 1.19 -77.2872878 38.99913805 Ves Great Falls Grange NMP-114-617 1.53 -77.287295 38.99913805 Ves Great Falls Grange NMP-114-618 1.54 -77.287295 38.99913805 Ves Great Falls Grange NMP-114-518 1.59 -77.3827086 38.99033955 Ves Great Falls Nike NMP-115-537 1.59 -77.3287086 38.99033955 Ves Great Falls Nike NMP-115-535 2.15 -77.3254166 38.99053955 Ves Great Falls Nike NMP-115-505 1.56 -77.286288 38.99176055 Ves Great Falls Nike NMP-115-506 1.56 -77.286288 38.99176055 Ves Greenbriar Park NMP-117-502 1.84 -77.405903 38.86544037 Ves Greenbriar Park NMP-117-302 1.66 -77.4059563 38.8664037 Ves Greenbriar Park NMP-117-325 1.06 -77.4045563 38.866711121 Ves Greenbriar Park NMP-110-432 2.16 -77.1164932 38.77308794 Ves Griest Mill Park NMP-120-431 2.77 -77.1164932 38.70952988 Ves Grist Mill Park NMP-120-431 2.77 -77.1164932 38.70952988 Ves Grist Mill Park NMP-120-131 1.76 -77.13533 38.700939 Ves GW RecCenter NMP-124-314 1.50 -77.0909524 38.72888397 Ves GW RecCenter NMP-13-146 1.13 -77.1917114 38.7531809397 Ves GW RecCenter NMP-13-460 1.57 -77.73533 38.988213 Ves Hendon NS NMP-135-60 1.57 -77.1927414 38.76227188 Ves Hendon NS NMP-135-60 1.59 -77.193577 38.763604 Ves Hendon NS NMP-135-840 1.67 -77.193577 38.763604 Ves Hendon NS NMP-135-840 1.67 -77.193579 38.898331 Ves Hendon NS NMP-135-840 1.67 -77.193579 38.898331 Ves NMP-135-840 1.67 -77.193579 38.89659792 Ves Hendon NS NMP-135-840 1.00 -77.193579 38.89057992 Ves Hendon NS NMP-135-840 1.00 -77.193579 38.89057992 Ves Hendon NS NMP-135-840 1.00 -77.193579 38						
Franconia District NMP-100-426 NMP-100-313 NMP-100-313 NMP-100-314 NMP-100-314 NMP-100-314 NMP-100-315 NMP-110-616 NMP-110-616 NMP-110-617 NMP-110-616 NMP-110-617 NMP-110-617 NMP-110-617 NMP-110-617 NMP-110-617 NMP-110-618 NMP-111-618 NMP-110-617 NMP-110-618						
Francial District NMP-100-313 1.65 -77.1623764 8.78800964 Yes Fred Crabtree Park NMP-102-324 1.00 -77.4159308 38.312220855 Yes Fred Crabtree Park NMP-105-295 1.75 -77.361386 38.91225991 Yes Freedorn Hill ES NMP-106-653 1.19 -77.2287848 38.91097076 Yes Grand Hampton NMP-112-616 1.39 -77.2287848 38.91097076 Yes Grand Hampton NMP-112-616 1.39 -77.287285 38.99913805 Yes Great Falls Grange NMP-114-617 1.53 -77.287295 38.99913805 Yes Great Falls Grange NMP-114-618 1.54 -77.2851563 38.99921036 Yes Great Falls Nike NMP-115-537 1.59 -77.3287808 38.99913805 Yes Great Falls Nike NMP-115-535 1.59 -77.32824166 38.99033995 Yes Great Falls Nike NMP-115-206 1.56 -77.43258268 38.99913805 Yes Great Falls Nike NMP-115-206 1.56 -77.43258288 38.99033995 Yes Great Falls Nike NMP-117-502 1.84 -77.4059003 38.86544037 Yes Greenbriar Park NMP-120-421 1.60 -77.4035568 38.380939394 Yes Grist Mill Park NMP-120-431 1.76 -77.1164932 38.77030794 Yes Grist Mill Park NMP-120-431 1.76 -77.1164932 38.7005794 Yes Grist Mill Park NMP-120-431 1.76 -77.115093 38.7005794 Yes Grist Mill Park NMP-120-431 1.76 -77.115093 38.7005794 Yes Grist Mill Park NMP-120-431 1.70 -77.37533 38.70007919 Yes Grist Mill Park NMP-135-461 1.81 -77.1917114 38.70536665 Yes Herndon HS NMP-130-610 1.97 -77.37533 38.70007919 Yes Hoose Road Park NMP-135-461 1.81 -77.71517912 38.7053084 Yes Hoose Road Park NMP-135-461 1.81 -77.7151792 38.70520876 Yes Herndon HS NMP-135-461 1.81 -77.7151792 38.70520877 Yes						
Franklin Farm Park Freed Crabtree Park NMP-105-295 1.75 7-77.3613586 38.91220856 Yes Freedom Hill ES NMP-106-653 1.19 7-77.2287843 38.91097076 Yes Grand Hampton NMP-112-616 1.39 7-77.3606873 39.00638962 Yes Great Falls Grange NMP-114-617 1.53 7-77.2887285 38.99931036 Yes Great Falls Grange NMP-114-618 1.54 7-77.28151663 38.99921036 Yes Great Falls Nike NMP-115-537 1.59 7-77.32851663 38.99921036 Yes Great Falls Nike NMP-115-537 1.59 7-77.32861285 38.99921036 Yes Great Falls Nike NMP-115-555 2.15 7-77.3286285 38.9993176025 Yes Great Falls Nike NMP-115-296 1.56 7-77.3286285 38.9993176025 Yes Great Falls Nike NMP-115-200 1.38 7-77.4035568 38.99039395 Yes Great Falls Nike NMP-117-500 1.38 7-77.4035568 38.86593954 Yes Greenbriar Park NMP-117-500 1.38 7-77.4035568 38.86593954 Yes Greenbriar Park NMP-117-500 1.38 7-77.4035568 38.86711121 Yes Greenbriar Park NMP-117-500 1.38 7-77.1150818 38.77008794 Yes Gries Mill Park NMP-120-432 2.16 7-77.1150818 38.77008794 Yes Grist Mill Park NMP-120-431 7.77 7-77.1164932 38.77008794 Yes Grist Mill Park NMP-120-431 1.76 7-77.1090524 38.77008676 Yes GW RecCenter NMP-124-315 1.63 7-77.1090524 38.72883997 Yes GW RecCenter NMP-124-314 1.50 7-77.193256 38.8721889 Yes GW RecCenter NMP-135-461 1.81 7-77.1917114 38.7636034 Yes Hones Road Park NMP-135-461 1.81 7-77.1917114 38.7636034 Yes Hones Road Park NMP-135-401 NMP-135-042 1.77 7-77.1160257 38.763679 Yes Hones Road Park NMP-135-041 1.70 7-77.1932576 38.876507 Yes Hones Road Park NMP-135-041 1.70 7-77.1932576 38.8705979 Yes Hones Road Park NMP-135-042 1.77 7-77.160159 38.8705979 Yes Hones Road Park NMP-145-043 1.77 7-77.160159 38.8705979 Yes Hones Road Park NMP-145-044 1.01 7-77.228783 38.8050939 Yes Lake Barddock SS NMP-135-042 1.77 7-77.160159 38.8705979 Yes Lake Barddock Park NMP-160-285 1.83 1.77 7-77.180818 38.905999 Yes Lake Barddock Park NMP-160-285 1.83 1.77 1.77.1009052 38.805999 Yes Lake Barddock Park NMP-160-238 1.40 7-77.1935570 38.8059999 Yes Lake Barddock Park NMP-160-238 1.40 7-77.1935570 38.8059999 Yes Lake Barddock Park N						
Freed Charkee Park Freedom Hill ES NMP-106-653 1.75 -77.3613586 38.91259551 Yes Freedom Hill ES NMP-106-653 1.19 -77.287848 38.9107076 Yes Grand Hampton NMP-112-616 1.39 -77.3605873 39.00638962 Yes Great Falls Grange NMP-114-617 1.53 -77.287159 38.99913805 Yes Great Falls Grange NMP-114-618 1.54 -77.2851563 38.99913805 Yes Great Falls Nike NMP-115-537 1.59 -77.3287866 38.99049464 Yes Great Falls Nike NMP-115-535 2.15 -77.3287866 38.99039355 Yes Great Falls Nike NMP-115-206 1.56 -77.3286285 38.89913805 Yes Great Falls Nike NMP-115-206 1.56 -77.3286285 38.89913805 Yes Greenbriar Park NMP-117-500 1.38 -77.4050903 38.86544037 Yes Greenbriar Park NMP-117-500 1.38 -77.405568 38.86693954 Yes Greenbriar Park NMP-117-500 1.38 -77.405568 38.86693954 Yes Greenbriar Park NMP-117-255 1.66 -77.4045563 38.86711121 Yes Greenbriar Park NMP-119-302 61.50 -77.4045563 38.86711121 Yes Greenbriar Park NMP-119-302 61.50 -77.415432 38.77308794 Yes Grist Mill Park NMP-10-432 2.16 -77.1150818 38.77308794 Yes Grist Mill Park NMP-120-431 2.77 -77.1150818 38.77080794 Yes Grist Mill Park NMP-120-431 2.77 -77.116432 38.70952988 Yes Grist Mill Park NMP-124-315 1.63 -77.40009 38.7296687 Yes GW RecCenter NMP-124-315 1.63 -77.40009 38.7296687 Yes Wes Wes Wes Wes Wes Wes Wes Wes Wes W						
Freedom Hill ES NMP-106-653 1.19 -77.2287848 38.91097076 Yes Grand Hampton NMP-112-616 1.39 -77.3267847 39.00638962 Yes Great Falls Grange NMP-114-617 1.53 -77.287295 39.00638962 Yes Great Falls Grange NMP-114-618 1.54 -77.287295 38.99913805 Yes Great Falls Grange NMP-114-618 1.54 -77.287295 38.99913805 Yes Great Falls Nike NMP-115-537 1.59 -77.3287086 38.999049464 Yes Great Falls Nike NMP-115-535 2.15 -77.3287086 38.99903955 Yes Great Falls Nike NMP-115-296 1.56 -77.3286285 38.999138025 Yes Great Falls Nike NMP-115-296 1.56 -77.3286285 38.99178025 Yes Greenbriar Park NMP-117-502 1.84 -77.4059003 38.86540377 Yes Greenbriar Park NMP-117-500 1.38 -77.4059056 38.86540377 Yes Greenbriar Park NMP-117-502 1.84 -77.4059056 38.86540377 Yes Greenbriar Park NMP-117-325 1.06 -77.4045565 38.86540374 Yes Greenbriar Park NMP-119-302 6.5150 -77.1214129 37.7387349 Yes Greenbriar Park NMP-10-20-432 2.16 -77.115081 38.71086884 Yes Grist Mill Park NMP-120-431 2.77 -77.1164932 38.7052588 Yes Grist Mill Park NMP-120-431 2.77 -77.1164932 38.7052588 Yes Grist Mill Park NMP-120-281 1.76 -77.13533 38.71007919 Yes GW RecCenter NMP-124-314 1.50 -77.0900524 38.7286676 Yes Hayfield SS NMP-128-183 2.53 -77.1411434 38.7286665 Yes Hayfield SS NMP-128-183 2.53 -77.1411434 38.7283887 Yes Hooes Road Park NMP-135-461 1.81 -77.1971714 38.76321788 Yes Hooes Road Park NMP-135-461 1.81 -77.1971714 38.76321788 Yes Hooes Road Park NMP-135-461 1.81 -77.1971714 38.76321788 Yes Hooes Road Park NMP-135-461 1.60 -77.1935577 38.76322992 Yes Hefferson GC NMP-144-355 1.27 -77.1932526 38.76137924 Yes Hooes Road Park NMP-135-401 1.60 -77.12515762 38.7839301 Yes Hooes Road Park NMP-135-401 1.60 -77.12515762 38.7839301 Yes Hooes Road Park NMP-135-281 1.38 -77.1935577 38.78222992 Yes Hefferson HS NMP-135-281 1.27 -77.13151762 38.889507 Yes Lake Fairfax Park NMP-160-286 1.43 -77.2285781 38.80559301 Yes Lake Fairfax Park NMP-160-286 1.43 -77.2285781 38.80559301 Yes Lake Fairfax Park NMP-160-286 1.43 -77.2285782 38.80550311 Yes Lake Fairfax Park NMP-162-339 1.69 -77.3						
Grand Hampton NMP-112-616 1.39 -77.3606873 39.00638962 Yes Great Falls Grange NMP-114-617 1.53 -77.287295 38.9913805 Yes Great Falls Grange NMP-114-618 1.54 -77.2851563 38.99912036 Yes Great Falls Nike NMP-115-537 1.59 -77.3287086 38.999013955 Yes Great Falls Nike NMP-115-535 2.15 -77.3287086 38.99003955 Yes Great Falls Nike NMP-115-535 2.15 -77.3287086 38.99003955 Yes Great Falls Nike NMP-115-529 1.56 -77.3287086 38.99013955 Yes Great Falls Nike NMP-115-529 1.56 -77.3287086 38.990176025 Yes Greenbriar Park NMP-117-502 1.84 -77.4055093 38.8654037 Yes Greenbriar Park NMP-117-502 1.84 -77.4055093 38.8654037 Yes Greenbriar Park NMP-117-502 1.84 -77.4055663 38.86693954 Yes Greenbriar Park NMP-117-325 1.06 -77.405563 38.86693954 Yes Greenbriar Park NMP-119-302 61.50 -77.1150818 38.77038794 Yes Greenbriar Park NMP-120-432 2.16 -77.1150818 38.71086884 Yes Grist Mill Park NMP-120-431 2.77 -77.1150818 38.71086884 Yes Grist Mill Park NMP-120-431 2.77 -77.1150818 38.71086884 Yes Grist Mill Park NMP-120-431 1.76 -77.1150818 38.71086884 Yes Grist Mill Park NMP-120-431 1.76 -77.1150818 38.71086887 Yes GW RecCenter NMP-124-315 1.63 -77.1009 38.72906876 Yes GW RecCenter NMP-124-314 1.50 -77.0990524 38.72883987 Yes Hayfield SS NMP-18-183 2.53 -77.1141434 38.75186665 Yes Hendon HS NMP-130-610 1.97 -77.37353 38.988213 Yes Hooes Road Park NMP-135-460 1.65 -77.1927414 38.76361084 Yes Hooes Road Park NMP-135-284 1.70 -77.1935276 38.76137924 Yes Hooes Road Park NMP-135-80 1.65 -77.1927414 38.76361084 Yes Hooes Road Park NMP-135-80 1.65 -77.1927419 38.76227929 Yes Idviwood Park NMP-135-401 1.06 -77.1691249 38.76227929 Yes Idviwood Park NMP-135-401 1.06 -77.1935576 38.8063991 Yes Idviwood Park NMP-135-401 1.06 -77.1691249 38.76137924 Yes Idviwood Park NMP-135-404 1.07 -77.2239318 38.905992 Yes Idviwood Park NMP-155-283 1.38 -77.2268679 38.8063991 Yes Idviwood Park NMP-160-286 1.43 -77.7229318 38.905992 Yes Idviwood Park NMP-160-286 1.43 -77.7208668 38.905992 Yes Idvike Park NMP-160-286 1.43 -77.7208669 38.9059992 Yes Idvike Park NMP-16						
Great Falls Grange NMP-114-617 1.53 7-77.877295 38.99913805 Yes Great Falls Grange NMP-114-618 1.54 77.2851563 38.99921036 Yes Great Falls Nike NMP-115-537 1.59 77.3287086 38.999049464 Yes Great Falls Nike NMP-115-535 1.59 77.3287086 38.99049464 Yes Great Falls Nike NMP-115-5296 1.56 77.3286285 38.9916025 Yes Great Falls Nike NMP-117-502 1.84 77.4055093 38.86544037 Yes Greenbriar Park NMP-117-500 1.38 77.4055083 38.86544037 Yes Greenbriar Park NMP-117-900 1.38 77.4055083 38.86693954 Yes Greenbriar Park NMP-117-925 1.66 77.4055083 38.86693954 Yes Greenbriar Park NMP-117-325 1.66 77.4055083 38.86693954 Yes Greenbriar Park NMP-119-302 61.50 77.1150813 38.7036884 Yes Grist Mill Park NMP-120-431 2.77 77.1164932 38.7035988 Yes Grist Mill Park NMP-120-431 1.76 77.1150813 38.7035988 Yes Grist Mill Park NMP-120-431 1.63 77.10009 38.72906876 Yes GW RecCenter NMP-124-315 1.63 77.10009 38.72906876 Yes GW RecCenter NMP-124-314 1.50 77.0990524 38.7288397 Yes Hayfield SS NMP-138-461 1.81 77.191714 38.76361084 Yes Herndon HS NMP-135-461 1.81 77.191714 38.76361084 Yes Hooes Road Park NMP-135-480 1.65 77.1927414 38.7621788 Yes Hooes Road Park NMP-135-840 1.65 77.1927414 38.76227188 Yes Hooes Road Park NMP-135-840 1.65 77.1927414 38.76227188 Yes Hooes Road Park NMP-135-840 1.65 77.1927514 38.76222992 Yes Hooes Road Park NMP-135-840 1.65 77.192764 38.76222992 Yes Hooes Road Park NMP-135-840 1.65 77.192576 38.76137924 Yes Hooes Road Park NMP-135-840 1.65 77.192577 38.895931 Yes Hooes Road Park NMP-144-355 1.27 77.121028 38.8950792 Yes Hooes Road Park NMP-145-041 1.06 77.1036579 38.8959792 Yes Hole Freson HS NMP-148-06 2.25 77.7610249 38.8905792 Yes Hole Braddock Park NMP-162-85 1.83 77.203609 38.895999 Yes Lake Braddock Park NMP-162-381 1.67 77.2293818 38.995990 Yes Lake Braddock Park NMP-162-381 1.69 77.329388 38.99604868 Yes Lake Braddock Park NMP-162-337 1.69 77.3138786 38.99604868 Yes Lake Braddock Park NMP-162-337 1.69 77.3138786 38.99604868 Yes Lake Fairfax Park NMP-162-337 1.69 77.3138786 38.99604688 Yes Lake Fairfax Park NM						
Great Falls Grange NMP-114-618 1.54 -77.2851563 38.99921036 Yes Great Falls Nike NMP-115-537 1.59 -77.3287086 38.99049464 Yes Great Falls Nike NMP-115-296 1.56 -77.3286285 38.99105955 Yes Great Falls Nike NMP-117-502 1.84 -77.4050903 38.86544037 Yes Greenbriar Park NMP-117-502 1.84 -77.4050508 38.866493954 Yes Greenbriar Park NMP-117-325 1.06 -77.4055088 38.86540375 Yes Greenbriar Park NMP-117-322 1.06 -77.4055088 38.86511121 Yes Greenbriar Park NMP-117-322 1.06 -77.4150818 38.71086884 Yes Greenbriar Park NMP-117-322 1.06 -77.1150818 38.71086884 Yes Greenbriar Park NMP-117-322 2.16 -77.1150818 38.71086884 Yes Grist Mill Park NMP-120-432 2.16 -77.1150818 38.71007894 Yes Grist Mill Par						
Great Falls Nike NMP-115-537 1.59 -77.3287086 38.99049464 Yes Great Falls Nike NMP-115-535 2.15 -77.3287086 38.99049464 NMP-115-535 2.15 -77.3287085 38.9915025 Yes Greenbriar Park NMP-117-502 1.84 -77.4055093 38.8654037 Yes Greenbriar Park NMP-117-502 1.84 -77.4055083 38.8664037 Yes Greenbriar Park NMP-117-502 1.84 -77.4055083 38.8664037 Yes Greenbriar Park NMP-117-502 1.95 -77.4035568 38.86693954 Yes Greenbriar Park NMP-117-325 1.06 -77.4035563 38.86711121 Yes Greendale GC NMP-119-302 61.50 -77.1214129 38.77308794 Yes Greenbriar Park NMP-120-432 2.16 -77.1150818 38.71086884 Yes Grist Mill Park NMP-120-431 2.77 -77.1164932 38.70952988 Yes Grist Mill Park NMP-120-281 1.76 -77.115033 38.71007919 Yes GW RecCenter NMP-124-315 1.63 -77.1007919 Yes GW RecCenter NMP-124-315 1.63 -77.1007919 Yes GW RecCenter NMP-124-314 1.50 -77.0990524 38.72883987 Yes Hayfield SS NMP-128-183 2.53 -77.1411434 38.75186665 Yes Hayfield SS NMP-128-183 2.53 -77.1411434 38.75186665 Yes Hayfield SS NMP-135-461 1.81 -77.1917114 38.76361084 Yes Hooes Road Park NMP-135-461 1.81 -77.1917114 38.76361084 Yes Hooes Road Park NMP-135-840 1.65 -77.1937514 38.76321788 Yes Hooes Road Park NMP-135-84 1.70 -77.1935577 38.76222992 Yes Hooes Road Park NMP-135-284 1.70 -77.1935577 38.76222992 Yes Jefferson HS NMP-148-355 1.27 -77.213028 38.8905792 Yes Jefferson HS NMP-148-351 4.20 -77.12151762 38.890597 Yes Jefferson HS NMP-148-306 2.25 -77.1601249 38.82027604 Yes Key MS NMP-148-306 2.25 -77.1602159 38.89136577 Yes Key MS NMP-154-044 1.67 -77.1202751 38.7813940 Yes Lake Braddock Park NMP-150-286 1.43 -77.2208018 38.905498 Yes Lake Braddock Park NMP-160-285 1.83 -77.20809 38.8075997 Yes Lake Braiddock Park NMP-162-337 1.69 -77.3187866 38.9563911 Yes Lake Braiddock Park NMP-162-337 1.69 -77.3187866 38.9563911 Yes Lake Braiddock Park NMP-162-338 1.69 -77.3187866 38.9563911 Yes Lake Braiddock Park NMP-162-338 1.69 -77.3187866 38.9563911 Yes Lake Braiddock Park NMP-162-338 1.69 -77.3187866 38.9500468 Yes Lake Braidray Park NMP-162-337 1.69 -77.3187866 38.9500468	_					
Great Falls Nike NMP-115-535 2.15 -77.3254166 38.99053955 Yes Great Falls Nike NMP-115-526 1.56 -77.3286285 38.99176025 Yes Greenbriar Park NMP-117-500 1.84 -77.4050903 38.86544037 Yes Greenbriar Park NMP-117-500 1.38 -77.4035568 38.86693954 Yes Greenbriar Park NMP-117-500 61.50 -77.4045563 38.86693954 Yes Greenbriar Park NMP-117-325 1.06 -77.4045563 38.86711121 Yes Greendale GC NMP-119-302 61.50 -77.1214129 38.77308794 Yes Grist Mill Park NMP-120-431 2.77 -77.1164932 38.7086884 Yes Grist Mill Park NMP-120-431 2.77 -77.1164932 38.70952988 Yes Grist Mill Park NMP-120-431 1.76 -77.1150813 38.71007919 Yes GW RecCenter NMP-124-315 1.63 -77.10009 38.72906876 Yes GW RecCenter NMP-124-314 1.50 -77.0990524 38.72883987 Yes GW RecCenter NMP-124-314 1.50 -77.0990524 38.72883987 Yes Herndon HS NMP-130-610 1.97 -77.37533 38.98213 Yes Herndon HS NMP-135-461 1.81 -77.1971114 38.76361084 Yes Hooes Road Park NMP-135-461 1.81 -77.1971114 38.76361084 Yes Hooes Road Park NMP-135-284 1.70 -77.1932556 38.76137924 Yes Hooes Road Park NMP-135-284 1.70 -77.1932556 38.8905792 Yes Idylwood Park NMP-135-284 1.70 -77.1935577 38.76222992 Yes Idylwood Park NMP-148-306 2.25 -77.161129 38.89205792 Yes Idylwood Park NMP-148-306 2.25 -77.161129 38.89205792 Yes Idefferson GC NMP-148-306 2.25 -77.161293 38.8905792 Yes Idefferson GC NMP-148-306 2.25 -77.161293 38.8905792 Yes Idefferson GS NMP-148-006 2.25 -77.161293 38.8905792 Yes Idefferson GS NMP-154-044 1.01 -77.2248721 38.9054904 Yes Kilmer MS NMP-154-044 1.01 -77.2248721 38.9054904 Yes Kilmer MS NMP-154-044 1.01 -77.228971 38.80649948 Yes Lake Braddock Park NMP-162-281 1.41 -77.3187866 38.9056931 Yes Lake Braddock Park NMP-162-337 1.69 -77.3187866 38.9056931 Yes Lake Braddock Park NMP-162-338 1.69 -77.329318 38.9056931 Yes Lake Braddock SS NMP-162-339 1.69 -77.3187866 38.9566931 Yes Lake Braddock SS NMP-162-339 1.69 -77.3197868 38.90604868 Yes Lake Fairfax Park NMP-162-337 5.25 -77.3199768 38.90604868 Yes Lake Fairfax Park NMP-162-337 5.25 -77.3199768 38.90604868 Yes Lake Fairfax Park NMP-162-	_					
Great Falls Nike NMP-117-5296 1.56 -77.3286285 38.99176025 Yes Greenbriar Park NMP-117-502 1.84 -77.4050903 38.86544037 Yes Greenbriar Park NMP-117-500 1.84 -77.405563 38.8693954 Yes Greendale CC NMP-119-302 61.50 -77.4124129 38.77308794 Yes Grist Mill Park NMP-120-431 2.77 -77.1150818 38.71037914 Yes Grist Mill Park NMP-120-431 2.77 -77.1164932 38.70952988 Yes Grist Mill Park NMP-120-431 1.76 -77.115033 38.71007919 Yes Grist Mill Park NMP-124-315 1.63 -77.10009 38.7296876 Yes GW RecCenter NMP-124-314 1.50 -77.0990524 38.72883987 Yes Hayfield SS NMP-138-361 1.57 -77.375733 38.72883987 Yes Hayfield SS NMP-130-610 1.97 -77.375733 38.7622118 Yes Hooes Road Park NMP-135-						
Greenbriar Park NMP-117-502 1.84 -77.4050903 38.86544037 Yes Greenbriar Park NMP-117-500 1.38 -77.4035568 38.86693954 Yes Greenbriar Park NMP-117-325 1.06 -77.4045553 38.8611121 Yes Greendale GC NMP-119-302 61.50 -77.1214129 38.77308794 Yes Grist Mill Park NMP-120-432 2.16 -77.1150818 38.71066884 Yes Grist Mill Park NMP-120-281 1.76 -77.1169432 38.70952988 Yes GIST MIII Park NMP-120-281 1.76 -77.113533 38.71007919 Yes GW RecCenter NMP-124-314 1.50 -77.10009 38.72883987 Yes GW RecCenter NMP-124-314 1.50 -77.09090524 38.72883987 Yes Herndon HS NMP-128-183 2.53 -77.1411434 38.75186665 Yes Herndon HS NMP-135-461 1.81 -77.1937514 38.76361084 Yes Hooes Road Park NMP-135-28						
Greenbriar Park NMP-117-500 1.38 -77.4035568 38.86693954 Yes Greenbriar Park NMP-117-325 1.06 -77.4045563 38.86711121 Yes Greendale GC NMP-119-302 61.50 -77.1214129 38.7308794 Yes Grist Mill Park NMP-120-431 2.77 -77.1150818 38.71086884 Yes Grist Mill Park NMP-120-431 2.77 -77.110099 38.7007919 Yes GW RecCenter NMP-124-315 1.63 -77.10009 38.72906876 Yes GW RecCenter NMP-124-314 1.50 -77.0990524 38.72906876 Yes Hayfield SS NMP-136-183 2.53 -77.141143 38.75186665 Yes Herndon HS NMP-130-610 1.97 -77.37533 38.75186665 Yes Hooes Road Park NMP-135-461 1.81 -77.191714 38.7612084 Yes Hooes Road Park NMP-135-2461 1.81 -77.192744 38.76137924 Yes Hooes Road Park NMP-135-2461 <td></td> <td></td> <td></td> <td></td> <td></td> <td></td>						
Greenbriar Park NMP-117-325 1.06 -77.4045563 38.86711121 Yes Greendale GC NMP-119-302 61.50 -77.1214129 38.77308794 Yes Grist Mill Park NMP-120-431 2.77 -77.1164932 38.70952988 Yes Grist Mill Park NMP-120-431 2.77 -77.1164932 38.70905298 Yes Grist Mill Park NMP-120-811 1.76 -77.114933 38.71007919 Yes GW RecCenter NMP-124-315 1.63 -77.10090 38.72906876 Yes GW RecCenter NMP-124-315 1.63 -77.10990524 38.72906876 Yes Hayfield SS NMP-128-183 2.53 -77.1411434 38.75186665 Yes Herndon HS NMP-138-610 1.97 -77.37533 38.988213 Yes Hooes Road Park NMP-135-460 1.65 -77.1927414 38.76227188 Yes Hooes Road Park NMP-135-283 1.38 -77.1932526 38.76137924 Yes Hooes Road Park NMP-135-283						
Greendale GC NMP-119-302 61.50 -77.1214129 38.77308794 Yes Grist Mill Park NMP-120-432 2.16 -77.1150818 38.71086884 Yes Grist Mill Park NMP-120-281 1.76 -77.1150818 38.71007919 Yes GW RecCenter NMP-124-315 1.63 -77.10009 38.72906876 Yes GW RecCenter NMP-124-314 1.50 -77.0990524 38.72883987 Yes Hayfield SS NMP-123-183 2.53 -77.1411434 38.75186665 Yes Herndon HS NMP-136-610 1.97 -77.35733 38.988213 Yes Hooes Road Park NMP-135-461 1.81 -77.191714 38.76361084 Yes Hooes Road Park NMP-135-284 1.70 -77.1937241 38.76227992 Yes Hooes Road Park NMP-135-284 1.70 -77.1932526 38.76137924 Yes Hooes Road Park NMP-143-55 1.2 -77.213762 38.89057922 Yes Hooes Road Park NMP-143-55						
Grist Mill Park NMP-120-432 2.16 -77.1150818 38.71086884 Yes Grist Mill Park NMP-120-431 2.77 -77.1164932 38.70952988 Yes Grist Mill Park NMP-120-281 1.76 -77.1150813 38.71007919 Yes GW RecCenter NMP-124-315 1.63 -77.10009 38.72863987 Yes Hayfield SS NMP-124-314 1.50 -77.0990524 38.72883987 Yes Herndon HS NMP-124-314 1.50 -77.0990524 38.72883987 Yes Hoes Road Park NMP-135-461 1.81 -77.1917114 38.75186665 Yes Hooes Road Park NMP-135-461 1.81 -77.1917114 38.76221188 Yes Hooes Road Park NMP-135-284 1.70 -77.1927414 38.76227188 Yes Hooes Road Park NMP-135-284 1.70 -77.1935256 38.76137924 Yes Hooes Road Park NMP-135-284 1.70 -77.131028 38.89057922 Yes Idylwood Park NMP-14						
Grist Mill Park NMP-120-431 2.77 -77.1164932 38.70952988 Yes Grist Mill Park NMP-120-281 1.76 -77.113533 38.71007919 Yes GW RecCenter NMP-124-315 1.63 -77.10009 38.72906876 Yes GW RecCenter NMP-124-314 1.50 -77.09090524 38.72883987 Yes Hayfield SS NMP-130-610 1.97 -77.37533 38.988213 Yes Hooes Road Park NMP-135-461 1.81 -77.1917114 38.76361084 Yes Hooes Road Park NMP-135-460 1.65 -77.1927414 38.76227188 Yes Hooes Road Park NMP-135-284 1.70 -77.193250 38.76137924 Yes Hooes Road Park NMP-135-283 1.38 -77.193250 38.76227188 Yes Hooes Road Park NMP-144-355 1.27 -77.213028 38.89057922 Yes Hooes Road Park NMP-144-355 1.27 -77.213028 38.8905607 Yes Jefferson HS NMP-164-355<						
Grist Mill Park NMP-120-281 1.76 -77.113533 38.71007919 Yes GW RecCenter NMP-124-315 1.63 -77.10009 38.72906876 Yes GW RecCenter NMP-124-314 1.50 -77.0990524 38.7283987 Yes Hayfield SS NMP-128-183 2.53 -77.1411434 38.75186665 Yes Herndon HS NMP-130-610 1.97 -77.37533 38.988213 Yes Hooes Road Park NMP-135-461 1.81 -77.1917114 38.76227188 Yes Hooes Road Park NMP-135-460 1.65 -77.1932526 38.76137924 Yes Hooes Road Park NMP-135-284 1.70 -77.1932577 38.76227188 Yes Hooes Road Park NMP-135-283 1.38 -77.1932576 38.76227188 Yes Hooes Road Park NMP-144-355 1.27 -77.213028 38.795607 Yes Hefferson GC NMP-144-355 1.27 -77.213028 38.795507 Yes Jefferson GC NMP-146-293						
GW RecCenter NMP-124-315 1.63 -77.10009 38.72906876 Yes GW RecCenter NMP-124-314 1.50 -77.0990524 38.72883987 Yes Hayfield SS NMP-128-183 2.53 -77.1411434 38.75186665 Yes Herndon HS NMP-130-610 1.97 -77.37533 38.988213 Yes Hooes Road Park NMP-135-461 1.81 -77.1917114 38.76327188 Yes Hooes Road Park NMP-135-460 1.65 -77.1927414 38.76227188 Yes Hooes Road Park NMP-135-283 1.38 -77.1932526 38.76137924 Yes Hooes Road Park NMP-135-283 1.38 -77.1932577 38.76222992 Yes Hooes Road Park NMP-135-283 1.38 -77.1932577 38.76137924 Yes Hooes Road Park NMP-143-355 1.27 -77.213028 38.89057922 Yes Idylwood Park NMP-143-351 42.20 -77.2151762 38.8795607 Yes Jefferson HS NMP-148-206 <td></td> <td></td> <td></td> <td></td> <td></td> <td></td>						
GW RecCenter NMP-124-314 1.50 -77.0990524 38.72883987 Yes Hayfield SS NMP-128-183 2.53 -77.1411434 38.75186665 Yes Herndon HS NMP-130-610 1.97 -77.37533 38.988213 Yes Hooes Road Park NMP-135-461 1.81 -77.1917114 38.76227188 Yes Hooes Road Park NMP-135-284 1.70 -77.1932526 38.76137924 Yes Hooes Road Park NMP-135-283 1.38 -77.1932526 38.76137924 Yes Hooes Road Park NMP-135-283 1.38 -77.1932526 38.76137924 Yes Hooes Road Park NMP-135-283 1.38 -77.1932526 38.76137924 Yes Hooes Road Park NMP-143-551 1.27 -77.21028 38.89057922 Yes Idylwood Park NMP-144-3551 42.20 -77.21028 38.89057922 Yes Jefferson GC NMP-147-351 42.20 -77.216269 38.89207604 Yes Key MS NMP-153-041						
Hayfield SS NMP-128-183 2.53 -77.1411434 38.75186665 Yes Herndon HS NMP-130-610 1.97 -77.37533 38.98213 Yes Hooes Road Park NMP-135-461 1.81 -77.1917114 38.76361084 Yes Hooes Road Park NMP-135-460 1.65 -77.1927114 38.76361084 Yes Hooes Road Park NMP-135-284 1.70 -77.1932526 38.76137924 Yes Hooes Road Park NMP-135-283 1.38 -77.1935577 38.76222992 Yes Idylwood Park NMP-144-355 1.27 -77.213028 38.89057922 Yes Jefferson GC NMP-147-351 42.20 -77.2151762 38.875607 Yes Jefferson HS NMP-148-206 2.25 -77.1606159 38.78136577 Yes Key MS NMP-153-041 1.06 -77.1606159 38.78136577 Yes Key MS NMP-153-042 1.67 -77.1622576 38.78193404 Yes Kilmer MS NMP-154-043 1.67 -77.2239318 38.90563911 Yes Kilmer MS NMP-154-043 1.67 -77.2248721 38.90563911 Yes Lake Braddock Park NMP-160-285 1.83 -77.2706604 38.80649948 Yes Lake Braddock Park NMP-160-286 1.43 -77.2706909 38.80755997 Yes Lake Braddock SS NMP-161-184 2.53 -77.2706909 38.80377492 Yes Lake Braddock SS NMP-161-184 2.53 -77.2706909 38.80377492 Yes Lake Braddock SS NMP-161-184 2.53 -77.2706909 38.80377492 Yes Lake Braifax Park NMP-162-541 1.41 -77.3187866 38.95562831 Yes Lake Fairfax Park NMP-162-538 1.40 -77.319768 38.9504086 Yes Lake Fairfax Park NMP-162-339 1.69 -77.3199768 38.95004868 Yes Lake Fairfax Park NMP-162-339 1.69 -77.3199768 38.96004868 Yes Lake Fairfax Park NMP-162-338 1.69 -77.3199768 38.96004868 Yes Lake Fairfax Park NMP-162-337 5.25 -77.3102084 38.95993002 Yes Lake Fairfax Park NMP-162-337 5.25 -77.3102084 38.95993002 Yes Lake Fairfax Park NMP-162-337 5.25 -77.3120804 38.95993002 Yes Lake Fairfax Park NMP-162-463 1.89 -77.2855682 38.80612183 Yes Lake Jarley Fork Park NMP-167-774 1.81 -77.514419 38.94649887 Yes						
Herndon HS NMP-130-610 1.97 -77.37533 38.988213 Yes Hooes Road Park NMP-135-461 1.81 -77.1917114 38.76361084 Yes Hooes Road Park NMP-135-460 1.65 -77.1927241 38.76227188 Yes Hooes Road Park NMP-135-284 1.70 -77.1935577 38.76227992 Yes Hooes Road Park NMP-135-283 1.38 -77.1935577 38.76227992 Yes Idylwood Park NMP-144-355 1.27 -77.213028 38.89057922 Yes Jefferson GC NMP-148-206 2.25 -77.1691249 38.8795607 Yes Jefferson HS NMP-148-206 2.25 -77.1691249 38.8716377 Yes Key MS NMP-153-041 1.06 -77.1602576 38.78139404 Yes Kilmer MS NMP-154-043 1.67 -77.1622576 38.78139404 Yes Kilmer MS NMP-164-043 1.67 -77.2248721 38.90594206 Yes Lake Braddock Park NMP-160-286 <						
Hooes Road Park NMP-135-461 1.81 -77.1917114 38.76361084 Yes Hooes Road Park NMP-135-460 1.65 -77.1927414 38.76227188 Yes Hooes Road Park NMP-135-284 1.70 -77.1932526 38.76137924 Yes Hooes Road Park NMP-135-283 1.38 -77.71932526 38.76122992 Yes Idylwood Park NMP-144-355 1.27 -77.213028 38.89057922 Yes Jefferson GC NMP-147-351 42.20 -77.2151762 38.8795607 Yes Jefferson HS NMP-148-206 2.25 -77.1691249 38.80207604 Yes Key MS NMP-153-041 1.06 -77.1606159 38.78136577 Yes Kilmer MS NMP-154-042 1.67 -77.1606159 38.78139404 Yes Kilmer MS NMP-154-043 1.67 -77.2239318 38.90563911 Yes Lake Braddock Park NMP-160-285 1.83 -77.2708664 38.80649948 Yes Lake Braddock Park NMP-160-286	•					
Hooes Road Park NMP-135-460 1.65 -77.1927414 38.76227188 Yes Hooes Road Park NMP-135-284 1.70 -77.1932526 38.76137924 Yes Hooes Road Park NMP-135-283 1.38 -77.1935577 38.76222992 Yes Idylwood Park NMP-144-355 1.27 -77.213028 38.89057922 Yes Jefferson GC NMP-143-51 42.20 -77.2151762 38.8795607 Yes Jefferson HS NMP-148-206 2.25 -77.1691249 38.82027604 Yes Key MS NMP-153-041 1.06 -77.1601259 38.78136577 Yes Key MS NMP-153-042 1.67 -77.1622576 38.78193404 Yes Kilmer MS NMP-154-043 1.67 -77.2239318 38.90563911 Yes Lake Braddock Park NMP-160-285 1.83 -77.2708664 38.80649948 Yes Lake Braddock Park NMP-160-285 1.43 -77.2706909 38.80755997 Yes Lake Fairfax Park NMP-162-297 <td></td> <td></td> <td></td> <td></td> <td></td> <td></td>						
Hooes Road Park NMP-135-284 1.70 -77.1932526 38.76137924 Yes Hooes Road Park NMP-135-283 1.38 -77.1935577 38.76222992 Yes Idylwood Park NMP-144-355 1.27 -77.213028 38.89057922 Yes Jefferson GC NMP-147-351 42.20 -77.2151762 38.8795607 Yes Jefferson HS NMP-148-206 2.25 -77.1691249 38.82027604 Yes Key MS NMP-153-041 1.06 -77.1606159 38.78136577 Yes Kilmer MS NMP-153-042 1.67 -77.1622576 38.78193404 Yes Kilmer MS NMP-154-043 1.67 -77.229318 38.90563911 Yes Kilmer MS NMP-154-044 1.01 -77.2248721 38.90594206 Yes Lake Braddock Park NMP-160-285 1.83 -77.2708664 38.80649948 Yes Lake Braddock SS NMP-161-184 2.53 -77.206909 38.80755997 Yes Lake Fairfax Park NMP-162-297						
Hooes Road Park NMP-135-283 1.38 -77.1935577 38.76222992 Yes Idylwood Park NMP-144-355 1.27 -77.213028 38.89057922 Yes Jefferson GC NMP-147-351 42.20 -77.2151762 38.8795607 Yes Jefferson HS NMP-148-206 2.25 -77.1691249 38.82027604 Yes Key MS NMP-153-041 1.06 -77.1602159 38.781336577 Yes Kilmer MS NMP-154-043 1.67 -77.1602159 38.78193404 Yes Kilmer MS NMP-154-043 1.67 -77.2239318 38.90563911 Yes Kilmer MS NMP-154-044 1.01 -77.2248721 38.90594206 Yes Lake Braddock Park NMP-160-285 1.83 -77.2708664 38.80649948 Yes Lake Braddock Park NMP-160-286 1.43 -77.2706909 38.80755997 Yes Lake Fairfax Park NMP-162-297 1.67 -77.3187866 38.95626831 Yes Lake Fairfax Park NMP-162-338 </td <td></td> <td></td> <td></td> <td></td> <td></td> <td></td>						
Idylwood Park NMP-144-355 1.27 -77.213028 38.89057922 Yes Jefferson GC NMP-147-351 42.20 -77.2151762 38.8795607 Yes Jefferson HS NMP-148-206 2.25 -77.1691249 38.82027604 Yes Key MS NMP-153-041 1.06 -77.1606159 38.78136577 Yes Key MS NMP-153-042 1.67 -77.1622576 38.78193404 Yes Kilmer MS NMP-154-043 1.67 -77.2239318 38.90563911 Yes Kilmer MS NMP-154-044 1.01 -77.2248721 38.90594206 Yes Lake Braddock Park NMP-160-285 1.83 -77.2708664 38.80649948 Yes Lake Braddock Park NMP-160-286 1.43 -77.2706909 38.80755997 Yes Lake Braddock SS NMP-161-184 2.53 -77.2628907 38.80377492 Yes Lake Fairfax Park NMP-162-297 1.67 -77.3187866 38.9526831 Yes Lake Fairfax Park NMP-162-538						
Jefferson GC NMP-147-351 42.20 -77.2151762 38.8795607 Yes Jefferson HS NMP-148-206 2.25 -77.1691249 38.82027604 Yes Key MS NMP-153-041 1.06 -77.1602159 38.78136577 Yes Key MS NMP-153-042 1.67 -77.1622576 38.78193404 Yes Kilmer MS NMP-154-043 1.67 -77.2239318 38.90563911 Yes Kilmer MS NMP-154-044 1.01 -77.2248721 38.90594206 Yes Lake Braddock Park NMP-160-285 1.83 -77.2708664 38.80649948 Yes Lake Braddock Park NMP-160-286 1.43 -77.2706909 38.80755997 Yes Lake Braddock SS NMP-161-184 2.53 -77.268907 38.80377492 Yes Lake Fairfax Park NMP-162-297 1.67 -77.3187866 38.95626831 Yes Lake Fairfax Park NMP-162-541 1.41 -77.3189621 38.95746994 Yes Lake Fairfax Park NMP-162-538<						
Jefferson HS NMP-148-206 2.25 -77.1691249 38.82027604 Yes Key MS NMP-153-041 1.06 -77.1606159 38.78136577 Yes Key MS NMP-153-042 1.67 -77.1622576 38.78193404 Yes Kilmer MS NMP-154-043 1.67 -77.2239318 38.90563911 Yes Kilmer MS NMP-154-044 1.01 -77.2248721 38.90594206 Yes Lake Braddock Park NMP-160-285 1.83 -77.2708664 38.80649948 Yes Lake Braddock Park NMP-160-286 1.43 -77.2706909 38.80755997 Yes Lake Braddock SS NMP-161-184 2.53 -77.2628907 38.80377492 Yes Lake Fairfax Park NMP-162-297 1.67 -77.3187866 38.95626831 Yes Lake Fairfax Park NMP-162-541 1.41 -77.3189621 38.95746994 Yes Lake Fairfax Park NMP-162-338 1.69 -77.3193436 38.95922089 Yes Lake Fairfax Park NMP-16	-					
Key MS NMP-153-041 1.06 -77.1606159 38.78136577 Yes Key MS NMP-153-042 1.67 -77.1622576 38.78193404 Yes Kilmer MS NMP-154-043 1.67 -77.2239318 38.90563911 Yes Kilmer MS NMP-154-044 1.01 -77.2248721 38.90594206 Yes Lake Braddock Park NMP-160-285 1.83 -77.2708664 38.80649948 Yes Lake Braddock Park NMP-160-286 1.43 -77.2706909 38.80755997 Yes Lake Braddock SS NMP-161-184 2.53 -77.2628907 38.80377492 Yes Lake Fairfax Park NMP-162-297 1.67 -77.3187866 38.95626831 Yes Lake Fairfax Park NMP-162-541 1.41 -77.3189621 38.95746994 Yes Lake Fairfax Park NMP-162-538 1.40 -77.3193436 38.95922089 Yes Lake Fairfax Park NMP-162-339 1.69 -77.3199768 38.96004868 Yes Lake Fairfax Park N						
Key MS NMP-153-042 1.67 -77.1622576 38.78193404 Yes Kilmer MS NMP-154-043 1.67 -77.2239318 38.90563911 Yes Kilmer MS NMP-154-044 1.01 -77.2248721 38.90594206 Yes Lake Braddock Park NMP-160-285 1.83 -77.2708664 38.80649948 Yes Lake Braddock Park NMP-160-286 1.43 -77.2706909 38.80755997 Yes Lake Braddock SS NMP-161-184 2.53 -77.2628907 38.80377492 Yes Lake Fairfax Park NMP-162-297 1.67 -77.3187866 38.95626831 Yes Lake Fairfax Park NMP-162-341 1.41 -77.3189621 38.95746994 Yes Lake Fairfax Park NMP-162-538 1.40 -77.3193436 38.95922089 Yes Lake Fairfax Park NMP-162-339 1.69 -77.3199768 38.96004868 Yes Lake Fairfax Park NMP-162-337 5.25 -77.3120804 38.95993042 Yes Lake Fairfax Park						
Kilmer MS NMP-154-043 1.67 -77.2239318 38.90563911 Yes Kilmer MS NMP-154-044 1.01 -77.2248721 38.90594206 Yes Lake Braddock Park NMP-160-285 1.83 -77.2708664 38.80649948 Yes Lake Braddock Park NMP-160-286 1.43 -77.2706909 38.80755997 Yes Lake Braddock SS NMP-161-184 2.53 -77.2628907 38.80377492 Yes Lake Fairfax Park NMP-162-297 1.67 -77.3187866 38.95626831 Yes Lake Fairfax Park NMP-162-541 1.41 -77.3189621 38.95746994 Yes Lake Fairfax Park NMP-162-538 1.40 -77.3193436 38.95922089 Yes Lake Fairfax Park NMP-162-339 1.69 -77.3199768 38.96004868 Yes Lake Fairfax Park NMP-162-338 1.69 -77.3203583 38.96107101 Yes Lake Fairfax Park NMP-162-337 5.25 -77.3120804 38.95993042 Yes Lake Fairfax Park NMP-165-463 1.89 -77.2855682 38.80612183 Yes<	•					
Kilmer MS NMP-154-044 1.01 -77.2248721 38.90594206 Yes Lake Braddock Park NMP-160-285 1.83 -77.2708664 38.80649948 Yes Lake Braddock Park NMP-160-286 1.43 -77.2706909 38.80755997 Yes Lake Braddock SS NMP-161-184 2.53 -77.2628907 38.80377492 Yes Lake Fairfax Park NMP-162-297 1.67 -77.3187866 38.95626831 Yes Lake Fairfax Park NMP-162-541 1.41 -77.3189621 38.95746994 Yes Lake Fairfax Park NMP-162-538 1.40 -77.3193436 38.95922089 Yes Lake Fairfax Park NMP-162-339 1.69 -77.3199768 38.96004868 Yes Lake Fairfax Park NMP-162-338 1.69 -77.3203583 38.96107101 Yes Lake Fairfax Park NMP-162-337 5.25 -77.3120804 38.95993042 Yes Lake Fairfax Park NMP-165-463 1.89 -77.2855682 38.80612183 Yes Langley Fork Park NMP-167-274 1.81 -77.154419 38.94649887 <						
Lake Braddock Park NMP-160-285 1.83 -77.2708664 38.80649948 Yes Lake Braddock Park NMP-160-286 1.43 -77.2706909 38.80755997 Yes Lake Braddock SS NMP-161-184 2.53 -77.2628907 38.80377492 Yes Lake Fairfax Park NMP-162-297 1.67 -77.3187866 38.95626831 Yes Lake Fairfax Park NMP-162-541 1.41 -77.3189621 38.95746994 Yes Lake Fairfax Park NMP-162-538 1.40 -77.3193436 38.95922089 Yes Lake Fairfax Park NMP-162-339 1.69 -77.3199768 38.96004868 Yes Lake Fairfax Park NMP-162-338 1.69 -77.3203583 38.96107101 Yes Lake Fairfax Park NMP-162-337 5.25 -77.3120804 38.95993042 Yes Lake Fairfax Park NMP-165-463 1.89 -77.2855682 38.80612183 Yes Langley Fork Park NMP-167-274 1.81 -77.152359 38.94665146 Yes Langley Fork Park NMP-167-359 1.48 -77.154419 38.94649887						
Lake Braddock Park NMP-160-286 1.43 -77.2706909 38.80755997 Yes Lake Braddock SS NMP-161-184 2.53 -77.2628907 38.80377492 Yes Lake Fairfax Park NMP-162-297 1.67 -77.3187866 38.95626831 Yes Lake Fairfax Park NMP-162-541 1.41 -77.3189621 38.95746994 Yes Lake Fairfax Park NMP-162-538 1.40 -77.3193436 38.95922089 Yes Lake Fairfax Park NMP-162-339 1.69 -77.3199768 38.96004868 Yes Lake Fairfax Park NMP-162-338 1.69 -77.3203583 38.96107101 Yes Lake Fairfax Park NMP-162-337 5.25 -77.3120804 38.95993042 Yes Lakeside Park NMP-165-463 1.89 -77.2855682 38.80612183 Yes Langley Fork Park NMP-167-274 1.81 -77.152359 38.94665146 Yes Langley Fork Park NMP-167-359 1.48 -77.154419 38.94649887 Yes						
Lake Braddock SS NMP-161-184 2.53 -77.2628907 38.80377492 Yes Lake Fairfax Park NMP-162-297 1.67 -77.3187866 38.95626831 Yes Lake Fairfax Park NMP-162-541 1.41 -77.3189621 38.95746994 Yes Lake Fairfax Park NMP-162-538 1.40 -77.3193436 38.95922089 Yes Lake Fairfax Park NMP-162-339 1.69 -77.3199768 38.96004868 Yes Lake Fairfax Park NMP-162-338 1.69 -77.3203583 38.96107101 Yes Lake Fairfax Park NMP-162-337 5.25 -77.3120804 38.95993042 Yes Lakeside Park NMP-165-463 1.89 -77.2855682 38.80612183 Yes Langley Fork Park NMP-167-274 1.81 -77.152359 38.94665146 Yes Langley Fork Park NMP-167-359 1.48 -77.154419 38.94649887 Yes						
Lake Fairfax Park NMP-162-297 1.67 -77.3187866 38.95626831 Yes Lake Fairfax Park NMP-162-541 1.41 -77.3189621 38.95746994 Yes Lake Fairfax Park NMP-162-538 1.40 -77.3193436 38.95922089 Yes Lake Fairfax Park NMP-162-339 1.69 -77.3199768 38.96004868 Yes Lake Fairfax Park NMP-162-338 1.69 -77.3203583 38.96107101 Yes Lake Fairfax Park NMP-162-337 5.25 -77.3120804 38.95993042 Yes Lakeside Park NMP-165-463 1.89 -77.2855682 38.80612183 Yes Langley Fork Park NMP-167-274 1.81 -77.152359 38.94665146 Yes Langley Fork Park NMP-167-359 1.48 -77.154419 38.94649887 Yes						
Lake Fairfax Park NMP-162-541 1.41 -77.3189621 38.95746994 Yes Lake Fairfax Park NMP-162-538 1.40 -77.3193436 38.95922089 Yes Lake Fairfax Park NMP-162-339 1.69 -77.3199768 38.96004868 Yes Lake Fairfax Park NMP-162-338 1.69 -77.3203583 38.96107101 Yes Lake Fairfax Park NMP-162-337 5.25 -77.3120804 38.95993042 Yes Lakeside Park NMP-165-463 1.89 -77.2855682 38.80612183 Yes Langley Fork Park NMP-167-274 1.81 -77.152359 38.94665146 Yes Langley Fork Park NMP-167-359 1.48 -77.154419 38.94649887 Yes						
Lake Fairfax Park NMP-162-538 1.40 -77.3193436 38.95922089 Yes Lake Fairfax Park NMP-162-339 1.69 -77.3199768 38.96004868 Yes Lake Fairfax Park NMP-162-338 1.69 -77.3203583 38.96107101 Yes Lake Fairfax Park NMP-162-337 5.25 -77.3120804 38.95993042 Yes Lakeside Park NMP-165-463 1.89 -77.2855682 38.80612183 Yes Langley Fork Park NMP-167-274 1.81 -77.152359 38.94665146 Yes Langley Fork Park NMP-167-359 1.48 -77.154419 38.94649887 Yes						
Lake Fairfax Park NMP-162-339 1.69 -77.3199768 38.96004868 Yes Lake Fairfax Park NMP-162-338 1.69 -77.3203583 38.96107101 Yes Lake Fairfax Park NMP-162-337 5.25 -77.3120804 38.95993042 Yes Lakeside Park NMP-165-463 1.89 -77.2855682 38.80612183 Yes Langley Fork Park NMP-167-274 1.81 -77.152359 38.94665146 Yes Langley Fork Park NMP-167-359 1.48 -77.154419 38.94649887 Yes						
Lake Fairfax Park NMP-162-338 1.69 -77.3203583 38.96107101 Yes Lake Fairfax Park NMP-162-337 5.25 -77.3120804 38.95993042 Yes Lakeside Park NMP-165-463 1.89 -77.2855682 38.80612183 Yes Langley Fork Park NMP-167-274 1.81 -77.152359 38.94665146 Yes Langley Fork Park NMP-167-359 1.48 -77.154419 38.94649887 Yes						
Lake Fairfax Park NMP-162-337 5.25 -77.3120804 38.95993042 Yes Lakeside Park NMP-165-463 1.89 -77.2855682 38.80612183 Yes Langley Fork Park NMP-167-274 1.81 -77.152359 38.94665146 Yes Langley Fork Park NMP-167-359 1.48 -77.154419 38.94649887 Yes						
Lakeside Park NMP-165-463 1.89 -77.2855682 38.80612183 Yes Langley Fork Park NMP-167-274 1.81 -77.152359 38.94665146 Yes Langley Fork Park NMP-167-359 1.48 -77.154419 38.94649887 Yes						
Langley Fork Park NMP-167-274 1.81 -77.152359 38.94665146 Yes Langley Fork Park NMP-167-359 1.48 -77.154419 38.94649887 Yes		NMP-162-337		-77.3120804	38.95993042	Yes
Langley Fork Park NMP-167-359 1.48 -77.154419 38.94649887 Yes	Lakeside Park	NMP-165-463	1.89	-77.2855682	38.80612183	Yes
	Langley Fork Park	NMP-167-274	1.81	-77.152359	38.94665146	Yes
Langley Fork Park NMP-167-360 1.08 -77.1544418 38.94734955 Yes	Langley Fork Park	NMP-167-359	1.48	-77.154419	38.94649887	Yes
	Langley Fork Park	NMP-167-360	1.08	-77.1544418	38.94734955	Yes

Date Printed: 9/1/2023 Page 2 of 4

Facility	NMP ID	Acres	Longitude	Latitude	NMP Completed
Langley Fork Park	NMP-167-305	1.76	-77.15522	38.948349	Yes
Langley HS	NMP-168-237	1.05	-77.1662558	38.95279075	Yes
Langley HS	NMP-168-238	1.04	-77.164288	38.95204019	Yes
Langley HS	NMP-168-609	2.05	-77.16446	38.951303	Yes
Lanier MS	NMP-169-239	1.76	-77.3296687	38.85782804	Yes
Lanier MS	NMP-169-240	2.03	-77.3290872	38.85834188	Yes
Larry Graves Park	NMP-170-306	1.69	-77.170319	38.87662054	Yes
Laurel Hill GC	NMP-172-303	108.18	-77.2468962	38.71438609	Yes
Laurel Hill Park	NMP-173-465	4.14	-77.2338014	38.71119477	Yes
Lee District RecCenter	NMP-175-436	2.53	-77.1041412	38.77418137	Yes
Lee District RecCenter	NMP-175-437	2.36	-77.1040192	38.77519989	Yes
Lee HS	NMP-177-186	2.32	-77.1703564	38.7786869	Yes
Lewinsville Park	NMP-181-307	1.34	-77.1919632	38.92927933	Yes
Lincoln Lewis-Vannoy Park	NMP-183-506	1.98	-77.3766632	38.83143997	Yes
Madison HS	NMP-192-187	2.29	-77.2796569	38.8975368	Yes
Manchester Lakes Park	NMP-193-282	1.51	-77.1503372	38.76926041	Yes
Manchester Lakes Park	NMP-193-316	1.70	-77.1492462	38.76950073	Yes
Marshall HS	NMP-195-188	2.45	-77.2122805	38.90424496	Yes
Marshall Road ES	NMP-196-074	1.94	-77.2651356	38.88188143	Yes
Mason District Park	NMP-198-393	1.40	-77.1722565	38.83417892	Yes
Mason District Park	NMP-198-308	1.76	-77.1717529	38.83520126	Yes
McLean HS	NMP-200-190	1.93	-77.1858078	38.92155685	Yes
McLean HS	NMP-200-245	1.41	-77.1831902	38.92241168	Yes
McLean Youth Soccer	NMP-201-349	2.54	-77.2307816	38.93777847	Yes
McNaughton Park	NMP-203-444	1.55	-77.1294327	38.72864151	Yes
MLK Jr Park	NMP-204-448	2.00	-77.0831986	38.73752975	Yes
Mt Vernon HS	NMP-210-214	2.46	-77.0926589	38.72475626	Yes
Muddy Hole Park	NMP-212-317	1.47	-77.1138229	38.74263	Yes
Newington Heights Park	NMP-215-288	1.87	-77.2380829	38.72547913	Yes
Nottoway Park	NMP-217-368	1.28	-77.2775192	38.8841095	Yes
Nottoway Park	NMP-217-369	1.52	-77.2772903	38.88304901	Yes
Nottoway Park	NMP-217-371	2.55	-77.2729721	38.88311005	Yes
Oak Marr GC	NMP-219-350	52.07	-77.314251	38.878431	Yes
Oakton HS	NMP-222-191	2.22	-77.2819329	38.881068	Yes
Oakton HS	NMP-222-247	1.26	-77.2808966	38.8810099	Yes
Olney Park	NMP-224-373	1.25	-77.1920776	38.91516113	Yes
Pine Ridge Park	NMP-230-279	1.65	-77.2281036	38.85300827	Yes

Date Printed: 9/1/2023 Page 3 of 4

Facility	NMP ID	Acres	Longitude	Latitude	NMP Completed
Pinecrest GC	NMP-232-352	29.50	-77.16394	38.828089	Yes
Pleasant Valley GC	NMP-233-601	107.69	-77.4759069	38.88763909	Yes
Pohick Estates Park	NMP-236-450	1.14	-77.1999817	38.71929932	Yes
Popes Head Park	NMP-237-470	1.45	-77.3502502	38.8144989	Yes
Popes Head Park	NMP-237-469	1.67	-77.3495865	38.81381989	Yes
Popes Head Park	NMP-237-468	1.80	-77.3488998	38.81324005	Yes
Poplar Ford Park	NMP-999-002	2.70	-77.50477	38.83675	Yes
Poplar Ford Park	NMP-999-003	3.20	-77.50477	38.83675	Yes
Poplar Ford Park	NMP-999-004	1.60	-77.50477	38.83675	Yes
Poplar Ford Park	NMP-999-005	1.50	-77.50477	38.83675	Yes
Poplar Tree Park	NMP-239-511	1.45	-77.4075012	38.85997009	Yes
Poplar Tree Park	NMP-239-514	1.61	-77.411087	38.85984039	Yes
Poplar Tree Park	NMP-239-507	2.04	-77.4106064	38.8609581	Yes
Providence ES	NMP-240-248	1.89	-77.3280534	38.86429344	Yes
Providence ES	NMP-240-249	1.30	-77.3270802	38.86480917	Yes
Robinson SS	NMP-245-195	2.70	-77.3065418	38.81793336	Yes
Robinson SS	NMP-245-216	2.21	-77.3050612		Yes
Robinson SS	NMP-245-251	2.46	-77.3078671	38.81775122	Yes
Rolling Valley West Park	NMP-248-472	1.69	-77.2659531	38.77325821	Yes
Rolling Valley West Park	NMP-248-318	1.48	-77.2680435	38.77272034	Yes
Roundtree Park	NMP-250-311	1.09	-77.1903853	38.85285891	Yes
South County HS	NMP-257-196	2.51	-77.2398228	38.7200144	Yes
South County HS	NMP-258-255	1.63	-77.243449	38.72167239	Yes
South County HS	NMP-257-256	1.70	-77.242374	38.72064746	Yes
South County HS	NMP-257-258	1.88	-77.24056	38.72161552	Yes
South Lakes HS	NMP-259-197	2.49	-77.3412994	38.93432052	Yes
South Lakes Park	NMP-260-340	1.55	-77.35569	38.93938065	Yes
South Run Rec Center	NMP-261-480	1.90	-77.2721024	38.75102997	Yes
South Run Rec Center	NMP-261-478	1.26	-77.2721024	38.74950027	Yes
South Run Rec Center	NMP-261-322	1.79	-77.271037	38.75111008	Yes
Stratton Woods Park		2.11	-77.3852234	38.94163895	Yes
Stratton Woods Park	NMP-269-547 NMP-269-341	1.45	-77.384407	38.942379	Yes
				38.84659958	
Stringfellow Park	NMP-270-327	1.53			Yes
Stringfellow Park	NMP-270-328	1.39	-77.4011307		Yes
Sully Highlands Park	NMP-272-517	2.24	-77.4263382	38.9200592	Yes
Twin Lakes GC	NMP-281-301	240.80	-77.4038639	38.82112821	Yes
Wakefield	NMP-286-405	1.32	-77.2259064	38.81407166	Yes
Wakefield	NMP-286-410	1.53	-77.2257233	38.81541824	Yes
Wakefield	NMP-286-410	1.46	-77.2256165	38.81600952	Yes
Waples Mill ES	NMP-288-260	1.57	-77.3439813	38.87570574	Yes
West Potomac HS	NMP-291-261	1.06	-77.0745927	38.77352072	Yes
West Potomac HS	NMP-291-608	1.99		38.77436698	Yes
West Springfield ES	NMP-292-153	1.65	-77.2207194	38.7691319	Yes
West Springfield HS	NMP-293-223	2.17	-77.2404438	38.78387989	Yes
Winterset Varsity Park	NMP-304-412	1.48	-77.2412872	38.83958054	Yes
Wolf Trails Park	NMP-305-382	1.37	-77.2666473	38.92768097	Yes
Wolftrap ES	NMP-306-166	1.07	-77.265196	38.91777736	Yes

Date Printed: 9/1/2023 Page 4 of 4

Fairfax County 2023 MS4 Program Plan and Annual Report

Appendix R3

List of Illicit Discharges Identified, the Source, a Description of Follow-Up Activities and Whether the Illicit Discharge Has Been Eliminated

Fairfax County 2023 MS4 Program Plan and Annual Report Appendix R3

From July 1, 2022 to June 30, 2023, SWPD identified 93 confirmed illicit discharges to the County's MS4 and/or state waters. Two confirmed illicit discharge cases were referred by the County's Dry Weather Screening (DWS) Program. SWPD is continuing to resolve one investigation that was ongoing when the previous reporting year ended, denoted by an asterisk (*) next to the IDID number.

IDID Number	Туре	Source	Follow-Up Activities	Discharge Eliminated? (Yes / No)
IDID- 2028545*	Potable water	Water utility	Fairfax County's Dry Weather Screening Program referred the location. Fairfax Water was notified. VA Department of Environmental Quality was notified. This is an open investigation.	No
IDID- 2042939	Paint	Contractor	A Corrective Action Notice was issued. SWPD re-inspected to confirm cleanup and illicit discharge eliminated.	Yes
IDID- 2043209	Sanitary sewage	Commercial plaza	VA Department of Environmental Quality was notified. A Corrective Action Notice was issued. SWPD re- inspected to confirm cleanup and illicit discharge eliminated.	Yes
IDID- 2044797	Dumped trash / dumpster	Office building	A Corrective Action Notice was issued. SWPD re-inspected to confirm cleanup and illicit discharge eliminated.	Yes
IDID- 2044806	Paint	Single family home	A Corrective Action Notice was issued. SWPD re-inspected to confirm cleanup and illicit discharge eliminated.	Yes
IDID- 2045516	Sanitary sewage	Hotel	VA Department of Environmental Quality was notified. A Corrective Action Notice was issued. SWPD re- inspected to confirm cleanup and illicit discharge eliminated.	Yes
IDID- 2045940	Animal waste	Single family home	A Corrective Action Notice was issued. SWPD re-inspected to confirm cleanup and illicit discharge eliminated.	Yes

IDID Number	Туре	Source	Follow-Up Activities	Discharge Eliminated? (Yes / No)
IDID- 2047130	Construction site runoff	Single family home	A Corrective Action Notice was issued. SWPD re-inspected to confirm cleanup and illicit discharge eliminated.	Yes
IDID- 2048193	Dumped carpet cleaning wastewater	Townhouse	A Corrective Action Notice was issued. SWPD re-inspected to confirm cleanup and illicit discharge eliminated.	Yes
IDID- 2049242	Hydraulic fluid	Paving company	A Corrective Action Notice was issued. SWPD re-inspected to confirm cleanup and illicit discharge eliminated.	Yes
IDID- 2049921	Construction site runoff	Single family home	SWPD re-inspected to confirm cleanup and illicit discharge eliminated.	Yes
IDID- 2050378	Swimming pool discharge	Apartment complex pool	A Corrective Action Notice was issued. SWPD re-inspected to confirm cleanup and illicit discharge eliminated.	Yes
IDID- 2050592	Sediment	Shopping center	A Corrective Action Notice was issued. SWPD re-inspected to confirm cleanup and illicit discharge eliminated.	Yes
IDID- 2051245	Sanitary sewage	Office building parking lot	VA Department of Environmental Quality was notified. SWPD re-inspected to confirm cleanup and illicit discharge eliminated.	Yes
IDID- 2051289	Swimming pool discharge	Swimming pool	SWPD re-inspected to confirm cleanup and illicit discharge eliminated.	Yes
IDID- 2052183	Fats, oils and grease (FOG)	Meal prep	A Corrective Action Notice was issued. SWPD re-inspected to confirm cleanup and illicit discharge eliminated.	Yes

IDID Number	Туре	Source	Follow-Up Activities	Discharge Eliminated? (Yes / No)
IDID- 2055456	Dumped plant material	Single family home	SWPD re-inspected to confirm cleanup and illicit discharge eliminated.	Yes
IDID- 2056001	Paint	Construction	Transitory discharge, specific source unconfirmed.	Yes
IDID- 2056951	Fats, oils and grease (FOG)	Restaurant	A Corrective Action Notice was issued. SWPD re-inspected to confirm cleanup and illicit discharge eliminated.	Yes
IDID- 2057652	Vehicle wash with detergent	Industrial park	A Corrective Action Notice was issued. SWPD re-inspected to confirm cleanup and illicit discharge eliminated.	Yes
IDID- 2057656	Concrete slurry	Single family home	A Corrective Action Notice was issued. SWPD re-inspected to confirm cleanup and illicit discharge eliminated.	Yes
IDID- 2057789	Potable water	Water utility	VA Department of Environmental Quality was notified.	Yes
IDID- 2058292	Sediment	Unidentified	Transitory discharge, specific source unconfirmed.	Yes
IDID- 2058461	Paint	Unidentified	Transitory discharge, specific source unconfirmed.	Yes
IDID- 2058756	Construction site runoff	Single family home	SWPD re-inspected to confirm cleanup and illicit discharge eliminated.	Yes

IDID Number	Туре	Source	Follow-Up Activities	Discharge Eliminated? (Yes / No)
IDID- 2058804	Litter and floatables	Single family home	SWPD re-inspected to confirm cleanup and illicit discharge eliminated.	Yes
IDID- 2060385	Dumped plant material	Single family homes	Transitory discharge, specific source unconfirmed.	Yes
IDID- 2060387	Fats, oils and grease (FOG)	Shopping mall	A Corrective Action Notice was issued. SWPD re-inspected to confirm cleanup and illicit discharge eliminated.	Yes
IDID- 2061725	Litter and floatables	Large trucks parked on the street	Transitory discharge, specific source unconfirmed.	Yes
IDID- 2062168	Potable Water	Water utility	VA Department of Environmental Quality was notified. SWPD re-inspected to confirm cleanup and illicit discharge eliminated.	Yes
IDID- 2062805	Litter and floatables	Unknown	Transitory discharge, specific source unconfirmed.	Yes
IDID- 2063436	Unconfirmed	Unknown	Transitory discharge, specific source unconfirmed.	Yes
IDID- 2063438	Fats, oils and grease (FOG)	Shopping center restaurant	A Corrective Action Notice was issued. SWPD re-inspected to confirm cleanup and illicit discharge eliminated.	Yes
IDID- 2064505	Chemicals	Cleaning company	A Corrective Action Notice was issued. SWPD re-inspected to confirm cleanup and illicit discharge eliminated.	Yes

IDID Number	Туре	Source	Follow-Up Activities	Discharge Eliminated? (Yes / No)
IDID- 2065308	Litter and floatables	Unknown	Transitory discharge, specific source unconfirmed.	Yes
IDID- 2065671	Sour mulch from large mulch pile	Tree service and landscaping company	VA Department of Environmental Quality was notified. A Corrective Action Notice was issued. SWPD re- inspected to confirm cleanup and illicit discharge eliminated.	Yes
IDID- 2065834	Dumped concrete slurry	Unknown	Transitory discharge, specific source unconfirmed.	Yes
IDID- 2070157	Litter and floatables	Unknown	Transitory discharge, specific source unconfirmed.	Yes
IDID- 2074370	Paint	Single family home	A Corrective Action Notice was issued. SWPD re-inspected to confirm cleanup and illicit discharge eliminated.	Yes
IDID- 2075107	Vehicle wash with detergent	Autobody shop	SWPD re-inspected to confirm cleanup and illicit discharge eliminated.	Yes
IDID- 2075985	Salt	Salt pile	A Corrective Action Notice was issued. SWPD re-inspected to confirm cleanup and illicit discharge eliminated.	Yes
IDID- 2076048	Sanitary sewage	Apartment complex	A Corrective Action Notice was issued. SWPD re-inspected to confirm cleanup and illicit discharge eliminated.	Yes
IDID- 2080396	Sanitary sewage	Townhome	SWPD re-inspected to confirm cleanup and illicit discharge eliminated.	Yes

Fairfax County 2023 MS4 Program Plan and Annual Report Appendix R3

IDID Number	Туре	Source	Follow-Up Activities	Discharge Eliminated? (Yes / No)
IDID- 2081225	Litter and floatables	Shopping center	A Corrective Action Notice was issued. SWPD re-inspected to confirm cleanup and illicit discharge eliminated.	Yes
IDID- 2081534	Fats, oils and grease (FOG)	Unknown	Transitory discharge, specific source unconfirmed.	Yes
IDID- 2082270	Sanitary sewage	Church private sanitary lateral	SWPD re-inspected to confirm cleanup and illicit discharge eliminated.	Yes
IDID- 2083866	Construction site runoff	Site construction	VA Department of Environmental Quality was notified. SWPD re-inspected to confirm cleanup and illicit discharge eliminated.	Yes
IDID- 2084234	Litter and floatables	Convenience store	A Corrective Action Notice was issued. SWPD re-inspected to confirm cleanup and illicit discharge eliminated.	Yes
IDID- 2085666	Litter and floatables	Litter complaint	SWPD re-inspected to confirm cleanup and illicit discharge eliminated.	Yes
IDID- 2087674	Potable Water	Town of Herndon water main	SWPD re-inspected to confirm cleanup and illicit discharge eliminated.	Yes
IDID- 2087687	Litter and floatables	Litter complaint	Transitory discharge, specific source unconfirmed.	Yes

IDID Number	Туре	Source	Follow-Up Activities	Discharge Eliminated? (Yes / No)
IDID- 2088809	Sanitary sewage	Strip mall	VA Department of Environmental Quality was notified. A Notice of Violation was issued. SWPD re-inspected to confirm cleanup and illicit discharge eliminated.	Yes
IDID- 2089567	Construction site runoff	Site construction	SWPD re-inspected to confirm cleanup and illicit discharge eliminated.	Yes
IDID- 2089660	Litter and floatables	Bowling alley parking lot	A Corrective Action Notice was issued. SWPD re-inspected to confirm cleanup and illicit discharge eliminated.	Yes
IDID- 2090179	Salt	Industrial park	SWPD re-inspected to confirm cleanup and illicit discharge eliminated.	Yes
IDID- 2090180	Salt	Office building	SWPD re-inspected to confirm cleanup and illicit discharge eliminated.	Yes
IDID- 2090455	Vehicle wash with detergent	Gas station car wash	Fairfax County's Dry Weather Screening Program referred the location. A Corrective Action Notice was issued. SWPD re- inspected to confirm cleanup and illicit discharge eliminated.	Yes
IDID- 2090457	Unconfirmed	Unknown	Fairfax County's Dry Weather Screening Program referred the location. Transitory discharge, specific source unconfirmed.	Yes
IDID- 2090637	Litter and floatables	Townhomes	Transitory discharge, specific source unconfirmed.	Yes

Fairfax County 2023 MS4 Program Plan and Annual Report Appendix R3

IDID Number	Туре	Source	Follow-Up Activities	Discharge Eliminated? (Yes / No)
IDID- 2092298	Sediment	Unknown	Transitory discharge, specific source unconfirmed.	Yes
IDID- 2092669	Litter and floatables	Possibly a contractor	Transitory discharge, specific source unconfirmed.	Yes
IDID- 2092843	Concrete slurry	Concrete plant	VA Department of Environmental Quality was notified. SWPD re-inspected to confirm cleanup and illicit discharge eliminated.	Yes
IDID- 2093541	Dumped trash / dumpster	Shopping center	A Corrective Action Notice was issued. SWPD re-inspected to confirm cleanup and illicit discharge eliminated.	Yes
IDID- 2094169	Salt	Shopping center	SWPD re-inspected to confirm cleanup and illicit discharge eliminated.	Yes
IDID- 2095505	Sediment	Water utility	VA Department of Environmental Quality was notified.	Yes
IDID- 2096010	Dumped plant material	Horse farm	VA Department of Environmental Quality was notified. A Corrective Action Notice was issued.	Yes
IDID- 2097615	Water from Hydrovac truck	Contractor	A Corrective Action Notice was issued. SWPD re-inspected to confirm cleanup and illicit discharge eliminated.	Yes

IDID Number	Туре	Source	Follow-Up Activities	Discharge Eliminated? (Yes / No)
IDID- 2098914	Concrete slurry from drilling	Drilling company	VA Department of Environmental Quality was notified. A Corrective Action Notice was issued. SWPD re- inspected to confirm cleanup and illicit discharge eliminated.	Yes
IDID- 2099029	Litter and floatables	Townhomes	Transitory discharge, specific source unconfirmed.	Yes
IDID- 2100508	Pool plaster (concrete slurry)	Pool company	A Corrective Action Notice was issued. SWPD re-inspected to confirm cleanup and illicit discharge eliminated.	Yes
IDID- 2100509	Animal waste	Single family home	SWPD re-inspected to confirm cleanup and illicit discharge eliminated.	Yes
IDID- 2100510	Chemicals	Unknown	VA Department of Environmental Quality was notified. Transitory discharge, source unconfirmed.	Yes
IDID- 2101098	Asphalt particles	Single family home	VA Department of Environmental Quality was notified. A Corrective Action Notice was issued. SWPD re- inspected to confirm cleanup and illicit discharge eliminated.	Yes
IDID- 2102230	Wastewater from kitchen sink	Single family home	SWPD re-inspected to confirm cleanup and illicit discharge eliminated.	Yes
IDID- 2102232	Swimming pool discharge	Community swimming pool	SWPD re-inspected to confirm cleanup and illicit discharge eliminated.	Yes

IDID Number	Туре	Source	Follow-Up Activities	Discharge Eliminated? (Yes / No)
IDID- 2102660	Chemicals	Single family home	VA Department of Environmental Quality was notified. A Corrective Action Notice was issued. SWPD re- inspected to confirm cleanup and illicit discharge eliminated.	Yes
IDID- 2102901	Dumped plant material	Single family home	SWPD re-inspected to confirm cleanup and illicit discharge eliminated.	Yes
IDID- 2103254	Unconfirmed	Possibly a contractor	Transitory discharge, source unconfirmed.	Yes
IDID- 2103716	Chemicals	William A Hazel facility	VA Department of Environmental Quality was notified.	Yes
IDID- 2104723	Paint	Single family home	A Corrective Action Notice was issued. SWPD re-inspected to confirm cleanup and illicit discharge eliminated.	Yes
IDID- 2106203	Wash water with detergent	Shopping center	A Corrective Action Notice was issued. SWPD re-inspected to confirm cleanup and illicit discharge eliminated.	Yes
IDID- 2106821	Litter and floatables	Multiple	A Corrective Action Notice was issued. This is an open investigation.	No
IDID- 2107361	Litter and floatables	Gas station	SWPD re-inspected to confirm cleanup and illicit discharge eliminated.	Yes

IDID Number	Туре	Source	Follow-Up Activities	Discharge Eliminated? (Yes / No)
IDID- 2107388	Chemicals	Asphalt contractor	VA Department of Environmental Quality was notified. SWPD re-inspected to confirm cleanup and illicit discharge eliminated.	Yes
IDID- 2107532	Urine dumped from plastic bottles	Single family home	A Corrective Action Notice was issued. SWPD re-inspected to confirm cleanup and illicit discharge eliminated.	Yes
IDID- 2108951	Landscaping debris	Townhomes	Transitory discharge, source unconfirmed.	Yes
IDID- 2108953	Mulch	Mulch facility	SWPD re-inspected to confirm cleanup and illicit discharge eliminated.	Yes
IDID- 2109154	Dumped brick and concrete	Unknown	Transitory discharge, source unconfirmed.	Yes
IDID- 2109602	Dumpster fluid	Restaurant	SWPD re-inspected to confirm cleanup and illicit discharge eliminated.	Yes
IDID- 2115127	Chemicals	Auto repair shop	A Corrective Action Notice was issued. SWPD re-inspected to confirm cleanup and illicit discharge eliminated.	Yes
IDID- 2115244	pool discharge swimming pool		A Corrective Action Notice was issued. SWPD re-inspected to confirm cleanup and illicit discharge eliminated.	Yes
IDID- 2115443	Chemicals	Construction site	SWPD re-inspected to confirm cleanup and illicit discharge eliminated.	Yes

IDID Number	Туре	Source	Follow-Up Activities	Discharge Eliminated? (Yes / No)
IDID- 2116216	Construction site runoff	Single family home	SWPD re-inspected to confirm cleanup and illicit discharge eliminated.	Yes

Appendix R4

List of Spills, the Source (Identified to the Best of the County's Ability), and a Description of Follow-up Activities Taken

Fairfax County 2023 Annual Report and Program Plan Appendix R4

From July 1, 2022 to June 30, 2023, spill response personnel responded to 6 spills that had the potential to discharge into the MS4. The investigations are summarized below.

Date	Spill	Source	Follow-up Activities Taken
7/6/2022	Diesel Fuel, approximately 40 gallons	Accidental release	Spill was mitigated by issuing a notice of violation with the applicable codes pertaining to the hazmat discharge. Fire department personnel remediated the spill and clean-up operation. VA DEQ and Fairfax County Stormwater were notified.
7/14/2022	Engine Oil, 500 mL	Accidental release	Spill clean-up was conducted by responsible party.
10/24/2022	Unknown contaminant, amount unknown	Accidental release	No data at this time.
1/29/2023	Uknown contaminant, amount unknown	Accidental release	No data at this time.
4/6/2023	Construction byproduct, amount unknown	Improper Discharge	Responsible party was issued a Notice of Violation. DEQ and Fairfax County Stormwater were notified.
4/4/2023	HAZMAT product, amount unknown	Accidental Release	Spill was cleaned-up before entering storm drain. Fire department personnel responded and performed a pH test on waterbody before clean-up commenced. Level was normal.

Appendix R5

List of Industrial and High Risk Runoff Facilities Inspected During the Reporting Period

Fairfax County has established guidelines by which Stormwater Planning Division Code Specialists and Ecologists conduct inspections of points of connection to the Fairfax County municipal separate storm sewer system (MS4) and outdoor activities associated with industrial and high risk runoff (IHRR) facilities located within Fairfax County's regulated MS4 service area. At a minimum, the County will inspect VPDES industrial stormwater permitted outfalls connected to its MS4 once every five years consistent with the MS4 permit requirement. Priority is given to facilities with the highest perceived risk, especially major automotive facilities. For more details, see "Standard Operating Procedures for Industrial and High Risk Runoff (IHRR) Program MS4 Point of Connection and Facility Inspections" (Appendix P9 of the Program Plan).

From July 1, 2022 to June 30, 2023, the County evaluated 40 facilities on its list of potential IHRR facilities. The evaluations are listed below. Of the 40 reported evaluations, the County inspected the points of connection to the MS4 from 35 facilities in the regulated MS4 service area; these facilities are distinguished below with bold facility ID numbers. The remaining 5 facilities were found to be closed, moved outside the County, or not having industrial or high risk activities; those facilities will be removed from the inspection program as the County continues to refine its facility list.

IHRR Facility ID	VPDES Permit Type (if applicable)	Primary SIC Code	Primary SIC Description	Inspection Date
IHR099106458	N.A.	753201	Automobile Body-Repairing	7/20/2022
IHR099110241	N.A.	Not found*	N.A.	7/20/2022
IHR099105809	N.A.	753812	Truck-Repairing	8/8/2022
IHR099106474	N.A.	581208	Auto repair and salvage	9/16/2022
IHR099107031	N.A.	753801	Automobile Repairing	9/26/2022
IHR099106990	N.A.	328101	Granite Products-Manufacturers	9/26/2022
IHR030205775	N.A.	554101	Service Stations-Gasoline	9/27/2022
IHR099110239	N.A.	Not found*	No outdoor activity	9/28/2022
IHR030206617	N.A.	753801	Automobile Repairing	9/30/2022
IHR030205777	N.A.	753801	Automobile Repairing	9/30/2022
IHR099306634	N.A.	347917	Powder Processing-Industrial (Mfrs)	11/18/2022
IHR099306375	N.A.	753201	Automobile Body-Repairing	11/18/2022
IHR099306552	N.A.	753801	Automobile Repairing	11/18/2022
IHR099307845	N.A.	753201	Automobile Repair	11/18/2022
IHR099307846	N.A.	753801	Automobile Repairing	11/18/2022
IHR099301081	N.A.	328102	Marble Products-Natural- Manufacturers	2/24/2023
IHR099306136	N.A.	754901	Wrecker Service	2/24/2023
IHR099307835	N.A.	753801	Automobile Repairing	2/24/2023

IHRR Facility ID	VPDES Permit Type (if applicable)	Primary SIC Code	Primary SIC Description	Inspection Date
IHR099306735	N.A.	347102	Metal Finishers (Mfrs)	2/24/2023
IHR099310254	N.A.	Not found*	N.A.	2/24/2023
IHR099106456	N.A.	753201	Automobile Body-Repairing	3/17/2023
IHR099106523	N.A.	753801	Automobile Repairing	3/17/2023
IHR099106584	N.A.	554101	Service Stations-Gasoline	3/22/2023
IHR083106525	N.A.	753801	Automobile Repairing	3/31/2023
IHR083106620	N.A.	753801	Automobile Repairing	3/31/2023
IHR083106307	N.A.	899999	Services Nec	3/31/2023
IHR099302888	N.A.	328102	Marble Products-Natural- Manufacturers	4/26/2023
IHR099306012	N.A.	753801	Automobile Repairing	4/26/2023
IHR099306453	N.A.	753201	Automobile Body-Repairing	4/26/2023
IHR099110354	N.A.	141101	Stone-Natural	5/1/2023
IHR099106853	N.A.	753801	Automobile Repairing	5/1/2023
IHR099108515	N.A.	554101	Service Stations-Gasoline	5/5/2023
IHR099105789	N.A.	753801	Automobile Repairing	5/5/2023
IHR099409019	N.A.	503211	Sand	5/5/2023
IHR108109887	N.A.	503202	Marble-Natural (Whls)	6/5/2023
IHR108100244	N.A.	328101	Granite Products-Manufacturers	6/5/2023
IHR108106995	N.A.	328101	Granite Products-Manufacturers	6/5/2023
IHR108109060	N.A.	503204	Granite (Whls)	6/5/2023
IHR108110350	N.A.	521126	Building Materials	6/7/2023
IHR108109936	N.A.	359903	Machine Shops (Mfrs)	6/7/2023

^{*}Facility was identified as IHRR by field observation of Fairfax County inspectors. The facility is not listed in the third-party vendor database used by Fairfax County to identify SIC codes.

Appendix R6

Updated List of High Priority Municipal Facilities with a High Potential of Discharging Pollutants

List of High Priority Municipal Facilities with a High Potential of Discharging Pollutants

Fairfax County High Priority Municipal	Facility Address
Facilities with a High Potential of Discharging	
Huntley Meadows Maintenance Facility	6901 S. Kings HWY, Alexandria, VA 22310
Wakefield Park Maintenance Facility	8100 Braddock Rd. Annandale, VA 22003
Oak Marr Maintenance Facility	3200 Jermantown Rd, Oakton, VA 22124
Fred's Oak (Robert P. McMath Center)	6000 Freds Oak Rd. Burke, VA 22015
Burke Lake Maintenance Facility	10401 Burke Lake Rd, Fairfax Station, VA 22039
Lake Fairfax Maintenance Facility	1410 Hunter Mill Rd. Reston, VA 20190
Greenspring Gardens	4601 Green Spring Rd, Alexandria, VA 22312
Pinecrest Maintenance Facility	4531 Braddock Rd. Alexandria, VA 22312
Jefferson District Maintenance Facility	7900 Lee Hwy. Falls Church, VA 22042
Annandale Maintenance Facility	4030 Hummer Rd. Annandale, VA 22003
Greendale Maintenance Facility	6700 Telegraph Rd. Alexandria, VA 22310
Pleasant Valley Maintenance Facility	4715 Pleasant Valley Rd. Chantilly, VA 20151
Twin Lakes Maintenance Facility	6201 Union Mill Rd. Clifton, VA 20124
Flatlick Maintenance Facility	4501 Brookfield Corporate Dr. Chantilly, VA 20151
Maintenance & Stormwater Management	10635 West Dr. Fairfax, VA 22030
Division	
Central Maintenance Facility	5414 Ladue Ln. Fairfax, VA 22030
Dulles Maintenance Facility	4450 Upper Cub Run Drive Chantilly, VA 20151
Lake Accotink Park Maintenance Facility	7500 Accotink Park Rd, Annandale, VA 22003
Frying Pan Farm Park	2739 West Ox Rd, Herndon, VA 20171
Laurel Hill Golf Course and Maintenance Facility	9105 Hooes Road, Lorton, VA 22079
Woodson High School	9525 Main St, Fairfax, VA 22031

Appendix R7 Public Education and Participation Program Effectiveness Overview

During the 2023 reporting period, Fairfax County supported the Northern Virginia Clean Water Partners Only Rain Down the Drain campaign, a regional stormwater education campaign. The campaign uses radio advertising, online advertising and cable TV advertising to educate the public about preventing water pollution. The campaign includes several television ads to help residents visualize water pollution, and includes pollution prevention messages related to pet waste, motor oil, and fertilizer.

During 2023, a survey was conducted of approximately 500 northern Virginia residents to measure the effectiveness of the campaign. Thirty-four percent of the respondents recalled seeing the advertisements on TV, Facebook, or Twitter. This is similar to the 2022 respondents, where thirty-four percent recalled seeing advertisements. However, thirty-three percent of respondents in 2023 remember specific opportunities to participate in water quality improvement activities. In 2022 only twenty-four percent of respondents remember specific opportunities to participate in water quality improvement activities, a nine percent increase. Of those respondents who recalled the ads, sixty-five percent state they now pick up their pet waste more often, sixty-six percent who state they plan to fertilize fewer times per year, and sixty-six percent are more careful with motor oil. Social media was added to the campaign to reach more residents.

Summary of Northern Virginia Clean Water Partne	are Regional Stormwater Education Campaign
Television Ads	ers Regional Stormwater Education Campaign
Number of views reached	865,060
Social Media	003,000
Post Engagements (Facebook & Twitter)	22,151
Post Link Clicks (Facebook & Twitter)	7,103
	7,103
Annual Survey Results	500
Number of residents surveyed	596
Number of survey respondents that recall seeing	61%
the Only Rain Down the	
Storm Drain logo	
Those who saw the ads made the following	
behavior changes:	
Pick up pet waste more often	65%
Fertilize fewer times per year	66%
More careful with motor oil	66%
Have heard of opportunities to participate in	33%
water quality activities	
Felt confident that they would know where to	57%
report potential water pollution	
Leave their grass clippings on the lawn	29%
Sweep or blow grass clippings back into the lawn	53%
from the street.	
Wash their vehicle at home	21%

^{*}Estimated viewership numbers for TV ads; can include viewers who viewed the ad more than once.

Appendix R8

List of County's Public Outreach and Education Activities and the Estimated Number of Individuals Reached through the Activities

The MS4 Public Education and Participation Team meets at least once a year with the partners to assess the current outreach efforts. Additional meetings may take place to improve existing outreach or develop new outreach. Below is a summary of outreach and education activities and estimated number of individuals reached for each of the ten messages required in Part I.B.2.j)1) of the permit.

		1	-	Below is a summary of outreach and educa	T T T T T T T T T T T T T T T T T T T	I	1	T	coouges required							
Implementer	Date	Date Specific or multiple events?	Category	Activity	New Activity for Reporting Year (Yes/No)	Number of Engagements	Engagement Units	Public reporting of illicit discharges or improper disposal	Individual and group involvement in local water quality improvement initiatives	Encourage integrated management practice (IMP) plans at public and private golf courses	Proper management disposal of used doil and household hazardous wastes	Proper disposal of pet waste and household yard waste	Promote and publicize the use of the permittee's litter prevention program	Methods for residential car washing that minimize water quality impacts	Proper use, application, and disposal of PHF by public, commercial, and private	Target commercial, industrial, and institutional entities likely to have significant stormwater impacts
CFC	7/1/2022	Date Specific	Social Media	Plastic Free July campaign kickoff (FB, IG, TW)	No	212	Impressions/Views						x			
CFC	7/2/2022	Date Specific	Engagement Activity/Workshop/Presontation	Pilot program with Centreville HS for Sports Field Recycling	No	2,700	Individuals/participants/att endees/customers/recipie nts						х			
CFC	7/5/2022	Date Specific	Social Media	Social media story: Plastic Free July pledge share (FB, IG)	No	88	Impressions/Views						x			
CFC	7/6/2022	Date Specific	Social Media	Social media post: Plastic Free July Tip post 2 (FB, IG, TW)	No	154	Impressions/Views						х			
CFC	7/13/2022	Date Specific	Social Media	Social media post: Plastic Free July post tip 3 (FB, IG, TW)	No	178	Impressions/Views						х			
CFC	7/18/2022	Date Specific	Engagement	e CF participated in VCN's Legislative meeting (off-season)	No		Individuals/participants/att endees/customers/recipie nts		х				х			
CFC	7/19/2022	Date Specific	Social Media	Social media post: Plastic Free July: beyond individual action (FB)	No	103	Impressions/Views						х			
CFC	7/20/2022	Date Specific	Social Media	Social media post: Plastic Free July Tip post 4 (FB, IG, TW)	No	218	Impressions/Views						х			
CFC	7/27/2022	Date Specific	Social Media	Social media post: Plastic Free July Tip post 5: Chemical Conversion (FB, IG, TW)	No	238	Impressions/Views						х			
CFC	8/8/2022	Date Specific	Social Media	Social media post: Farmer's Market Week campaign kickoff: Kick Single-Use Plastics (FB, IG, TW)	No	324	Impressions/Views						х			
CFC	8/10/2022	Date Specific	Engagement Activity/Workshop/Presontation	e Clean FFX on Campus (Longwood University) meeting	No	2	Individuals/participants/att endees/customers/recipie nts						х			
CFC	8/10/2022	Date Specific	Social Media	Social media post: Farmer's Market Week: Use Reuseables (FB, IG, TW)	No	254	Impressions/Views						х			
CFC	8/12/2022	Date Specific	Social Media	Social media post: Farmer's Market Week: Keep Streams Clean (FB, IG, TW)	No	234	Impressions/Views						х			
CFC	8/16/2022	Date Specific	Social Media	Social media post: Ask an Expert (FB)	No	179	Impressions/Views						х			
CFC	8/22/2022	Date Specific	Engagement Activity/Workshop/Presontation	Participated in Plastic Waste Prevention Advisory Council meeting	No	10	Individuals/participants/att endees/customers/recipie nts		х				х			
CFC	9/9/2022	Date Specific	Engagement Activity/Workshop/Presontation	Presented at NVRC Waste Board Meeting on Litter Solutions	No	150	Individuals/participants/att endees/customers/recipie nts						х			
CFC	9/16/2022	Date Specific	Engagement Activity/Workshop/Presontation	e CF participated in FEET	No	10	Individuals/participants/att endees/customers/recipie nts						х			
CFC	9/17/2022	Date Specific	Engagement Activity/Workshop/Presontation	Clean Fairfax contributions to Celebrate Sully event	No		Individuals/participants/att endees/customers/recipie nts						х			
CFC	9/24/2022	Date Specific	Social Media	Social media post: #NationalPublicLandsDay (TW)	No	65	Impressions/Views						х			
CFC	9/28/2022	Date Specific	Engagement Activity/Workshop/Presontation	CF presented on Fairfax Co Bag Fee at the VA Marine Debris Summit	No	150	Individuals/participants/att endees/customers/recipie nts						х			
CFC	9/28/2022	Date Specific	Social Media	Social media post: #NationalCoffeeDay (FB, TW)	No	380	Impressions/Views						х			
CFC	10/11/2022	Date Specific	Engagement Activity/Workshop/Presontation	Interview with GMU student	No	1	Individuals/participants/att endees/customers/recipie nts						х			
CFC	10/11/2022	Date Specific	Webpage/Online guides	Blog post on Virginia voters and plastic pollution survey results	No	26	Page views						х			
CFC	10/11/2022	Date Specific	Social Media	Social media post: Clean Water Week (FB, IG, TW)	No	341	Impressions/Views						х			
CFC	10/12/2022	Date Specific	Social Media	Social media post: Trace Zero Waste store (FB)	No	178	Impressions/Views						х			
CFC	10/12/2022	Date Specific	Social Media	Social media post: VA voters and plastic pollution survey (FB, IG, TW)	No	244	Impressions/Views						x			
	•	•	•	•	•	•	*									

									Required Public	Education/Patricipation Me	ssages (check all tha	t apply for each ac	tivity)	
Implementer	Date	Date Specific or multiple events?	Category	Activity	New Activity for Reporting Year (Yes/No)	Number of Engagements	Engagement Units	Public reporting of illicit discharges or improper disposal	Individual and group integrated involvement in local water quality improvement initiatives Individual and Encourage integrated management practice (IMP) plans at public and private golf courses	Proper dispos pet w. and household hazardous wastes	al of aste d nold publicize the use of the permittee's litter prevention	Methods for residential car washing that minimize water quality impacts	Proper use, application, and disposal of PHF by public, commercial, and private applicators and distributors	Target commercial, industrial, and institutional entities likely to have significant stormwater impacts
CFC	10/13/2022	Date Specific	Social Media	Social media post: Clean Water part 2 (FB)	No	98	Impressions/Views				х			
CFC	10/25/2022	Date Specific	Webpage/Online guides	Blog post on greenwashing cleaning products	No	1	Page views				х			
CFC	10/28/2022	Date Specific	Social Media	Social media post: 5 spooky climate change facts (for Halloween) (FB)	No	69	Impressions/Views				х			
CFC	10/31/2022	Date Specific	Engagement Activity/Workshop/Prese ntation	CF attended VCN Legislative Committee meeting	No	50	Impressions/Views				х			
CFC	11/1/2022	Date Specific	Social Media	Social media post: compost your leftover pumpkins (FB, IG)	No	1,637	Impressions/Views				х			
CFC	11/2/2022	Date Specific	Engagement Activity/Workshop/Prese ntation	Presentation about pollution to Cherry Run Elementary's Green Team	No	15	Individuals/participants/att endees/customers/recipie nts				х			
CFC	11/3/2022	Date Specific	Social Media	Social media post: Cherry Run presentation (FB, IG)	No	214	Impressions/Views				х			
CFC	11/15/2022	Date Specific	Social Media	Social media posts: America Recycles Day (FB, IG)	No	415	Impressions/Views				x			
CFC	11/17/2022	Date Specific	Webpage/Online guides	Blog post: America Recycles Day x Environmental News Roundup	No	1	Page views				х			
CFC	11/24/2022	Date Specific	Social Media	Social media post: Sustainable Thanksgiving (full series) (FB, IG)	No	846	Impressions/Views				х			
CFC	11/26/2022	Date Specific	Social Media	Social media post: Small Business Saturday (FB, IG)	No	13	Impressions/Views				х			
CFC	11/29/2022	Date Specific	Newsletter/Flier/Guide	EcoPrint calendar feature: Protecting the Beauty of the Chesapeake Bay	No	1,000	Number Distributed		х		х			
CFC	12/7/2022	Date Specific	Engagement Activity/Workshop/Prese ntation	CF attended CVW Stormwater and Plastic Pollution Webinar	No	40	Individuals/participants/att endees/customers/recipie nts				x			
CFC	12/12/2022	Date Specific	Engagement Activity/Workshop/Prese ntation	CF participated in VCN Legislative Committee meeting (zoom)	No	50	Individuals/participants/att endees/customers/recipie nts				x			
CFC	12/17/2022	·	1	Social media post: Kittens storm drains (FB)	No		Impressions/Views				х			
CFC	12/22/2022	Date Specific	Social Media	Social media post: Holiday Tips (FB, IG)	No	1,103	Impressions/Views				Х			
CFC	1/4/2023	Date Specific	Social Media	Social media post: Recycle Christmas trees (FB, TW)	No	6	Impressions/Views				х			
CFC	1/4/2023	Date Specific	Engagement Activity/Workshop/Prese ntation	CF attended CCWC Stormwater Work Group call (zoom)	No	20	Individuals/participants/att endees/customers/recipie nts				x			
CFC	1/10/2023	Date Specific	Engagement Activity/Workshop/Prese ntation	CF attended CCWC Federal Updates zoom call	No	30	Individuals/participants/att endees/customers/recipie nts				×			
CFC	2/3/2023	Date Specific	Cleanup	Q3 MS4 Compliance Monitoring	No		Site visits		х		х			
CFC	2/8/2023	Date Specific	Social Media	Social media post: RGGI call to action (TW, IG, FB)	No	698	Impressions/Views				х			
CFC	2/9/2023	Date Specific	Engagement Activity/Workshop/Prese ntation	CF at Mid-Atlantic Marine Debris Plan - Consumer Debris Goal group meeting	No	25	Individuals/participants/att endees/customers/recipie nts		х		x			
CFC	2/11/2023	Date Specific	Engagement Activity/Workshop/Prese ntation	36th Annual Mt Vernon Town Hall (exhibitor)	No	500	Individuals/participants/att endees/customers/recipie nts			х	х			
CFC	2/14/2023	Date Specific	Social Media	Social media post: Happy Valentine's Day (TW, IG, FB)	No	1,464	Impressions/Views				х			
CFC	3/6/2023	Date Specific	Webpage/Online guides	Blog post: What's in a Bottle (plastic)	No	3	Page views				х			

										Required Public	Education/Patricipa	tion Message	s (check all that a	apply for each act	tivity)	
Implementer	Date	Date Specific or multiple events?	Category	Activity	New Activity for Reporting Year (Yes/No)	Number of Engagements	Engagement Units	Public reporting of illicit discharges or improper disposal	Individual and group involvement in local water quality improvement initiatives	Encourage integrated management practice (IMP) plans at public and private golf courses	Proper management disposal of used oil and household hazardous wastes	Proper disposal of pet waste and household yard waste	Promote and publicize the use of the permittee's litter prevention program	Methods for residential car washing that minimize water quality impacts	disposal of PHF by public, commercial, and private	Target commercial, industrial, and institutional entities likely to have significant stormwater impacts
CFC	3/10/2023	Date Specific	Social Media	Social media post: order spring cleanup supplies (FB, IG)	No	576	Impressions/Views						х			
CFC	3/14/2023	Date Specific	Social Media	Social media post: Green Business Forum (FB, TW)	No	152	Impressions/Views						х			
CFC	3/15/2023	Date Specific	Engagement Activity/Workshop/Presentation	Presentation at Stormwater and Plastic Pollution Workshop	No	100	Individuals/participants/att endees/customers/recipie nts		х				х			
CFC	3/16/2023	Date Specific	Engagement Activity/Workshop/Presentation	Presentation at Greensprings	No	200	Individuals/participants/att endees/customers/recipie nts		х			х	х			
CFC	3/18/2023	Date Specific	Engagement Activity/Workshop/Presentation	Special Awards Judge at the Regional Science Fair	No	350	Individuals/participants/att endees/customers/recipie nts						х			
CFC	3/19/2023	Date Specific	Engagement Activity/Workshop/Presentation	Birds & Beers cleanup event at Aslin	No	12	Individuals/participants/att endees/customers/recipie nts		х				х			
CFC	3/19/2023	Date Specific	Social Media	Social media post: Earth Month+ week 1 (FB, IG, TW)	No	383	Impressions/Views						х			
CFC	3/21/2023	Date Specific	Cleanup	OSS site visit	No	8	Individuals/participants/att endees/customers/recipie nts		x				х			
CFC	3/22/2023	Date Specific	Social Media	Social media post: World Water Day (FB, IG)	No	281	Impressions/Views						х			
CFC	3/26/2023	Date Specific	Social Media	Social media post: Earth Month+ week 2 (FB, IG, TW)	No	304	Impressions/Views						х			
CFC	3/28/2023	Date Specific	Social Media	Social media post: reminders about RGGI (FB & IG stories, TW)	No	90	Impressions/Views						х			
CFC	3/29/2023	Date Specific	Cleanup	OSS site visit	No	8	Individuals/participants/att endees/customers/recipie nts		х				х			
CFC	3/31/2023	Date Specific	Social Media	Social media post: reminder about cleanup supplies (FB, IG)	No	314	Impressions/Views						Х			
CFC	3/31/2023	Date Specific	Engagement Activity/Workshop/Prese ntation	CF at the Plastic Waste Prevention Advisory Council in Charlottesville	No	10	Individuals/participants/att endees/customers/recipie nts						х			
CFC	4/2/2023	Date Specific	Social Media	Social media post: Earth Month+ week 3 (FB, IG, TW)	No	258	Impressions/Views						х			
CFC	4/4/2023	Date Specific	Engagement Activity/Workshop/Presentation	Interview with GMU student	No	1	Individuals/participants/att endees/customers/recipie nts						х			
CFC	4/5/2023	Date Specific	Engagement Activity/Workshop/Presentation	Presentation to Girl Scout troop on Going Green and Litter in FFX Co	No	25	Individuals/participants/att endees/customers/recipie nts						x			
CFC	4/6/2023	Date Specific	Social Media	Social media post: Earth Daze announcement (CF graphics) (FB, IG, TW)	No	429	Impressions/Views						x			
CFC	4/9/2023	Date Specific	Social Media	Social media post: Earth Month+ week 4 (FB, IG, TW)	No	221	Impressions/Views						х			
CFC	4/12/2023	Date Specific	Social Media	Blog post: Earth Month+ and upcoming events	No	5	Impressions/Views						х			
CFC	4/16/2023	Date Specific	Social Media	Social Media post: Earth Month+ Week 5 (FB, IG, TW)	No	295	Impressions/Views						х			
CFC	4/16/2023	Date Specific	Engagement Activity/Workshop/Presentation	Earth Daze	No	200	Individuals/participants/att endees/customers/recipie nts		х				х			
CFC	4/18/2023	Date Specific	Social Media	Blog post: Fairfax folks pick up	No	4	Page views						х			

										Required Public	Education/Patricipa	ation Message	es (check all that a	apply for each ac	tivity)	
Implementer	Date	Date Specific or multiple events?	Category	Activity	New Activity for Reporting Year (Yes/No)	Number of Engagements	Engagement Units	Public reporting of illicit discharges or improper disposal	Individual and group involvement in local water quality improvement initiatives	Encourage integrated management practice (IMP) plans at public and private golf courses	Proper management disposal of used oil and household hazardous wastes	Proper disposal of pet waste and household yard waste	Promote and publicize the use of the permittee's litter prevention program	Methods for residential car washing that minimize water quality impacts	Proper use, application, and disposal of PHF by public, commercial, and private applicators and distributors	industrial, and institutional entities
CFC	4/19/2023	Date Specific	Cleanup	Stohlman Subaru corporate cleanup	No	15	Individuals/participants/att endees/customers/recipie nts		х				х			
CFC	4/20/2023	Date Specific	Social Media	Social media post: Stohlman cleanup (FB, IG)	No	33	Impressions/Views						х			
CFC	4/20/2023	Date Specific	Engagement Activity/Workshop/Presontation	e CF tabled at the Town of Vienna Green Expo	No	250	Individuals/participants/att endees/customers/recipie nts						x			
CFC	4/22/2023	Date Specific	Engagement Activity/Workshop/Presontation	Mt Vernon Environmental Expo (Earth Day) (*not in-person, but support)	No	250	Individuals/participants/att endees/customers/recipie nts						х			
CFC	4/23/2023	Date Specific	Social Media	Social media post: Earth Month+ Week 6	No	189	Impressions/Views						х			
CFC	4/25/2023	Date Specific	Engagement Activity/Workshop/Presontation	e Interview with George Mason University student	No	1	Individuals/participants/att endees/customers/recipie nts						х			
CFC	5/1/2023	Date Specific	Engagement Activity/Workshop/Presontation	e Meet with OSS leaders group: pilot brief	No	15	Individuals/participants/att endees/customers/recipie nts						х			
CFC	5/3/2023	Date Specific	Engagement Activity/Workshop/Presentation	e Interview with GMU student	No	1	Individuals/participants/att endees/customers/recipie nts						х			
CFC	5/11/2023	Date Specific	Engagement Activity/Workshop/Presontation	CF at Plastic Pollution Prevention Advisory Council meeting in Glen Allen, VA	No	10	Individuals/participants/att endees/customers/recipie nts						х			
CFC	5/12/2023	Date Specific	Social Media	Social media post: Bike to Work Day (FB)	No		Impressions/Views						х			
CFC	5/23/2023	Date Specific	Social Media	Social media post: Farmers Market reel (IG, FB)	No	408	Impressions/Views						Х			
CFC	5/23/2023	Date Specific	Cleanup	Q4 MS4 Compliance Monitoring	No	2	Individuals/participants/att endees/customers/recipie nts		х				х			
CFC	5/24/2023	Date Specific	Cleanup	OSS field visit (rolling out pilot)	No	8	Impressions/Views		х				х			
CFC	5/25/2023	Date Specific	Cleanup	Q4 MS4 Compliance Monitoring (pt. 2)	No	2	Individuals/participants/att endees/customers/recipie nts		х				х			
CFC	5/26/2023	Date Specific	Newsletter/Flier/Guide	Published EPS education brochure	No	100	Number Distributed						х			
CFC	5/26/2023	Date Specific	Webpage/Online guides	Published EPS education material on LFVA website	No	50	Site visits						х			
CFC	5/30/2023	Date Specific	Webpage/Online guides	Blog post: Environmental News Roundup	No	16	Page views						х			
CFC	6/1/2023	Date Specific	Social Media	Social post: about recent blog (TW, FB)	No	128	Page views						х			
CFC	6/1/2023	Date Specific	Engagement Activity/Workshop/Presentation	Co-presented on OSS with SWPD at the Mid-A Marine Debris Action Plan: Consumer Debris Workgroup summer meeting	No	30	Individuals/participants/att endees/customers/recipie nts						x			
CFC	6/7/2023	Date Specific	Engagement Activity/Workshop/Presontation	e CF attended CCWC stormwater group monthly call	No	20	Individuals/participants/att endees/customers/recipie nts						х			
CFC	6/8/2023	Date Specific	Social Media	Social post: World Oceans Day (FB, IG)	No	264	Impressions/Views						х			
CFC	6/13/2023	Date Specific	Engagement Activity/Workshop/Presontation	e CF attended CCWC Federal Updates call	No	15	Individuals/participants/att endees/customers/recipie nts						х			
CFC	6/15/2023	Date Specific	Engagement Activity/Workshop/Presontation	e CF attended ELI Summer Law School webinar: Clean Water Act	No	40	Individuals/participants/att endees/customers/recipie nts						х			
CFC	6/27/2023	Date Specific	Social Media	Social media post: sharing the EcoPrint article (FB)	No	106	Impressions/Views						х			

										Required Public	Education/Patricipa	tion Messages	s (check all that a	apply for each act	tivity)	
Implementer	Date	Date Specific or multiple events?	Category	Activity	New Activity for Reporting Year (Yes/No)	Number of Engagements	Engagement Units	Public reporting of illicit discharges or improper disposal	Individual and group involvement in local water quality improvement initiatives	Encourage integrated management practice (IMP) plans at public and private golf courses	Proper management disposal of used oil and household hazardous wastes	Proper disposal of pet waste and household yard waste		Methods for residential car washing that minimize water quality impacts	disposal of PHF by public, commercial, and private	Target commercial, industrial, and institutional entities likely to have significant stormwater impacts
CFC	6/27/2023	Date Specific	Webpage/Online guides	CF interviewed by EcoPrint for article	No	50	Page views						x			
CFC	Mulitple Sessions	Multiple	Engagement Activity/Workshop/Prese ntation	CF participated in VCN's Water Workgroup meeting	No	40	Individuals/participants/att endees/customers/recipie nts		х				х			
CFC	Mulitple Sessions	Multiple	Engagement Activity/Workshop/Prese ntation	CF participated in Virginia Coastal Alliance meeting	No	6	Individuals/participants/att endees/customers/recipie nts		х				х			
CFC	Mulitple Sessions	Date Specific	Engagement Activity/Workshop/Prese ntation	Attended VA Marine Debris Summit in VA Beach	No	150	Individuals/participants/att endees/customers/recipie nts						х			
CFC	Mulitple Sessions	Multiple	Engagement Activity/Workshop/Prese ntation	CF attended the VCN Resiliency group meeting	No	10	Individuals/participants/att endees/customers/recipie nts						х			
CFC	Mulitple Sessions	Multiple	Engagement Activity/Workshop/Prese ntation	CF attended the Virginia Plastic Pollution Prevention Network (VPPPN) zoom meeting	No	15	Individuals/participants/att endees/customers/recipie nts						х			
CFC	Mulitple Sessions	Multiple	Engagement Activity/Workshop/Prese ntation	CF attended VCN Legislative Committee zoom	No	50	Individuals/participants/att endees/customers/recipie nts						х			
CFC	Mulitple Sessions	Multiple	Engagement Activity/Workshop/Prese ntation	CF participated in Community-Based Social Marketing Workshop	No	95	Individuals/participants/att endees/customers/recipie nts						х			
CFC	Mulitple Sessions	Multiple	Cleanup	OSS pilot launch (CF + SWPD)	No	20	Individuals/participants/att endees/customers/recipie nts		х				х			
CFC	Mulitple Sessions	Date Specific	Social Media	Social media posts (multiple) from the VA Marine Debris Summit (TW)	No	631	Impressions/Views						х			
CWP	Mulitple Sessions	Multiple	Engagement Activity/Workshop/Prese ntation	Clean Water Partners Survey	No	596	Individuals/participants/att endees/customers/recipie nts		х		х	х		х	х	
CWP	Mulitple Sessions	Multiple	TV Advertisement	Clean Water Partners TV Ad Views	No	865,060	Impressions/Views		x		х	х		х	х	
CWP	Mulitple Sessions	Multiple	Social Media	Clean Water Partners Online Ad Views	No	29,254	Impressions/Views		х		х	х		х	х	
DPWES	Mulitple Sessions	Multiple	Webpage/Online guides	County Leaders Approve Elimination of Plastic Bags for Yard Waste	Yes	25	Page views					х				
DPWES	Mulitple Sessions	Multiple	Webpage/Online guides	Volunteering	No	4,532	Page views		х							
DPWES	Mulitple Sessions	Multiple	Webpage/Online guides	Water's Journey	No	1,048	Page views		х							
DPWES	Mulitple Sessions	Multiple	Webpage/Online guides	What's that Stuff in the Stream?	No	4,557	Page views	х	х		х	х	х	х		
DPWES	Mulitple Sessions	Multiple	Webpage/Online guides	Composting and More (alias)	No	62	Page views					х				
DPWES	Mulitple Sessions	Multiple	Webpage/Online guides	Pesticide Application Reporting	No	118	Page views								х	
DPWES	Mulitple Sessions	Multiple	Webpage/Online guides	Report a Problem	No	4,701	Page views	х								
DPWES	Mulitple Sessions	Multiple	Webpage/Online guides	Subscribe to Vacuum Leaf Collection Email Updates	No	3,177	Page views					х				
DPWES	Mulitple Sessions	Multiple	Webpage/Online guides	Vacuum Leaf Collection	No	12,263	Page views					х				

										Required Public	Education/Patricipa	ation Message	s (check all that a	apply for each act	tivity)	
Implementer	Date	Date Specific or multiple events?	Category	Activity	New Activity for Reporting Year (Yes/No)	Number of Engagements	Engagement Units	Public reporting of illicit discharges or improper disposal	Individual and group involvement in local water quality improvement initiatives	Encourage integrated management practice (IMP) plans at public and private golf courses	Proper management disposal of used d oil and household hazardous wastes	Proper disposal of pet waste and household yard waste	Promote and publicize the use of the permittee's litter prevention program	Methods for residential car washing that minimize water quality impacts	disposal of PHF by public, commercial, and private	Target commercial, industrial, and institutional entities likely to have significant stormwater impacts
DPWES	Mulitple Sessions	Multiple	Webpage/Online guides	What are Invasive Plants?	No	5	Page views		х							
DPWES	Mulitple Sessions	Multiple	Webpage/Online guides	You Can Help Prevent Pollution	No	596	Page views	х	х		х	х	х	х	х	
DPWES-PIO	15-Apr-23	Date Specific	Social Media	#ScoopThePoop social media post	Yes	540	Impressions/Views					х				
DPWES-PIO	29-Apr-23	Date Specific	Social Media	Pesticide Reduction social media post	Yes	347	Impressions/Views								х	
DPWES-PIO	1-Jun-23	Date Specific	Social Media	Operation Stream Shield social media post	Yes	202	Impressions/Views						x			
DPWES-PIO	3-Jun-23	Date Specific	Social Media	Responsibly Drain Your Pool social media post	Yes	97	Impressions/Views	х								
DPWES-PIO	8-Jun-23	Date Specific	Social Media	Only Rain Down The Drain social media post	Yes	2,103	Impressions/Views	х			х	х	х	х		
DPWES-PIO	13-Jun-23	Date Specific	Social Media	Pesticide Application Responsbilibity social media post	Yes	85	Impressions/Views								х	
DPWES-PIO	15-Jun-23	Date Specific	Social Media	Discharge Pool Harm reduction social media post	Yes	117	Impressions/Views	х								
FCPA	7/7/2022	Date Specific	Engagement Activity/Workshop/Prese ntation	WTGG and Dark skies tabling at Wolf Trap fireflies event	Yes	100	Individuals/participants/ attendees/customers/re cipients		х			х	х			
FCPA	7/18/2022	Date Specific	Engagement Activity/Workshop/Prese ntation	WTGG and Dark skies tabling at Wolf Trap fireflies event	Yes		Individuals/participants/ attendees/customers/re cipients		х			х	х			
FCPA	2/11/2023	Date Specific	Engagement Activity/Workshop/Prese ntation	WTGG tabling at Mount Vernon Town Meeting	Yes		Individuals/participants/ attendees/customers/re cipients		х		х	х	х			
FCPA	2/28/2023	Date Specific	Engagement Activity/Workshop/Prese ntation	WTGG 4-6th grade MWEE training for all FCPA staff and volunteers	Yes	27	Individuals/participants/ attendees/customers/re cipients		х		х	х	х	х		
FCPA	3/26/2023	Date Specific	Engagement Activity/Workshop/Prese ntation	Huntley Meadows Cleanup	Yes	6	Individuals/participants/ attendees/customers/re cipients		х			х	х			
FCPA	4/8/2023	Date Specific	Engagement Activity/Workshop/Prese ntation	WTGG tabling at Bluebell Event at RBP	Yes		Individuals/participants/ attendees/customers/re cipients		х		х	х	x			
FCPA	4/18/2023	Date Specific	Engagement Activity/Workshop/Prese ntation	WTGG tabling at SEAS Student Showcase	Yes	10	Individuals/participants/ attendees/customers/re cipients		х		х	х	x	х		
FCPA	4/20/2023	Date Specific	Engagement Activity/Workshop/Prese ntation	WTGG tabling at Vienna Sustainability Commision Earth Expo Event	Yes	18	Individuals/participants/ attendees/customers/re cipients		х		х	х	x			
FCPA	4/22/2023	Date Specific	Engagement Activity/Workshop/Prese ntation	WTGG tabling Earth Day at Sully	Yes		Number Distributed		х		х	х	X	х		
FCPA	4/26/2023	Date Specific	Engagement Activity/Workshop/Prese ntation	WTGG FEEE Earth Day presentation	Yes		Individuals/participants/ attendees/customers/re cipients	х	х		х	х	х	х		
FCPA	6/15/2023	Date Specific	Engagement Activity/Workshop/Prese ntation	GWGCSA	No	104	Individuals/participants/att endees/customers/recipie nts			х						
FCPA	Mulitple Sessions	Multiple	Newsletter/Flier/Guide	Resources Newsletters		-	Number Distributed		х			х			х	
FCPA	Mulitple Sessions	Multiple	Engagement Activity/Workshop/Prese ntation	Burke Lake Park Summer Event Series tabling for WTGG	Yes		Individuals/participants/ attendees/customers/re cipients		х		х	х	х	х		

										Required Public	Education/Patricipa	ation Message	s (check all that a	apply for each ac	tivity)	
Implementer	Date	Date Specific or multiple events?	Category	Activity	New Activity for Reporting Year (Yes/No)	Number of Engagements	Engagement Units	Public reporting of illicit discharges or improper disposal	Individual and group involvement in local water quality improvement initiatives	Encourage integrated management practice (IMP) plans at public and private golf courses	Proper management disposal of used oil and household hazardous wastes	Proper disposal of pet waste and household yard waste	Promote and publicize the use of the permittee's litter prevention program	Methods for residential car washing that minimize water quality impacts	disposal of PHF by public, commercial, and private	institutional entities
FCPA	Mulitple Sessions	Multiple	Engagement Activity/Workshop/Prese Intation	Rec-PAC MWEEs	Yes	972	Number Distributed	х	х		Х	x	х	х		
FCPA	Mulitple Sessions	Multiple	Engagement Activity/Workshop/Prese Nation	WTGG 4-6th Grade MWEEs	Yes	896	Number Distributed	х	х		x	х	х	х		
FCPS	Mulitple Sessions	Multiple	Newsletter/Flier/Guide (Get2Green Newsletter	No	11,903	Number Distributed		х							
FCPS	Mulitple Sessions	Multiple		Get2Green Twitter	No	1,112	Likes/Followers		х							
IDID	3/7/2023	Date Specific	inewsietter/Filer/Guide I	Field Guide to Fairfax County's Plants and Animals (Provided Material)	No	35	Number Distributed	х								
IDID	3/7/2023	Date Specific	Newsletter/Flier/Guide	Fairfax County Field Journal (Provided Material)	No	35	Number Distributed	х								
IDID	23-Mar	Date Specific	ntation	IDID Presentation to Boy Scout Troop in West Springfield	Yes	35	Individuals/participants/att endees/customers/recipie nts	х			х	х		х	х	
IDID	Mulitple Sessions	Multiple	guides	Car Washing the Right Way	No	1,061	Page views							х		
IDID	Mulitple Sessions	Multiple	Webpage/Online guides	Cooling Towers	No	230	Page views	x								
IDID	Mulitple Sessions	Multiple	Webpage/Online guides	Early Season Guidance for Draining Swimming Pools	No	125	Page views	х								
IDID	Mulitple Sessions	Multiple	guides	Polluted Runoff is a Leading Cause of Water Pollution	No	192	Page views	х								
IDID	Mulitple Sessions	Multiple	Webpage/Online guides	Proper Discharge of Swimming Pool Water	No	2,007	Page views	х								
IDID	Mulitple Sessions	Multiple	IActivity/Workshon/PI	Industrial and High Risk Runoff (IHRR) Program inspections and packet transfer	No	35	Number Distributed	x								x
IDID	Mulitple Sessions	Multiple	guides	Illicit Discharge and Improper Disposal (IDID) Program	No	832	Page views	х								
IDID	Mulitple Sessions	Multiple	Newsletter/Flier/Gui de	Pollution Prevention packet	No	188	Number Distributed	х			х	х	х	х	х	х
IDID	Mulitple Sessions	Multiple	Social Media	Be Winter Salt Smart (Facebook)	No	329	Impressions/Views	х	х							
IDID	Mulitple Sessions	Multiple	Social Media	Painting message (Facebook)	No	378	Impressions/Views									
IDID	Mulitple Sessions	Multiple	Engagement Activity/Workshop/Prese I ntation	Environmental Field Day Mentoring	No	8	Individuals/participants/att endees/customers/recipie nts	х			Х	x		х	х	
LDS	Mulitple Sessions	Multiple	Newsletter/Flier/Guide	RPA outreach		37,778	Number Distributed	х								х
MSMD	Mulitple Sessions	Multiple	Webpage/Online guides	Flatlick Branch Stream Restoration	No	238	Page views		х							
MSMD	Mulitple Sessions	Multiple	guides	Find Your Watershed	No	3,137	Page views		х							
MSMD	Mulitple Sessions	Multiple	Webpage/Online guides	FAQs: Stormwater Maintenance and Inspections (alias)	No	96	Page views	х	х		х	х				
NVSWCD	8/6/2022	Date Specific	Engagement Activity/Workshop/Prese I ntation	NVSWCD tabling at Fairfax County 4H Fair	Yes	45	Individuals/participants/ attendees/customers/re cipients		х				х			

									Required Public	Education/Patricipa	tion Message	s (check all that a	apply for each act	ivity)	
Implementer	Date	Date Specific or multiple events?	Category Activity	New Activity for Reporting Year (Yes/No)	Number of Engagements	Engagement Units	Public reporting of illicit discharges or improper disposal	Individual and group involvement in local water quality improvement initiatives	Encourage integrated management practice (IMP) plans at public and private golf courses	Proper management disposal of used oil and household hazardous wastes	Proper disposal of pet waste and household yard waste	Promote and publicize the use of the permittee's litter prevention program	Methods for residential car washing that minimize water quality impacts	disposal of PHF by public, commercial, and private	Target commercial, industrial, and institutional entities likely to have significant stormwater impacts
NVSWCD	8/11/2022	Date Specific	Engagement Activity/Workshop/Prese ntation NVSWCD tabling at Northern VA Native Plants for Landscape Professionals Conference	Yes	60	Individuals/participants/ attendees/customers/re cipients		x			x		x		
NVSWCD	9/25/2022	Date Specific	Engagement Activity/Workshop/Prese ntation NVSWCD stream monitoring station at Herndon NatureFest	Yes	300	Individuals/participants/ attendees/customers/re cipients		х			х	х			
NVSWCD	10/7/2022	Date Specific	Engagement Activity/Workshop/P MWEE for Marshall High School resentation	Yes	60	Individuals/participants/ attendees/customers/re cipients		х							
NVSWCD	12/3/2022	Date Specific	Engagement Activity/Workshop/P Water Keepers of Little Hunting Creek resentation	Yes	17	Individuals/participants/ attendees/customers/re cipients		х				х			
NVSWCD	3/8/2023	Date Specific	Engagement Activity/Workshop/Prese ntation Soil Health presentation for Providence Elementary School	Yes	90	Individuals/participants/ attendees/customers/re cipients		х							
NVSWCD	3/17/2023	Date Specific	Engagement Activity/Workshop/P Soil MWEE for Timber Lane Elementary resentation	Yes	60	Individuals/participants/ attendees/customers/re cipients		х							
NVSWCD	4/8/2023	Date Specific	Engagement Activity/Workshop/Prese ntation NVSWCD stream monitoring station at Bluebells at the Bend Festival	Yes	200	Individuals/participants/ attendees/customers/re cipients		х			х	х			
NVSWCD	4/27/2023	Date Specific	Engagement Activity/Workshop/Prese NVSWCD tabling at Mt. Vernon Environmental Expontation	Yes	200	Individuals/participants/ attendees/customers/re cipients		x			х	х	х		
NVSWCD	4/27/2023	Date Specific	Engagement Activity/Workshop/Prese ntation NVSWCD tabling at FCPA Earth Day at Sully	Yes	200	Individuals/participants/ attendees/customers/re cipients		х			х	х	х		
NVSWCD	5/13/2023	Date Specific	Engagement Activity/Workshop/Prese ntation NVSWCD tabling at Eagle Festival	Yes	100	Individuals/participants/ attendees/customers/re cipients		х			х	х	х		
NVSWCD	Mulitple Sessions	Multiple	Webpage/Online guides Earth Friendly Suburban Horse Keeping publication online/print - site visits	No	2,884	Site visits		х			х				
NVSWCD	Mulitple Sessions	Multiple	Webpage/Online guides Earth Friendly Suburban Horse Keeping publication online/print - page views	No	3,059	Page views		х			х				
NVSWCD	Mulitple Sessions	Multiple	Webpage/Online guides Rain Garden Design and Construction Guide for homeowners	No	7,425	Number Distributed		х						х	
NVSWCD	Mulitple Sessions	Multiple	Webpage/Online guides Residential Low Impact Landscaping Guide print/online	No	769	Number Distributed		х			х		х	х	х
NVSWCD	Mulitple Sessions	Multiple	Webpage/Online Solving Drainage and Erosion Problems Online Guide for guides Homeowners - site visits	No	117,274	Site visits		х			х		х		
NVSWCD	Mulitple Sessions	Multiple	Webpage/Online Solving Drainage and Erosion Problems Online Guide for guides Homeowners - page views	No	127,420	Page views		х			х		х		
NVSWCD	Mulitple Sessions	Multiple	Newsletter/Flier/Gui de Watershed Calendar Email Newsletter	No	27,416	Number Distributed		х		х	х	х	х	х	х
NVSWCD	Mulitple Sessions	Multiple	Engagement Activity/Workshop/P Enviroscape© Watershed Model (38 presentations) resentation	No	648	Individuals/participants/ attendees/customers/re cipients		х		х	х	х	х	х	х

									Required Public	Education/Patricipa	ation Message	s (check all that a	apply for each act	ivity)	
Implementer	Date	Date Specific or multiple events?	Category Activity	New Activity for Reporting Year (Yes/No)	Number of Engagements	Engagement Units	Public reporting of illicit discharges or improper disposal	Individual and group involvement in local water quality improvement initiatives	Encourage integrated management practice (IMP) plans at public and private golf courses	Proper management disposal of used oil and household hazardous wastes	Proper disposal of pet waste and household yard waste	Promote and publicize the use of the permittee's litter prevention program	Methods for residential car washing that minimize water quality impacts	Proper use, application, and disposal of PHF by public, commercial, and private applicators and distributors	industrial, and institutional entities
NVSWCD	Mulitple Sessions	Multiple	Engagement Activity/Workshop/P resentation Volunteer Biological Stream Monitoring Program (22 workshops)	No	387	Individuals/participants/ attendees/customers/re cipients		х			х	х	х	х	
NVSWCD	Mulitple Sessions	Multiple	Engagement Activity/Workshop/P Technical Assistance Requests and Site Visits resentation	No	85	Individuals/participants/ attendees/customers/re cipients		х			х		х	х	x
NVSWCD	Mulitple Sessions	Multiple	Engagement Activity/Workshop/P Conservation Assistance Program resentation	No	170	Individuals/participants/ attendees/customers/re cipients		х			х		х	х	×
NVSWCD	Mulitple Sessions	Multiple	Engagement Activity/Workshop/P resentation Conservation Planning for managers of 366.3 acres, included 18,068 feet of renewed buffer plans	No	3	Individuals/participants/ attendees/customers/re cipients		х			х			х	
NVSWCD	Mulitple Sessions	Multiple	Engagement Activity/Workshop/P resentation Build-Your-Own Rain Barrel Program (249 rain barrels distributed)	No		Individuals/participants/ attendees/customers/re cipients		х					х		
NVSWCD	Mulitple Sessions	Multiple	Engagement Activity/Workshop/P resentation Artistic Rain Barrel Program (3 painted rain barrels were placed on display at high-traffic locations in the region)	No	500	Individuals/participants/ attendees/customers/re cipients		х					х		
NVSWCD	Mulitple Sessions	Multiple	Engagement Activity/Workshop/P Green Breakfast Seminars - held 4 times this year resentation	No	123	Individuals/participants/ attendees/customers/re cipients		х			х	х	х		
NVSWCD	Mulitple Sessions	Multiple	Social Media NVSWCD Instagram - Followers	No	757	Likes/Followers		х		х	х	х	х	х	
NVSWCD	Mulitple Sessions	Multiple	Social Media NVSWCD Facebook - Followers	No	1,737	Likes/Followers		х		х	х	х	х	х	
NVSWCD	Mulitple Sessions	Multiple	Social Media NVSWCD website - site visits	No	159,762	Site visits		х		х	х	х	х	х	
NVSWCD	Mulitple Sessions	Date Specific	Engagement Activity/Workshop/P resentation MWEE for Explora/Explore Culmore (4 activities/presentations)	Yes	57	Individuals/participants/ attendees/customers/re cipients		х				х			
NVSWCD	Mulitple Sessions	Multiple	Engagement Activity/Workshop/Prese ntation Soils and Geology Class for Fairfax Master Naturalists (4 sessions)	Yes	88	Individuals/participants/ attendees/customers/re cipients		х							
NVSWCD	Mulitple Sessions	Multiple	Engagement Activity/Workshop/P Storm Drain Education and Labeling Program - Volunteers resentation	No	188	Individuals/participants/ attendees/customers/re cipients	х	х		x	х	х	х		
NVSWCD	Mulitple Sessions	Multiple	Engagement Activity/Workshop/Prese ntation Seedling Sale (7,266 native tree and shrub seedlings distributed)	No	484	Individuals/participants/ attendees/customers/re cipients		х							
NVSWCD	Mulitple Sessions	Multiple	Engagement Activity/Workshop/P Storm Drain Education and Labeling Program - Drains labeled resentation	No	2,074	Individuals/participants/ attendees/customers/re cipients	х	х		х	х	х	х		
NVSWCD	Mulitple Sessions	Multiple	Engagement Activity/Workshop/P resentation Storm Drain Education and Labeling Program - Households educated	No	3,985	Individuals/participants/att endees/customers/recipie nts	х	х		х	х	х	х		
NVSWCD	Mulitple Sessions	Multiple	Engagement Activity/Workshop/P Trapa bispinosa invasive plant removal (4 events) resentation	Yes	37	Individuals/participants/ attendees/customers/re cipients		х			х		х	х	х

										Required Public	Education/Patricipa	tion Message	s (check all that a	apply for each act	tivity)	
Implementer	Date	Date Specific or multiple events?	Category	Activity	New Activity for Reporting Year (Yes/No)	Number of Engagements	Engagement Units	Public reporting of illicit discharges or improper disposal	Individual and group involvement in local water quality improvement initiatives	Encourage integrated management practice (IMP) plans at public and private golf courses	Proper management disposal of used l oil and household hazardous wastes	Proper disposal of pet waste and household yard waste		Methods for residential car washing that minimize water quality impacts	disposal of PHF by public, commercial, and private	Target commercial, industrial, and institutional entities likely to have significant stormwater impacts
NVSWCD	Mulitple Sessions	Multiple	Engagement Activity/Workshop/P resentation	Worm Composter Workshops (2 workshops)	Yes		Individuals/participants/ attendees/customers/re cipients		х			х				
NVSWCD	Mulitple Sessions	Multiple	Engagement Activity/Workshop/P resentation	Project WET's Incredible Journey Water Cycle Game (2 presentations)	No	24	Individuals/participants/ attendees/customers/re cipients		х		х	х	х	х	x	x
Solid Waste	9/17/2022	Date Specific	Cleanup	Nicole Harding Bluemont Park HHW & E-Waste Community Cleanup Event	Yes	58	Individuals/participants/att endees/customers/recipie nts				х					
Solid Waste	10/1/2022	Date Specific	Cleanup	Michelle Dettor Electronics Recycling Community Cleanup Event	No	190	Individuals/participants/att endees/customers/recipie nts				х					
Solid Waste	4/20/2023	Date Specific	Engagement Activity/Workshop/Prese ntation	Town of Vienna Green Expo	No	10	Individuals/participants/att endees/customers/recipie nts	х	х		х	х	х	х		
Solid Waste	4/22/2023	Date Specific	Cleanup	Matt Hockensmith HHW Earth Day Community Cleanup Event	No	228	Individuals/participants/att endees/customers/recipie nts				х					
Solid Waste	4/22/2023	Date Specific	Engagement Activity/Workshop/Prese ntation	Lorton Valley HOA	No	20	Individuals/participants/att endees/customers/recipie nts		х							
Solid Waste	4/22/2023	Date Specific	Engagement Activity/Workshop/Prese ntation	Earth Day - Sully Park	No	100	Individuals/participants/att endees/customers/recipie nts	х	х		х	х	х	х	х	
Solid Waste	5/13/2023	Date Specific	Cleanup	Matt Cockerham HHW Community Cleanup Day Event	No	68	Individuals/participants/att endees/customers/recipie nts				х					
Solid Waste	6/6/2023	Date Specific	Engagement Activity/Workshop/Prese ntation	Cover Your Load	No	1,000	Individuals/participants/att endees/customers/recipie nts	х								х
Solid Waste	6/17/2023		ntation	Juneteenth at Gum Springs	No	30	Individuals/participants/att endees/customers/recipie nts		х		х	х	х	х	х	
Solid Waste	Mulitple Sessions	iviuitipie	Webpage/Online guides	Disposal Companies for Specialized or Hazardous Waste	No	1,412	Page views				х		х			
Solid Waste	Mulitple Sessions		Webpage/Online guides	Litter webpage	No	3,193	Page views						х			
Solid Waste	Mulitple Sessions	Multiple	Webpage/Online guides	Commercial Hazardous Waste	No	1,720	Page views									х
Solid Waste	Mulitple Sessions		Webpage/Online guides	Recycling and Trash for Businesses	No	1,386	Page views						х			
Solid Waste	Mulitple Sessions	Multiple	Webpage/Online guides	Paper, Not Plastic: A Public Outreach Toolkit for Proper Disposal of Yard Waste	No	921	Page views						x			х
Solid Waste	Mulitple Sessions	Multiple	Webpage/Online guides	America Recycles Day	No	772	Page views	х			х		x			
Solid Waste	Mulitple Sessions	Multiple	Webpage/Online guides	Apply for Vacuum Leaf Service	No	531	Page views					х				х
Solid Waste	Mulitple Sessions	Multiple	Webpage/Online guides	A-Z List of Recycling and Trash Topics	No	6,535	Page views					х	х			х
Solid Waste	Mulitple Sessions	Multiple	Webpage/Online guides	Curbside Recycling	No	7,308	Page views					х				х
Solid Waste	Mulitple Sessions	Multiple	Webpage/Online guides	Curbside Trash	No	13,647	Page views				х					

										Required Public	Education/Patricipa	ntion Message	es (check all that a	apply for each act	ivity)	
Implementer	Date	Date Specific or multiple events?	Category	Activity	New Activity for Reporting Year (Yes/No)	Number of Engagements	Engagement Units	Public reporting of illicit discharges or improper disposal	Individual and group involvement in local water quality improvement initiatives	Encourage integrated management practice (IMP) plans at public and private golf courses	Proper management disposal of used oil and household hazardous wastes	Proper disposal of pet waste and household yard waste	Promote and publicize the use of the permittee's litter prevention program	Methods for residential car washing that minimize water quality impacts	Proper use, application, and disposal of PHF by public, commercial, and private applicators and distributors	industrial, and institutional entities
Solid Waste	Mulitple Sessions	Multiple	Webpage/Online guides	Curbside Yard Waste	No	18,240	Page views				х					
Solid Waste	Mulitple Sessions	Multiple	Webpage/Online guides	Electric Sunday (alias)	No	186	Page views				х					х
Solid Waste	Mulitple Sessions	Multiple	Webpage/Online guides	Elimination of Plastic Bags for Yard Waste Collection FAQs	No	17	Page views	х					х			
Solid Waste	Mulitple Sessions	Multiple	Webpage/Online guides	Household Hazardous Waste	No	41,157	Page views					х				х
Solid Waste	Mulitple Sessions	Multiple	Webpage/Online guides	Household Hazardous Waste (alias)	No	1,506	Page views						х			
Solid Waste	Mulitple Sessions	Multiple	Webpage/Online guides	Leaf Collection Dates	No	38,837	Page views	х					х			
Solid Waste	Mulitple Sessions	Multiple	Webpage/Online guides	MEGABULK Pick Up (archived)	No	1	Page views					х				х
Solid Waste	Mulitple Sessions	Multiple	Webpage/Online guides	Nonresidential Recycling and Trash	No	446	Page views	х					х			
Solid Waste	Mulitple Sessions	Multiple	Webpage/Online guides	Organic Waste (Alias)	No	88	Page views					х	x			х
Solid Waste	Mulitple Sessions	Multiple	Webpage/Online guides	Recycle or Trash? - Residential Materials	No	65,685	Page views	х			х	х				х
Solid Waste	Mulitple Sessions	Multiple	Webpage/Online guides	Recycling and Trash	No	57,978	Page views						х			
Solid Waste	Mulitple Sessions	Multiple	Webpage/Online guides	Vacuum Leaf Collection (alias)	No	1,840	Page views					х				
Solid Waste	Mulitple Sessions	Multiple	Webpage/Online guides	Vacuum Leaf Collection FAQs	No	1,955	Page views	х								х
Solid Waste	Mulitple Sessions	Multiple	Webpage/Online guides	Yard Waste	No	12,910	Page views	х								
Solid Waste	Mulitple Sessions	Multiple	Webpage/Online guides	Yard Waste Collection Suspension FAQs	No	22	Page views	х								
Solid Waste	Mulitple Sessions	Multiple	Webpage/Online guides	Cover your Load Social media post(s)	No	4,537	Page views	х			х	х	х			х
Solid Waste	Mulitple Sessions	Multiple	Webpage/Online guides	Cover your Load Story	No	64	Page views	х			х	х	х			х
Solid Waste	Mulitple Sessions	Multiple	webpage/ONline guides	Valentine Day Waste reduction social media post (s)	No	412	Page views	х			х	х	х			х
I SOIIO WASTE	Mulitple Sessions	Multiple	Webpage/Online guides	Transition from Plastic Bags for Yard Waste Collection FAQs (Replaced)	No	9	Page views					х				х
Solid Waste	Mulitple Sessions	Multiple	Engagement Activity/Workshop/Presentation	Recycle Right - Rt 1 Bus Shelter Ad Campaign - May 15-June 30 (11954880)	No	10,000	Impressions/Views		x				x			x
Solid Waste	Mulitple Sessions	Multiple	Webpage/Online guides	Plastic	No	8,793	Page views				х		x			х
Solid Waste	Mulitple Sessions	Multiple	Webpage/Online guides	Recycling and Trash (alias)	No	16,490	Page views						х			
Solid Waste	Mulitple Sessions	Multiple	Webpage/Online guides	Recycling and Trash FAQs	No	9,152	Page views						х			
Solid Waste	Mulitple Sessions	Multiple	Webpage/Online guides	Recycling and Trash for Fairfax County Residents	No	16,734	Page views	х			х		х			
	Mulitple Sessions	Multiple	Webpage/Online guides	Recycling and Trash Locations and Hours	No	74,244	Page views	х			х		х			
Solid Waste	Mulitple Sessions	Multiple	Webpage/Online guides	Special Pick Up	No	47,145	Page views	х			х	х				

										Required Public	Education/Patricipa	ition Message	s (check all that	apply for each act	ivity)	
Implementer	Date	Date Specific or multiple events?	Category	Activity	New Activity for Reporting Year (Yes/No)	Number of Engagements	Engagement Units	Public reporting of illicit discharges or improper disposal	Individual and group involvement in local water quality improvement initiatives	Encourage integrated management practice (IMP) plans at public and private golf courses	Proper management disposal of used oil and household hazardous wastes	Proper disposal of pet waste and household yard waste	Promote and publicize the use of the permittee's litter prevention program	Methods for residential car washing that minimize water quality impacts	Proper use, application, and disposal of PHF by public, commercial, and private applicators and distributors	industrial, and institutional entities
Solid Waste	Mulitple Sessions	Multiple	Webpage/Online guides	Trash and Recycling Guidelines	No	1,014	Page views				х					
Solid Waste	Mulitple Sessions	Multiple	Webpage/Online guides	Very Small Quantity Generators (VSQG - formerly CESQGs)	No	1,191	Page views		х		х					
Solid Waste	Mulitple Sessions	Multiple	webpage/Online guides	Pumpkin Palooza	No	571	Page views	х			х	х	х			х
SWPD	Mulitple Sessions	Multiple	Webpage/Online guides	Operation Stream Shield webpage	No	775	Page views						х			
SWPD	Mulitple Sessions	Multiple	Webpage/Online guides	Stream Crime Investigation (SCI)	No	10	Page views	х	х		х	х	x	х		
SWPD	Mulitple Sessions	Multiple	Webpage/Online guides	Urban Forestry Education Programs	No	367	Page views	х	х							
SWPD	Mulitple Sessions	Multiple	Webpage/Online guides	Tripps Run at Barrett Road Flood Mitigation Study (SD-000032-069)	No	183	Page views	х	х							
SWPD	Mulitple Sessions	Multiple	Webpage/Online guides	Turkeycock Creek at Brookside Office Park Stream Restoration (SD-000031-242)	No	105	Page views	х	х							
SWPD	Mulitple Sessions	Multiple	Webpage/Online guides	Watershed Education and Outreach	No	1,547	Page views	х	х	х	х	х	х	х	x	х
SWPD	Mulitple Sessions	Multiple	Webpage/Online guides	Accotink Creek Restoration Project at Wakefield Park	No	1	Page views	х			х	х	х	х	x	х
SWPD	Mulitple Sessions	Multiple	Webpage/Online guides	Accotink Creek Tributary at Carrleigh Parkway (AC82-0015) (Project Number: SD-000031-228)	No	238	Page views	х			х	х	х	х	x	х
VCE	1/27/2023	Date Specific	Engagement Activity/Workshop/Presintation	e 2023 Winter Green Industry Professional Seminar	No	350	Individuals/participants/ attendees/customers/re cipients								x	x
VCE	Mulitple Sessions	Multiple	Engagement Activity/Workshop/Presentation	e Home Turf -Homeowner Site visits	No	46	Individuals/participants/ attendees/customers/re cipients								х	
VCE	Mulitple Sessions	Multiple	Engagement Activity/Workshop/Presintation	e Master Gardeners-Lunch and Lawn	No	9,674	Individuals/participants/ attendees/customers/re cipients								х	
VCE	Mulitple Sessions	Multiple	Engagement Activity/Workshop/Presintation	e Master Gardeners-training classes	No	405	Individuals/participants/att endees/customers/recipie nts								x	
VCE	Mulitple Sessions	Multiple	Engagement Activity/Workshop/Presentation	e Pesticide Certification Prep Class-for landscape professionals	No	25	Individuals/participants/att endees/customers/recipie nts								х	
VCE	Mulitple Sessions	Multiple	Engagement Activity/Workshop/Pres- ntation	e Master Gardener Plant Clinics and Help desk	No	36,571	individuals/participants/att endees/customers/recipie nts								х	
VCE	Mulitple Sessions	Multiple	Social Media	VCE Facebook Page	No	348	Impressions/Views	х	х		х	х	х	х	x	
VCE	Mulitple Sessions	Multiple	Social Media	Fairfax County Master Gardeners Facebook page	No	1,700	Impressions/Views								х	
Wastewater	Mulitple Sessions	Multiple	Webpage/Online guides	Business and Industrial Wastewater Management	No	359	Page views				х					
Wastewater	Mulitple Sessions	Multiple	Webpage/Online guides	Car Wash Policy	No	341	Page views	х						х		
Wastewater	Mulitple Sessions	Multiple	Engagement Activity/Workshop/Presentation	e CBF Educational Boat Trip	No	300	Individuals/participants/att endees/customers/recipie nts		х							

									Required Public	Education/Patricipa	ation Message	s (check all that a	apply for each ac	tivity)	
Implementer	Date	Date Specific or multiple events?	Category Activity	New Activity for Reporting Year (Yes/No)	Number of Engagements	Engagement Units	Public reporting of illicit discharges or improper disposal	Individual and group involvement in local water quality improvement initiatives	Encourage integrated management practice (IMP) plans at public and private golf courses	Proper management disposal of used oil and household hazardous wastes	Proper disposal of pet waste and household yard waste	Promote and publicize the use of the permittee's litter prevention program	Methods for residential car washing that minimize water quality impacts	disposal of PHF by public, commercial, and private	institutional entities
Wastewater	Mulitple Sessions	Date Specific	Engagement Environmental Field Day with Centreville (with Park Authority, Activity/Workshop/Prese NVSWCD, Solid Waste, Stormwater, Wastewater, UFM, Fairfax Water)	No	343	Individuals/participants/att endees/customers/recipie nts		х							
Wastewater	Mulitple Sessions	Multiple	Webpage/Online guides Fats, Oils and Grease (FOG)	No	2,167	Page views	х								
Wastewater	Mulitple Sessions	Date Specific	Engagement Activity/Workshop/Prese Grasses for the Masses ntation	No	300	Individuals/participants/att endees/customers/recipie nts		x							
Wastewater	Mulitple Sessions	Multiple	Newsletter/Flier/Guide Pass out Fats, Oil and Grease Door Hanger and mailers @ problem areas	No	6,267	Number Distributed				х					
Wastewater	Mulitple Sessions	Multiple	Engagement Activity/Workshop/Prese Plant Tours of Noman Cole Treatment Plant ntation	No	434	Site visits	х			х	х	x			
Wastewater	Mulitple Sessions	Multiple	Engagement Activity/Workshop/Prese ntation Presentations on Wastewater Management and Environmental Stewardship	No	70	Individuals/participants/att endees/customers/recipie nts	х			х	х	х	х		
Wastewater	Mulitple Sessions	Multiple	Webpage/Online guides Residential Wastewater Management	No	1,838	Page views	х								
Wastewater	Mulitple Sessions	Multiple	Engagement Activity/Workshop/Prese ntation Sewer Science (Stormwater contributions)	No	2,862	Individuals/participants/att endees/customers/recipie nts	х			х	x	х	х		
Wastewater	Mulitple Sessions	Multiple	Webpage/Online guides Wastewater Management for Educators and Students	No	238	Page views	х								
Wastewater	Mulitple Sessions	Multiple	Engagement Activity/Workshop/Prese Water Quality Field Day (Wastewater, Stormwater) ntation	No	200	Individuals/participants/att endees/customers/recipie nts		х							
WEO	Mulitple Sessions	Multiple	Engagement Activity/Workshop/P Stream Crime Investigation (SCI) resentation	No	1,455	Individuals/participants/ attendees/customers/re cipients	х	х		х	х	x	х		
WEO	Mulitple Sessions	Multiple	Newsletter/Flier/Guide Fairfax County Field Journal (Provided Material digitally)	No	15,000	Number Distributed	х								
WEO	Mulitple Sessions	Multiple	Newsletter/Flier/Guide Field Guide to Fairfax County's Plants and Animals (Provided Material digitally)	No	17,000	Number Distributed	х								
WEO	Mulitple Sessions	Multiple	Engagement Activity/Workshop/Prese Stormy the Raindrop, Vol. 1 (Korean) ntation	Yes	33	Individuals/participants/att endees/customers/recipie nts	х	х		х	х	х	х		
WEO	Mulitple Sessions	Multiple	Engagement Activity/Workshop/Prese Stormy the Raindrop, Vol. 1 (Vietnamese) ntation	Yes	33	Individuals/participants/att endees/customers/recipie nts	х	х		х	x	х	x		
WEO	Mulitple Sessions	Multiple	Engagement Activity/Workshop/Prese Stormy the Raindrop, Vol. 2 (Korean) ntation	Yes	33	Individuals/participants/att endees/customers/recipie nts	х	х		х	х	х	х		
WEO	Mulitple Sessions	Multiple	Engagement Activity/Workshop/Prese Intation Activity/Workshop/Prese Intation Stormy the Raindrop, Vol. 2 (Vietnamese)	Yes	38	Individuals/participants/att endees/customers/recipie nts	х	х		х	х	х	х		
WEO	Mulitple Sessions	Multiple	Engagement Activity/Workshop/Prese Stormy the Raindrop, Vol. 1 (Arabic) ntation	Yes	46	Individuals/participants/att endees/customers/recipie nts	х	х		х	х	х	х		
WEO	Mulitple Sessions	Multiple	Engagement Activity/Workshop/Prese Stormy the Raindrop, Vol. 2 (Arabic) ntation	Yes	46	Individuals/participants/att endees/customers/recipie nts	х	х		х	х	х	х		

									Required Public	Education/Patricipa	ation Message	es (check all that	apply for each ac	tivity)	
Implementer	Date	Date Specific or multiple events?	Category Activity	New Activity for Reporting Year (Yes/No)	Number of Engagements	Engagement Units	Public reporting of illicit discharges or improper disposal	local water	Encourage integrated management practice (IMP) plans at public and private golf courses	Proper management disposal of used oil and household hazardous wastes	Proper disposal of pet waste and household yard waste	Promote and publicize the use of the permittee's litter prevention program	Methods for residential car washing that minimize water quality impacts	disposal of PHF by public, commercial, and private	institutional entities
WEO	Mulitple Sessions	Multiple	Engagement Activity/Workshop/Prese Stormy the Raindrop, Vol. 1 (Spanish) ntation	Yes	194	Individuals/participants/att endees/customers/recipie nts	x	х		х	х	х	х		
WEO	Mulitple Sessions	Multiple	Engagement Activity/Workshop/Prese Stormy the Raindrop, Vol. 2 (Spanish)	Yes	219	Individuals/participants/att endees/customers/recipie nts		х		х	х	х	х		
WEO	Mulitple Sessions	Multiple	Engagement Activity/Workshop/Prese Intation Stormy the Raindrop, Vol. 2 (English)	Yes	488	Individuals/participants/att endees/customers/recipie nts	x	х		х	х	х	х		
WEO	Mulitple Sessions	Multiple	Engagement Activity/Workshop/Prese Stormy the Raindrop, Vol. 1 (English) ntation	Yes	546	Individuals/participants/att endees/customers/recipie nts	x	х		x	x	х	х		
WEO	Mulitple Sessions	Multiple	Engagement Activity/Workshop/Prese Revitalize, Restore, Replant! (R3) ntation	No	1,486	Individuals/participants/att endees/customers/recipie nts	t	х							

Appendix R9

Dry Weather Screening Report

		1	
Occurrence:	StormNet:	Results of Inspection	Follow-up Actions
1	STMN0172005899	No Exceedances	
2	STMN0172005997	No Exceedances	
3	STMN0172005999	No Exceedances	
£	STMN0181053504 STMN0183008114	No Exceedances No Exceedances	
6	STMN0292013379	No Exceedances	
7	STMN0293017635	No Exceedances	
8	STMN0293017655	No Exceedances	
9	STMN0293508049	No Exceedances	
10	STMN0294014566	No Exceedances	
11	STMN0294014632	No Exceedances	
12	STMN0334030371	No Exceedances	
13	STMN0343516743	No Exceedances	
14	STMN0343517495	No Exceedances	
15	STMN0343517503	No Exceedances	
16	STMN0403416779	No Exceedances	
17	STMN0403416781	No Exceedances	
18	STMN0403416797	No Exceedances	
19	STMN0441082954	No Exceedances	
20	STMN0442032298	No Exceedances	
21	STMN0442032915	No Exceedances	
22	STMN0452033537	No Exceedances	
23	STMN0452054401	No Exceedances No Exceedances	
25	STMN0452054413		
26	STMN0452055597 STMN0452058528	No Exceedances No Exceedances	
27	STMN0452058690	No Exceedances	
28	STMN0454038270	No Exceedances	
29	STMN0454038369	No Exceedances	
30	STMN0454038498	No Exceedances	
31	STMN0454038977	No Exceedances	
32	STMN0454039159	No Exceedances	
33	STMN0454039182	No Exceedances	
34	STMN0454039261	No Exceedances	
35	STMN0454056915	No Exceedances	
36	STMN0454089923	No Exceedances	
37	STMN0454505989	No Exceedances	
38	STMN0454505998	No Exceedances	
39	STMN0463038483	No Exceedances	
40	STMN0463038524	No Exceedances	
41	STMN0463038586	No Exceedances	
42	STMN0472034777	No Exceedances	
43	STMN0472086847	No Exceedances	
44	STMN0474037646	No Exceedances	
45	STMN0474039391	No Exceedances No Exceedances	
46 47	STMN0474039466		
	STMN0474039564 STMN0474039778	No Exceedances No Exceedances	
48 49	STMN0474073740	No Exceedances	
50	STMN0481067982	No Exceedances	
51	STMN0483425878	No Exceedances	
52	STMN0483425889	No Exceedances	
53	STMN0483425893	No Exceedances	
54	STMN0491088746	No Exceedances	
55	STMN0491419469	No Exceedances	
56	STMN0491419532	No Exceedances	
57	STMN0493424003	No Exceedances	
58	STMN0493424235	No Exceedances	
59	STMN0543046747	No Exceedances	
60	STMN0543046923	No Exceedances	
61	STMN0543047016	No Exceedances	
62	STMN0552041227	No Exceedances	
63	STMN0552041377	No Exceedances	
64	STMN0552041505	No Exceedances	
65	STMN0552041595	No Exceedances	
66	STMN0552041681	No Exceedances	
67	STMN0552054072	No Exceedances	
68	STMN0552054178	No Exceedances	
69	STMN0552070345	No Exceedances	
70 71	STMN0561044469 STMN0603433197	No Exceedances No Exceedances	
72	STMN0603433197 STMN0614093393	No Exceedances No Exceedances	
73	STMN0614093403	No Exceedances	
, ,	31141140014033403	THE EXCECUATIONS	ı

Occurrence:	StormNet:	Results of Inspection	Follow-up Actions
74	STMN0693449140	No Exceedances	
75	STMN0702440177	No Exceedances	
76	STMN0784467467	No Exceedances	
77	STMN0784467480	No Exceedances	
78	STMN0784467485	No Exceedances	
79	STMN0784467487	No Exceedances	
80	STMN0784467662	No Exceedances	
81	STMN0784467667	No Exceedances	
82	STMN0784468020	No Exceedances	
83	STMN0801455156	No Exceedances	
84	STMN0801455252	No Exceedances	
85	STMN0801455267	No Exceedances	
86	STMN0821062620	No Exceedances	
87	STMN0821505445	No Exceedances	
88	STMN0834460114	No Exceedances	
89	STMN0834511074	No Exceedances	
90	STMN0894051524	No Exceedances	
91	STMN0894482206	No Exceedances	
92	STMN0894482221	No Exceedances	
93	STMN0894482242	No Exceedances	
94	STMN0894482591	No Exceedances	
95	STMN0912472458	Copper, Detergents exceedance	Turned over to IDID on 2/23/2023. On 2/24/2023, IDID issued a corrective action notice to business for prewashing vehicles outside and high detergent exceedences at outfall STMN0912472457. On 3/15/2023, follow-up inspection observed no vehicle washing outside of business.
96	STMN0932470282	No Exceedances	
97	STMN0932470293	No Exceedances	
98	STMN0932470319	No Exceedances	
99	STMN0932470329	No Exceedances	
100	STMN0932470362	No Exceedances	

Appendix R10

Wet Weather Screening Report

																	Wat	er Quality Ana	alyte														
								Physical	Parameters										Metals									Nutrients				Anions	
Monitoring Site	STMN	Sample Type	Rainfall Start Da	ate Rainfall Amou	unt (in) Rainfall Len	gth (h) Last Rainfall Date	COD (mg/L)	Hardness (mg/L)	рН	Si (mg/L)	SPC (μS/cm)	TDS (mg/L)	TSS (mg/L)	Cd (ug/L)	Ca (mg/L)	Cr (ug/L)	Cu (ug/L)	Fe (ug/L)	Pb (ug/L)	Mg (ug/L)	Mn (ug/L)	Ni (ug/L)	K (mg/L)	Na (mg/L)	Zn (ug/L)	NH ₃ (mg/L)	TKN (mg/L)	NO _x (mg/L)	Ortho-P (mg/L)	TP (mg/L)		Fluoride (mg/L)	•
Bren Marr	STMN0811453764 Firs	rst Flush	8/10/2022	0.37	8.5	8/4/2022	40.70	10000.00	6.8	1850	48.9	40.00	12.7	ND	3150	1.9	12.2	662.00	1.0	520	20.6	2.3	1210	4510	57.5	0.22	0.99	0.41	0.07	0.11	4.3	ND	2.1
Bren Marr	STMN0811453764 Sto	orm Composite	8/10/2022	0.37	8.5	8/4/2022	ND	30200.00	6.8	3540	183.0	103.00	8.3	ND	8670	1.3	7.3	422.00	ND	2060	21.8	2.2	2010	21200	36.4	ND	ND	0.54	ND	ND	35.4	ND	5.0
Fairfax Water Authority	STMN0442033318 Firs	rst Flush	9/30/2022	1.39	53.3	9/23/2022	199.00	133000.00	6.8	29200	360.0	285.00	129.0	0.26	40300	7.4	36.0	4200.00	6.5	7940	1720.0	9.8	3260	21200	251.0	0.85	5.10	1.90	ND	0.57	48.3	0.13	18.6
Fairfax Water Authority	STMN0442033318 Sto	orm Composite	9/30/2022	1.39	53.3	9/23/2022	53.10	27900.00	6.6	5020	107.0	76.00	21.4	ND	8750	1.5	10.5	431.00	2.3	1470	51.8	1.9	1210	10200	46.0	0.12	0.82	0.37	ND	0.17	14.5	ND	4.7
Bren Marr	STMN0811453764 Firs	rst Flush	10/13/2022	0.7	19	10/5/2022	168	33600	6.2	4490	142	97	131.0	0.21	10600	3.4	26.0	2920	7.5	1760	296	6.0	2210	13700	285.0	0.73	4.10	0.68	ND	0.33	19.8	ND	7.1
Bren Marr	STMN0811453764 Sto	orm Composite	10/13/2022	0.7	19	10/5/2022	40.8	42300	6.9	4330	237	127	22.0	ND	12400	1.4	8.1	533	1.9	2770	36.0	2.5	3330	28800	53.5	0.13	1.1	0.61	ND	0.077	41.2	ND	9.2
Fairfax Water Authority	STMN0442033318 Firs	rst Flush	11/11/2022	0.75	6.1	11/6/2022	56.90	230000	7.9	24200	690	399	57.2	ND	71600	1.8	13.2	885	2.1	12400	122	2.2	4070	51400	44.40	0.15	1.60	2.00	0.08	0.28	96.4	0.22	29.1
Fairfax Water Authority	STMN0442033318 Sto	orm Composite	11/11/2022	0.75	6.1	11/6/2022	160	24400	6.4	19700	81.50	72	45.5	ND	6820	2.4	20.8	1190	5.6	1790	215	3.1	3540	5290	111.0	ND	2.10	0.12	0.19	0.51	8.6	ND	3.2
Bren Marr	STMN0811453764 Firs	rst Flush	2/12/2023	1.18	19.3	2/1/2023	36	20100	6.9	2670	274	138	32.4	ND	6240	2.1	9.5	1520	5.2	1090	34	2.1	1040	46400	90.9	0.22	0.94	0.24	ND	0.10	67.8	ND	ND
Bren Marr	STMN0811453764 Sto	orm Composite	2/12/2023	1.18	19.3	2/1/2023	54.80	27100	7.1	5210	203	112	50.30	ND	8070	3.6	11.1	1990	8.1	1680	48.9	3.2	1960	29000	105.0	0.10	0.78	0.35	ND	0.980	43.4	ND	4.3
Fairfax Water Authority	STMN0442033318 Sto	orm Composite	2/12/2023	1.01	15.2	2/1/2023	50.10	39300	7.3	3450	133	79	91.70	ND	11500	4.5	18.8	2740	5.7	2600	148	3.9	967	13000	89.5	ND	0.63	0.21	ND	0.14	18.2	0.15	3.40
Bren Marr	STMN0811453764 Firs	rst Flush	4/28/2023	3.47	22.75	4/23/2023	86.8	140000	6.7	14500	615	400	9.6	ND	54000	71.5	12	275	1.3	1260	30.5	2.3	38400	42400	51.9	0.61	2.7	3.2	ND	0.094	52.1	0.15	150
Bren Marr	STMN0811453764 Sto	orm Composite	4/28/2023	3.47	22.75	4/23/2023	32.80	36400	6.9	4420	190	108	13.4	ND	13500	15.8	6.5	356	1.4	672	11.7	1.0	8390	13600	30.9	0.11	0.73	0.80	ND	ND	17.6	ND	34.8

In Q3 (Jan-Mar, 2023) the first flush sample was not collected at the Fairfax Water Authority location due to an automated sampler error.

In Q4 (Apr-June, 2023) staff discovered a diesel fuel leak at the Fairfax Water Authority location. The leak was reported to the Stormwater Pollution Inspection group, Fairfax Fire Marshal, and DEQ. Mitigation has been ongoing, and we expect to start sampling again in Q2 (Oct-Dec, 2023). See Appendix R4 Spills Response for event on 4/4/2023.

Analyte value was greater than exceedance criterion

Follow-up actions: All storm event reports with exceedances are sent to our Stormwater Pollution Inspections (SPI) Group for analysis. Zinc and copper are common urban pollutants, originating from roofs and vehicles. Copper can also come from cooling towers, washing activity, or from water flowing through soil such as groundwater seeps into the storm drainage system joints. Elevated copper and zinc concentrations are common in urban and suburban runoff (Davis, Shokouhian and Ni, 2001), (Pitt, Field, Lalor, & Brown, 1995). The SPI group performed a desktop analysis and found that observed values were similar to levels commonly found in drinking water, which is an allowable discharge under the permit.

References:

Pitt, R., R. Field, M. Lalor, and M. Brown. 1995. Urban stormwater toxic pollutants: assessment, sources, and treatability. Water Environment Research, 67(3), 260-275.

Davis, A., M. Shokouhian, and S. Ni. 2001. Loading estimates of lead, copper, cadmium, and zinc in urban runoff from specific sources. Chemosphere, 44(5), 997-1009.

Appendix R11

Summary of Annual Infrastructure Coordination Meeting with VDOT

Infrastructure Coordination Meeting Notes May 12th, 2023 - 1:00pm-3:00pm Online Meeting / Teleconference

NVRC	NGoulet@novaregion.org; HCanizales@pwcgov.org; awagner@novaregion.org								
	Alex.Foraste@vdot.virginia.gov; Joseph.Parfitt@vdot.virginia.gov;								
	Scott.Crafton@vdot.virginia.gov; Jennifer.Lightfoot@vdot.virginia.gov;								
VDOT	Michelle.Fults@vdot.virginia.gov; Joe.Felton@vdot.virginia.gov;								
	Marian.Carroll@vdot.virginia.gov Kun.Dong@vdot.virginia.gov								
	Luis.Teran@fairfaxcounty.gov; martin.hurd@fairfaxcounty.gov;								
Fairfax	emily.burton2@fairfaxcounty.gov; Jack.Meritt@fairfaxcounty.gov;								
rairiax	Christopher.Mccarthy@fairfaxcounty.gov; Catherine.Torgersen@fairfaxcounty.gov;								
	Takisha.Cannon@fairfaxcounty.gov yeoanny.venetsanos@fairfaxcounty.gov								
Arlington	Jvick@arlingtonva.us; Jpapacosma@arlingtonva.us								
Prince William	BEib@pwcgov.org; mmohan@pwcgov.org								

After a brief round of introductions, we discussed updates to VDOT staff roles & responsibilities.

• Alex Foraste MS4 Team Lead

• Joe Felton Assistant Division Administrator in the Central Office Environmental Division

Joe Parfitt Environmental Programs TMDL Lead
 Scott Crafton BMP Inspection & Maintenance Division

• Marion Carrol Regional IDID contact

JJ Lightfoot IDID & MCM6
 Michelle Fults GIS Lead
 Kun Dong GIS Support

VDOT followed up after the meeting with an annotated organization chart.

1. Mapping Updates

a) VDOT

VDOT has developed a publicly available online map for adopted roads and highways. VDOT is working with Stantec to update the service area. The version of the VDOT ROW that was provided to Fairfax County (2018) is still currently the best available for us to use. VDOT expects to release a statewide version in FY24. VDOT completed the online Dashboard application discussed in the previous meeting. The dashboard is used by BMP inspectors. It's considered a process improvement to support inspection tracking and verification.

- b) Arlington (no updates)
- c) Prince William County

The County updates their service area as new outfalls come online.

d) Fairfax County

The County's annual MS4 Service Area update governance process is underway. It is expected to be completed on schedule with an updated layer in our Enterprise system by June 30th, so that it is available for FY24 Program Plan Implementation. During the MS4 permit reapplication process, the county submitted the applicable Service Area geodatabase to DEQ by request. The County is amenable to share the current data with adjacent MS4s.

2. Chesapeake Bay and Local TMDL Action Plans

Each participant discussed the status of achieving permit-required pollutant reductions associated with the Chesapeake Bay TMDL. Graphs for reductions of TN, TP, and TSS (in lbs/yr) were shared on screen. We discussed that the Chesapeake Bay TMDL TSS reduction requirements may be removed by DEQ in the next round of permit reissuances.

- a) VDOT Is on track
- b) Arlington Co. TN is still a challenge.
- c) Prince William Co.-TN is still a challenge.
- d) Fairfax County Is on track with current permit required reductions.
- e) Salt Management Strategy (SaMS) NVRC hosted a training for applicators, it is available on YouTube to view. Fairfax County has made strides in enhancing tracking procedures of winter events and will be encouraging contractors that provide winter operations support to view the training material online.

3. Credits for TMDL Implementation

The jurisdictions acknowledged that nutrient credit exchange was available as an option if needed to meet required reductions and compliance deadlines.

4. Illicit Discharge & Improper Disposal (Detection & Elimination)

Fairfax continues to work with VDOT to coordinate IDDE/IDID response as needed.

5. Water Quality Monitoring

- a. VDOT does not have any specific needs for monitoring data at this time. VDOT's permit does not have a requirement to conduct dry weather screening (DWS).
- b. Fairfax County's Watershed Assessment Branch continues to collect water quality, biological, and physical habitat data and reiterated that the county can provide the information to VDOT and other partners present if it would be useful for their programs. We're adding SaMS recommended ions to our wet weather monitoring program. Our collaborative efforts with USGS have been effective at developing a more comprehensive picture of water quality. We're using the USGS work to address the DEQ request to report on water quality trends.

6. Annual Coordination Meetings (future)

NVRC will set a reminder to re-engage the parties and set up the next coordination meeting between current participants.

Appendix R12

Summary of The Biological Monitoring Results and Analyses

Fairfax County 2023 MS4 Program Plan and Annual Report Appendix R12

During the 2023 permit cycle, the five selected bioassessment sites within Fairfax County were monitored twice for benthic macroinvertebrates and habitat. Fairfax County uses the EPA rapid bioassessment protocol (RBP) multi-habitat benthic survey (20-jab method) and subsamples to approximately 200 individuals, which are identified to the lowest practicable level (usually genus). In order to calculate the Virginia Stream Condition Index (VSCI), the sample is rarified to 110 individuals and then aggregated to family (and some higher-level taxa) for analysis.

Although the benthic macroinvertebrate assemblage scored consistently higher on the Virginia Stream Condition Index (VSCI) in the fall monitoring period compared to the spring (except for a minor increase at flatlick branch), scores ranged from Slightly Impaired (1) to Severely Impaired (3). While the spring samples were dominated by Chironomidae and oligochaetes, most of the fall samples continue to be dominated by tolerant Trichoptera (Philopotamidae and Hydropsychidae) with a distinct lack of Chironomidae and oligochaetes. Additionally, the fall samples held an average of four more taxa than the spring samples.

Fairfax County utilizes stream habitat assessments modified from EPA's RBP. Certain environmental factors can influence habitat scores such as differing water levels, vegetative growth depending on the season the assessment was done, or antecedent weather conditions. Habitat scores indicate that spring scores (mean=119.8) are slightly better than fall scores (mean=114.0) and the difference among paired habitat scores is significant (p=0.036). Two-way analyses of variance indicated there were no temporal [annual] trends in habitat in the spring (p=0.955) or fall (p=0.626).

There is a distinct increase in the fall VSCI scores (mean=43.0) over the spring samples (mean=23.8). The mean annual increase by site scores is 19.1 on the VSCI, which is significant (p<0.001). Because this trend is consistent at most of the sites over this permit and extensions, the benthic assemblage varies seasonally among Piedmont MS4 sites. Two-way analyses of variance indicated there were no temporal [annual] trends in VSCI scores in the spring (p=0.911) or fall (p=0.718).

Sufficient data has been collected to establish a "baseline" biological condition and seasonal trend for these sites.

Site ID	Latitude	Longitude	Season	Virginia SCI (out of 100)	Rating	Habitat Scores (out of 200)
01645704 -	38°53'04.5"	77°19'57.8"	Fall	48.1	Impaired (1)	114
Difficult Run		NAD27	Spring	17.9	Impaired (3)	107
01645762 -	38°54'35"	77°20'14.6"	Fall	53.1	Impaired (1)	112
South Fork Little Difficult Run		NAD27	Spring	33.7	Impaired (2)	113
01646305 -	38°57'34.8"	77°10'33.5"	Fall	49.1	Impaired (1)	133
Dead Run		NAD27	Spring	21.8	Impaired (2)	139
01654500 -	38°48'39"	77°14'07"	Fall	36.4	Impaired (2)	131
Long Branch		NAD27	Spring	24.1	Impaired (2)	129
01656903 -	38°52'56.2"	77°25'55.9"	Fall	51	Impaired (1)	139
Flatlick Branch		NAD27	Spring	29.7	Impaired (2)	120

Fairfax County 2023 MS4 Program Plan and Annual Report

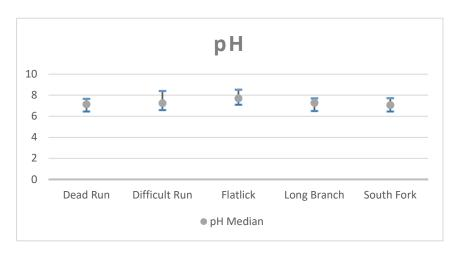
Appendix R13

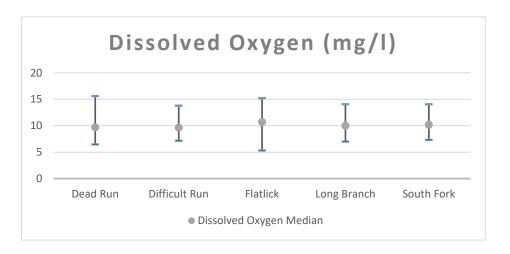
In-Stream Monitoring Report

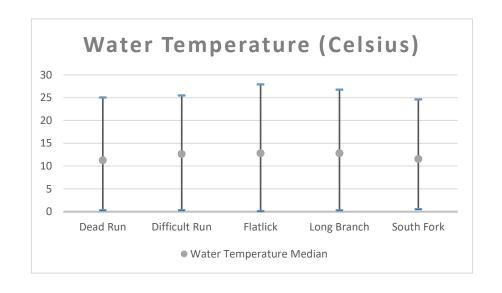
			рН		
	Latitude	Longitude	Min	Max	Median
Dead Run	38°57'34.8"	77°10'33.5" NAD27	6.46	7.66	7.135
Difficult Run	38°53'04.5"	77°19'57.8" NAD27	6.6	8.4	7.24
Flatlick	38°52'56.2"	77°25'55.9" NAD27	7.09	8.52	7.71
Long Branch	38°48'48"	77°14'13.7" NAD27	6.5	7.7	7.275
South Fork	38°54'35"	77°20'14.6" NAD27	6.46	7.72	7.07

			Dissolved Oxygen		
	Latitude	Longitude	Min	Max	Median
Dead Run	38°57'34.8"	77°10'33.5" NAD27	6.46	15.61	9.695
Difficult Run	38°53'04.5"	77°19'57.8" NAD27	7.18	13.78	9.64
Flatlick	38°52'56.2"	77°25'55.9" NAD27	5.31	15.21	10.71
Long Branch	38°48'48"	77°14'13.7" NAD27	7.03	14.06	10.02
South Fork	38°54'35"	77°20'14.6" NAD27	7.32	14.07	10.2

			Water Temperature		
	Latitude	Longitude	Min	Max	Median
Dead Run	38°57'34.8"	77°10'33.5" NAD27	0.305	25.016	11.2635
Difficult Run	38°53'04.5"	77°19'57.8" NAD27	0.33	25.49	12.6395
Flatlick	38°52'56.2"	77°25'55.9" NAD27	0.106	27.91	12.8305
Long Branch	38°48'48"	77°14'13.7" NAD27	0.306	26.747	12.8355
South Fork	38°54'35"	77°20'14.6" NAD27	0.55	24.603	11.553



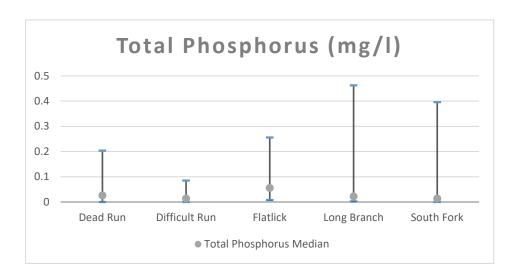


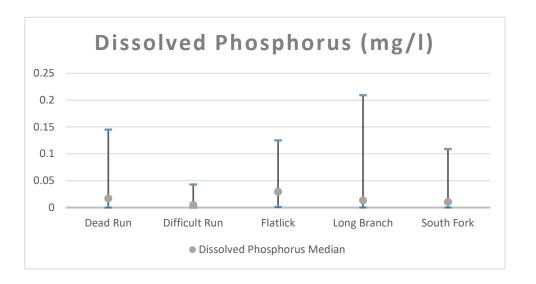


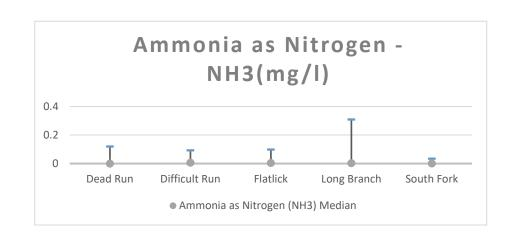
			Total Phosphorus		
	Latitude	Longitude	Min	Max	Median
Dead Run	38°57'34.8"	77°10'33.5" NAD27	0	0.204	0.026
Difficult Run	38°53'04.5"	77°19'57.8" NAD27	0	0.085	0.014
Flatlick	38°52'56.2"	77°25'55.9" NAD27	0.008	0.256	0.056
Long Branch	38°48'48"	77°14'13.7" NAD27	0.003	0.463	0.0225
South Fork	38°54'35"	77°20'14.6" NAD27	0	0.396	0.014

			Dissolved Phosphorus		
_	Latitude	Longitude	Min	Max	Median
Dead Run	38°57'34.8"	77°10'33.5" NAD27	0	0.145	0.017
Difficult Run	38°53'04.5"	77°19'57.8" NAD27	0	0.043	0.005
Flatlick	38°52'56.2"	77°25'55.9" NAD27	0.001	0.125	0.0295
Long Branch	38°48'48"	77°14'13.7" NAD27	0	0.209	0.0135
South Fork	38°54'35"	77°20'14.6" NAD27	0	0.109	0.0105

			Ammonia as Nitrogen (NH3)		
	Latitude	Longitude	Min	Max	Median
Dead Run	38°57'34.8"	77°10'33.5" NAD27	0	0.12	0
Difficult Run	38°53'04.5"	77°19'57.8" NAD27	0	0.093	0.006
Flatlick	38°52'56.2"	77°25'55.9" NAD27	0	0.098	0.004
Long Branch	38°48'48"	77°14'13.7" NAD27	0	0.309	0.0025
South Fork	38°54'35"	77°20'14.6" NAD27	0	0.034	0.001



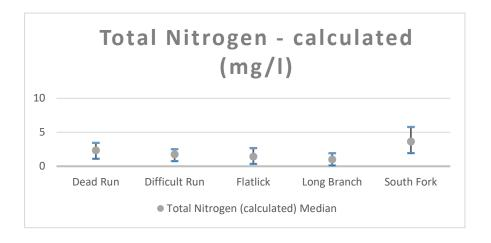


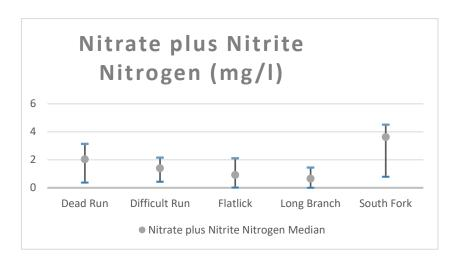


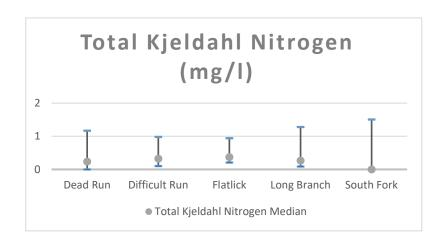
			Total Nitrogen (calculated)		
	Latitude	Longitude	Min	Max	Median
Dead Run	38°57'34.8"	77°10'33.5" NAD27	1.09	3.45	2.35
Difficult Run	38°53'04.5"	77°19'57.8" NAD27	0.77	2.51	1.765
Flatlick	38°52'56.2"	77°25'55.9" NAD27	0.346	2.68	1.425
Long Branch	38°48'48"	77°14'13.7" NAD27	0.121	1.91	1.0015
South Fork	38°54'35"	77°20'14.6" NAD27	1.94	5.78	3.63

			Nitrate plus Nitrite Nitrogen		
	Latitude	Longitude	Min	Max	Median
Dead Run	38°57'34.8"	77°10'33.5" NAD27	0.376	3.14	2.05
Difficult Run	38°53'04.5"	77°19'57.8" NAD27	0.43	2.16	1.405
Flatlick	38°52'56.2"	77°25'55.9" NAD27	0.016	2.11	0.921
Long Branch	38°48'48"	77°14'13.7" NAD27	0	1.45	0.664
South Fork	38°54'35"	77°20'14.6" NAD27	0.79	4.51	3.63

			Total Kjeldahl Nitrogen		
	Latitude	Longitude	Min	Max	Median
Dead Run	38°57'34.8"	77°10'33.5" NAD27	0	1.17	0.2395
Difficult Run	38°53'04.5"	77°19'57.8" NAD27	0.103	0.984	0.324
Flatlick	38°52'56.2"	77°25'55.9" NAD27	0.209	0.944	0.373
Long Branch	38°48'48"	77°14'13.7" NAD27	0.088	1.28	0.268
South Fork	38°54'35"	77°20'14.6" NAD27	0	1.51	0

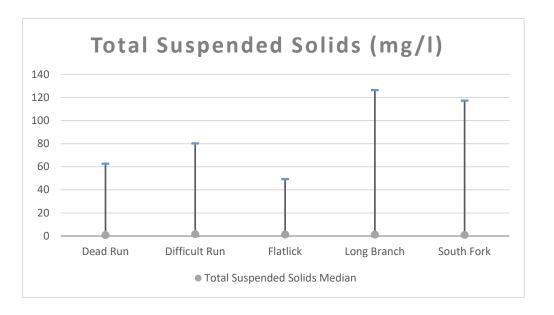


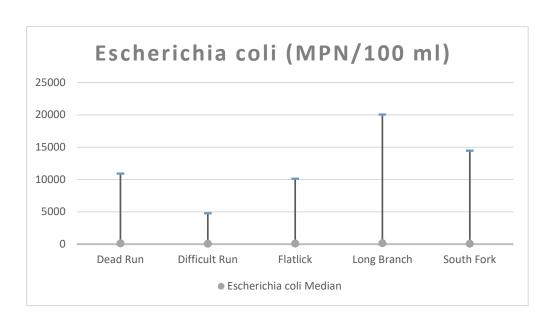




			Total Suspended Solids		
	Latitude	Longitude	Min	Max	Median
Dead Run	38°57'34.8"	77°10'33.5" NAD27	0.1	62.7	0.775
Difficult Run	38°53'04.5"	77°19'57.8" NAD27	0.1	80.3	1.65
Flatlick	38°52'56.2"	77°25'55.9" NAD27	0.1	49.4	1.4
Long Branch	38°48'48"	77°14'13.7" NAD27	0	126.4	1.25
South Fork	38°54'35"	77°20'14.6" NAD27	0.1	117.2	1

				Escherichia coli		
	Latitude	Longitude	Min	Max	Median	
Dead Run	38°57'34.8"	77°10'33.5" NAD27	2	10910	125.5	
Difficult Run	38°53'04.5"	77°19'57.8" NAD27	8	4780	72	
Flatlick	38°52'56.2"	77°25'55.9" NAD27	8	10130	88.7	
Long Branch	38°48'48"	77°14'13.7" NAD27	9	20050	142	
South Fork	38°54'35"	77°20'14.6" NAD27	3	14450	75	





Fairfax County 2023 MS4 Program Plan and Annual Report

Appendix R14

Floatables Monitoring Standard Report

Fairfax County MS4 Permit Compliance: Floatables Monitoring – Clean Fairfax Council

Monitoring protocol summary and List of sites sampled

Floatables monitoring was conducted at five (5) monitoring sites located at MS4 outfalls. Sites were chosen to be representative of the primary land cover classes that occur in the MS4 service area: High, Medium, and Low Density Residential, Commercial, and Institutional. The StormNet IDs and land cover classifications for the floatable monitoring sites are:

- 1. STMN0212404236 83% Low Density Residential (LDR)
- 2. STMN0293016090 93% Commercial
- 3. STMN0583435398 89% Institutional
- 4. STMN0651048577 100% Medium Density Residential (MDR)
- 5. STMN0791456509 87% High Density Residential (HDR)

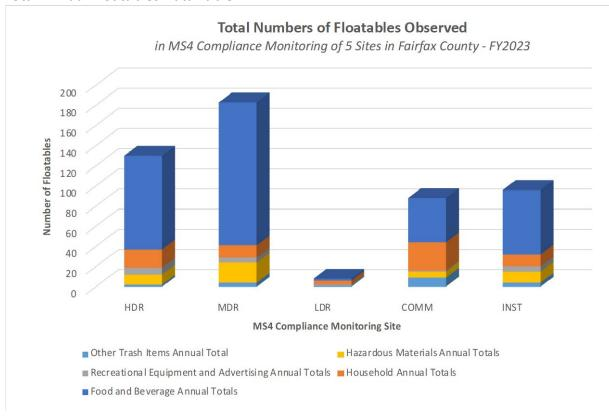
Monitoring is conducted once per quarter. During monitoring events, staff count the number of floatables visually observed within the bank full area for 100 linear feet below the MS4 outfall. Staff remove all litter all from sites immediately after floatable counts are recorded in order to prevent the potential to double-count floatables.

Summary of Monitoring Results

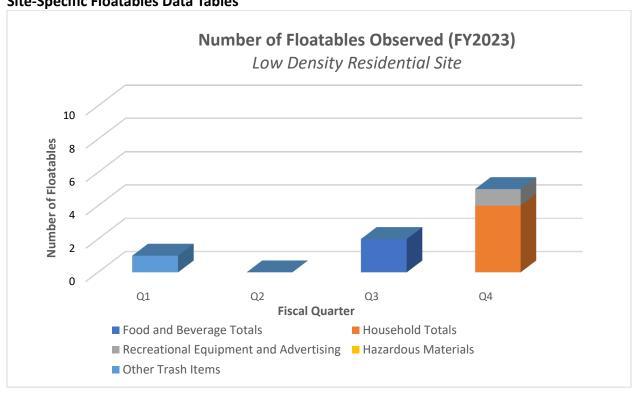
Floatables are consistently found in the highest numbers at the medium density residential site, and in the lowest numbers at the low-density residential site. Food and beverage containers, such as bottles, plastic bags, wrappers, and disposable containers dominate the floatables observed at all sites. Additionally Quarter 4 yielded the highest floatables count at all sites; this might be due to seasonal weather changes, as well as changes in land use at the sites associated with warmer weather (e.g., increased foot traffic or visits).

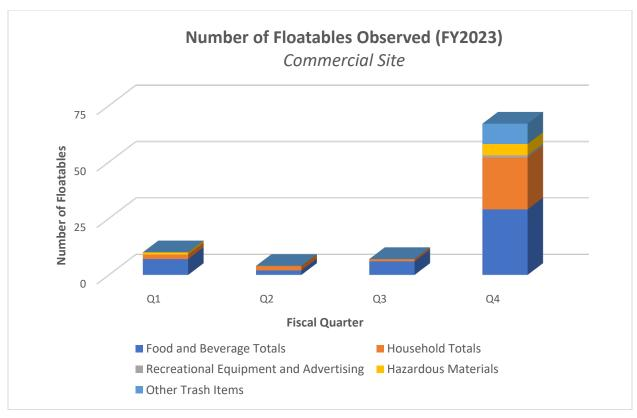
As in previous years, staff have noted that improper disposal of floatables is occurring along the riparian area of some sites and some portion of the floatables does not originate directly from the MS4 outfall, especially at the MDR and COMM sites. It is also important to note that property managers and/or the HOA at the MDR site posted new signage on top of the storm drain that flows to the monitoring outfall. The signage indicates when residents are permitted to put trash out for curbside collection, which was a major issue with this site in quarters past (trash was left out all week and bags were often unsecured, loosely tied, or ripped open by animals). The new signs were noted in Quarter 4, so the effect on floatables originating from bags set out on the curb atop this storm drain is still to be seen.

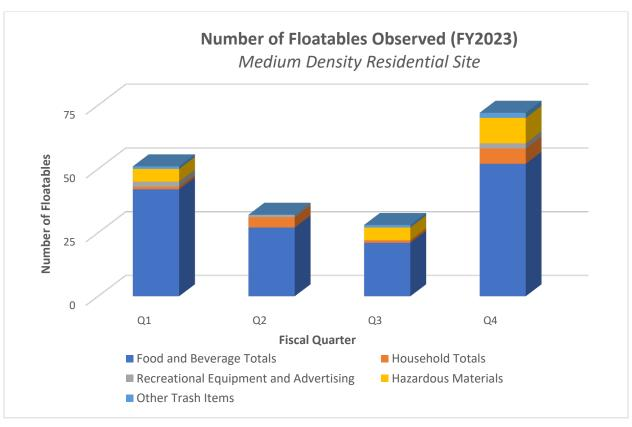
Total Annual Floatables Data Table

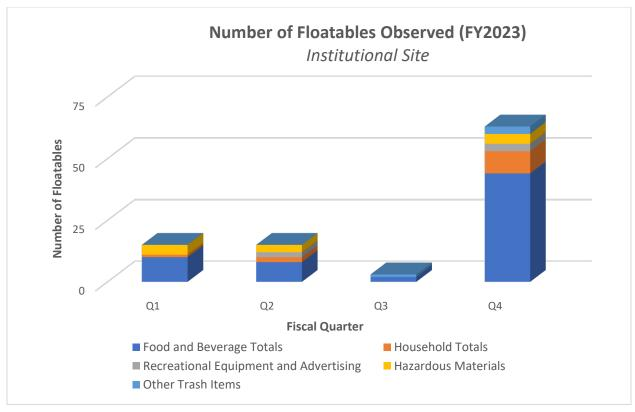


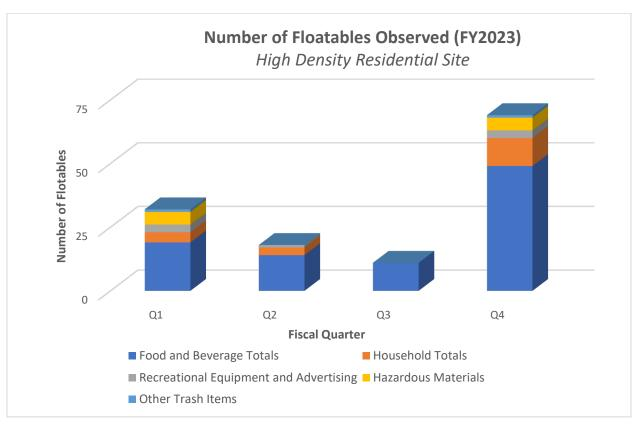
Site-Specific Floatables Data Tables











Fairfax County 2023 MS4 Program Plan and Annual Report

Appendix R15

Database of SWM Facilities Brought Online During the Reporting Period (FY23_FairfaxCounty_BMPData.pdf)

					Impervious Acres	Pervious Acres														Facility Discharges to
Facility ID Site ID	Function	Maintained By	Date Installed	BMP Name	Treated (ac)	Treated (ac)	Managed Turf (ac)	Drainage Area (ac)	Area Treated (ac)	Inspection Date/Year	Facility Address	Facility City/State/Zip	PMA	Latitude	Longitude	HUC6	HUC12 Receiving Water Name	Receiving Water ID	Receiving Water Impaired	Fairfax County's MS4?
0103SF 0095S	BMP	Public	2/1/2023	UNDERGROUND SAND FILTER-LVL 1	6.73	1.12	11.57	19.42	19.42	FY24	to the left of 9351 ROBNEL PLACE	VIENNA, VA 22182	NO	38.95146205	-77.26957928	PL22	020700081004 Difficult Run	VAN-A11R_WOT01B06	Yes	Yes
2143CS 1337S 2144BR 1337S	SWM	Public Public	2/1/2023	INFILTRATION PRACTICE-LVL 2 (Practice 8)	1.7 0.077	0	0.5	0.102	0.102	FY24 FY24	12000 GOVERNMENT CENTER PARKWAY 12055 GOVERNMENT CENTER PARKWAY	FAIRFAX, VA 22035 FAIRFAX, VA 22035	NO NO	38.85636742 38.85646179	-77.36250607 -77.36259943	PL22 PL22	020700081004 Difficult Run 020700081004 Difficult Run	VAN-A11R_ZZZ22A00 VAN-A11R_ZZZ22A00	No No	Yes
2144BR 13373 2145WL 0288S	BMP	Public	2/1/2023	CONSTRUCTED WETLAND-LVL 2 (Practice 13)	41.75	42.07	50	133.82	133.82	FY24	EBBTIDE LANE	BURKE, VA 22015	NO	38.76381789	-77.27388601	PL29	020700100401 Pohick Creek	VAN-A16R_ZZZ29A00	No	Yes
2173DP 1332S	BMP	Public		EXTENDED DET. POND-LVL 1 (Practice 15)	1.07	0	1.29	2.36	2.36	FY24	between 6029 and 6030 Armstrong Ct.	Alexandria, VA 22315	NO	38.74836625	-77.14552506	PL27	020700100306 Dogue Creek	VAN-A14R_ZZZ27A00	No	Yes
2174DP 1333S	BMP	Public	8/4/2022	EXTENDED DET. POND-LVL 1 (Practice 15)	0.32	4.79	14.36	19.84	19.84	3/16/2023	Vale Rd and Vale Ridge Ct	Oakton, VA 22124	NO	38.9039461	-77.3112842	PL22	020700081004 Difficult Run	VAN-A11R_ZZZ22A00	No	Yes
2175DP 1335S	BMP	Public	11/23/2022	EXTENDED DET. POND-LVL 1 (Practice 15)	1.02	0.22	4.14	5.37	5.37	FY24	behind 6623 DUBLEE COURT	LORTON, VA 22079	YES	38.7340522	-77.1711577	PL30	020700100402 Accotink Creek	VAN-A15R_ZZZ30A00	No	Yes
2176DP 1336S	BMP	Public	6/30/2023		2.79	27.85	0	30.63	30.63	FY24	behind 3423 Tilton Valley Dr.	Fairfax, VA 22033	NO	38.88631495	-77.36924382	PL22	020700081004 Difficult Run	VAN-A11R_SOL01A02	No	Yes
2178DP FCPA0138	SWM	Public	6/30/2023		1.8	0	0.2	2.0	0	FY24	6949 South Kings Hwy	Alexandria, VA 22306	NO	38.76401644	-77.11659853	PL27	020700100306 Dogue Creek	VAN-A14R_ZZZ27A00	No	Yes
AS0029 S4076	Other	Private	6/30/2023		0.04	0.04	0.02	0.10	0	FY24	6817 31st Street North	Arlington, VA 22213	YES	38.89693469	-77.16767153	PL25	020700100301 Four Mile Run-Potomac River	VAN-A12R_FOU01A00	Yes	Yes
BR1054 FCPA0134	BMP	Public	7/1/2022	BIORETENTION FILTER-LVL 2 (w/underdrain)	0.21	0.00	0.00	0.238	0.21	FY24	7701 Royce St	Annandale, VA, 22003	YES	38.8392571	-77.21156545	PL30	020700100402 Accotink Creek	VAN-A15R_ZZZ30A00	No	Yes
BR1061 S4262 BR1077 S4299	BMP BMP	Private	7/20/2022	BIORETENTION FILTER-LVL 1 (w/underdrain)	0.03	0	0	0.03	0.03	5/15/2023	6805 Lemon Rd	McLean, VA 22101	YES	38.91539049 38.90412679	-77.17855163 -77.17881502	PL24 PL24	020700100103 Pimmit Run-Potomac River 020700100103 Pimmit Run-Potomac River	VAN-A12R_PIM02B06 VAN-A12R_XKS01A06	Yes	Yes
BR1077 S4299 BR1078 S4299	BMP	Private Private	10/11/2022	BIORETENTION FILTER-LVL 1 (w/underdrain) BIORETENTION FILTER-LVL 1 (w/underdrain)	0.013	0	0	0.023	0.023	5/15/2023	6800 Crutchfield Street 6800 Crutchfield Street	Falls Church, VA 22043 Falls Church, VA 22043	YES	38.9040689	-77.17896926	PL24	020700100103 Pimmit Run-Potomac River	VAN-A12R_XKS01A06	No.	Yes
BR1079 S4299	BMP	Private		BIORETENTION FILTER-LVL 1 (w/underdrain)	0.011	0	0	0.011	0.011	5/15/2023	6800 Crutchfield Street	Falls Church, VA 22043	YES	38.90415585	-77.17901279	PL24	020700100103 Pimmit Run-Potomac River	VAN-A12R_XKS01A06	No	Yes
BR1080 S4299	BMP	Private	6/30/2023	BIORETENTION FILTER-LVL 1 (w/underdrain)	0.011	0	0	0.011	0.011	5/15/2023	6800 Crutchfield Street	Falls Church, VA 22043	YES	38.90421559	-77.17885802	PL24	020700100103 Pimmit Run-Potomac River	VAN-A12R_XKS01A06	No	Yes
BR1081 S4303	BMP	Private	9/21/2022	BIORETENTION FILTER-LVL 1 (w/underdrain)	0.02	0	0	0.027	0.02	5/5/2023	6521 Divine St	Mclean, VA 22101	YES	38.92197162	-77.16844486	PL24	020700100103 Pimmit Run-Potomac River	VAN-A12R_PIM02B06	Yes	Yes
BR1082 S4303	BMP	Private	6/30/2023	BIORETENTION FILTER-LVL 1 (w/underdrain)	0.01	0	0	0.01	0.01	5/5/2023	6521 Divine St	McLean, VA 22101	YES	38.92184677	-77.16827941	PL24	020700100103 Pimmit Run-Potomac River	VAN-A12R_PIM02B06	Yes	Yes
BR1083 S4305	BMP	Private	9/21/2022	BIORETENTION FILTER-LVL 1 (w/underdrain)	0.03	0	0	0.03	0.03	5/15/2023	1830 Dalmation Drive	McLean, VA 22101	YES	38.91505024	-77.18522729	PL24	020700100103 Pimmit Run-Potomac River	VAN-A12R_PIM02B06	Yes	Yes
BR1084 S4307	BMP	Private	10/12/2022	BIORETENTION FILTER-LVL 1 (w/underdrain)	0.04	0	0	0.04	0.04	5/9/2023	6932 Hector Rd	Mclean, VA, 22101	YES	38.94657232	-77.18486451	PL23	020700081005 Nichols Run-Potomac River	VAN-A11R_DEA01A04	Yes	Yes
BR1085 S4309	BMP	Private		BIORETENTION FILTER-LVL 2 (w/underdrain)	0.03	0	0	0.03	0.03	6/2/2023	7314 Hughes Court	Falls Church, VA 22046	YES	38.89000438	-77.19722752	PL26	020700100302 Cameron Run	VAN-A13R_TRI01A00	Yes	Yes
BR1086 S4313	BMP	Private	5/1/2023	MICRO-BIORETENTION-LVL 2 (raingarden)	0.07	0	0.03	0.1	0.1	FY24	6617 Haycock Road	Falls Church, VA 22043	YES	38.90331877	-77.17204115	PL24	020700100103 Pimmit Run-Potomac River	VAN-A12R_ZZZ24A00	No	Yes
BR1087 S4314 BR1088 S4314	BMP BMP	Private Private	5/1/2023 5/1/2023	BIORETENTION FILTER-LVL 1 (w/underdrain) BIORETENTION FILTER-LVL 1 (w/underdrain)	0.01	0	0	0.01	0.01	FY24 FY24	6845 Churchill Rd 6845 Churchill Rd	McLean, VA, 22182 McLean, VA, 22182	YES	38.9424003 38.94248418	-77.17967305 -77.17967028	PL23 PL23	020700081005 Nichols Run-Potomac River 020700081005 Nichols Run-Potomac River	VAN-A11R_DEA01A04 VAN-A11R_DEA01A04	Yes	Yes
BR1089 S4315	BMP	Private		BIORETENTION FILTER-LVL 1 (wunderdrain)	0.01	0	0	0.01	0.01	FY24	6843 Churchill Rd	McLean, VA, 22102	YES	38.94229285	-77.17952852	PL23	020700081005 Nichols Run-Potomac River	VAN-A11R_DEA01A04	Yes	Yes
BR1090 S4315	BMP	Private		BIORETENTION FILTER-LVL 1 (w/underdrain)	0.01	0	0	0.01	0.01	FY24	6843 Churchill Rd	McLean, VA 22101	YES	38.9423542	-77.17964337	PL23	020700081005 Nichols Run-Potomac River	VAN-A11R_DEA01A04	Yes	Yes
BR1091 S4325	BMP	Private	10/17/2022	BIORETENTION FILTER-LVL 1 (w/underdrain)	0.137	0.118	0	0.255	0	6/2/2023	15510 Compton Rd	Centerville, VA 20121	YES	38.81692083	-77.48396156	PL45	020700100704 Cub Run	VAN-A22R_ZZZ45A00	No	Yes
BR1092 S4326	BMP	Private	10/17/2022	BIORETENTION FILTER-LVL 2 (w/underdrain)	0.0538	0	0.0768	0.1306	0.1306	5/15/2023	6707 Dean Dr	Mclean, VA 22101	YES	38.91884381	-77.17662169	PL24	020700100103 Pimmit Run-Potomac River	VAN-A12R_PIM02B06	Yes	Yes
BR1093 S4331	SWM	Private	10/18/2022	BIORETENTION FILTER-LVL 1 (w/underdrain)	0.082	0.074	0	0.156	0.156	3/31/2023	11105 Beach Mill Road	Great Falls, VA 22066	NO	39.0302789	-77.32990738	PL23	020700081005 Nichols Run-Potomac River	VAN-A11R_ZZZ23A00	No	Yes
BR1094 S4333	BMP	Private	10/20/2022	BIORETENTION FILTER-LVL 1 (w/underdrain)	0.04	0	0	0.04	0.04	5/9/2023	6501 DIVINE ST	MCLEAN, VA 22101	YES	38.92075639	-77.16561336	PL24	020700100103 Pimmit Run-Potomac River	VAN-A12R_PIM02B06	Yes	Yes
BR1095 S4335	BMP	Private	10/21/2022	BIORETENTION FILTER-LVL 1 (w/underdrain)	0.28	0	0.11	0.407	0.407	5/31/2023	5855 TRINITY PKWY	CENTREVILLE, VA 20120	YES	38.84246303	-77.43650501	PL45	020700100704 Cub Run	VAN-A22R_ZZZ45A00	No	Yes
BR1096 S4335	BMP	Private	10/21/2022	BIORETENTION FILTER-LVL 2 (w/underdrain)	0.30	0	0.19	0.513	0.513	5/31/2023	5855 TRINITY PKWY	CENTREVILLE, VA 20120	YES	38.84263505	-77.43691193	PL45	020700100704 Cub Run	VAN-A22R_ZZZ45A00	No	Yes
BR1097 S4335	BMP	Private	10/21/2022	BIORETENTION FILTER-LVL 1 (w/underdrain)	0.01	0	0	0.01	0.010	5/31/2023	5855 TRINITY PKWY	CENTREVILLE, VA	YES	38.84253248	-77.4371254	PL45	020700100704 Cub Run	VAN-A22R_ZZZ45A00	No	Yes
BR1098 S4335	BMP	Private	10/21/2022	BIORETENTION FILTER-LVL 1 (w/underdrain)	0.05	0	0	0.08	0.080	5/31/2023	5855 TRINITY PKWY	CENTREVILLE, VA 20120	YES	38.84234049	-77.4371745	PL45	020700100704 Cub Run	VAN-A22R_ZZZ45A00	No	Yes
BR1099 S4335 BR1100 S4335	BMP BMP	Private Private	10/21/2022	BIORETENTION FILTER-LVL 1 (w/underdrain) BIORETENTION FILTER-LVL 1 (w/underdrain)	0.02	0	0	0.02	0.02	5/31/2023	5855 TRINITY PKWY 5855 TRINITY PKWY	CENTREVILLE, VA 20120 CENTREVILLE VA 20120	YES	38.8419549 38.84183327	-77.43727541 -77.43730313	PL45 PL45	020700100704 Cub Run 020700100704 Cub Run	VAN-A22R_ZZZ45A00	No No	Yes
BR1101 S4335	BMP	Private	10/21/2022	BIORETENTION FILTER-LVL 1 (w/underdrain)	0.19	0	0	0.02	0.02	5/31/2023	5855 TRINITY PKWY	CENTREVILLE, VA 20120	YES	38.84132138	-77.4357556	PL45	020700100704 Cub Run	VAN-A22R_ZZZ45A00 VAN-A22R_ZZZ45A00	No	Yes
BR1102 S4338	BMP	Private		MICRO-BIORETENTION-LVL 1 (raingarden)	0.22	0	0.08	0.02	0.02	5/5/2023	6813 WISE ST	MCLEAN, VA 22101	YES	38.92848765	-77.18058649	PL24	020700100103 Pimmit Run-Potomac River	VAN-A12R_ZZZ24A00	No	Yes
BR1103 FCPS0039	BMP	Public		BIORETENTION FILTER-LVL 2 (w/underdrain)	0.27	0	1.11	1.38	1.38	FY24	4015 FIELDING ST	ALEXANDRIA, VA 22309	YES	38.74186898	-77.10039255	PL27	020700100306 Dogue Creek	VAN-A14R_ZZZ27A00	No	Yes
BR1104 S4344	BMP	Private	11/1/2022	INFILTRATION PRACTICE-LVL 1 (Practice 8)	0.01	0.01	0	0.01	0.01	5/23/2023	1936 LEONARD RD	FALLS CHURCH, VA 22043	NO	38.91292787	-77.20314714	PL24	020700100103 Pimmit Run-Potomac River	VAN-A12R_ZZZ24A00	No	Yes
BR1105 S4345	BMP	Private	11/1/2022	BIORETENTION FILTER-LVL 1 (w/underdrain)	0.01	0	0	0.01	0.01	6/2/2023	2024 STORM DRIVE	FALLS CHURCH, VA 22043	NO	38.90849021	-77.19743818	PL24	020700100103 Pimmit Run-Potomac River	VAN-A12R_ZZZ24A00	No	Yes
BR1106 S4347	SWM	Private	11/1/2022	BIORETENTION FILTER-LVL 1 (w/underdrain)	0.01	0	0	0.01	0.01	5/23/2023	1924 PIMMIT DRIVE	FALLS CHURCH, VA 22043	YES	38.912028	-77.19382741	PL24	020700100103 Pimmit Run-Potomac River	VAN-A12R_PIM02B06	Yes	Yes
BR1107 S4347	SWM	Private	11/1/2022	BIORETENTION FILTER-LVL 1 (w/underdrain)	0.01	0	0	0.01	0.01	5/23/2023	1924 PIMMIT DRIVE	FALLS CHURCH, VA 22043	YES	38.91206122	-77.19412398	PL24	020700100103 Pimmit Run-Potomac River	VAN-A12R_PIM02B06	Yes	Yes
BR1108 S4347	SWM	Private		BIORETENTION FILTER-LVL 1 (w/underdrain)	0.01	0	0	0.01	0.01	5/23/2023	1924 PIMMIT DRIVE	FALLS CHURCH, VA 22043	YES	38.91193481	-77.19405881	PL24	020700100103 Pimmit Run-Potomac River	VAN-A12R_PIM02B06	Yes	Yes
BR1109 S4349	BMP	Private	11/1/2022	BIORETENTION FILTER-LVL 2 (w/underdrain)	0.05	0	0.01	0.06	0.06	5/2/2023	6805 NESBITT PL	MCLEAN, VA 22101-2133	YES	38.94792725	-77.1794835	PL23	020700081005 Nichols Run-Potomac River 020700100103 Pimmit Run-Potomac River	VAN-A11R_DEA01A04	Yes	Yes
BR1110 S4353 BR1111 S4355	BMP	Private		BIORETENTION BASIN-LVL 2 (no soil infil) BIORETENTION FILTER-LVL 1 (w/underdrain)	0.04	0	0.01	0.05	0.05	6/2/2023	1907 YOUNGBLOOD ST	MCLEAN, VA 22101	YES	38.91343292 38.9470259	-77.1722625 -77.19424665	PL24 PL23	020700100103 Pimmit Run-Potomac River 020700081005 Nichols Run-Potomac River	VAN-A12R_ZZZ24A00 VAN-A11R_ZZZ23A00	No No	Yes
BR1111 S4355 BR1112 S4359	BMP BMP	Private Private		INFILTRATION PRACTICE-LVL 1 (Practice 8)	0.04	0	0.07	0.04	0.04	5/2/2023	1103 BALLS HILL RD 6644 KIRKLEY AVE	MCLEAN, VA 22101 MCLEAN, VA 22101-5510	YES	38.91537521	-77.17422911	PL24	020700100103 Pimmit Run-Potomac River	VAN-A12R_ZZZ24A00	No.	Yes
BR1113 S4361	BMP	Private		MICRO-BIORETENTION-LVL 2 (raingarden)	0.08	0	0.05	0.13	0.13	5/2/2023	3540 PITRELLI DR	OAKTON, VA 22124	YES	38.86795577	-77.32852004	PL22	020700081004 Difficult Run	VAN-A11R_ZZZ22A00	No	Yes
BR1114 S4362	BMP	Private	11/18/2022	INFILTRATION PRACTICE-LVL 2 (Practice 8)	0.04	0	0.01	0.05	0.05	5/15/2023	1708 MARGIE DR	MCLEAN, VA 22101	YES	38.9217359	-77.18902927	PL24	020700100103 Pimmit Run-Potomac River	VAN-A12R_ZZZ24A00	No	Yes
BR1115 S4370	BMP	Private	11/23/2022	BIORETENTION FILTER-LVL 1 (w/underdrain)	0.0361	0	0	0.0361	0.0361	5/31/2023	3003 FAIRMONT ST	FALLS CHURCH, VA 22042	NO	38.86883357	-77.20386445	PL26	020700100302 Cameron Run	VAN-A13R_ZZZ26A00	No	Yes
BR1116 S4370	BMP	Private	11/23/2022	BIORETENTION FILTER-LVL 1 (w/underdrain)	0.0208	0	0	0.0208	0.0208	5/31/2023	3003 FAIRMONT ST	FALLS CHURCH, VA 22042	NO	38.86867683	-77.20370104	PL26	020700100302 Cameron Run	VAN-A13R_ZZZ26A00	No	Yes
BR1117 S4371	BMP	Private	11/23/2022	BIORETENTION FILTER-LVL 1 (w/underdrain)	0.01	0	0	0.01	0.01	5/2/2023	7250 SPRING SIDE WAY	MCLEAN, VA 22101-3416	YES	38.93770583	-77.19385484	PL23	020700081005 Nichols Run-Potomac River	VAN-A11R_DEA01A04	Yes	Yes
BR1118 S4371	BMP	Private		BIORETENTION FILTER-LVL 1 (w/underdrain)	0.01	0	0	0.01	0.01	5/2/2023	7250 SPRING SIDE WAY	MCLEAN, VA 22101-3416	YES	38.93756057	-77.19382841	PL23	020700081005 Nichols Run-Potomac River	VAN-A11R_DEA01A04	Yes	Yes
BR1119 S2661	BMP	Private		INFILTRATION PRACTICE-LVL 2 (Practice 8)	0.03	0	0.03	0.06	0.06	FY24	7205 SIPES LANE	ANNANDALE, VA 22003	YES	38.82433284	-77.19386694	PL26	020700100302 Cameron Run	VAN-A13R_BAL01A00	Yes	Yes
BR1120 S4378	BMP	Private		BIORETENTION FILTER-LVL 1 (w/underdrain)	0.04	0	0	0.04	0.04	5/25/2023	7114 NORWALK STREET	FALLS CHURCH, VA 22043	YES	38.90745823	-77.18896702	PL24	020700100103 Pimmit Run-Potomac River	VAN-A12R_ZZZ24A00	No	Yes
BR1121 S4382 BR1122 S2661	BMP BMP	Private	1/25/2023	BIORETENTION BASIN-LVL 2 (no soil infil) INFILTRATION PRACTICE-LVL 2 (Practice 8)	0.05	0	0.03	0.04	0.04	FY24	1611 WRIGHTSON DRIVE 7205 SIPES LANE	MCLEAN, VA 22101 ANNANDALE, VA 22003	YES	38.92550904 38.82406926	-77.17472901 -77.19373266	PL24 PL26	020700100103 Pimmit Run-Potomac River 020700100302 Cameron Run	VAN-A12R_PIM02B06 VAN-A13R_BAL01A00	Yes	Yes
BR1122 S2661 BR1124 S4442	BMP	Private Private		BIORETENTION FILTER-LVL 1 (Wunderdrain)	0.01	0	0.03	0.04	0.04	FY24 FY24	7205 SIPES LANE 1749 Anderson Rd	Falls Church, VA 22003	YES	38.82406926	-77.19373266	PL26 PL24	020700100302 Cameron Run 020700100103 Pimmit Run-Potomac River	VAN-A12R_ZZZ24A00	No	Yes
BR1125 S4453	BMP	Private		BIORETENTION FILTER-LVL 1 (wunderdrain)	0.0365	0	0	0.0365	0.0365	FY24	6363 Old Dominion Dr	McLean, VA 22101	YES	38.9239632	-77.15916936	PL24	020700100103 Pimmit Run-Potomac River	VAN-A12R_ZZZ24A00	No	Yes
BR1126 S4418	BMP	Private	6/30/2023	MICRO-BIORETENTION-LVL 1 (raingarden)	0.0696	0	0.0918	0.1613	0.1613	FY24	10704 Spruce St	Fairfax, VA 22030	YES	38.86903913	-77.3147518	PL30	020700100402 Accotink Creek	VAN-A15R_ZZZ30A00	No	Yes
BR1127 S4389	BMP	Private	1/25/2023	MICRO-BIORETENTION-LVL 2 (raingarden)	0.0353	0	0.0786	0.1139	0.1139	FY24	1636 BIRCH ROAD	MCLEAN, VA 22101	YES	38.92371515	-77.1622148	PL24	020700100103 Pimmit Run-Potomac River	VAN-A12R_ZZZ24A00	No	Yes
BR1128 S4391	BMP	Private	1/25/2023	BIORETENTION FILTER-LVL 1 (w/underdrain)	0.0219	0	0	0.0219	0.0219	FY24	1808 ANDERSON ROAD	FALLS CHURCH, VA 22043	YES	38.91733492	-77.19846645	PL24	020700100103 Pimmit Run-Potomac River	VAN-A12R_ZZZ24A00	No	Yes
BR1129 S4396	BMP	Private	1/26/2023	BIORETENTION BASIN-LVL 2 (no soil infil)	0.06	0	5	0.11	0.11	FY24	11411 GEORGETOWN PIKE	GREAT FALLS, VA 22066	YES	39.00033071	-77.34182666	PL22	020700081004 Difficult Run	VAN-A11R_ZZZ22A00	No	Yes
BR1130 S4398	BMP	Private		INFILTRATION PRACTICE-LVL 1 (Practice 8)	0.0162	0	0	0.02	0.02	FY24	7406 BETHUNE STREET	FALLS CHURCH, VA 22043	YES	38.91156429	-77.20145413	PL24	020700100103 Pimmit Run-Potomac River	VAN-A12R_ZZZ24A00	No	Yes
BR1131 S4398	BMP	Private	1/26/2023	INFILTRATION PRACTICE-LVL 1 (Practice 8)	0.0168	0	0	0.02	0.02	FY24	7406 BETHUNE STREET	FALLS CHURCH, VA 22043	YES	38.91145445	-77.20137179	PL24	020700100103 Pimmit Run-Potomac River	VAN-A12R_ZZZ24A00	No	Yes
BR1132 S4400	BMP	Private	1/26/2023	BIORETENTION FILTER-LVL 1 (w/underdrain)	0.01	0	0	0.01	0.01	FY24	1512 CRESTWOOD LANE	MCLEAN, VA 22101 2508	YES	38.92903113	-77.13979856	PL24	020700100103 Pimmit Run-Potomac River	VAN-A12R_LIO01A10	Yes	Yes
BR1135 S4405	BMP	Private	1/26/2023	BIORETENTION BASIN-LVL 2 (no soil infil)	0.03	0	0.04	0.0665	0.0665	FY24	2017 NORDLIE PLACE	FALLS CHURCH, VA 22043	YES	38.90991977	-77.21048116	PL24	020700100103 Pimmit Run-Potomac River	VAN-A12R_ZZZ24A00	NU	res

16

Facility ID Site ID	Function	Maintained By	Date Installed	BMP Name	Impervious Acres Treated	Pervious Acres Treated	Managed Turf (ac)	Drainage Area (ac)	Area Treated (ac)	Inspection Date/Year		Facility Address Facility City/State/Zip	PMA	Latitude	Longitude	HUC6	HUC12 Receiving Water Name	Receiving Water ID	Receiving Water Impaired	Facility Discharges to Fairfax County's MS4?
BR1136 S4406	BMP	Private	1/26/2023	BIORETENTION FILTER-LVL 1 (w/underdrain)	(ac) 0.02	(ac) 0	0	0.02	0.02	FY24	2109 HAYCOCK ROAD	FALLS CHURCH, VA 22043	NO	38.90587768	-77.16846329	PL24	020700100103 Pimmit Run-Potomac River	VAN-A12R_ZZZ24A00	No	Yes
BR1137 S4406	BMP	Private	1/26/2023	MICRO-BIORETENTION-LVL 1 (raingarden)	0.04	0	0.02	0.06	0.06	FY24	2109 HAYCOCK ROAD	FALLS CHURCH, VA 22043	NO	38.90569913	-77.16853202	PL24	020700100103 Pimmit Run-Potomac River	VAN-A12R_ZZZ24A00	No	Yes
BR1138 S4407	SWM	Private	1/26/2023	BIORETENTION FILTER-LVL 1 (w/underdrain)	0.0132	0	0	0.0132	0.0132	FY24	9810 SUNRISE ROAD	VIENNA, VA 22181	YES	38.89518776	-77.28403312	PL22	020700081004 Difficult Run	VAN-A11R_ZZZ22A00	No	Yes
BR1140 S4419	ВМР	Private	6/30/2023	BIORETENTION BASIN-LVL 1 (no soil infil)	0.0435	0	0.03	0.0735	0.0735	FY24	2863 Lawrence Dr	Falls Church, VA 22042	YES	38.87322543	-77.20153656	PL26	020700100302 Cameron Run	VAN-A13R_ZZZ26A00	No	Yes
BR1141 S4420	ВМР	Private	6/30/2023	BIORETENTION FILTER-LVL 1 (w/underdrain)	0.04	0	0	0.04	0.04	FY24	4701 Spruce Ave	Fairfax, VA 22030	YES	38.84673248	-77.35983416	PL46	020700100705 Lower Bull Run	VAN-A23R_ZZZ46A00	No	Yes
BR1142 S4420	BMP	Private	6/30/2023	BIORETENTION FILTER-LVL 1 (w/underdrain)	0.02	0	0	0.02	0.02	FY24	4701 Spruce Ave	Fairfax, VA 22030	YES	38.84673734	-77.36004195	PL46	020700100705 Lower Bull Run	VAN-A23R_ZZZ46A00	No	Yes
BR1143 S4421	SWM	Private	1/31/2023	BIORETENTION FILTER-LVL 1 (w/underdrain)	0.01136	0	0	0.01136	0.01136	FY24	6724 MONTOUR DRIVE	FALLS CHURCH, VA 22043	YES	38.90360337	-77.17771361	PL24	020700100103 Pimmit Run-Potomac River	VAN-A12R_XKS01A06	No	Yes
BR1144 S4422	BMP	Private	6/30/2023	BIORETENTION FILTER-LVL 2 (w/underdrain)	0.0626	0	0.0221	0.0847	0.0847	FY24	3138 Barkley Dr	Fairfax, VA 22031	YES	38.86290815	-77.2526317	PL30	020700100402 Accotink Creek	VAN-A15R_ACO04A02	Yes	Yes
BR1145 S4425 BR1146 S4427	BMP BMP	Private	6/30/2023	BIORETENTION BASIN-LVL 2 (no soil infil) BIORETENTION FILTER-LVL 1 (w/underdrain)	0.03731	0.4176	0.0088	0.03731	0.03731	FY24	321 Greenhill St	Great Falls, VA 22066 FALLS CHURCH, VA 22041	NO YES	39.02750599 38.8413578	-77.29558005 -77.12940991	PL23 PL26	020700081005 Nichols Run-Potomac River 020700100302 Cameron Run	VAN-A11R_ZZZ23A00 VAN-A13R_ZZZ26A00	No No	Yes
BR1146 S4427 BR1147 S4429	SWM	Private Private	6/30/2023	BIORETENTION FILTER-LVL 1 (Wunderdrain)	0.03	0.4176	0.03	0.06	0.06	FY24 FY24	5722 MAGNOLIA LANE 6335 Nicholson St	FALLS CHURCH, VA 22041 Falls Church, VA 22044	YES	38.86764774	-77.12940991	PL26	020700100302 Cameron Run	VAN-A13R TRI01A00	Ves	Ves
BR1148 S4430	BMP	Private	1/31/2023	BIORETENTION FILTER-LVL 1 (w/underdrain)	0.01	0	0.00	0.01	0.01	FY24	6325 HALSEY ROAD	MCLEAN, VA 22101	YES	38.91664557	-77.15680733	PL24	020700100103 Pimmit Run-Potomac River	VAN-A12R_LIO01A10	Yes	Yes
BR1149 S4431	BMP	Private	6/30/2023	MICRO-BIORETENTION-LVL 2 (raingarden)	0.70	0	0.31	1.01	1.01	FY24	1632 Crowell Rd	Vienna, VA 22182	YES	38.95302161	-77.309784	PL22	020700081004 Difficult Run	VAN-A11R_ZZZ22A00	No	Yes
BR1150 S4431	BMP	Private	6/30/2023	MICRO-BIORETENTION-LVL 2 (raingarden)	0.70	0	0.47	1.17	1.17	FY24	1632 Crowell Rd	Vienna, VA 22182	YES	38.95273399	-77.30946654	PL22	020700081004 Difficult Run	VAN-A11R_ZZZ22A00	No	Yes
BR1151 S4431	BMP	Private	6/30/2023	MICRO-BIORETENTION-LVL 2 (raingarden)	0.45	0	0.48	0.93	0.93	FY24	1632 Crowell Rd	Vienna, VA 22182	YES	38.95277372	-77.31125402	PL22	020700081004 Difficult Run	VAN-A11R_ZZZ22A00	No	Yes
BR1152 S4432	BMP	Private	1/31/2023	INFILTRATION PRACTICE-LVL 1 (Practice 8)	0.03	0	0	0.03	0.03	FY24	8248 1ST AVE	VIENNA, VA 22182 5228	YES	38.89811648	-77.23041559	PL30	020700100402 Accotink Creek	VAN-A15R_LOB01A02	No	Yes
BR1153 S4434	BMP	Private	6/30/2023	MICRO-BIORETENTION-LVL 1 (raingarden)	0.023	0	0	0.023	0.023	FY24	1302 Earnestine St	McLean, VA 22101	YES	38.93889362	-77.18811362	PL23	020700081005 Nichols Run-Potomac River	VAN-A11R_DEA01A04	Yes	Yes
BR1154 S4436	BMP	Private	6/30/2023	BIORETENTION FILTER-LVL 1 (w/underdrain)	0.1416	0	0.0388	0.1803	0.1803	FY24	2140 Powhatan St	Falls Church, VA 22043	YES	38.90306497	-77.1600163	PL24	020700100103 Pimmit Run-Potomac River	VAN-A12R_ZZZ24A00	No	Yes
BR1155 S4438	BMP	Private	6/30/2023	BIORETENTION BASIN-LVL 2 (no soil infil)	0.03	0	0.04	0.05	0.05	FY24	7323 Allan Ave	Falls Church, VA 22046	YES	38.88906537	-77.19936927	PL26	020700100302 Cameron Run	VAN-A13R_TRI01A00	Yes	Yes
BR1156 S4441	SWM	Private	6/30/2023	BIORETENTION FILTER-LVL 1 (w/underdrain)	0.1176	0	0.0456	0.1632	0.1632	FY24	11409 Warren Ln	Fairfax, VA 22030	YES	38.84278921	-77.34263397	PL46	020700100705 Lower Bull Run	VAN-A23R_ZZZ46A00	No	Yes
BR1157 S4443	BMP	Private	6/30/2023	BIORETENTION BASIN-LVL 1 (no soil infil)	0.37	0	0.028	0.65	0.65	FY24	next to 7480 Birdwood Ave	McLean, VA 22102	YES	38.92518614	-77.20366959	PL23	020700081005 Nichols Run-Potomac River	VAN-A11R_ZZZ23A00	No	Yes
BR1158 S4443	BMP	Private	6/30/2023	MICRO-BIORETENTION-LVL 1 (raingarden)	0.07	0	0	0.07	0.07	FY24	7480 Birdwood Ave	McLean, VA 22102	YES	38.92491361	-77.20420662	PL23	020700081005 Nichols Run-Potomac River	VAN-A11R_ZZZ23A00	No	Yes
BR1159 S4245 BR1160 S4245	BMP BMP	Private Private	12/15/2022 6/30/2023	BIORETENTION FILTER-LVL 2 (w/underdrain) BIORETENTION FILTER-LVL 2 (w/underdrain)	0.96	0.34	0	0.58	0.58	12/27/2022	14725 Lee Rd 14725 Lee Rd	Chantilly, VA 20151 Chantilly, VA 20151	YES YES	38.87776769 38.87731472	-77.45165351 -77.45189869	PL45 PL45	020700100704 Cub Run 020700100704 Cub Run	VAN-A22R_FLL01A04 VAN-A22R_FLL01A04	Yes	Yes
BR1161 S4455	BMP	Private	6/30/2023	BIORETENTION FILTER-LVL 2 (wunderdrain)	0.06	0.1	0	0.06	0.06	FY24	6505 Byrnes Dr	McLean. VA 22101	YES	38.9163771	-77.16584809	PL24	020700100103 Pimmit Run-Potomac River	VAN-A12R_PIM02B06	Yes	Yes
BR1162 S4457	BMP	Private	6/30/2023	BIORETENTION FILTER-LVL 2 (w/underdrain)	0.0271	0.0241	0	0.05	0.0512	FY24	6827 Wemberly Way	McLean, VA 22101	YES	38.95754639	-77.18236613	PL23	020700081005 Nichols Run-Potomac River	VAN-A11R DEA01A04	Yes	Yes
BR1163 S4457	BMP	Private	6/30/2023	BIORETENTION FILTER-LVL 2 (w/underdrain)	0.0288	0.0249	0	0.05	0.0537	FY24	6827 Wemberly Way	McLean, VA 22101	YES	38.95754884	-77.18227775	PL23	020700081005 Nichols Run-Potomac River	VAN-A11R_DEA01A04	Yes	Yes
BR1164 S4463	BMP	Private	1/31/2023	BIORETENTION BASIN-LVL 2 (no soil infil)	0.04	0	0	0.005	0.04	FY24	6519 ROOSEVELT ST	FALLS CHURCH, VA 22043	YES	38.89974045	-77.16791798	PL25	020700100301 Four Mile Run-Potomac River	VAN-A12R_FOU01A00	Yes	Yes
BR1165 S4443	BMP	Private	6/30/2023	MICRO-BIORETENTION-LVL 1 (raingarden)	0.27	0	0	0.27	0.27	FY24	7480 Birdwood Ave	McLean, VA 22102	YES	38.92535727	-77.20461094	PL23	020700081005 Nichols Run-Potomac River	VAN-A11R_ZZZ23A00	No	Yes
BR1166 S4443	BMP	Private	6/30/2023	MICRO-BIORETENTION-LVL 1 (raingarden)	0.42	0	0	0.42	0.42	FY24	7480 Birdwood Ave	McLean, VA 22102	YES	38.92555437	-77.20406219	PL23	020700081005 Nichols Run-Potomac River	VAN-A11R_ZZZ23A00	No	Yes
BR1167 S4468	BMP	Private	6/30/2023	BIORETENTION FILTER-LVL 1 (w/underdrain)	0.0626	0	0.0449	0.1075	0.1075	FY24	10702 Spruce St	Fairfax, VA 22030	YES	38.86852758	-77.31460136	PL30	020700100402 Accotink Creek	VAN-A15R_ZZZ30A00	No	Yes
BR1168 S4468	BMP	Private	6/30/2023	BIORETENTION FILTER-LVL 1 (w/underdrain)	0.0241	0	0	0.0241	0.0241	FY24	10702 Spruce St	Fairfax, VA 22030	YES	38.86879195	-77.31447701	PL30	020700100402 Accotink Creek	VAN-A15R_ZZZ30A00	No	Yes
BR1170 S4470	BMP	Private	6/30/2023	INFILTRATION PRACTICE-LVL 2 (Practice 8)	0.0689	0	0.0794	0.148	0.148	FY24	958 Spencer Rd	McLean, VA 22102	YES	38.95207321	-77.20146025	PL23	020700081005 Nichols Run-Potomac River	VAN-A11R_SC001A02	No	Yes
BR1171 S4472	SWM	Private	6/30/2023		0.015	0	0	0.015	0.015	FY24	6228 Cottonwood St	McLean, VA 22101	YES	38.92706377	-77.15104437	PL24	020700100103 Pimmit Run-Potomac River	VAN-A12R_PIM02A00	Yes	Yes
BR1172 S4472	SWM	Private	6/30/2023		0.016299	0	0	0.016299	0.016299	FY24	6228 Cottonwood St	McLean, VA 22101	YES	38.92708346	-77.15118988	PL24	020700100103 Pimmit Run-Potomac River	VAN-A12R_PIM02A00	Yes	Yes
BR1173 S4453 BR1174 S4491	BMP	Private	6/30/2023	BIORETENTION FILTER-LVL 1 (w/underdrain)	0.0277	0	0.03	0.0277	0.0277	FY24	6363 Old Dominion Dr	McLean, VA 22101	YES	38.92407575 38.91370598	-77.15896343 -77.19363414	PL24 PL24	020700100103 Pimmit Run-Potomac River 020700100103 Pimmit Run-Potomac River	VAN-A12R_ZZZ24A00 VAN-A12R_ZZZ24A00	No No	Yes
BR1174 S4491 BR1175 S4477	BMP BMP	Private Private	6/30/2023	BIORETENTION BASIN-LVL 1 (no soil infil) BIORETENTION FILTER-LVL 1 (w/underdrain)	0.02	0	0.03	0.047	0.047	FY24 FY24	7207 Friden Dr 2013 Nordlie Pl	Falls Church, VA 22043 Falls Church, VA 22043	YES NO	38.91009821	-77.19363414	PL24	020700100103 Pimmit Run-Potomac River	VAN-A12R ZZZ24A00	No.	Ves
BR1176 S4478	SWM	Private	6/30/2023	BOXETENTON TIETETEEVE T (Worldestrain)	0	0.0342	0	0.0342	0.0342	FY24	1927 Anderson Rd	Falls Church, VA 22043	NO	38.91221298	-77.19449957	PL24	020700100103 Pimmit Run-Potomac River	VAN-A12R_ZZZ24A00	No	Yes
BR1177 S4479	BMP	Private	6/30/2023	BIORETENTION BASIN-LVL 2 (no soil infil)	0.09	0	0.02	0.111	0.111	FY24	6253 Park Rd	McLean, VA 22101	YES	38.91760614	-77.15287296	PL24	020700100103 Pimmit Run-Potomac River	VAN-A12R_LIO01A10	Yes	Yes
BR1178 S4469	BMP	Private	6/30/2023	BIORETENTION FILTER-LVL 1 (w/underdrain)	0.0304	0	0	0.06	0.0304	FY24	2301 Stokes Ln	Alexandria, VA 22307	YES	38.77232315	-77.07123562	PL28	020700100307 Little Hunting Creek-Potomac River	VAN-A14R_PAU01A04	Yes	Yes
BR1179 S4469	BMP	Private	6/30/2023	BIORETENTION FILTER-LVL 1 (w/underdrain)	0.0304	0	0	0.06	0.06	FY24	2301 Stokes Ln	Alexandria, VA 22307	YES	38.77239929	-77.07150885	PL28	020700100307 Little Hunting Creek-Potomac River	VAN-A14R_PAU01A04	Yes	Yes
BR1181 S4483	BMP	Private	6/30/2023	BIORETENTION FILTER-LVL 1 (w/underdrain)	0.009	0	0	0.009	0.009	FY24	2001 Pimmit Dr	Falls Church, VA 22043	YES	38.91047951	-77.19413073	PL24	020700100103 Pimmit Run-Potomac River	VAN-A12R_PIM02B06	Yes	Yes
BR1182 S4483	BMP	Private	6/30/2023	BIORETENTION FILTER-LVL 1 (w/underdrain)	0.019	0	0	0.019	0.019	FY24	2001 Pimmit Dr	Falls Church, VA 22043	YES	38.91043982	-77.19406924	PL24	020700100103 Pimmit Run-Potomac River	VAN-A12R_PIM02B06	Yes	Yes
BR1183 S4490	BMP	Private	6/30/2023	MICRO-BIORETENTION-LVL 2 (raingarden)	0.0205	0	0	0.0205	0.0205	FY24	1917 Storm Dr	Falls Church, VA 22043	YES	38.91384131	-77.19967641	PL24	020700100103 Pimmit Run-Potomac River	VAN-A12R_ZZZ24A00	No	Yes
BR1184 S4490	BMP	Private	6/30/2023	MICRO-BIORETENTION-LVL 2 (raingarden)	0.0164	0	0	0.0164	0.0164	FY24	1917 Storm Dr	Falls Church, VA 22043	YES	38.91387934	-77.19955362	PL24	020700100103 Pimmit Run-Potomac River	VAN-A12R_ZZZ24A00	No	Yes
BR1185 S4485	BMP	Private	6/30/2023	BIORETENTION FILTER-LVL 1 (w/underdrain)	0.04	0	0	0.04	0.04	FY24	11005 Oakton View Dr	Oakton, VA 22124	NO	38.86735358	-77.32596436	PL22	020700081004 Difficult Run	VAN-A11R_ZZZ22A00	No	Yes
BR1186 S4485	BMP	Private	6/30/2023	BIORETENTION FILTER-LVL 1 (w/underdrain)	0.04	0	0	0.04	0.04	FY24	11005 Oakton View Dr	Oakton, VA 22124	NO	38.86729639	-77.3257369	PL22	020700081004 Difficult Run	VAN-A11R_ZZZ22A00	No	Yes
BR1187 S4488 BR1188 S4488	BMP BMP	Private Private	6/30/2023	BIORETENTION FILTER-LVL 1 (w/underdrain) BIORETENTION FILTER-LVL 1 (w/underdrain)	0.014	0	0	0.014	0.014	FY24 FY24	5914 Woodley Rd. 5914 Woodley Rd.	McLean, VA 22101 McLean, VA 22101	YES	38.92474178 38.92474612	-77.13526886 -77.13523256	PL24 PL24	020700100103 Pimmit Run-Potomac River 020700100103 Pimmit Run-Potomac River	VAN-A12R_ZZZ24A00 VAN-A12R_ZZZ24A00	No	Yes
BR1188 S4488 BR1189 S4488	BMP	Private	6/30/2023	BIORETENTION FILTER-LVL 1 (Wunderdrain) BIORETENTION FILTER-LVL 1 (Wunderdrain)	0.012	0	0	0.012	0.012	FY24	5914 Woodley Rd.	McLean, VA 22101 McLean, VA 22101	YES	38.92474612	-77.13523256 -77.1352352	PL24	020700100103 Pimmit Run-Potomac River	VAN-A12R_ZZZ24A00	No	Yes
BR1190 S4488	BMP	Private	6/30/2023	BIORETENTION FILTER-LVL 1 (w/underdrain)	0.004	0	0	0.004	0.004	FY24	5914 Woodley Rd.	McLean, VA 22101	YES	38.92469581	-77.13542034	PL24	020700100103 Pimmit Run-Potomac River	VAN-A12R_ZZZ24A00	No	Yes
BR1191 S4488	BMP	Private	6/30/2023	BIORETENTION FILTER-LVL 1 (w/underdrain)	0.032	0	0	0.032	0.032	FY24	5914 Woodley Rd.	McLean, VA 22101	YES	38.92472696	-77.1354717	PL24	020700100103 Pimmit Run-Potomac River	VAN-A12R_ZZZ24A00	No	Yes
BR1192 S4488	BMP	Private	6/30/2023	BIORETENTION FILTER-LVL 1 (w/underdrain)	0.019	0	0	0.019	0.019	FY24	5914 Woodley Rd.	McLean, VA 22101	YES	38.92470503	-77.13523125	PL24	020700100103 Pimmit Run-Potomac River	VAN-A12R_ZZZ24A00	No	Yes
BR1193 S4488	ВМР	Private	6/30/2023	BIORETENTION FILTER-LVL 1 (w/underdrain)	0.004	0	0	0.004	0.004	FY24	5914 Woodley Rd.	McLean, VA 22101	YES	38.92472895	-77.13541322	PL24	020700100103 Pimmit Run-Potomac River	VAN-A12R_ZZZ24A00	No	Yes
BR1194 S4471	ВМР	Private	6/30/2023	MICRO-BIORETENTION-LVL 1 (raingarden)	0.02	0	0	0.022	0.022	FY24	1515 Brookhaven Dr	McLean, VA 22101	NO	38.9284321	-77.16302865	PL24	020700100103 Pimmit Run-Potomac River	VAN-A12R_PIM02A00	Yes	Yes
BR1195 S4447	BMP	Private	6/30/2023	MICRO-BIORETENTION-LVL 1 (raingarden)	0.03	0	0	0.03	0.03	FY24	2507 Easie St	Oakton, VA 22124	YES	38.90672972	-77.31284988	PL22	020700081004 Difficult Run	VAN-A11R_ZZZ22A00	No	Yes
BR1196 S4509	SWM	Private	6/30/2023		0.07	0	0.14	0.02	0	FY24	3037 Westfall PI	Falls Church, VA 22042	YES	38.86612707	-77.18548667	PL26	020700100302 Cameron Run	VAN-A13R_TRI01A00	Yes	Yes
BR1197 S4492	SWM	Private	6/30/2023		0.0169	0	0	0.0169	0.0169	FY24	1802 Birch Rd	McLean, VA 22101	YES	38.91873259	-77.16469631	PL24	020700100103 Pimmit Run-Potomac River	VAN-A12R_PIM02B06	Yes	Yes
BR1198 S4496	BMP	Private	6/30/2023	BIORETENTION FILTER-LVL 1 (w/underdrain)	0.19	0	1.10	1.29	1.29	FY24	near 2301 LEE FARNUM S	, , ,	YES	38.95752928	-77.40983305	PL18	020700080902 Horsepen Run	VAN-A09R_ZZZ18A00	No	Yes
BR1199 S4523	BMP	Private	6/30/2023	BIORETENTION FILTER-LVL 1 (w/underdrain)	0.02	0	0	0.02	0.02	FY24	2020 Kilgore Rd	Falls Church, VA 22043	NO VES	38.90918685	-77.20573509	PL24	020700100103 Pimmit Run-Potomac River	VAN-A12R_ZZZ24A00	No No	Yes
BR1200 S4524 BR1201 S4526	BMP BMP	Private Private	6/30/2023	BIORETENTION FILTER-LVL 1 (w/underdrain) BIORETENTION BASIN-LVL 1 (no soil infil)	0.07	0	0.04	0.109	0.109	FY24 FY24	5938 Telegraph Rd 2016 Freedom Ln	Alexandria, VA 22310 Falls Church, VA 22043	YES YES	38.78863163 38.90837126	-77.0876168 -77.16729326	PL26 PL24	020700100302	VAN-A13R_ZZZ26A00 VAN-A12R_ZZZ24A00	No.	Yes
BR1201 S4526 BR1202 S4526	BMP	Private	6/30/2023	BIORETENTION BASIN-LVL 1 (no soil infil)	0.027	0	0	0.025	0.025	FY24	2016 Freedom Ln	Falls Church, VA 22043 Falls Church, VA 22043	YES	38.90853465	-77.16729326	PL24	020700100103 Primit Run-Potomac River	VAN-A12R_ZZZ24A00	No No	Yes
BR1203 S4527	BMP	Private	6/30/2023	BIORETENTION FILTER-LVL 1 (w/underdrain)	0.01	0	0	0.01	0.01	FY24	2044 Pimmit Dr	Falls Church, VA 22043	NO NO	38.90745222	-77.1984846	PL24	020700100103 Pimmit Run-Potomac River	VAN-A12R_ZZZ24A00	No	Yes
BR1204 S4527	BMP	Private	6/30/2023	BIORETENTION FILTER-LVL 1 (w/underdrain)	0.01	0	0	0.01	0.01	FY24	2044 Pimmit Dr	Falls Church, VA 22043	NO	38.90738196	-77.19837902	PL24	020700100103 Pimmit Run-Potomac River	VAN-A12R_ZZZ24A00	No	Yes
BR1205 S4533	ВМР	Private	6/30/2023	BIORETENTION BASIN-LVL 2 (no soil infil)	0.04	0	0.05	0.09	0.09	FY24	1726 Maxwell Ct	McLean, VA 22101	YES	38.91922514	-77.18208507	PL24	020700100103 Pimmit Run-Potomac River	VAN-A12R_PIM02B06	Yes	Yes
BR1206 S4536	BMP	Private	6/30/2023	BIORETENTION FILTER-LVL 1 (w/underdrain)	0.04	0	0	0.04	0.04	FY24	7034 Roxann Rd	Alexandria, VA 22315	YES	38.7643115	-77.13355151	PL27	020700100306 Dogue Creek	VAN-A14R_ZZZ27A00	No	Yes
				•							*	1						•	•	

						Impervious Acres	Pervious Acres														Facility Discharges to
Facility ID S	ite ID Fu	unction	Maintained By	Date Installed	BMP Name	Treated (ac)	Treated (ac)	Managed Turf (ac)	Drainage Area (ac)	Area Treated (ac)	Inspection Date/Year	Facility Address	Facility City/State/Zip	PMA	Latitude	Longitude	HUC6	HUC12 Receiving Water Name	Receiving Water ID	Receiving Water Impaired	Fairfax County's MS4?
BR1207 S	4536	BMP	Private	6/30/2023	BIORETENTION FILTER-LVL 1 (w/underdrain)	0.03	0	0	0.03	0.03	FY24	7034 Roxann Rd	Alexandria, VA 22315	YES	38.76425557	-77.13329451	PL27	020700100306 Dogue Creek	VAN-A14R_ZZZ27A00	No	Yes
BR1208 S	4538	BMP	Private	6/30/2023	MICRO-BIORETENTION-LVL 1 (raingarden)	0	0	0.02	0.02	0.02	FY24	2749 Viking Dr	Herndon, VA 20171	YES	38.92020556	-77.37827716	PL18	020700080902 Horsepen Run	VAN-A09R_ZZZ18A00	No	Yes
BR1209 S	4540	BMP	Private	6/30/2023	BIORETENTION FILTER-LVL 1 (w/underdrain)	0.03	0	0	0.03	0.03	FY24	3601 Kirkwood Dr	Fairfax, VA 22031	YES	38.84956176	-77.25809593	PL30	020700100402 Accotink Creek	VAN-A15R_CRK01A02	No	Yes
		BMP	Private	6/30/2023	BIORETENTION FILTER-LVL 1 (w/underdrain)	0.04	0	0	0.03	0.03	FY24	3601 Kirkwood Dr	Fairfax, VA 22031	YES	38.84975552	-77.25816045	PL30	020700100402 Accotink Creek	VAN-A15R_CRK01A02	No	Yes
		SWM	Private	6/30/2023		0.033	0	0	0.033	0.033	FY24	12504 Northern Valley Ct	Herndon, VA 20171	NO	38.90339177	-77.37843064	PL22	020700081004 Difficult Run	VAN-A11R_LID02A02	No	Yes
		BMP	Private	6/30/2023	BIORETENTION FILTER-LVL 1 (w/underdrain)	0.06	0	0	0.06	0.06	FY24	9002 Captains Row	Alexandria, VA 22308	NO	38.71328631	-77.0715192	PL28	020700100307 Little Hunting Creek-Potomac River	VAN-A14E_LIF01A00	Yes	Yes
		BMP	Private	6/30/2023	BIORETENTION FILTER-LVL 1 (w/underdrain)	0.02	0	0	0.02	0.02	FY24	1813 Prelude Dr	Vienna, VA 22182	YES	38.91771356 38.92642077	-77.27811825 -77.17452267	PL22 PL24	020700081004 Difficult Run 020700100103 Pimmit Run-Potomac River	VAN-A11R_ZZZ22A00 VAN-A12R_PIM02B06	No V	Yes
		SWM	Private Private	6/30/2023	BIORETENTION FILTER-LVL 1 (w/underdrain) BIORETENTION FILTER-LVL 1 (w/underdrain)	0.0143	0	0	0.0143	0.03	FY24	1603 Wrightson Dr 2937 Irvington Rd	McLean, VA 22101 Falls Church, VA 22042	YES	38.87149199	-77.19615371	PL26	020700100302 Cameron Run	VAN-A12R_PIW02B06 VAN-A13R_ZZZZ26A00	No	Vos
		BMP	Private	6/30/2023	BIORETENTION FILTER-LVL (Wunderdrain)	0.34	0	0.34	0.68	0.68	FY24	9751 Ox Rd	Lorton, VA 22079	YES	38.68205892	-77.25235402	PL48	020700100803 Belmont Bay-Occoquan River	VAN-A25R_WLB01A02	Ves	Yes
		BMP	Private	6/30/2023	BIORETENTION FILTER-LVL 2 (Wunderdrain)	0.16	0	0.15	0.31	0.31	FY24	9751 Ox Rd	Lorton, VA 22079	YES	38.68125619	-77.25197982	PL48	020700100803 Belmont Bay-Occoquan River	VAN-A25R_WLB01A02	Yes	Yes
		BMP	Private	6/30/2023	BIORETENTION FILTER-LVL 2 (wunderdrain)	0.28	0	0.25	0.53	0.53	FY24	9751 Ox Rd	Lorton, VA 22079	YES	38.67665257	-77.24871476	PL48	020700100803 Belmont Bay-Occoquan River	VAN-A25R_ZZZ48A00	No	Yes
		BMP	Private	6/30/2023	BIORETENTION FILTER-LVL 2 (w/underdrain)	0.62	0	0.54	1.16	1.16	FY24	9751 Ox Rd	Lorton, VA 22079	YES	38.67661339	-77.24917455	PL48	020700100803 Belmont Bay-Occoquan River	VAN-A25R_ZZZ48A00	No	Yes
		BMP	Private	6/30/2023	MICRO-BIORETENTION-LVL 1 (raingarden)	0.04	0	0	0.04	0.04	FY24	6327 Halsey Rd	McLean, VA 22101	YES	38.91675457	-77.15702771	PL24	020700100103 Pimmit Run-Potomac River	VAN-A12R_LIO01A10	Yes	Yes
BR1222 S	4559	BMP	Private	6/30/2023	BIORETENTION FILTER-LVL 1 (w/underdrain)	0.09	0	0.08	0.15	0.15	FY24	5093 Hazel Ferguson Dr	Fairfax, VA 22030	YES	38.8402534	-77.38119773	PL46	020700100705 Lower Bull Run	VAN-A23R_ZZZ46A00	No	Yes
BR1223 S	4559	BMP	Private	6/30/2023	BIORETENTION FILTER-LVL 1 (w/underdrain)	0.09	0	0.08	0.02	0.02	FY24	5093 Hazel Ferguson Dr	Fairfax, VA 22030	YES	38.84046114	-77.38127186	PL46	020700100705 Lower Bull Run	VAN-A23R_ZZZ46A00	No	Yes
BR1224 S	4561	BMP	Private	6/30/2023	BIORETENTION BASIN-LVL 2 (no soil infil)	0.0471	0	0.0161	0.0631	0.0631	FY24	1841 Lusby Pl	Falls Church, VA 22043	YES	38.91581634	-77.20796498	PL23	020700081005 Nichols Run-Potomac River	VAN-A11R_ZZZ23A00	No	Yes
BR1225 S	4562	BMP	Private	6/30/2023	BIORETENTION BASIN-LVL 2 (no soil infil)	0.12	0	0.02	0.142	0.14	FY24	1120 Guilford Ct	McLean, VA 22101	YES	38.94484849	-77.17394436	PL23	020700081005 Nichols Run-Potomac River	VAN-A11R_DEA01A04	Yes	Yes
BR1226 S	4563	BMP	Private	6/30/2023	BIORETENTION FILTER-LVL 1 (w/underdrain)	0.02	0	0	0.02	0.02	FY24	1936 Byrd Rd	Vienna, VA 22182	YES	38.91105643	-77.23310519	PL22	020700081004 Difficult Run	VAN-A11R_WOT02A14	No	Yes
BR1227 S	4564	BMP	Private	6/30/2023	BIORETENTION BASIN-LVL 2 (no soil infil)	0.04	0	0.02	0.054	0.054	FY24	6813 Dean Dr	McLean, VA 22101	YES	38.9184608	-77.18050203	PL24	020700100103 Pimmit Run-Potomac River	VAN-A12R_PIM02B06	Yes	Yes
BR1228 S	4566	BMP	Private	6/30/2023	BIORETENTION BASIN-LVL 2 (no soil infil)	0.06	0	0.06	0.12	0.12	FY24	1914 Kirby Rd	McLean, VA 22101	YES	38.91296404	-77.16635236	PL24	020700100103 Pimmit Run-Potomac River	VAN-A12R_ZZZ24A00	No	Yes
DP0758 S	4395	SWM	Private	1/26/2023		3.33	7.12	31.05	41.5	0	FY24	38.829232, -77.499938	CENTREVILLE, VA 20120	YES	38.82882768	-77.50044263	PL44	020700100703 Middle Bull Run	VAN-A21R_ZZZ44A00	No	Yes
DP0759 S	4395	SWM	Private	1/26/2023		1.77	0	15.20	16.97	0	FY24	38.834034, -77.499707	CENTREVILLE, VA 20120	YES	38.83384467	-77.49970167	PL44	020700100703 Middle Bull Run	VAN-A21R_ZZZ44A00	No	Yes
DP0760 S	0177	BMP	Private	6/30/2023		1.30	0.16	0	1.46	1.46	FY24	next to 14004A WILLARD RD STE 1	Chantilly, VA 20151	NO	38.88650205	-77.43094535	PL45	020700100704 Cub Run	VAN-A22R_FLL02A14	Yes	Yes
GR0034 S	4245	BMP	Private	6/30/2023		0.008	0.082	0	0.09	0.09	12/27/2022	14725 Lee Rd	Chantilly, VA 20151	YES	38.87672207	-77.452905	PL45	020700100704 Cub Run	VAN-A22R_FLL01A04	Yes	Yes
GR0036 S	4556	BMP	Private	6/30/2023		0.08	0	0	0.08	0.08	FY24	9751 Ox Rd	Lorton, VA 22079	YES	38.68114131	-77.25284078	PL48	020700100803 Belmont Bay-Occoquan River	VAN-A25E_OCC05A02	Yes	Yes
MB0363 S	4323	BMP	Private	10/17/2022	PROPRIETARY FILTER-LVL 1	0.66	0	0	0.66	0.66	3/13/2023	1808 Michael Faraday Ct	Reston, VA 20190	YES	38.95012427	-77.33273599	PL22	020700081004 Difficult Run	VAN-A11R_COV02A02	Yes	Yes
MB0364 S		BMP	Private	10/21/2022	PROPRIETARY FILTER-LVL 1	1.66	2.09	0.44	4.19	4.19	5/31/2023	5855 TRINITY PKWY	CENTREVILLE, VA 20120	YES	38.84158373	-77.43714869	PL45	020700100704 Cub Run	VAN-A22R_ZZZ45A00	No	Yes
		BMP	Private	10/21/2022	PROPRIETARY FILTER-LVL 1	1.82	0.05	0.38	2.25	2.25	5/31/2023	5855 TRINITY PKWY	CENTREVILLE, VA 20120	YES	38.8415023	-77.4371057	PL45	020700100704 Cub Run	VAN-A22R_ZZZ45A00	No	Yes
		BMP	Private	10/21/2022	PROPRIETARY FILTER-LVL 1	0.55	0	0.19	0.55	0.75	5/31/2023	5855 TRINITY PKWY	CENTREVILLE, VA 20120	YES	38.84102673	-77.43583966	PL45	020700100704 Cub Run	VAN-A22R_ZZZ45A00	No	Yes
		BMP	Private	2/6/2023	PROPRIETARY FILTER-LVL 2	1.17	0	0	4.79	4.79	FY24	6565 ARLINGTON BOULEVARD	FALLS CHURCH, VA 22042	YES	38.86948353	-77.16989267	PL48	020700100302 Cameron Run	VAN-A13R_ZZZ26A00	No	Yes
		BMP	Private	12/2/2022	PROPRIETARY FILTER-LVL 2	4.17	0	2.58	6.75	6.75	6/5/2023	ROCK CREEK TERRACE	ANNANDALE, VA 22003	YES	38.82971895	-77.20185799	PL30	020700100402 Accotink Creek	VAN-A15R_ZZZ30A00	No No	Yes
		BMP	Private	1/25/2023	PROPRIETARY FILTER-LVL 1	0.57	0	0	0.57	0.57	FY24	11923 Lee Highway	Fairfax, VA 22030	YES	38.8475351 38.84752868	-77.35903466 -77.35906676	PL23 PL46	020700100705 Lower Bull Run 020700100705 Lower Bull Run	VAN-A23R_ZZZ46A00	No	Yes
		BMP	Private Private	1/25/2023	PROPRIETARY FILTER-LVL 1 PROPRIETARY FILTER-LVL 1	0.41	0	0.09	0.5	0.5	FY24 FY24	11923 Lee Highway 11923 LEE HIGHWAY	Fairfax, VA 22030 FAIRFAX, VA 22030	YES	38.84768298	-77.35908676	PL46	020700100705 Lower Bull Run 020700100705 Lower Bull Run	VAN-A23R_ZZZ46A00 VAN-A23R_ZZZ46A00	No	Voc
		BMP	Private	1/25/2023	PROPRIETARY FILTER-LVL 1	0.41	0	0.09	0.5	0.5	FY24	11923 LEE HIGHWAY	FAIRFAX, VA 22030	YES	38.84770468	-77.35904019	PL46	020700100705 Lower Bull Run	VAN-A23R_ZZZ46A00	No	Yes
		BMP	Private	1/27/2023	PROPRIETARY FILTER-LVL 2	0.78	0	0.01	0.79	0.79	FY24	11501 SUNRISE VALLEY DRIVE	RESTON, VA 20191 1505	YES	38.94488278	-77.34483812	PL22	020700081004 Difficult Run	VAN-A11R_ZZZ22A00	No	Yes
		BMP	Private	2/1/2023	PROPRIETARY FILTER-LVL 1	1.61	0	1.98	3.59	3.59	FY24	to the left of 12784 CRUZ CT	FAIRFAX, VA 22030	YES	38.83980423	-77.38843986	PL46	020700100705 Lower Bull Run	VAN-A23R WIO01A14	No	Yes
		SWM	Private	2/1/2023		1.75	0	3.12	4.87	0	FY24	to the left of 12784 CRUZ CT	FAIRFAX, VA 22030	YES	38.83991648	-77.38875375	PL46	020700100705 Lower Bull Run	VAN-A23R_WIO01A14	No	Yes
		BMP	Private	2/1/2023	PROPRIETARY FILTER-LVL 1	1.75	0	3.12	4.87	4.87	FY24	to the left of 12784 CRUZ CT	FAIRFAX, VA 22030	YES	38.84003991	-77.38888404	PL46	020700100705 Lower Bull Run	VAN-A23R_WIO01A14	No	Yes
		BMP	Private	6/30/2023	PROPRIETARY FILTER-LVL 1	0.65	0	0.38	1.03	1.03	FY24	12700 Sunrise Valley Dr	Reston, VA 20191	YES	38.94916196	-77.38639924	PL21	020700080905 Sugarland Run	VAN-A10R_ZZZ21A00	No	Yes
MB0390 S	4513	BMP	Private	6/30/2023	PROPRIETARY FILTER-LVL 1	1.27	0.05	1.04	2.36	2.36	FY24	south of 4595 BURKE STATION RD	Fairfax, VA 22032	YES	38.82548884	-77.28709423	PL29	020700100401 Pohick Creek	VAN-A16R_RAB01A12	No	Yes
MB0391 S	4513	BMP	Private	6/30/2023	PROPRIETARY FILTER-LVL 1	1.27	0.05	1.85	3.17	3.17	FY24	south of 4595 BURKE STATION RD	Fairfax, VA 22032	YES	38.82504041	-77.28675839	PL29	020700100401 Pohick Creek	VAN-A16R_RAB01A12	No	Yes
MB0638 S	4549	BMP	Private	6/30/2023	PROPRIETARY FILTER-LVL 1	0.23	0	0.04	0.27	0.27	FY24	next to 4730 EARL FLANAGAN WAY	Alexandria, VA 22309	YES	38.72832086	-77.11421584	PL27	020700100306 Dogue Creek	VAN-A14R_ZZZ27A00	No	Yes
MB0639 S	4556	BMP	Private	6/30/2023	PROPRIETARY FILTER-LVL 1	0.36	0	0.08	0.56	0.44	FY24	9751 Ox Rd	Lorton, VA 22079	YES	38.68028259	-77.25167374	PL48	020700100803 Belmont Bay-Occoquan River	VAN-A25R_WLB01A02	Yes	Yes
MB0640 S	4556	BMP	Private	6/30/2023	PROPRIETARY FILTER-LVL 1	0.50	0	0.12	0.63	0.62	FY24	9751 Ox Rd	Lorton, VA 22079	YES	38.6797996	-77.25182011	PL48	020700100803 Belmont Bay-Occoquan River	VAN-A25R_WLB01A02	Yes	Yes
MB0641 S	4560	BMP	Private	6/30/2023	PROPRIETARY FILTER-LVL 1	0.04	0	0	0.04	0.04	FY24	7245 FULLERTON RD	SPRINGFIELD, VA 22150	YES	38.7426741	-77.192389	PL30	020700100402 Accotink Creek	VAN-A15R_FLR01A02	No	Yes
MB0642 S	4560	BMP	Private	6/30/2023	PROPRIETARY FILTER-LVL 1	0.1	0	0	0.10	0.1	FY24	7245 FULLERTON RD	SPRINGFIELD, VA 22150	YES	38.74191095	-77.19147341	PL30	020700100402 Accotink Creek	VAN-A15R_ACO01A00	Yes	Yes
		BMP	Private	6/30/2023		0.50	0	0.27	0.77	0.77	FY24	8328 Georgetown Pike	McLean, VA 22102	YES	38.97526396	-77.23821813	PL22	020700081004 Difficult Run	VAN-A11R_DIF01A00	Yes	Yes
		BMP	Public	6/30/2023	PERMEABLE PAVEMENT-LVL 1 (Practice 7)	1.03	0	0	1.03	1.03	FY24	6701 Fort Hunt Dr.	Alexandria, VA 22307	NO	38.77273308	-77.0613668	PL28	020700100307 Little Hunting Creek-Potomac River	VAN-A14R_ZZZ28A00	No	Yes
		BMP	Public	10/21/2022	PERMEABLE PAVEMENT-LVL 1 (Practice 7)	0.03	0	0	0.03	0.03	FY24	4015 FIELDING ST	ALEXANDRIA, VA 22309	YES	38.74266863	-77.09971274	PL27	020700100306 Dogue Creek	VAN-A14R_ZZZ27A00	No	Yes
		BMP	Private	12/8/2022	PERMEABLE PAVEMENT-LVL 1 (Practice 7)	0.56	0	0	0.57	0.57	FY24	11923 LEE HIGHWAY	FAIRFAX, VA 22030	YES	38.84773732	-77.35931265	PL46	020700100705 Lower Bull Run	VAN-A23R_ZZZ46A00	No	Yes
		SWM	Private	2/6/2023	INFILTRATION PRACTICE-LVL 1 (Practice 8)	0.04	0.22	0	0.35	0.35	FY24	13212 A WOODLAND PARK ROAD	HERNDON, VA 20171	YES	38.95423701	-77.40388291	PL18	020700080902 Horsepen Run	VAN-A09R_ZZZ18A00	No	Yes
		BMP	Private	6/30/2023	PERMEABLE PAVEMENT-LVL 1 (Practice 7)	0.31	0	0	0.18	0.31	FY24	9751 Ox Rd	Lorton, VA 22079	YES	38.68145886	-77.25281782	PL48	020700100803 Belmont Bay-Occoquan River	VAN-A25E_OCC05A02	Yes	Yes
		BMP	Private	6/30/2023	PERMEABLE PAVEMENT-LVL 1 (Practice 7)	0.15	0	0	0.15	0.15	FY24	9751 Ox Rd	Lorton, VA 22079	YES	38.68158712	-77.25254965	PL48	020700100803 Belmont Bay-Occoquan River	VAN-A25E_OCC05A02	Yes	Yes
		BMP	Private	6/30/2023	PERMEABLE PAVEMENT-LVL 1 (Practice 7)	0.29	0	0	0.37	0.29	FY24	9751 Ox Rd	Lorton, VA 22079	YES	38.68150658	-77.25211307	PL48	020700100803 Belmont Bay-Occoquan River	VAN-A25E_OCC05A02	Yes	Yes
		BMP	Private	6/30/2023	PERMEABLE PAVEMENT LVL 1 (Practice 7)	0.16	0	0	0.16	0.16	FY24	9751 Ox Rd	Lorton, VA 22079	YES	38.68135939	-77.25239086 -77.25180977	PL48	020700100803 Belmont Bay-Occoquan River	VAN-A25E_OCC05A02	Ves	Voc
		BMP	Private	6/30/2023	PERMEABLE PAVEMENT LVL 1 (Practice 7)	0.19	0	0	0.12	0.19	FY24	9751 Ox Rd	Lorton, VA 22079	YES	38.68140709 38.67672997	-77.25180977 -77.24880573	PL48 PL48	020700100803 Belmont Bay-Occoquan River 020700100803 Belmont Bay-Occoquan River	VAN-A25R_WLB01A02 VAN-A25R ZZZ48A00	No.	Ves
		BMP	Private Private	6/30/2023	PERMEABLE PAVEMENT-LVL 1 (Practice 7) PERMEABLE PAVEMENT-LVL 1 (Practice 7)	0.34	0	0	0.34	0.34	FY24 FY24	9751 Ox Rd 9751 Ox Rd	Lorton, VA 22079 Lorton, VA 22079	YES	38.67672997	-77.24880573 -77.24959772	PL48 PL48	020700100803 Belmont Bay-Occoquan River 020700100803 Belmont Bay-Occoquan River	VAN-A25R_ZZZ48A00 VAN-A25R_ZZZ48A00	No	Yes
		BMP	Private Private	6/30/2023	PERMEABLE PAVEMENT-LVL 1 (Practice 7) PERMEABLE PAVEMENT-LVL 1 (Practice 7)	0.45	0	0	0.45	0.45	FY24 FY24	9751 Ox Rd 9751 Ox Rd	Lorton, VA 22079 Lorton, VA 22079	YES	38.67560072	-77.24959772 -77.2498318	PL48	020700100803 Belmont Bay-Occoquan River 020700100803 Belmont Bay-Occoquan River	VAN-A25R_ZZZ48A00 VAN-A25R_ZZZ48A00	No	Yes
		SWM	Private	1/26/2023		0.18	0	0.01	0.18	0.18	FY24	6618 RICHMOND HIGHWAY	ALEXANDRIA, VA 22306	NO NO	38.7743602	-77.2498318 -77.08132275	PL48 PL26	020700100302 Cameron Run	VAN-A13R_ZZZ26A00	No	Yes
		BMP	Private	12/8/2022	SURFACE ORGANIC MEDIA FILTER-LVL 2	0.05	0	0.01	0.12	0.12	FY24	700 A BENNETT STREET	HERNDON, VA 20170	YES	38.9884956	-77.37363231	PL21	020700080905 Sugarland Run	VAN-A10R_SUG02A02	Yes	Yes
		SWM	Private	11/15/2022	PERMEABLE PAVEMENT-LVL 1 (Practice 7)	0.3	0	0	0.3	0.3	FY24	2223 WOODLAND GAP TERRACE	OAK HILL, VA 20171	YES	38.95295078	-77.39199942	PL18	020700080902 Horsepen Run	VAN-A09R_FRY01A18	Yes	Yes
		BMP	Private	7/1/2022	PROPRIETARY FILTER-LVL 1	0.25	0	0	0.25	0.25	FY24	8336 Carrleigh Parkway	Springfield, VA 22152	YES	38.78256397	-77.23117822	PL30	020700100402 Accotink Creek	VAN-A15R_ZZZ30A00	No	Yes
		BMP	Private	2/17/2023	PROPRIETARY FILTER-LVL 1	0.25	0	0	0.25	0.25	FY24	9000 Belvoir Woods PKWY	Fort Belvoir, VA 22060	YES	38.71239443	-77.19029961	PL30	020700100402 Accotink Creek	VAN-A15R_ZZZ30A00	No	Yes
		BMP	Private	2/17/2023	PROPRIETARY FILTER-LVL 1	0.31	0	0	0.31	0.31	FY24	9000 Belvoir, VA 22060	Fort Belvoir, VA 22060	YES	38.71234569	-77.19015492	PL30	020700100402 Accotink Creek	VAN-A15R_ZZZ30A00	No	Yes
		BMP	Private	10/12/2022	PROPRIETARY FILTER-LVL 1	0.14	0	0	0.14	0.14	4/21/2023	8610 Leesbug Pike	Vienna, VA 22182	YES	38.93232471	-77.24197007	PL22	020700081004 Difficult Run	VAN-A11R_ROE01A08	No	Yes
			Į.									1	1								

36

					Impervious Acres	Pervious Acres														Facility Discharges to
Facility ID Site ID	Function	Maintained By	Date Installed	BMP Name	Treated (ac)	Treated (ac)	Managed Turf (ac)	Drainage Area (ac)	Area Treated (ac)	Inspection Date/Year	Facility Address	Facility City/State/Zip	PMA	Latitude	Longitude	HUC6	HUC12 Receiving Water Name	Receiving Water ID	Receiving Water Impaired	Fairfax County's MS4?
TF0626 FCPS0115	BMP	Public	6/30/2023	PROPRIETARY FILTER-LVL 1	0.38	0.00	0.06	0.44	0.44	FY24	6701 Fort Hunt Rd.	Alexandria, VA 22307	NO NO	38.77256351 38.77222859	-77.06164254 -77.06115326	PL28 PL28	020700100307 Little Hunting Creek-Potomac River 020700100307 Little Hunting Creek-Potomac River	VAN-A14R_ZZZ28A00 VAN-A14R_ZZZ28A00	No	Yes
TF0627 FCPS0115 TF0628 S4392	BMP BMP	Public Private	6/30/2023	PROPRIETARY FILTER-LVL 1 INFILTRATION PRACTICE-LVL 1 (Practice 8)	0.19	0.00	0.04	0.305	0.305	FY24 FY24	6701 Fort Hunt Rd. 1676 INTERNATIONAL DRIVE	Alexandria, VA 22307 MCLEAN, VA 22102	YES	38.77222859	-77.06115326	PL28	020700081005 Nichols Run-Potomac River	VAN-A14R_ZZZ28A00 VAN-A11R_ZZZ23A00	No.	Yes
TF0629 S4392	BMP	Private	1/26/2023	INFILTRATION PRACTICE-LVL 1 (Practice 8)	0.47	0	0.04	0.51	0.51	FY24	1676 INTERNATIONAL DRIVE	MCLEAN, VA 22102	YES	38.92442364	-77.229733	PL23	020700081005 Nichols Run-Potomac River	VAN-A11R_ZZZ23A00	No	Yes
TF0630 S4399	BMP	Private	1/26/2023	INFILTRATION PRACTICE-LVL 1 (Practice 8)	0.05	0	0	0.05	0.05	FY24	6618 RICHMOND HIGHWAY	ALEXANDRIA, VA 22306	NO	38.7742133	-77.08135638	PL26	020700100302 Cameron Run	VAN-A13R_ZZZ26A00	No	Yes
TR1884 S4302	BMP	Private	6/30/2023	INFILTRATION PRACTICE-LVL 1 (Practice 8)	0.03	0	0.09	0.12	0.12	FY24	6856 Grande Lane	Falls Church, VA 22043	YES	38.90287155	-77.18225948	PL24	020700100103 Pimmit Run-Potomac River	VAN-A12R_ZZZ24A00	No	Yes
TR1885 S4304	BMP	Private	10/11/2022	INFILTRATION PRACTICE-LVL 2 (Practice 8)	0.11	0	0.22	0.33	0.33	3/31/2023	733 Springvale Road	Great Falls, VA, 22066	YES	39.00505847	-77.31078711	PL23	020700081005 Nichols Run-Potomac River	VAN-A11R_ZZZ23A00	No	Yes
TR1886 S4306	BMP	Private	10/12/2022	INFILTRATION PRACTICE-LVL 1 (Practice 8)	0.11	0	0.26	0.27	0.27	2/14/2023	7020 Capitol View Dr	McLean, VA 22101	YES	38.94522907	-77.1884858	PL23	020700081005 Nichols Run-Potomac River	VAN-A11R_DEA01A04	Yes	Yes
TR1887 S4308	BMP	Private	10/12/2022	INFILTRATION PRACTICE-LVL 1 (Practice 8)	0.0346	0	0.0041	0.0387	0.0387	6/5/2023	5819 Arnet Street	Falls Church, VA 22041	YES	38.84274979	-77.13133912	PL26	020700100302 Cameron Run	VAN-A13R_ZZZ26A00	No	Yes
TR1888 S4310	SWM	Private	6/30/2023	INFILTRATION PRACTICE-LVL 1 (Practice 8)	0	0.3147	0	0.3147	0	FY24	12538 White Dr	Fairfax, VA 22030	YES	38.82047027	-77.37927654	PL46	020700100705 Lower Bull Run	VAN-A23R_ZZZ46A00	No	Yes
TR1889 S4311	BMP	Private	10/3/2022	INFILTRATION PRACTICE-LVL 2 (Practice 8)	0.06	0	0.25	0.31	0.31	4/21/2023	608 Walker Rd.	Great Falls, VA 22066	YES	39.00822972	-77.29458694	PL23	020700081005 Nichols Run-Potomac River	VAN-A11R_ZZZ23A00	No	Yes
TR1890 S4312	BMP	Private	6/30/2023	SMALL INFILTLVL 1 (2,500-20,000 sf DA)	0.1	0	0.22	0.32	0.32	FY24	9602 Atwood Rd	Vienna, VA 22182	YES	38.9535561	-77.27679244	PL22	020700081004 Difficult Run	VAN-A11R_WOT01A02	Yes	Yes
TR1891 S4316	BMP	Private	6/30/2023	INFILTRATION PRACTICE-LVL 1 (Practice 8)	0.04	0	0.02	0.06	0.06	FY24	6716 Old Chesterbrook Rd	McLean, VA 22101	YES	38.92596756	-77.1776832	PL24	020700100103 Pimmit Run-Potomac River	VAN-A12R_ZZZ24A00	No	Yes
TR1903 S4230	BMP	Private	7/1/2022	SMALL INFILTLVL 2 (2,500-20,000 sf DA)	0.1	0	0.02	0.12	0.12	FY24	8279 Alvord St	McLean, VA 22102	YES	38.94747086 38.84054556	-77.23010667 -77.12982522	PL23 PL26	020700081005 Nichols Run-Potomac River 020700100302 Cameron Run	VAN-A11R_ZZZ23A00 VAN-A13R ZZZ26A00	No No	Yes
TR1904 S4232 TR1908 S0475	BMP BMP	Private Private	2/17/2023 6/30/2023	INFILTRATION PRACTICE-LVL 2 (Practice 8)	0.05	0	0.21	0.25	0.05	FY24 FY24	5731 Magnolia Ln 1580 Beulah Rd	Falls Church, VA 22041 Vienna, VA 22182	YES	38.94347808	-77.28451381	PL20	020700081004 Difficult Run	VAN-A11R_DIF02B06	Ves	Yes
TR1914 S4261	BMP	Private	6/30/2023	MICRO-INFILT -LVL 1 (250-2,500 sf DA)	0.064	0.006	0.11	0.18	0.18	FY24	1819 Opalocka Dr	McLean, VA 22101	YES	38.91685414	-77.18120021	PL24	020700100103 Pimmit Run-Potomac River	VAN-A12R PIM02B06	Yes	Yes
TR1918 S4300	BMP	Private	10/11/2022	BIORETENTION FILTER-LVL 1 (w/underdrain)	0.14	0	0.03	0.17	0.17	2/14/2023	6812 Wemberly Way	Mclean, VA 22101	YES	38.95946461	-77.1806388	PL23	020700081005 Nichols Run-Potomac River	VAN-A11R_DEA01A04	Yes	Yes
TR1935 S4318	BMP	Private	10/13/2022	INFILTRATION PRACTICE-LVL 1 (Practice 8)	0.04	0	0.06	0.1	0.1	2/21/2023	1820 Deer Drive	McLean, VA 22101	YES	38.91646418	-77.18364655	PL24	020700100103 Pimmit Run-Potomac River	VAN-A12R_PIM02B06	Yes	Yes
TR1936 S4319	BMP	Private	10/13/2022	INFILTRATION PRACTICE-LVL 2 (Practice 8)	0.28	0	0.15	0.43	0.43	4/17/2023	516 Haven Lane	Great Falls, VA 22066	YES	39.01280137	-77.30135596	PL23	020700081005 Nichols Run-Potomac River	VAN-A11R_ZZZ23A00	No	Yes
TR1937 S4320	BMP	Private	10/13/2022	INFILTRATION PRACTICE-LVL 2 (Practice 8)	0.03	0	0	0.03	0.03	2/21/2023	6507 Machodoc Ct	Great Falls, VA 22043	YES	38.90596591	-77.16715833	PL24	020700100103 Pimmit Run-Potomac River	VAN-A12R_ZZZ24A00	No	Yes
TR1938 S4321	ВМР	Private	10/13/2022	INFILTRATION PRACTICE-LVL 1 (Practice 8)	0.09	0	0.15	0.24	0.24	3/8/2023	2403 Carey Ln	Vienna, VA 22181	YES	38.89983133	-77.28427711	PL22	020700081004 Difficult Run	VAN-A11R_ZZZ22A00	No	Yes
TR1939 S4322	BMP	Private	5/4/2023	INFILTRATION PRACTICE-LVL 2 (Practice 8)	0.034	0	0	0.03	0.034	FY24	9629 Podium Dr	Vienna, VA 27428	YES	38.91630911	-77.28067768	PL22	020700081004 Difficult Run	VAN-A11R_PIY01A08	No	Yes
TR1940 S4328	BMP	Private	10/18/2022	INFILTRATION PRACTICE-LVL 2 (Practice 8)	0.0344	0	0.0069	0.0413	0.0413	2/21/2023	6519 Beverly Ave	Mclean, VA 22101	YES	38.91836829	-77.16772489	PL24	020700100103 Pimmit Run-Potomac River	VAN-A12R_PIM02B06	Yes	Yes
TR1941 S4329	BMP	Private		INFILTRATION PRACTICE-LVL 2 (Practice 8)	0.0293	0	0.0124	0.0417	0.0417	6/2/2023	6729 Crest Place	Falls Church, VA 22046	YES	38.89473776	-77.17714782	PL26	020700100302 Cameron Run	VAN-A13R_TRI01A00	Yes	Yes
TR1942 S4330	BMP	Private		INFILTRATION PRACTICE-LVL 1 (Practice 8)	0.06	0	0.04	0.1	0.1	2/13/2023	1555 Westmoreland St	Mclean, VA 22101	YES	38.92868194	-77.18385553	PL24	020700100103 Pimmit Run-Potomac River	VAN-A12R_ZZZ24A00	No	Yes
TR1943 S4332	BMP	Private	10/20/2022	INFILTRATION PRACTICE-LVL 1 (Practice 8)	0.03	0	0.16	0.19	0.19	6/2/2023	9932 Clearfield Ave	Vienna, VA 22181	YES	38.89347857	-77.28996679	PL22	020700081004 Difficult Run	VAN-A11R_ZZZ22A00	No	Yes
TR1944 S4337 TR1945 S4340	BMP SWM	Private Private	10/21/2022	INFILTRATION PRACTICE-LVL 1 (Practice 8) INFILTRATION PRACTICE-LVL 1 (Practice 8)	0.05	0.65	0	0.05	0.05	6/14/2023	7704 GLENISTER DRIVE 2830 WOODLAWN AVE	SPRINGFIELD, VA 22152 FALLS CHURCH, VA 22042-	YES	38.77535315 38.87580622	-77.21076068 -77.18658011	PL30 PL26	020700100402 Accotink Creek 020700100302 Cameron Run	VAN-A15R_ACO01B10 VAN-A13R_TRI01A00	Yes	Yes
TR1946 S4341	BMP	Private	10/25/2022	INFILTRATION PRACTICE-LVL 1 (Practice 8)	0.03	0.03	0.08	0.11	0.11	3/13/2023	2630 DEPAUL DRIVE	2011 VIENNA, VA 22180-7054	YES	38.88175336	-77.24269156	PL30	020700100402 Accotink Creek	VAN-A15R LOB01A02	No.	Yes
TR1947 S4342	BMP	Private	10/25/2022	INFILTRATION PRACTICE-LVL 1 (Practice 8)	0.08	0	0.09	0.17	0.17	3/13/2023	8601 ACORN CIR	VIENNA, VA 22180-7007	YES	38.88428009	-77.24239191	PL30	020700100402 Accotink Creek	VAN-A15R_LOB01A02	No	Yes
TR1948 S4343	BMP	Private	10/25/2022	INFILTRATION PRACTICE-LVL 1 (Practice 8)	0.03	0	0.06	0.09	0.09	3/13/2023	2040 ARCH DR	FALLS CHURCH, VA 22043	YES	38.90798145	-77.19980673	PL24	020700100103 Pimmit Run-Potomac River	VAN-A12R_ZZZ24A00	No	Yes
TR1949 S4346	BMP	Private	11/1/2022	EXTENDED DET. POND-LVL 1 (Practice 15)	0.03	0	0.05	0.08	0.08	2/21/2023	1930 HILLSIDE DR	FALLS CHURCH, VA 22043	YES	38.91137982	-77.19653074	PL24	020700100103 Pimmit Run-Potomac River	VAN-A12R_PIM02B06	Yes	Yes
TR1950 S4348	BMP	Private	11/1/2022	INFILTRATION PRACTICE-LVL 2 (Practice 8)	0.0344	0	0.0127	0.0471	0.0471	2/21/2023	1928 PIMMIT DR	FALLS CHURCH, VA 22043	YES	38.91161646	-77.19393736	PL24	020700100103 Pimmit Run-Potomac River	VAN-A12R_PIM02B06	Yes	Yes
TR1951 S4350	BMP	Private	11/1/2022	INFILTRATION PRACTICE-LVL 1 (Practice 8)	1.01	0	0.75	4.22	1.76	6/5/2023	8391 EDWARD CARR CT	SPINGFIELD, VA 22153	YES	38.7459666	-77.23379905	PL29	020700100401 Pohick Creek	VAN-A16R_MID01A16	Yes	Yes
TR1952 S4351	BMP	Private	11/1/2022	INFILTRATION PRACTICE-LVL 1 (Practice 8)	0.11	0	0.31	0.42	0.42	3/1/2023	left of 3855 Ganell PI	Fairfax, VA 22033	YES	38.86748509	-77.35106629	PL22	020700081004 Difficult Run	VAN-A11R_ZZZ22A00	No	Yes
TR1953 S4351	BMP	Private	11/1/2022	INFILTRATION PRACTICE-LVL 2 (Practice 8)	0.1	0	0.74	0.84	0.84	3/1/2023	right of 3854 Ganell PI	Fairfax, VA 22033	YES	38.86777772	-77.35167441	PL22	020700081004 Difficult Run	VAN-A11R_ZZZ22A00	No	Yes
TR1954 S4351	BMP	Private	11/1/2022	INFILTRATION PRACTICE-LVL 2 (Practice 8)	0.23	0	1.29	1.52	1.52	3/1/2023	behind 3868 Ganell PI	Fairfax, VA 22033	YES	38.86795495	-77.35232274	PL22	020700081004 Difficult Run	VAN-A11R_ZZZ22A00	No	Yes
TR1955 S4356	BMP	Private	11/4/2022	INFILTRATION PRACTICE-LVL 2 (Practice 8)	0.09	0	0.31	0.4	0.4	5/25/2023	2727 PIONEER LANE	FALLS CHURCH, VA 22043 FALLS CHURCH, VA 22043-	YES	38.88041067	-77.21753393	PL26	020700100302 Cameron Run	VAN-A13R_HOR01B00	Yes	Yes
TR1956 S4356	BMP	Private	11/4/2022	INFILTRATION PRACTICE-LVL 2 (Practice 8)	0.11	0	0.19	0.3	0.3	5/25/2023	2725 PIONEER LN	3402 FALLS CHURCH, VA 22043-	YES	38.88066966	-77.21774451	PL26	020700100302 Cameron Run	VAN-A13R_HOR01B00	Yes	Yes
TR1957 S4356 TR1958 S4357	BMP BMP	Private	11/9/2022	INFILTRATION PRACTICE-LVL 2 (Practice 8) INFILTRATION PRACTICE-LVL 2 (Practice 8)	0.11	0	0.28	0.39	0.39	5/25/2023 6/14/2023	2712 WESTFORD CT 6309 GROVEDALE DR	3402 ALEXANDRIA, VA 22310	YES	38.88088727 38.78042468	-77.21733928 -77.1497409	PL26 PL26	020700100302	VAN-A13R_HOR01B00 VAN-A13R ZZZ26A00	Yes	Yes
TR1959 S4360	BMP	Private Private		INFILTRATION PRACTICE-LVL 2 (Practice 8)	0.08	0	0	0.08	0.93	2/21/2023	1949 ROCKINGHAM ST	MCLEAN, VA 22101	YES	38.91170742	-77.15296678	PL24	020700100302 Carriert Run-Potomac River	VAN-A12R_LIO01A10	Yes	Yes
TR1960 S4363	BMP	Private		INFILTRATION PRACTICE-LVL 2 (Practice 8)	0.127	0	0	0.9	0.127	5/25/2023	10800 WINTER CORN LN	RESTON, VA 20191-5214	YES	38.9427106	-77.3194357	PL22	020700081004 Difficult Run	VAN-A11R SNA01A02	Yes	Yes
TR1961 S4365	SWM	Private	11/23/2022	INFILTRATION PRACTICE-LVL 1 (Practice 8)	0.05	0	0	0.05		6/13/2023	5980 EVERGREEN TRAIL	MASON NECK, VA 22079-4220	YES	38.65006623	-77.14314448	PL50	020700100805 Occoquan Bay-Potomac River	VAN-A25R_ZZZ50A00	No	Yes
TR1962 S4367	BMP	Private	11/23/2022	INFILTRATION PRACTICE-LVL 2 (Practice 8)	0.0159	0	0	0.0159	0.0159	3/1/2023	2210 LEELAND DR	FALLS CHURCH, VA 22043	YES	38.90154195	-77.16547147	PL24	020700100103 Pimmit Run-Potomac River	VAN-A12R_ZZZ24A00	No	Yes
TR1963 S4368	ВМР	Private	11/23/2022	INFILTRATION PRACTICE-LVL 2 (Practice 8)	0.05	0	0	0.05	0.05	3/1/2023	1560 DAVIDSON RD	MCLEAN, VA 22101	NO	38.92807527	-77.18710385	PL24	020700100103 Pimmit Run-Potomac River	VAN-A12R_ZZZ24A00	No	Yes
TR1964 S4369	BMP	Private	11/23/2022	INFILTRATION PRACTICE-LVL 2 (Practice 8)	0.08	0	0	0.08	0.08	2/13/2023	6915 SOUTHRIDGE DR	MCLEAN, VA 22101	YES	38.91936881	-77.18267448	PL24	020700100103 Pimmit Run-Potomac River	VAN-A12R_PIM02B06	Yes	Yes
TR1965 S4376	BMP	Private	12/2/2022	INFILTRATION PRACTICE-LVL 2 (Practice 8)	0.08	0	0	0.08	0.08	4/21/2023	10331 ECLIPSE LANE	GREAT FALLS, VA 22066	YES	38.97996056	-77.30516814	PL22	020700081004 Difficult Run	VAN-A11R_ZZZ22A00	No	Yes
TR1966 S4377	BMP	Private	12/2/2022	INFILTRATION PRACTICE-LVL 1 (Practice 8)	0.04	0	0.05	0.09	0.09	2/13/2023	6905 ROSEMONT DR	MCLEAN, VA 22101	YES	38.92400106	-77.18296478	PL24	020700100103 Pimmit Run-Potomac River	VAN-A12R_ZZZ24A00	No	Yes
TR1967 S4381	BMP	Private		INFILTRATION PRACTICE-LVL 2 (Practice 8)	0.05	0	0	0.05	0.05	FY24	1566 MCNEER STREET	MCLEAN, VA 22101	YES	38.92814316	-77.18033452	PL24	020700100103 Pimmit Run-Potomac River	VAN-A12R_ZZZ24A00	No	Yes
TR1968 S0783	BMP	Private		INFILTRATION PRACTICE-LVL 2 (Practice 8)	0.62	3.06	1.16	4.84	4.84	11/10/2022	1327 POTOMAC SCHOOL ROAD	MCLEAN, VA 22101	YES	38.9372289 38.88596147	-77.15124986 -77.27881939	PL24 PL30	020700100103 Pimmit Run-Potomac River 020700100402 Accotink Creek	VAN-A12R_PIM02A00	res No	1 els
TR1969 S4384 TR1970 S4385	BMP BMP	Private Private	2/1/2023	INFILTRATION PRACTICE-LVL 2 (Practice 8) INFILTRATION PRACTICE-LVL 2 (Practice 8)	0.87	0	0.91	1.78	1.78	FY24 FY24	next to 2719 SNOWBERRY CT 2702 SUTTON ROAD	VIENNA, VA 22181 VIENNA. VA 22181	YES	38.88596147	-77.27881939 -77.28304077	PL30	020700100402 Accotink Creek 020700100402 Accotink Creek	VAN-A15R_ZZZ30A00 VAN-A15R_ZZZ30A00	No	Yes
TR1970 S4385	BMP	Private		INFILTRATION PRACTICE-LVL 2 (Practice 8)	0.06	0	0.00	0.06	0.06	FY24	6814 DEAN DRIVE	MCLEAN, VA 22101	YES	38.91866878	-77.18055144	PL24	020700100402 Account Creek 020700100103 Pimmit Run-Potomac River	VAN-A12R PIM02B06	Yes	Yes
TR1972 S4394	BMP	Private		INFILTRATION PRACTICE-LVL 2 (Practice 8)	0.04	0	0.01	0.05	0.05	FY24	6605 IVY HILL DRIVE	MCLEAN, VA 22101	NO	38.91496013	-77.17085566	PL24	020700100103 Pimmit Run-Potomac River	VAN-A12R_ZZZ24A00	No	Yes
TR1973 S4397	BMP	Private	1/26/2023	INFILTRATION PRACTICE-LVL 2 (Practice 8)	0.06	0	6	0.11	0.11	FY24	7834 MONTVALE WAY	MCLEAN, VA 22102	YES	38.9504197	-77.2166343	PL23	020700081005 Nichols Run-Potomac River	VAN-A11R_BUN01A02	No	Yes
TR1974 S4388	BMP	Private		MICRO-INFILT -LVL 1 (250-2,500 sf DA)	0.0248	0	0.0148	0.0396	0.0396	FY24	1118 CHADWICK AVENUE	ALEXANDRIA, VA 22308	NO	38.73627914	-77.0522967	PL28	020700100307 Little Hunting Creek-Potomac River	VAN-A14R_ZZZ28A00	No	Yes
TR1975 S4402	BMP	Private	1/26/2023	INFILTRATION PRACTICE-LVL 2 (Practice 8)	0.06	0	0.15	0.21	0.21	FY24	11032 A OAKTON ROAD	OAKTON, VA 22124	YES	38.87120466	-77.32921859	PL22	020700081004 Difficult Run	VAN-A11R_ZZZ22A00	No	Yes
TR1976 S4402	ВМР	Private	1/26/2023	INFILTRATION PRACTICE-LVL 2 (Practice 8)	0.31	0	0.09	0.4	0.4	FY24	11032 A OAKTON ROAD	OAKTON, VA 22124	YES	38.87119685	-77.32819014	PL22	020700081004 Difficult Run	VAN-A11R_ZZZ22A00	No	Yes
TR1977 S4403	SWM	Private	1/26/2023	INFILTRATION PRACTICE-LVL 2 (Practice 8)	0.34	0	0.59	0.93	0	FY24	12014 Popes Head Rd	Fairfax, VA 22030	NO	38.81849197	-77.36217037	PL46	020700100705 Lower Bull Run	VAN-A23R_PIY01A02	Yes	Yes
TR1978 S4403	SWM	Private		INFILTRATION PRACTICE-LVL 2 (Practice 8)	0.33	0	0.59	0.92	0	FY24	5680 Willow Bark Ln	Fairfax Station, VA 22030	NO	38.81673452	-77.36263564	PL46	020700100705 Lower Bull Run	VAN-A23R_PIY01A02	Yes	Yes
TR1979 S4408	BMP	Private		INFILTRATION PRACTICE-LVL 1 (Practice 8)	0.134	0	0.0721	0.2061	0.2061	FY24	5946 OAKDALE ROAD	MCLEAN, VA 22101	YES	38.92661025	-77.13856754	PL24	020700100103 Pimmit Run-Potomac River	VAN-A12R_LIO01A10	Yes	Yes
TR1980 S4411	BMP	Private	1/27/2023	INFILTRATION PRACTICE-LVL 2 (Practice 8)	0.04	0	0.02	0.0576	0.0576	FY24	1926 KENBAR COURT	MCLEAN, VA 22101 5321	YES	38.9118182	-77.15996945	PL24	020700100103 Pimmit Run-Potomac River	VAN-A12R_LIO01A10	Yes	Yes
TR1981 S4388	BMP	Private		MICRO-INFILTLVL 1 (250-2,500 sf DA)	0.0233	0	0.0303	0.0536	0.0536	FY24	1120 CHADWICK AVENUE	ALEXANDRIA, VA 22308	NO NEO	38.7362977	-77.05249872	PL28	020700100307 Little Hunting Creek-Potomac River	VAN-A14R_ZZZ28A00	No O No	Yes
TR1982 S4401 TR1983 S4416	BMP BMP	Private Private	1/31/2023 6/30/2023	INFILTRATION PRACTICE-LVL 1 (Practice 8) INFILTRATION PRACTICE-LVL 1 (Practice 8)	0.1	0	0.06	0.155	0.155	FY24 FY24	1126 BASIL ROAD	MCLEAN, VA 22101 Vienna, VA 22180	YES	38.94597242 38.88096286	-77.14016819 -77.24129443	PL23 PL30	020700081005 Nichols Run-Potomac River 020700100402 Accotink Creek	VAN-A15R LOB01A02	No.	Yes
TR1983 S4416 TR1984 S4423	BMP	Private		INFILTRATION PRACTICE-LVL 1 (Practice 8)	0.02	0	0.0639	0.0985	0.0985	FY24	2720 Bowling Green Dr 6927 Poppy Dr	McLean, VA 22101	NO NO	38.91691685	-77.18522752	PL24	020700100402 Account Creek 020700100103 Pimmit Run-Potomac River	VAN-A12R_PIM02B06	Yes	Yes
54 04423	- Cimi		00,2020	Those ever (radiace o)	5.02	-													1	1

5	-			BMP Name	Impervious Acres	Pervious Acres		B	Area Treated (ac)	Inspection Date/Year		5		1.25.4			HUC12 Receiving Water Name	Receiving Water ID	Receiving Water Impaired	Facility Discharges to
Facility ID Site ID	Function	Maintained By	Date Installed		Treated (ac) 0.07	Treated (ac)	Managed Turf (ac)	Drainage Area (ac)	0.11	.,	Facility Address	Facility City/State/Zip	PMA	Latitude 38.91398488	-77.19829006	HUC6 PL24	020700100103 Pimmit Run-Potomac River	VAN-A12R ZZZ24A00	No.	Fairfax County's MS4?
TR1985 S4424 TR1986 S4235	BMP BMP	Private	1/31/2023	INFILTRATION PRACTICE-LVL 1 (Practice 8) INFILTRATION PRACTICE-LVL 1 (Practice 8)	0.069	0.671	0.04	0.74	0.74	FY24 FY24	1917 HILEMAN RD 10220 Pohick Crest Dr	FALLS CHURCH, VA 22043 Fairfax Station, VA 22039	YES	38.77963227	-77.19829006	PL29	020700100401 Pohick Creek	VAN-A16R_ZZZ29A00	No	Yes
TR1987 S4426	BMP	Private	6/30/2023	INFILTRATION PRACTICE-LVL 1 (Practice 8)	0.07	0	0	0.07	0.07	FY24	1414 Kurtz Rd	McLean, VA 22101	YES	38.93299837	-77.17018992	PL24	020700100103 Pimmit Run-Potomac River	VAN-A12R_PIM02A00	Yes	Yes
TR1988 S4428	BMP	Private	6/30/2023	INFILTRATION PRACTICE-LVL 2 (Practice 8)	0.08	0	0	0.08	0.08	FY24	2118 Twin Mill Ln	Oakton, VA 22124	YES	38.91427651	-77.32355629	PL22	020700081004 Difficult Run	VAN-A11R_LID01A02	Yes	Yes
TR1989 S4433	BMP	Private	1/31/2023	INFILTRATION PRACTICE-LVL 1 (Practice 8)	0.04	0	0.14	0.18	0.18	FY24	2334 DALE DRIVE	FALLS CHURCH, VA 22043	YES	38.89550547	-77.1948653	PL24	020700100103 Pimmit Run-Potomac River	VAN-A12R_ZZZ24A00	No	Yes
TR1990 S4435	BMP	Private	6/30/2023	INFILTRATION PRACTICE-LVL 2 (Practice 8)	0.0849	0	0.0279	0.1128	0.1128	FY24	10120 Woodrow St	Vienna, VA 22181	YES	38.90621269	-77.29629465	PL22	020700081004 Difficult Run	VAN-A11R_ZZZ22A00	No	Yes
TR1991 S4439	BMP	Private	1/31/2023	INFILTRATION PRACTICE-LVL 2 (Practice 8)	0.21	0	0.09	0.3	0.3	FY24	10110 GEORGETOWN PIKE	MCLEAN, VA 22101 1204	YES	38.96861483	-77.24030702	PL22	020700081004 Difficult Run	VAN-A11R_DIF01A00	Yes	Yes
TR1992 S4440	BMP	Private	6/30/2023	INFILTRATION PRACTICE-LVL 1 (Practice 8)	0.11	0	0.06	0.169	0.169	FY24	3104 Sleepy Hollow Rd	Falls Church, VA 22042	YES	38.8647997	-77.16210656	PL26	020700100302 Cameron Run	VAN-A13R_TRI01A00	Yes	Yes
TR1994 S4443 TR1995 S4446	BMP	Private Private	6/30/2023	INFILTRATION PRACTICE-LVL 1 (Practice 8) INFILTRATION PRACTICE-LVL 2 (Practice 8)	0.91	0	0	0.91	0.91	FY24 FY24	next to 7480 Birdwood Ave	McLean, VA 22102 McLean, VA 22101	YES	38.9251742 38.91702702	-77.20365689 -77.15568994	PL23 PL24	020700081005 Nichols Run-Potomac River 020700100103 Pimmit Run-Potomac River	VAN-A11R_ZZZ23A00 VAN-A12R_LI001A10	No You	Yes
TR1996 S4448	BMP	Private	6/30/2023	INFILTRATION PRACTICE-LVL 1 (Practice 8)	0.0386	0	0.0963	0.2781	0.1349	FY24	6922 Poppy Dr	McLean, VA 22101	YES	38.91746854	-77.18421409	PL24	020700100103 Pimmit Run-Potomac River	VAN-A12R_PIM02B06	Yes	Yes
TR1997 S4449		Private		INFILTRATION PRACTICE-LVL 1 (Practice 8)	0.21	0	0	0.21	0.21	FY24	10317 Georgetown Pike	Great Falls, VA 22066	YES	38.99822487	-77.30268671	PL22	020700081004 Difficult Run	VAN-A11R_CAH01B06	Yes	Yes
TR1998 S4450	BMP	Private	1/31/2023	MICRO-INFILTLVL 1 (250-2,500 sf DA)	0.0252	0	0.0104	0.0355	0.0355	FY24	1603 WOODMOOR LANE	MCLEAN, VA 22101	YES	38.92564176	-77.17943131	PL24	020700100103 Pimmit Run-Potomac River	VAN-A12R_ZZZ24A00	No	Yes
TR1999 S4404	BMP	Private	6/30/2023	INFILTRATION PRACTICE-LVL 1 (Practice 8)	0.1	0	0.07	0.17	0.17	FY24	2046 Rockingham St	McLean, VA 22101	YES	38.9077769	-77.15685547	PL24	020700100103 Pimmit Run-Potomac River	VAN-A12R_LIO01A10	Yes	Yes
TR2000 S4462	BMP	Private	6/30/2023	INFILTRATION PRACTICE-LVL 2 (Practice 8)	0.18	0	0.29	0.47	0.47	FY24	1338 Ballantrae Ln	McLean, VA 22101	YES	38.93596993	-77.16167547	PL24	020700100103 Pimmit Run-Potomac River	VAN-A12R_PIM02A00	Yes	Yes
TR2001 S4465	BMP	Private	6/30/2023	INFILTRATION PRACTICE-LVL 2 (Practice 8)	0.073	0	0	0.073	0.073	FY24	1714 Drewlaine Dr	Vienna, VA 22182	YES	38.92382153	-77.25602745	PL22	020700081004 Difficult Run	VAN-A11R_WOT02A14	No	Yes
TR2002 S4466	BMP	Private		INFILTRATION PRACTICE-LVL 1 (Practice 8)	0.09	0	0.07	0.16	0.16	FY24	1942 Rockingham St	McLean, VA 22101	YES	38.91209166	-77.15271847	PL24	020700100103 Pimmit Run-Potomac River	VAN-A12R_LIO01A10	Yes	Yes
TR2003 S4476 TR2004 S4473	BMP BMP	Private Private	6/30/2023	BIORETENTION BASIN-LVL 2 (no soil infil)	0.03	0.04	0.02	0.09	0.09	FY24 FY24	2103 Pimmit Dr	Falls Church, VA 22043 McLean, VA 22101	YES	38.90608583 38.95715322	-77.19836751 -77.18465014	PL24 PL23	020700100103 Pimmit Run-Potomac River 020700081005 Nichols Run-Potomac River	VAN-A12R_PIM02B06 VAN-A11R DEA01A04	Yes	Yes
TR2004 S4473	BMP	Private	6/30/2023	INFILTRATION PRACTICE-LVL 2 (Practice 8) INFILTRATION PRACTICE-LVL 2 (Practice 8)	0.07	0	0.59	0.07	0.07	FY24	7004 Benjamin St 6826 Wemberly Way	McLean, VA 22101	YES	38.95804835	-77.18247239	PL23	020700081005 Nichols Run-Potomac River	VAN-A11R_DEA01A04	Yes	Yes
TR2007 S4481	BMP	Private		INFILTRATION PRACTICE-LVL 1 (Practice 8)	0.11	0	0.02	0.1287	0.1287	FY24	1509 Brookhaven Dr	McLean, VA 22101	YES	38.92917048	-77.1633067	PL24	020700100103 Pimmit Run-Potomac River	VAN-A12R_PIM02A00	Yes	Yes
TR2008 S4484	SWM	Private	6/30/2023		0.046	0	0	0.046	0.046	FY24	2017 Franklin Ave	McLean, VA 22101	YES	38.90799384	-77.15989154	PL24	020700100103 Pimmit Run-Potomac River	VAN-A12R_ZZZ24A00	No	Yes
TR2010 S4464	BMP	Private	6/30/2023	INFILTRATION PRACTICE-LVL 2 (Practice 8)	0.28	0.9	0.17	1.35	1.35	FY24	2031 Rockingham St	McLean, VA 22101	YES	38.90770128	-77.15405906	PL24	020700100103 Pimmit Run-Potomac River	VAN-A12R_LIO01A10	Yes	Yes
TR2011 S4494	BMP	Private	6/30/2023	INFILTRATION PRACTICE-LVL 1 (Practice 8)	0.139	0	0.119	0.258	0.258	FY24	7002 LARRLYN DR	SPRINGFIELD, VA 22151	YES	38.80872473	-77.18647762	PL26	020700100302 Cameron Run	VAN-A13R_BAL01A00	Yes	Yes
TR2012 S4487	BMP	Private	6/30/2023	INFILTRATION PRACTICE-LVL 1 (Practice 8)	0.03	0	0.07	0.1	0.1	FY24	2210 Reddfield Dr	Falls Church, VA 22043	YES	38.90169765	-77.19908115	PL24	020700100103 Pimmit Run-Potomac River	VAN-A12R_PIM02B06	Yes	Yes
TR2013 S4495	BMP	Private		INFILTRATION PRACTICE-LVL 2 (Practice 8)	0.08	0	0.07	0.15	0.15	FY24	7006 Larrlyn Dr	Springfield, VA 22151	YES	38.80816624	-77.18650976	PL26	020700100302 Cameron Run	VAN-A13R_BAL01A00	Yes	Yes
TR2014 S4497	BMP	Private	6/30/2023	INFILTRATION PRACTICE-LVL 2 (Practice 8)	0.11	0	0.08	0.19	0.19	FY24	7004 Larrlyn Dr	Springfield, VA 22151	YES	38.80817719	-77.18617435	PL26	020700100302 Cameron Run	VAN-A13R_BAL01A00	Yes	Yes
TR2015 S4498 TR2016 S4503	BMP BMP	Private Private	6/30/2023	INFILTRATION PRACTICE-LVL 1 (Practice 8) INFILTRATION PRACTICE-LVL 2 (Practice 8)	0.07	0	0.01	0.08	0.08	FY24 FY24	3466 Mildred Dr 9203 Potomac Ridge Rd	Falls Church, VA 22042 Great Falls, VA 22066	YES	38.84859604 39.02362632	-77.1873894 -77.2627004	PL26 PL23	020700100302	VAN-A13R_HOR01B00 VAN-A11R_ZZZ23A00	Yes	Yes
TR2017 S4505	BMP	Private	6/30/2023	INFILTRATION PRACTICE-LVL 1 (Practice 8)	0.26	0	0	0.26	0.26	FY24	9348 Comwell Farm Dr	Great Falls, VA 22066	YES	38.99636206	-77.26815884	PL23	020700081005 Nichols Run-Potomac River	VAN-A11R_MNR01A04	Yes	Yes
TR2018 S4506	BMP	Private	6/30/2023	INFILTRATION PRACTICE-LVL 1 (Practice 8)	0.05	0	0	0.0519	0.0519	FY24	3507 Maple Ct	Falls Church, VA 22041	YES	38.84879232	-77.13629047	PL26	020700100302 Cameron Run	VAN-A13R_ZZZ26A00	No	Yes
TR2019 S4507	BMP	Private	6/30/2023	INFILTRATION PRACTICE-LVL 2 (Practice 8)	0.04	0	0	0.04	0.04	FY24	1827 Susquehannock Dr	McLean, VA 22101	YES	38.91634304	-77.18880855	PL24	020700100103 Pimmit Run-Potomac River	VAN-A12R_ZZZ24A00	No	Yes
TR2020 S4507	BMP	Private	6/30/2023	INFILTRATION PRACTICE-LVL 2 (Practice 8)	0.03	0	0	0.03	0.03	FY24	1827 Susquehannock Dr	McLean, VA 22101	YES	38.9160387	-77.18876653	PL24	020700100103 Pimmit Run-Potomac River	VAN-A12R_ZZZ24A00	No	Yes
TR2021 S4508	BMP	Private	6/30/2023	CONV INFILT-LVL 1 (20,000-100,000 sf DA)	0.02	0	0.03	0.05	0.05	FY24	1728 Great Falls St	McLean, VA 22101	NO	38.92030118	-77.19032584	PL24	020700100103 Pimmit Run-Potomac River	VAN-A12R_ZZZ24A00	No	Yes
TR2022 S4510	BMP	Private	6/30/2023	INFILTRATION PRACTICE-LVL 1 (Practice 8)	0.02	0	0.07	0.09	0.09	FY24	1650 Strine Dr	McLean, VA 22101	YES	38.92319244	-77.16014131	PL24	020700100103 Pimmit Run-Potomac River	VAN-A12R_ZZZ24A00	No	Yes
TR2026 S4515	BMP	Private	6/30/2023	INFILTRATION PRACTICE-LVL 2 (Practice 8)	0.05	0	0	0.05	0.05	FY24	2053 Rockingham St	McLean, VA 22101	YES	38.90701991	-77.15588737	PL24	020700100103 Pimmit Run-Potomac River	VAN-A12R_LIO01A10	Yes	Yes
TR2027 S4517	BMP	Private	6/30/2023	INFILTRATION PRACTICE LVL 1 (Practice 8)	0.0338	0	0.0978	0.1316	0.1316	FY24	1903 Westmoreland St	McLean, VA 22101	YES	38.91424256 38.89678685	-77.17611125 -77.23474619	PL24 PL30	020700100103 Pimmit Run-Potomac River 020700100402 Accotink Creek	VAN-A12R_ZZZ24A00 VAN-A15R LOB01A02	No No	Yes
TR2028 S4518 TR2030 S4528	BMP	Private Private	6/30/2023	INFILTRATION PRACTICE-LVL 1 (Practice 8) CONV INFILT-LVL 2 (20,000-100,000 sf DA)	0.0392	0	0.1294	0.1686	0.1686	FY24 FY24	2354 Cedar Ln 1847 Peabody Dr	Vienna, VA 22182 Falls Church, VA 22043	YES	38.91482825	-77.20190413	PL24	020700100402 Account Creek 020700100103 Pimmit Run-Potomac River	VAN-A12R_ZZZZ4A00	No	Yes
TR2031 S4529	BMP	Private	6/30/2023	INFILTRATION PRACTICE-LVL 2 (Practice 8)	0.05	0	0.13	0.18	0.18	FY24	4415 Braddock Rd	Alexandria, VA 22312	YES	38.82791741	-77.15421254	PL26	020700100302 Cameron Run	VAN-A13R_ZZZ26A00	No	Yes
TR2032 S4530	BMP	Private	6/30/2023	INFILTRATION PRACTICE-LVL 2 (Practice 8)	0.0445	0	0.0172	0.0615	0.0615	FY24	6623 Claymore Ct	McLean, VA 22101	YES	38.9432643	-77.17141779	PL23	020700081005 Nichols Run-Potomac River	VAN-A11R_ZZZ23A00	No	Yes
TR2033 S4537	BMP	Private	6/30/2023	INFILTRATION PRACTICE-LVL 1 (Practice 8)	0.11	0	0.04	0.15	0.15	FY24	1109 Basil Rd	McLean, VA 22101	YES	38.9470888	-77.13876967	PL23	020700081005 Nichols Run-Potomac River		0 No	Yes
TR2034 S4539	BMP	Private	6/30/2023	INFILTRATION PRACTICE-LVL 1 (Practice 8)	0.0842	0	0.14	0.2242	0.2242	FY24	7703 Thor Dr	Annandale, VA 22003	YES	38.84806716	-77.2082272	PL30	020700100402 Accotink Creek	VAN-A15R_ZZZ30A00	No	Yes
TR2035 S4544	BMP	Private	6/30/2023	INFILTRATION PRACTICE-LVL 1 (Practice 8)	0.07	0	0.04	0.11	0.11	FY24	8545 Electric Ave	Vienna, VA 22182	YES	38.90062101	-77.2420107	PL30	020700100402 Accotink Creek	VAN-A15R_ZZZ30A00	No	Yes
TR2036 S4547	BMP	Private	6/30/2023	MICRO-INFILTLVL 2 (250-2,500 sf DA)	0.08	0	0.03	0.11	0.11	FY24	7810 Ridgewood Dr	Annandale, VA 22003	YES	38.84776899	-77.21481685	PL30	020700100402 Accotink Creek	VAN-A15R_ACO02A00	Yes	Yes
TR2037 S4548		Private		INFILTRATION PRACTICE-LVL 1 (Practice 8)	0.06	0.01	0.07	0.14	0.14	FY24	1500 Pathfinder Ln	McLean, VA 22101	YES	38.93134484 38.90352387	-77.18621949 -77.16697267	PL23 PL24	020700081005 Nichols Run-Potomac River 020700100103 Pimmit Run-Potomac River	VAN-A11R_DEA01A04 VAN-A12R_ZZZ24A00	Yes N-	Yes
TR2038 S4550 TR2039 S4551	BMP BMP	Private Private		INFILTRATION PRACTICE-LVL 2 (Practice 8) INFILTRATION PRACTICE-LVL 1 (Practice 8)	0.06	0	0	0.055	0.04	FY24 FY24	2141 Hilltop PI 6518 Beverly Ave	Falls Church, VA 22043 McLean, VA 22101	YES	38.90352387	-77.16756864	PL24 PL24	020700100103 Pimmit Run-Potomac River	VAN-A12R_2ZZZ4A00 VAN-A12R_PIM02B06	Yes	Yes
TR2040 S4553		Private		INFILTRATION PRACTICE-LVL 1 (Practice 8)	0.04	0	0.07	0.11	0.11	FY24	4104 Guinea Rd	Fairfax, VA 22032	YES	38.83407287	-77.25370736	PL30	020700100402 Accotink Creek	VAN-A15R_TUE01A10	No	Yes
TR2041 S4554	BMP	Private	6/30/2023	INFILTRATION PRACTICE-LVL 2 (Practice 8)	0.05	0	0.01	0.06	0.06	FY24	1603 Westmoreland St	McLean, VA 22101	YES	38.92598238	-77.18174017	PL24	020700100103 Pimmit Run-Potomac River	VAN-A12R_ZZZ24A00	No	Yes
UG0852 S4269	SWM	Private	6/30/2023		2.97	0	0	2.97	0	FY24	in front of 8630 ROUTE 29	FAIRFAX, VA 22031	NO	38.87341497	-77.2437841	PL30	020700100402 Accotink Creek	VAN-A15R_LOB01A02	No	Yes
UG0853 S4301	SWM	Private	10/11/2022	BIORETENTION BASIN-LVL 1 (no soil infil)	0	0.02	0	0.02		3/1/2023	2303 Brilyn Place	Falls Church, VA 22046	YES	38.89839778	-77.17448914	PL25	020700100301 Four Mile Run-Potomac River	VAN-A12R_FOU01A00	Yes	Yes
UG0854 S4317	SWM	Private	10/13/2022		0.059	0	0	0.059	0	6/2/2023	1911 Virginia Ave	Mclean, VA 22101	YES	38.9140012	-77.15557808	PL24	020700100103 Pimmit Run-Potomac River	VAN-A12R_LIO01A10	Yes	Yes
UG0855 S4323		Private	10/17/2022		1.117	0	0.035	1.15	0	3/13/2023	1808 Michael Faraday Ct	Reston, VA 20190	YES	38.95006289	-77.33265895	PL22	020700081004 Difficult Run	VAN-A11R_COV02A02	Yes	Yes
UG0856 S4324		Private	10/17/2022		0.095	0	0.166	0.025	0	6/14/2023	6723 Greenview Ln	Springfield, VA 22152	YES	38.76883812	-77.23605486	PL29	020700100401 Pohick Creek	VAN-A16R_POH02A02	Yes	Yes
UG0857 S4327 UG0858 S4334	SWM	Private Private	10/17/2022	BIORETENTION BASIN-LVL 1 (no soil infil)	0.015	0	0	0.015	0	3/1/2023	6811 Dillon Ave 1464 WAGGAMAN CIR	Mclean, VA 22101 MCLEAN, VA 22101	YES	38.92762422 38.93426591	-77.18029267 -77.16519099	PL24 PL24	020700100103 Pimmit Run-Potomac River 020700100103 Pimmit Run-Potomac River	VAN-A12R_ZZZ24A00 VAN-A12R_PIM02A00	Yes	Yes
UG0858 S4334 UG0859 S4336		Private Private	10/19/2022	DIGINETENTION DASIN-LVL 1 (NO SOII INTII)	2.46	0.8	0	3.26	0	6/13/2023	adjacent to 7857 MARITIME LN	MCLEAN, VA 22101 BURKE, VA 22153	YES	38.93426591	-77.16519099	PL24 PL29	020700100401 Pohick Creek	VAN-A12R_PIMU2AUU VAN-A16R_MID01A16	Yes	Yes
UG0860 FCPS003		Public		EXTENDED DET. POND-LVL 1 (Practice 15)	1.18	0.00	2.42	3.6	3.6	6/13/2023 FY24	4015 FIELDING ST	ALEXANDRIA, VA 22309	YES	38.74190146	-77.10021254	PL27	020700100306 Dogue Creek	VAN-A14R_ZZZ27A00	No	Yes
UG0861 S4354	SWM	Private	11/4/2022	,	0	0	0.08	0.08	0	5/9/2023	6800 BENJAMIN ST	MCLEAN, VA 22101	NO	38.95602936	-77.17882241	PL23	020700081005 Nichols Run-Potomac River	VAN-A11R_DEA01A04	Yes	Yes
UG0863 S4373	SWM	Private	12/2/2022		4.17	0	2.58	6.75	0	6/5/2023	ROCK CREEK TERRACE	ANNANDALE, VA 22003	YES	38.82964029	-77.20170969	PL30	020700100402 Accotink Creek	VAN-A15R_ZZZ30A00	No	Yes
UG0864 S4373	SWM	Private	12/2/2022		0.66	0	0.41	1.07	0	6/5/2023	ROCK CREEK TERRACE	ANNANDALE, VA 22003	YES	38.82951295	-77.20136062	PL30	020700100402 Accotink Creek	VAN-A15R_ZZZ30A00	No	Yes
UG0865 S4373	SWM	Private	12/2/2022		1.46	0	0.90	2.36	0	6/5/2023	ROCK CREEK TERRACE	ANNANDALE, VA 22003	YES	38.82989394	-77.20092502	PL30	020700100402 Accotink Creek	VAN-A15R_ZZZ30A00	No	Yes
UG0866 S4375		Private	12/2/2022		0.02	0	0	0.02		3/1/2023	6367 OLD DOMINION DRIVE	MCLEAN, VA 22101	YES	38.9239187	-77.15958708	PL24	020700100103 Pimmit Run-Potomac River	VAN-A12R_ZZZ24A00	No	Yes
UG0867 \$4380		Private		WET SWALE-LVL 2 (Practice 11)	0.41	0	0.09	0.5	0.5	FY24	11923 LEE HIGHWAY	FAIRFAX, VA 22030	YES	38.8478613	-77.35927003	PL46	020700100705 Lower Bull Run	VAN-A23R_ZZZ46A00	No No	Yes
UG0868 S4380		Private	1/25/2023	WET SWALE-LVL 2 (Practice 11)	0.57	0	0	0.57	0.57	FY24 FY24	11923 LEE HIGHWAY	FAIRFAX, VA 22030	YES	38.8474789 38.89285494	-77.35937186 -77.2863086	PL46 PL22	020700100705 Lower Bull Run 020700081004 Difficult Run	VAN-A23R_ZZZ46A00 VAN-A11R_ZZZ22A00	No.	res Yes
UG0869 S4393 UG0870 S4412		Private Private	1/26/2023		0.1658	0	0.01	0.1658	0	FY24 FY24	2572 BABCOCK ROAD 11501 SUNRISE VALLEY DRIVE	VIENNA, VA 22181 RESTON, VA 20191 1505	YES	38.89285494	-77.2863086 -77.34482659	PL22 PL22	020700081004 Difficult Run 020700081004 Difficult Run	VAN-A11R_ZZZ22A00 VAN-A11R_ZZZ22A00	No	Yes
					0.70	-				1124									1	

													T						1
Facility ID Site ID	Function	Maintained By	Date Installed	Impervious Acres BMP Name Treated (ac)	Pervious Acres Treated (ac)	Managed Turf (ac)	Drainage Area (ac)	Area Treated (ac)	Inspection Date/Year	Facility Address	Facility City/State/Zip	PMA	Latitude	Longitude	нисе	HUC12 Receiving Water Name	Receiving Water ID	Receiving Water Impaired	Facility Discharges to Fairfax County's MS4?
UG0871 S4413	SWM	Private	1/27/2023	0.01	0	0.12	0.13		FY24	725 SPRINGVALE ROAD	GREAT FALLS, VA 22066 2903	YES	39.00599647	-77.31048017	PL23	020700081005 Nichols Run-Potomac River	VAN-A11R_ZZZ23A00	No	Yes
UG0876 S4431	SWM	Private	6/30/2023	2.22	0	.78	3	0	FY24	1632 Crowell Rd	Vienna, VA 22182	YES	38.95288118	-77.31026642	PL22	020700081004 Difficult Run	VAN-A11R_ZZZ22A00	No	Yes
UG0877 S4437	SWM	Private	1/31/2023	0.0171	0	0	0.0171		FY24	2213 GLENHEATHER DRIVE	FALLS CHURCH, VA 22043	YES	38.90157803	-77.16863722	PL25	020700100301 Four Mile Run-Potomac River	VAN-A12R_FOU01A00	Yes	Yes
UG0878 S4444	SWM	Private	6/30/2023	0.06	0	0	0.06		FY24	1627 Wrightson Dr	McLean, VA 22101	NO	38.92320779	-77.17433743	PL24	020700100103 Pimmit Run-Potomac River	VAN-A12R_PIM02B06	Yes	Yes
UG0880 S4451	SWM	Private	6/30/2023	0.2794	0	0	0.2794		FY24	5817 Doyle Rd	Clifton, VA 20124	YES	38.82448282	-77.39106422	PL46	020700100705 Lower Bull Run	VAN-A23R_ZZZ46A00	No	Yes
UG0881 S4452	SWM	Private	2/15/2023	0.0306	0	0	0.0306		FY24	6712 LUMSDEN STREET	MCLEAN, VA 22101	NO	38.92014982	-77.17734823	PL24	020700100103 Pimmit Run-Potomac River	VAN-A12R_PIM02B06	Yes	Yes
UG0882 S4489	SWM	Private	6/30/2023	0.0024	0.0841	0	0.087	0	FY24	6173 Howells Rd	Alexandria, VA 22310	YES	38.79213997	-77.15005077	PL26	020700100302 Cameron Run	VAN-A13R_ZZZ26A00	No	Yes
UG0883 S4454	SWM	Private	6/30/2023	0	0.034	0	0.034	0	FY24	5917 Doyle Rd	Clifton, VA 20124	YES	38.82024312	-77.39050158	PL46	020700100705 Lower Bull Run	VAN-A23R_ZZZ46A00	No	Yes
UG0884 S4456	SWM	Private	6/30/2023	0.029	0	0	0.029		FY24	6320 Em St	Alexandria, VA 22310	YES	38.77992914	-77.14064654	PL27	020700100306 Dogue Creek	VAN-A14R_ZZZ27A00	No	Yes
UG0885 S4458	SWM	Private	6/30/2023	0.022	0	0	0.022		FY24	6418 3rd St	Alexandria, VA 22312	YES	38.81854361	-77.15224138	PL26	020700100302 Cameron Run	VAN-A13R_TUC01A14	No	Yes
UG0886 S4458	SWM	Private	6/30/2023	0.033	0	0	0.033		FY24	4840 Chowan Ave	Alexandria, VA 22312	YES	38.81840108	-77.15193539	PL26	020700100302 Cameron Run	VAN-A13R_ZZZ26A00	No	Yes
UG0887 S4489	SWM	Private	6/30/2023	0.055	0	0	0.055	0	FY24	6173 Howells Rd	Alexandria, VA 22310	YES	38.79205356	-77.15027727	PL26	020700100302 Cameron Run	VAN-A13R_ZZZ26A00	No	Yes
UG0888 S4467	SWM	Private	6/30/2023	0	0.66	0	0.66	0	FY24	1356 Blairstone Dr	Vienna, VA 22182	NO	38.95813334	-77.28274905	PL22	020700081004 Difficult Run	VAN-A11R_WOT01A02	Yes	Yes
UG0890 S4295	SWM	Private	6/30/2023	0.44	0.57	0	1.01	0	FY24	6597a Springfield Center Dr	Springfield, VA 22150	YES	38.76616716	-77.17435515	PL30	020700100402 Accotink Creek	VAN-A15R_ZZZ30A00	No	Yes
UG0891 S4486	SWM	Private	6/30/2023	0.05	0	0	0.05	0	FY24	7117 Enterprise Ave	McLean, VA 22101	YES	38.93146419	-77.19241551	PL23	020700081005 Nichols Run-Potomac River	VAN-A11R_DEA01A04	Yes	Yes
UG0892 S4461	SWM	Private	6/30/2023	0.08	0	0	0.08	0	FY24	4800 Cherokee Ave	Alexandria, VA 22312	YES	38.82032048	-77.1561337	PL26	020700100302 Cameron Run	VAN-A13R_ZZZ26A00	No	Yes
UG0893 S4499	SWM	Private	6/30/2023	0.0478	0	0	0.0478		FY24	8019 Washington Ave	Alexandria, VA 22308	YES	38.73994027	-77.04951556	PL28	020700100307 Little Hunting Creek-Potomac River	VAN-A14R_ZZZZ28A00	No	Yes
UG0894 S4499	SWM	Private	6/30/2023	0.0478	0	0	0.0478		FY24	8017 WASHINGTON AVE	ALEXANDRIA, VA 22308	YES	38.74007107	-77.04950927	PL28	020700100307 Little Hunting Creek-Potomac River	VAN-A14R_ZZZZ28A00	No	Yes
UG0895 S4504	SWM	Private	6/30/2023	0.074	0	0	0.074		FY24	4525 Guinea Rd	Annandale, VA 22003	YES	38.82482465	-77.25859184	PL30	020700100402 Accotink Creek	VAN-A15R_LOE01A02	Yes	Yes
UG0896 S4511	SWM	Private	6/30/2023	0.038	0	0.072	0.11		FY24	1201 Priscilla Ln	Alexandria, VA 22308	YES	38.72297663	-77.05429505	PL28	020700100307 Little Hunting Creek-Potomac River	VAN-A14E_POT01A08	Yes	Yes
UG0897 S4513	SWM	Private	6/30/2023	1.27	0.05	1.85	3.17	3.17	FY24	south of 4595 BURKE STATION RD	Fairfax, VA 22032	YES	38.82523009	-77.28682397	PL29	020700100401 Pohick Creek	VAN-A16R_RAB01A12	No	Yes
UG0898 S4516	SWM	Private	6/30/2023	.0394	0	0	0.0394		FY24	2002 Rockingham St	McLean, VA 22101	YES	38.90982131	-77.15387781	PL24	020700100103 Pimmit Run-Potomac River	VAN-A12R_LIO01A10	Yes	Yes
UG0899 S4520	SWM	Private	6/30/2023	0.03	0	0	0.03		FY24	6810 Old Chesterbrook Rd	McLean, VA 22101	YES	38.92637557	-77.17991059	PL24	020700100103 Pimmit Run-Potomac River	VAN-A12R_ZZZ24A00	No	Yes
UG0900 S4521	SWM	Private	6/30/2023	0.53	0.82	1.23	2.58		FY24	6900 View Park Dr	Burke, VA 22015	YES	38.76550004	-77.28693813	PL29	020700100401 Pohick Creek	VAN-A16L_SOH01A06	No	Yes
UG0903 S4534	SWM	Private	6/30/2023	0.0164	0	0	0.0164		FY24	2233 Beacon Ln	Falls Church, VA 22043	YES	38.9019222	-77.16611541	PL24	020700100103 Pimmit Run-Potomac River	VAN-A12R_ZZZ24A00	No	Yes
UG0904 S4552	SWM	Private	6/30/2023	0.0347	0	0	0.0347		FY24	6645 Kirkley Ave	McLean, VA 22101	NO	38.91497045	-77.17453253	PL24	020700100103 Pimmit Run-Potomac River	VAN-A12R_ZZZ24A00	No	Yes
UG0905 S4557	SWM	Private	6/30/2023	0.0414	0	0	0.005		FY24	3031 Manor Rd	Falls Church, VA 22042	YES	38.86665117	-77.18772142	PL26	020700100302 Cameron Run	VAN-A13R_TRI01A00	Yes	Yes
UG0906 S4565	SWM	Private	6/30/2023	0.02	0	0	0.02		FY24	2351 Conifer Ln	Falls Church, VA 22046	YES	38.89455718	-77.1734137	PL25	020700100301 Four Mile Run-Potomac River	VAN-A12R_FOU01A00	Yes	Yes
UG0907 S4565	SWM	Private	6/30/2023	0.02	0	0	0.02		FY24	2351 Conifer Ln	Falls Church, VA 22046	YES	38.89446802	-77.17341204	PL25	020700100301 Four Mile Run-Potomac River	VAN-A12R_FOU01A00	Yes	Yes
VS0061 FCPS0039	BMP	Public	10/21/2022	DRY TREAT. SWALE-LVL 1 (conc/sheet flow) 0.20	0.12	0	0.32	0.32	FY24	4015 FIELDING ST	ALEXANDRIA, VA 22309	YES	38.74345013	-77.10016292	PL27	020700100306 Dogue Creek	VAN-A14R_ZZZ27A00	No	Yes
VS0062 S4339	BMP	Private	10/25/2022	DRY CONVEYANCE SWALE-LVL 1 (sheet flow) 0.0833	0	0.1214	0.2047	0.2047	5/25/2023	7302 HUGHES COURT	FALLS CHURCH, VA 22046	YES	38.88912485	-77.19575059	PL26	020700100302 Cameron Run	VAN-A13R_TRI01A00	Yes	Yes
VS0063 S4339	BMP	Private	10/25/2022	DRY CONVEYANCE SWALE-LVL 1 (sheet flow) 0.0231	0	0.0493	0.0724	0.0724	5/25/2023	7302 HUGHES COURT	FALLS CHURCH, VA 22046	YES	38.88918879	-77.19597441	PL26	020700100302 Cameron Run	VAN-A13R_TRI01A00	Yes	Yes
VS0064 S4459	BMP	Private	6/30/2023	DRY TREAT. SWALE-LVL 1 (conc/sheet flow) 0.04	0	0.1	0.14	0.14	FY24	526 Nelson Dr	Vienna, VA 22180	YES	38.91413616	-77.26146553	PL22	020700081004 Difficult Run	VAN-A11R_WOT02A14	No	Yes
VS0065 S4556	BMP	Private	6/30/2023	DRY TREAT. SWALE-LVL 2 (conc/sheet flow) 1.99	0.13	1.04	3.16	3.16	FY24	9751 Ox Rd	Lorton, VA 22079	YES	38.68101409	-77.2517991	PL48	020700100803 Belmont Bay-Occoquan River	VAN-A25R_WLB01A02	Yes	Yes
VS0066 S4556	BMP	Private	6/30/2023	DRY TREAT. SWALE-LVL 2 (conc/sheet flow) 0.39	2.18	1.59	4.16	4.16	FY24	9751 Ox Rd	Lorton, VA 22079	YES	38.68200775	-77.25393441	PL48	020700100803 Belmont Bay-Occoquan River	VAN-A25E_OCC05A02	Yes	Yes
WP0465 S4535	BMP	Private	6/30/2023	WET POND (Practice 14) 2.84	0.06	1.89	4.79	4.79	FY24	10712 Richmond Hwy	Lorton, VA 22079	YES	38.67142798	-77.23771322	PL48	020700100803 Belmont Bay-Occoquan River	VAN-A25R_ZZZ48A00	No	Yes
		1	1										1				_1	-1	

6

Fairfax County 2023 MS4 Program Plan and Annual Report

Appendix R16

Chesapeake Bay TMDL Action Plan Implementation Updates

	Reductions	<u> </u>	from Approved	Reductions Comple Proposed Action				Reductions Achieved	l in Addition	to Approved	l Action Plan	Total Red	luctions Achi	eved to Date
Item	TN (lbs/year)	TP (lbs/year)	TSS (lbs/year)	Completion Reported	TN (lbs/year)	TP (lbs/year)	TSS (lbs/year)	Completion Reported	TN (lbs/year)	TP (lbs/year)	TSS (lbs/year)	TN (lbs/year)	TP (lbs/year)	TSS (lbs/year)
				Action Plan	5,395.89	515.50	651,880.01							
				2017 Annual Report	383.75	38.86	30,496.14	2017 Annual Report	93.95	8.31	5,924.34			
								2018 Annual Report	164.33	15.02	14,429.71			
								FCPS Projects	204.91	18.61	13,510.41			
Structural Retrofits for	5,731.78	552.73	681,896.28					2019 Annual Report	199.49	19.86	17,164.22	8 460 44	TN TP (lbs/year) (lbs/year) (401.80 14,858.15 4,497,03 577,628 68.18 54.24 31,516	805 282 08
TMDL Compliance	3,731.76	332.13	001,090.20					2020 Annual Report	464.49	48.36	39,095.44	(lbs/year)	093,202.90	
								2021 Annual Report	236.93	16.80	19,412.38			
								2022 Annual Report	276.81	28.90	23,127.32		TP (lbs/year) T (lbs/ 812.17 895,2 14,858.15 4,497, 670.27 577,6 54.24 31,5	
								2023 Annual Report	1,039.89	101.95	80,243.01			
				Total	5,779.64	554.36	682,376.15	Total	2,680.80	257.81	212,906.83		TP (lbs/year) (lbs/y) 4 812.17 895,28 8 670.27 577,62 5 4.24 31,516	
				Action Plan	10,725.21	2,779.45	970,979.98							
				2017 Annual Report	4,483.83	1,759.38	371,273.81	2017 Annual Report	344.72	129.60	44,621.53	1		
				2018 Annual Report	3,290.22	1,323.80	423,924.82	2018 Annual Report	3,667.99	590.82	169,126.93			
				2019 Annual Report	62.14	58.77	38,289.73	2019 Annual Report	6,183.98	1,950.09	662,555.52			
Stream Restoration for TMDL Compliance	18,198.75	5,919.67	1,802,250.84					2020 Annual Report	6,907.21	2,423.59	739,653.63	45,401.80	14,858.15	4,497,034.62
I MDL Comphance								2021 Annual Report	2,094.29	1,089.51	17,164.22 39,095.44 8,460.44 812.17 895, 19,412.38 23,127.32 80,243.01 212,906.83 44,621.53 169,126.93 662,555.52 739,653.63 45,401.80 14,858.15 4,497 277,964.50 547,755.34 250,888.83 52,692,566.28 5,705.48 670.27 577, 6,034.03 7,717.41 4,126.09 2,336.32 368.18 54.24 31,5			
								2022 Annual Report	4,560.57	1,592.37	547,755.34			
								2023 Annual Report	3,081.64	1,160.77	250,888.83			
				Total	18,561.40	5,921.40	1,804,468.34	Total	26,840.40	8,936.75	2,692,566.28			
All Structural Facilities 2006-2009	5,705.48	670.27	577,628.02	Action Plan	5,705.48	670.27	577,628.02					5,705.48	670.27	577,628.02
								2019 Annual Report	83.79	11.35	6,034.03			
								2020 Annual Report	93.51	13.26	7,717.41			
Redevelopment	0.00	0.00	0.00	Action Plan	0.00	0.00	0.00	2021 Annual Report	51.47	6.64	4,126.09	368.18	54.24	31,516.35
								2022 Annual Report	26.04	3.61	2,336.32			
								2023 Annual Report	113.37	19.38	11,302.50			
								Total	368.18	54.24	31,516.35			
								2017 Annual Report	106.35	16.16	8,132.78			
								2018 Annual Report	2.24	0.35	156.00			
								2019 Annual Report	436.90	41.32	788.19			
More Stringent Single	Total 368.18 54.24 31,516.35 2017 Annual Report 106.35 16.16 8,132.78 2018 Annual Report 2.24 0.35 156.00 2019 Annual Report 436.90 41.32 788.19 2020 Annual Report 298.32 24.03 6,177.25 2021 Annual Report 320.30 24.56 7,637.67 151.87	22.00	11 077 54	A ation Dlan	125.22	22.00	11 077 54	2020 Annual Report	298.32	24.03	6,177.25	1 (25 14	151 07	40.606.00
Family Residential Standards		40,090.00												
o tarratir ab						2022 Annual Report 26.04 3.61 2,336.32 2023 Annual Report 113.37 19.38 11,302.50 Total 368.18 54.24 31,516.35 2017 Annual Report 106.35 16.16 8,132.78 2018 Annual Report 2.24 0.35 156.00 2019 Annual Report 436.90 41.32 788.19 2020 Annual Report 298.32 24.03 6,177.25 2021 Annual Report 320.30 24.56 7,637.67 2022 Annual Report 223.51 14.71 0.00								
								2023 Annual Report ^c	112.20	8.65	5,826.57			
								Total	1,499.82	129.78	28,718.46			
				Action Plan	4,289.43	254.50	99,156.00							
In-Lake Forebay Retrofits	6,615.89	391.88	156,038.24	2018 Annual Report	2,326.46	137.38	56,882.24	2022 Annual Report	686.13	43.29	18,762.98	7,302.02	5,401.80 14,858.15 4,4 5,705.48 670.27 57 368.18 54.24 3	174,801.22
				Total	6,615.89	391.88	156,038.24	Total	686.13	43.29	18,762.98			

	Reductions	Proposed f Action Pl	from Approved an	Reductions Comple Proposed Action				Reductions Achieved	d in Addition	to Approved	Action Plan	Total Red	luctions Ach	ieved to Date
Item	TN (lbs/year)	TP (lbs/year)	TSS (lbs/year)	Completion Reported	TN (lbs/year)	TP (lbs/year)	TSS (lbs/year)	Completion Reported	TN (lbs/year)	TP (lbs/year)	TSS (lbs/year)	TN (lbs/year)	TP (lbs/year)	TSS (lbs/year)
								2017 Annual Report	201.60	0.00	0.00			
								2018 Annual Report	29.00	0.00	0.00			
								2019 Annual Report	60.48	0.00	0.00			
Septic Conversions	1,806.85	0	0.00	Action Plan	1,806.85	0.00	0.00	2020 Annual Report	50.40	0.00	0.00	2,248.78	0.00	0.00
Septic Conversions	1,000.03		0.00	Action I lan	1,000.03	0.00	0.00 2020 Annual Report 2021 Annual Report 2022 Annual Report 2023 Annual Report Total 2023 Annual Report -	22.05	0.00	0.00	2,240.70	0.00	0.00	
								2022 Annual Report	49.00	0.00	0.00			
								2023 Annual Report	29.40	0.00	0.00			
								Total	441.93	0.00	0.00			
Off-Site Pollutant Reduction Credits	0.00	0.00	0.00	Action Plan	0.00	0.00	0.00	Wastewater Credit	7,264.00	1,401.00	0.00	7,264.00	1,401.00	0.00
Nutrient Management Plans ^a	89.58	1.82	0.00	Action Plan	89.58	1.82	0.00					89.58	1.82	0.00
								2017 Annual Report	13.65	0.48	167.53			
								2018 Annual Report	10.37	0.79	495.09			
								2019 Annual Report	No lar	d use change	reported			
Land Use Change	60.30	3.17	1,746.57	Action Plan	60.30	3.17	1,746.57	2020 Annual Report	117.84	7.71	3,236.65	203.24	12.38	5,824.90
Land Use Change	00.30	3.17	1,740.37	Action Flan	00.30	3.17	1,740.57	2021 Annual Report	1.08	0.23	179.06	203.24	12.38	5,824.90
								2022 Annual Report	No lar	d use change	reported			
								2023 Annual Report	No lar	d use change	reported			
								Total	142.94	9.21	4,078.33			
Additional Means and Measures	0.00	0.00	0.00	Action Plan	0.00	0.00	0.00					0.00	0.00	0.00
Total Means and Methods	38,343.95	7,561.63	3,231,537.49		38,754.46	7,564.99	3,234,234.86		39,924.20	10,832.08	2,988,549.23	78,678.66	18,397.07	6,222,784.09
-	-				Total Ad	justed Requi	red Reductions	and Offsets for Current P	ermit Cycle (A	oril 1, 2015 -	March 31, 2020)	2,700.77	100.69	153,757.97
								Reducti	ons Applied to	Next Permit	Cycle (Pending)	75,977.89	18,296.38	6,069,026.12

^a NMP credit based on Phase I TMDL Action Plan - Phase II Action Plan will incorporate updates to this evaluation

Summary of Required Reductions (based on Action Plan Table 1.B) - using MS4 area at time of Phase I TMDL Action Plan, Phase II Action Plan includes updated MS4 area

Item	TN	TP	TSS
	(lbs/year)	(lbs/year)	(lbs/year)
Total Required Reductions and Offsets (from Approved Action Plan)	2,607.69	101.71	152,772.37
+ Required Grandfathered Offsets for Projects Initiating Construction July 1, 2016 - June 30, 2017 (Calculations documented in 2017 annual report)	-20.28	-7.46	-2,666.66
+ Required Grandfathered Offsets for Projects Initiating Construction July 1, 2017 - June 30, 2018 (Calculations documented in 2018 annual report)	29.40	-1.03	-223.12
+ Required Grandfathered Offsets for Projects Initiating Construction July 1, 2018 - June 30, 2019	83.96	7.47	3,875.38
= Total Adjusted Required Reductions and Offsets for Current Permit Cycle	2,700.77	100.69	153,757.97

^b Annual Water Quality Credit Transfer for Calendar Year 2022 from the Upper Occoquan Service Authority - see attached credit transfer

^c Includes structural single family credits from July 2021-June 2022 (previously unreported). Credit purchases and single family structural practices in FY23 are being reviewed and will be reported in next annual report.

Structural Retrofits for TMDL Compliance July 1, 2022 - June 30, 2023

Updated: 9/21/2023

Structural Retrofits

Projects in Addition to Those Reported in the Chesapeake Bay TMDL Action Plan Completed July 1, 2022 to June 30, 2023 (or previously unreported)

B N	Substantial				Impervious	Pervious	5.1'	Estima	ted Amour	t of Total	Pollutant Reduction Calculation Method	% Treated Area	Baseline F	Reduction P	rovided for	Total Cre	edit Receive	ed (lb/yr)
Project Name	Completion	Long.	Lat. Type of Project or BMP	Treated (Ac)	Impervious Treated (Ac)	Treated (Ac)	Estimated Cost (\$)	TN	TP	TSS	Pollutant Reduction Calculation Method	Outside Regulated	TN	TP	TSS	TN	TP	TSS
Construction Complete																		
Gunston Corner @ Laurel Hill	1/6/2023	-77.231080	38.710770 Constructed Wetland	23.30	17.28	6.02	\$1,072,500	123.08	16.74	14,895.7	4 CBP Retrofits Expert Panel, ST curve, for 1.0 inches of runoff	99%	21.29	2.52	2,098.44	101.79	14.22	12,797.30
Centre Ridge Bason Retrofit	1/20/2023	-77.445937	38.821486 Constructed Wetland	52.37	21.42	30.95	\$1,672,941	262.99	29.14	23,885.0	4 CBT Retrofits Expert Panel, ST curve, for 2.0 inches of runoff	8%	5.31	0.87	783.07	257.68	28.27	23,101.98
Peyton Run @ Longwood Knolls	6/27/2022	-77.275278	38.762889 Constructed Wetland	133.82	41.75	92.07	\$1,444,166	375.18	38.10	29,948.9	4 CBP Retrofits Expert Panel, ST curve, for 0.4 inches of runoff	49%	57.80	6.95	5,825.24	317.38	31.15	24,123.70
Nutley Pond @ Virginia Center	11/14/2022	-77.268687	38.879940 Dredging to restore pond volu	749.00	253.20	495.80	\$108,100	963.04	100.23	79,793.8	3 CBP Retrofits Expert Panel, ST curve, for 0.3 inches of runoff	87%	603.67	73.67	61,975.92	359.37	26.56	17,817.91
Mt Vernon Government Center	11/11/2022	-77.077567	38.742020 Bioretention	1.73	1.04	0.69	\$408,956	6.12	0.89	736.7	1 CBPEE, Bioretention	0%	-	-	-	6.12	0.89	736.71
Mt Vernon Government Center	11/11/2022	-77.077697	38.742013 MTD	0.36	0.36	-	\$106,915	1.59	0.29	220.4	0 CBP Retrofits, 0.5" runoff credit	0%	-	-	-	1.59	0.29	220.40
Mt Vernon Government Center	11/11/2022	-77.078051	38.741954 Grass Channel	2.80	1.87	0.93	\$208,401	4.09	0.34	1,176.9	3 CBPEE, Grass Channel	0%	-	-	-	4.09	0.34	1,176.93
Mt Vernon Government Center	11/11/2022	-77.078193	38.741413 Bioretention	1.65	1.32	0.33	\$168,862	6.39	1.02	882.2	9 CBPEE, Bioretention	0%	-	-	-	6.39	1.02	882.29
Mt Vernon Government Center	11/11/2022	-77.076445	38.742194 MTD	0.66	0.35	0.31	\$111,073	2.36	0.35	242.7	6 CBP Retrofits, 0.5" runoff credit	0%	-	-	-	2.36	0.35	242.76
Mt Vernon Government Center	11/11/2022	-77.074400	38.743300 Bioretention	1.47	0.94	0.53	\$181,012	5.30	0.78	656.8	2 CBP Retrofits, 0.5" runoff credit	0%	-	-	-	5.30	0.78	656.82
Crosspointe Pond Improvements	2/1/2023	-77.251923	38.731306 Forebay / Micropools	104.14	32.80	71.34	\$100,000	106.58	10.86	8,549.1	9 CBP Retrofits, ST curve, 0.1" runoff	39%	42.00	4.28	3,368.80	64.58	6.58	5,180.39
			Subtotal:	1,071.30	372.33	698.97	\$5,582,926	1,856.71	198.74	160,988.6	4		730.07	88.28	74,051.47	1,126.64	110.46	86,937.17
			·			•		·	·				Fai	rfax Credit	92.3%	1,039.89	101.95	80,243.01
													Hern	don Credit	4.2%	47.32	4.64	3,651.36
													Vie	nna Credit	3.5%	39.43	3.87	3,042.80

Control Measures Expected to be Implemented During the Next Reporting Period (July 1, 2023 - June 30, 2024):

As reported in the 2017 Annual Report, Fairfax County has completed the control measures in the approved TMDL Action Plan which were over and above the 5% reduction requirement. The County will continue to report additional implemented projects annually. Projects currently in construction include: Hollin Meadows cisterns; Springfield Parking Garage and Sully Community Center manufactured treatment devices; and Ashburton Manors constructed wetlands.

Projects in Addition to Those Reported in the Chesapeake B	ay TMDL Action Plan Completed Ju	uly 1, 2022 to June 30, 2023 (or	previously unreported)

	Substantial				Acres Treated	Impervious	Pervious Acres		Restored Length	Estimated Am	ount of Total Polluta	nt Reduction (lbs/yr)		% Treated Area		uction Provided Areas (lb/yr)	d for Unregulated ·)	Total	Credit Received (lb	/yr)
Project Name	Completion	Longitude	Latitude	Type of Project or BMP	(Ac)	Acres Treated (Ac)	Treated (Ac)	Estimated Cost (\$)	(LF)	TN	TP	TSS	Pollutant Reduction Calculation Method	Outside Regulated Area	TN	TP	TSS	TN	TP	TSS
Construction Complete																				
Cameron Run Tributary @ La Vista Drive	9/9/2022	-77.12145	38.796402	Urban Stream Restoration	121.75	35.70	86.1	\$906,253	907	314	69		CBP Urban Stream Restoration Expert Panel: Protocol 1-BANCS Sediment Load Estimate: 131.86 tons/yr, Sediment Delivery Ratio: 0.0651, Protocol 2 - Restored Length 907 If, Average Stream Bank Width: 10.7 ft	24.9%	17.23	4.26	2,136.41	297.1	65.0	6,447.7
Paul Springs Branch Seg 1 @ Hollin Hills	6/29/2022	-77.0631	38.7601	Urban Stream Restoration	34.24	7.90	26.3	\$1,195,045	886	253	117	14,459	CBP Urban Stream Restoration Expert Panel: Protocol 1 -BANCS Sediment Load Estimate: 222.11 tons/yr, Sediment Delivery Ratio: 0.0651	65.7%	18.50	1.98	1,607.85	234.7	114.6	12,851.5
Paul Springs Branch Seg 2 @ Hollin Hills	6/29/2022	-77.0655	38.7605	Urban Stream Restoration	22.58	5.47	17.1	\$1,195,045	908	573	264	, ,	CBP Urban Stream Restoration Expert Panel: Protocol 1 -BANCS Sediment Load Estimate: 502.43 tons/yr, Sediment Delivery Ratio: 0.0651	100.0%	12.68	1.13	864.22	560.1	262.6	31,844.0
Peyton Run @ Longwood Knolls	6/27/2022	-77.2752778	38.76288889	Urban Stream Restoration	51.17	13.46	37.7	\$3,497,169	2,841	622	246	84,927	CBP Urban Stream Restoration Expert Panel: Protocol 1 - BANCS Sediment Load Estimate: 469.21 tons/yr, Sediment Delivery Ratio: 0.181, Protocol 2 - Restored Length 1992 If Average Stream Bank Width: 15 ft	49.3%	57.80	6.95	5,825.24	564.4	239.4	79,101.8
Piney Run @ Lake Wereowance	1/23/2023	-77.2864	38.983	Urban Stream Restoration	2,601.60	520.32	2,081.3	\$4,212,584	3,267	1,765	578	199,420	CBP Urban Stream Restoration Expert Panel: Protocol 1 -BANCS Sediment Load Estimate: 708.53 tons/yr, Sediment Delivery Ratio: 0.181, Protocol 2 - Restored Length 3267 If. Average Stream Bank Width: 8.8	63.3%	366.16	126.93	99,810.35	1,399.0	451.5	99,610.0
Rolling Creek Way	2/21/2023	-77.17531	38.74366	Regenerative Storm Conveyance	90.50	32.00	58.5	\$1,125,893	1,193	145	67	23,062	CBP Urban Stream Restoration Expert Panel: Protocol 1 -Existing Length: 1193 LF, Average Stream Bank Height: 4 ft, Sediment Delivery Ratio: 0.181	24.2%	19.75	2.41	2,025.75	125.5	64.5	21,035.9
Woodland Stream Drive	1/10/2023	-77.15104	38.78498	Regenerative Storm Conveyance	95.39	5.90	89.5	\$655,982	524	72	33	11,396	CBP Urban Stream Restoration Expert Panel: Protocol 1 -Existing Length: 524 LF, Average Stream Bank Height: 4.5 ft, Sediment Delivery Ratio: 0.181	18.9%	13.56	3.66	2,152.34	58.2	29.4	9,243.2
Crosspointe Pond Outfall	2/1/2023	-77.251917	38.731313	Regenerative Storm Conveyance	104.14	32.80	71.3	\$100,000	147	10	4	1,542	CBP Urban Stream Restoration Expert Panel: Protocol 1 -Existing Length: 147 LF, Average Stream Bank Height: 2.17 ft, Sediment Delivery Ratio: 0.181	0.0%	-	-	-	9.7	4.5	1,541.6
Terra Grande Outfall	6/1/2021	-77.203492	38.73463	Regenerative Storm Conveyance	11.97	3.33	8.6	\$170,465	325	49	23	7,853	CBP Urban Stream Restoration Expert Panel: Protocol 1 -Existing Length: 325 LF, Average Stream Bank Height: 5 ft, Sediment Delivery Ratio: 0.181	15.7%	4.83	0.74	652.40	44.6	22.0	7,200.7
Gunston Corner @ Laurel Hill	1/6/2023	-77.231319	38.710031	Regenerative Storm Conveyance	5.50	2.95	2.6	\$1,072,500	190	45	4	2,943	CBP Urban Stream Restoration Expert Panel: Protocol 4 -Runoff Depth- 1.0232 inches, 10957 cf storage	0.0%	-		-	45.3	4.1	2,942.5
				Subtotal:	3,138.84	659.83	2,479.0	\$14,130,935	11,188.00	3,849	1,406	386,893			510.51	148.07	115,074.54	3,338.72	1,257.61	271,818.88
																airfax Credit	92.3%	3,081.64	1,160.77	250,888.83
															Her/	rndon Credit	4.2%	140.23	52.82	11,416.3

Control Measures Expected to be Implemented During the Next Reporting Period (July 1, 2023 - June 30, 2024):
Fairfax County has completed the control measures in the approved TMDL Action Plan as reported in the 2019 annual report. The County will continue to report additional implemented projects annually. Other stream restoration projects currently in construction include: Crook Branch at Mantua Hills, Rabbit Branch at Collingham Drive, and Accotink Tributary at Danbury Forest.

Structural BMP reductions for single family residential development under one acre from July 1, 2021 through June 30, 2022 (on parcels intersecting the 2023 MS4). These projects were not reported last year while undergoing Quality Control review.

Plan Number	Project Name	Released	Facility Type	SMS	I	Efficiency		Efficiency Source	Area	Impervious	Total P	OC Reduction	ıs (lb/yr)
Flatt Nuttibet	Project Name	Date		Asset ID	TN	TP	TSS		Treated	Area (ac)	TN	TP	TSS
000020-INF-029	WESTMORE GARDENS SEC 2 LOT 28 (DR)	9/28/2021	BIORETENTION BASINS LV 2 NO UNDERGROUND SOIL INFILTRATN	BR1164	0.90	0.90	0.55	VA BMP Clearinghouse for TP & TN; CBP Established Efficiencies - Bioretention C/D soils, underdrain for TSS	0.04	0.04	0.61	0.06	25.77
000113-INF-006	POWHATAN HILLS SEC 3 LOT 11 (DR)	12/29/2021	INFILTRATION PRACTICES LEVEL 2 (PRACTICE 8)	TR1937	0.92	0.93	0.95	VA BMP Clearinghouse for TP & TN; CBP Established Efficiencies - Infiltration Practices w/o Sand, Veg.	0.03	0.03	0.47	0.05	33.38
000211-INF-002	MARIE PERZEL PROPERTY LOT 4 (EPLAN)(SU)	6/29/2022	BIORETENTION FILTERS LEVEL 1 WITH UNDERDRAIN	BR1195	0.64	0.55	0.55	VA BMP Clearinghouse for TP & TN; CBP Established Efficiencies - Bioretention C/D soils, underdrain for TSS	0.03	0.03	0.32	0.03	19.33
000885-INF-002	TOWN AND COUNTRY GARDENS SEC 2 LOT28 (EPLAN)(HM)	12/7/2021	INFILTRATION PRACTICES LEVEL 1 (PRACTICE 8)	TR1938	0.80	0.85	0.95	CBP Established Efficiencies - Infiltration Practices w/o Sand, Veg.	0.24	0.09	2.42	0.18	125.20
000940-INF-007	OLD DOMINION GARDENS SEC 3 LOT 76 (EPLAN)(DR)	11/5/2021	INFILTRATION PRACTICES LEVEL 1 (PRACTICE 8)	TR1886	0.80	0.85	0.95	CBP Established Efficiencies - Infiltration Practices w/o Sand, Veg.	0.27	0.11	2.77	0.21	149.12
001279-INF-058	CRUTCHFIELD LOT 5 (EPLAN) (DR)	10/6/2021	BIORETENTION FILTERS LEVEL 1 WITH UNDERDRAIN	BR1077	0.64	0.55		VA BMP Clearinghouse for TP & TN; CBP Established Efficiencies - Bioretention C/D soils, underdrain for TSS	0.023		0.25	0.02	14.82
001279-INF-058	CRUTCHFIELD LOT 5 (EPLAN) (DR)	10/6/2021	BIORETENTION FILTERS LEVEL 1 WITH UNDERDRAIN	BR1078	0.64	0.55	0.55	VA BMP Clearinghouse for TP & TN; CBP Established Efficiencies - Bioretention C/D soils, underdrain for TSS	0.013	0.013	0.14	0.01	8.37
001279-INF-058	CRUTCHFIELD LOT 5 (EPLAN) (DR)	10/6/2021	BIORETENTION FILTERS LEVEL 1 WITH UNDERDRAIN	BR1079	0.64	0.55	0.55	VA BMP Clearinghouse for TP & TN; CBP Established Efficiencies - Bioretention C/D soils, underdrain for TSS	0.011	0.011	0.12	0.01	7.09
001298-INF-019	ROSEMONT SEC 3 LOT 11 (EPLAN)(DR)	4/11/2022	INFILTRATION PRACTICES LEVEL 1 (PRACTICE 8)	TR1998	0.80	0.85	0.95	CBP Established Efficiencies - Infiltration Practices w/o Sand, Veg.	0.0355	0.0252	0.42	0.04	29.76
001327-INF-006	DOWNSCREST SEC 1 LOT 2 [DR]	5/17/2022	INFILTRATION PRACTICES LEVEL 1 (PRACTICE 8)	TR1982	0.80	0.85		CBP Established Efficiencies - Infiltration Practices w/o Sand, Veg.	0.155	0.1	1.79	0.16	120.46
001502-INF-001	OAKTON RIDGE DEVELOPMENT LLC LOT 1 (EPLAN) [PR]	2/3/2022	MICRO-BIORETENTION (RAINGARDENS) LEVEL 2	BR1113	0.90			VA BMP Clearinghouse for TP & TN; CBP Established Efficiencies - Bioretention C/D soils, underdrain for TSS	0.13		1.67	0.14	56.37
001502-INF-003	WAPLES MILL ROAD LOT A (EPLAN)[PR]	6/29/2022	BIORETENTION FILTERS LEVEL 1 WITH UNDERDRAIN	BR1185	0.64	0.55	0.55	VA BMP Clearinghouse for TP & TN; CBP Established Efficiencies - Bioretention C/D soils, underdrain for TSS	0.04	0.04	0.43	0.04	25.77
001555-INF-006	COLLINGWOOD MANOR BLK D LOT 16 (EPLAN)(MV)	4/11/2022	INFILTRATION PRACTICES LEVEL 2 (PRACTICE 8)	TR1974	0.92	0.93	0.95	VA BMP Clearinghouse for TP & TN; CBP Established Efficiencies - Infiltration Practices w/o Sand, Veg.	0.0396	0.0248	0.52	0.04	30.07
001555-INF-007	COLLINGWOOD MANOR BLK D LT 17 (EPLAN)(MV)	4/11/2022	INFILTRATION PRACTICES LEVEL 2 (PRACTICE 8)	TR1981	0.92	0.93	0.95	VA BMP Clearinghouse for TP & TN; CBP Established Efficiencies - Infiltration Practices w/o Sand, Veg.	0.0536	0.0233	0.64	0.05	30.99
001603-INF-015	MARLBORO ESTATES SEC 3 LOT 23 (EPLAN)(DR)	11/5/2021	2.I. TO STORMWATER PLANTER (URBAN BIORETENTION) (SPEC #9, APPENDIX A)	BR1083	0.64	0.55	0.55	VA BMP Clearinghouse for TP & TN; CBP Established Efficiencies - Bioretention C/D soils, underdrain for TSS	0.03	0.03	0.32	0.03	19.33
001603-INF-016	MARLBORO ESTATES SEC 3 LOT 43 (EPLAN)(DR)	12/22/2021	INFILTRATION PRACTICES LEVEL 2 (PRACTICE 8)	TR1935	0.92	0.93	0.95	VA BMP Clearinghouse for TP & TN; CBP Established Efficiencies - Infiltration Practices w/o Sand, Veg.	0.1	0.04	1.18	0.08	54.53
002123-INF-002	FENWICK PARK LT 11 (EPLAN)(PR)	5/26/2022	MICRO-BIORETENTION (RAINGARDENS) LEVEL 1	BR1140	0.64	0.55	0.55	VA BMP Clearinghouse for TP & TN; CBP Established Efficiencies - Bioretention C/D soils, underdrain for TSS	0.0735	0.0435	0.66	0.05	30.92
002166-INF-008	REDDFIELD LOT 7 (EPLAN) (DR)	2/3/2022	INFILTRATION PRACTICES LEVEL 2 (PRACTICE 8)	TR2012	0.92	0.93	0.95	VA BMP Clearinghouse for TP & TN; CBP Established Efficiencies - Infiltration Practices w/o Sand, Veg.	0.1	0.03	1.11	0.07	45.07
002271-INF-002	LEWINSVILLE LOT 33 (EPLAN)(DR)	2/3/2022	INFILTRATION PRACTICES LEVEL 2 (PRACTICE 8)	TR1963	0.92	0.93	0.95	VA BMP Clearinghouse for TP & TN; CBP Established Efficiencies - Infiltration Practices w/o Sand, Veg.	0.05	0.05	0.78	0.08	55.64
002286-INF-003	LEELAND PARK LT 4 SEC 2 (EPLAN)(DR)	3/30/2022	INFILTRATION PRACTICES LEVEL 2 (PRACTICE 8)	TR1962	0.92	0.93	0.95	VA BMP Clearinghouse for TP & TN; CBP Established Efficiencies - Infiltration Practices w/o Sand, Veg.	0.0159	0.0159	0.25	0.02	17.69
002367-INF-027	LANGLEY MANOR SEC 1 LOT 12 (DR)	9/8/2021	BIORETENTION BASINS LV 2 NO UNDERGROUND SOIL INFILTRATN	BR1111	0.90	0.90	0.55	VA BMP Clearinghouse for TP & TN; CBP Established Efficiencies - Bioretention C/D soils, underdrain for TSS	0.098	0.03	1.07	0.07	25.90
002418-INF-001	SPRING SIDE LOT 4A (EPLAN) (DR)	2/24/2022	BIORETENTION FILTERS LEVEL 1 WITH UNDERDRAIN	BR1117	0.64	0.55	0.55	VA BMP Clearinghouse for TP & TN; CBP Established Efficiencies - Bioretention C/D soils, underdrain for TSS	0.01	0.01	0.11	0.01	6.44
002418-INF-001	SPRING SIDE LOT 4A (EPLAN) (DR)	2/24/2022	BIORETENTION FILTERS LEVEL 1 WITH UNDERDRAIN	BR1118	0.64	0.55	0.55	VA BMP Clearinghouse for TP & TN; CBP Established Efficiencies - Bioretention C/D soils, underdrain for TSS	0.01	0.01	0.11	0.01	6.44
002908-INF-018	GRASS RIDGE SEC 3 BLK 4 LOT 6 (DR)	10/27/2021	INFILTRATION PRACTICES LEVEL 2 (PRACTICE 8)	TR1940	0.92	0.93	0.95	VA BMP Clearinghouse for TP & TN; CBP Established Efficiencies - Infiltration Practices w/o Sand, Veg.	0.0413	0.0344	0.60	0.05	39.43
002908-INF-020	HILLSIDE MANOR LOT 33 (EPLAN) (DR)	7/14/2021	INFILTRATION PRACTICES LEVEL 2 (PRACTICE 8)	TR1915	0.92	0.93	0.95	VA BMP Clearinghouse for TP & TN; CBP Established Efficiencies - Infiltration Practices w/o Sand, Veg.	0.0774	0.034	0.93	0.07	45.08
003176-INF-007	CHESTERBROOK SEC 2 LOT 105 (EPLAN) (DR)	5/26/2022	BIORETENTION FILTERS LEVEL 1 WITH UNDERDRAIN	BR1148	0.64	0.55	0.55	VA BMP Clearinghouse for TP & TN; CBP Established Efficiencies - Bioretention C/D soils, underdrain for TSS	0.01	0.01	0.11	0.01	6.44
003218-INF-026	HORVATH LOT 3 & ODERICKS CORNER PCL A (DR)	9/8/2021	INFILTRATION PRACTICES LEVEL 2 (PRACTICE 8)	TR1924	0.92	0.93	0.95	VA BMP Clearinghouse for TP & TN; CBP Established Efficiencies - Infiltration Practices w/o Sand, Veg.	1	0.48	12.26	0.92	620.97
003482-INF-007	ENOLA LOT 3 (PR)	6/15/2022	BIORETENTION FILTERS LEVEL 1 WITH UNDERDRAIN	BR1152	0.64	0.55	0.55	VA BMP Clearinghouse for TP & TN; CBP Established Efficiencies - Bioretention C/D soils, underdrain for TSS	0.03	0.03	0.32	0.03	19.33
003766-INF-008	OAK VALLEY ESTATES LOT 10 (EPLAN) (PR)	10/27/2021	INFILTRATION PRACTICES LEVEL 2 (PRACTICE 8)	TR1943	0.92	0.93	0.95	VA BMP Clearinghouse for TP & TN; CBP Established Efficiencies - Infiltration Practices w/o Sand, Veg.	0.19	0.03	1.95	0.11	60.10

Plan Number	Project Name	Released Date	Facility Type	SMS Asset ID		Efficiency TP	TSS	Efficiency Source	Area Treated	Impervious Area (ac)	Total Po	OC Reduction	ns (lb/yr) TSS
003948-INF-006	CHESTERBROOK WOODS SEC 1 LOT 314A (DR)	7/21/2021	INFILTRATION PRACTICES LEVEL 2 (PRACTICE 8)	TR1875	0.92			VA BMP Clearinghouse for TP & TN; CBP Established Efficiencies - Infiltration Practices w/o Sand, Veg.	0.064	0.064	0.99	0.10	71.22
003948-INF-007	CHESTERBROOK WOODS SEC 1 LOT 309E (DR)	9/29/2021	BIORETENTION FILTERS LEVEL 2 WITH UNDERDRAIN	BR1187	0.90	0.90	0.55	VA BMP Clearinghouse for TP & TN; CBP Established Efficiencies - Bioretention C/D soils, underdrain for TSS	0.014	0.014	0.21	0.02	9.02
003948-INF-007	CHESTERBROOK WOODS SEC 1 LOT 309E (DR)	9/29/2021	BIORETENTION FILTERS LEVEL 2 WITH UNDERDRAIN	BR1188	0.90	0.90	0.55	VA BMP Clearinghouse for TP & TN; CBP Established Efficiencies - Bioretention C/D soils, underdrain for TSS	0.012	0.012	0.18	0.02	7.73
003948-INF-007	CHESTERBROOK WOODS SEC 1 LOT 309E (DR)	9/29/2021	BIORETENTION FILTERS LEVEL 2 WITH UNDERDRAIN	BR1189	0.90	0.90	0.55	VA BMP Clearinghouse for TP & TN; CBP Established Efficiencies - Bioretention C/D soils, underdrain for TSS	0.016	0.016	0.24	0.02	10.31
004285-INF-034	MCLEAN MANOR SEC 4 LOT 114 (DR)	12/14/2021	MICRO INFILTRATION LEVEL 2 (250-2500 SQ FT)	TR1891	0.92	0.93	0.95	VA BMP Clearinghouse for TP & TN; CBP Established Efficiencies - Infiltration Practices w/o Sand, Veg.	0.06	0.04	0.81	0.07	47.85
004285-INF-038	MCLEAN MANOR SEC 2 LOT 34 (EPLAN) (DR)	3/4/2022	INFILTRATION PRACTICES LEVEL 2 (PRACTICE 8)	TR1967	0.92	0.93	0.95	VA BMP Clearinghouse for TP & TN; CBP Established Efficiencies - Infiltration Practices w/o Sand, Veg.	0.05	0.05	0.78	0.08	55.64
004285-INF-039	MCLEAN MANOR SEC 2 LOT 22 (DR)	12/7/2021	2.I. TO STORMWATER PLANTER (URBAN BIORETENTION) (SPEC #9, APPENDIX A)	BR1102	0.64	0.55	0.55	VA BMP Clearinghouse for TP & TN; CBP Established Efficiencies - Bioretention C/D soils, underdrain for TSS	0.02	0.22	1.08	0.15	122.39
004317-INF-011	SPRINGDALE LOT 5 [MA]	6/8/2022	BIORETENTION FILTERS LEVEL 1 WITH UNDERDRAIN	BR1146	0.64			VA BMP Clearinghouse for TP & TN; CBP Established Efficiencies - Bioretention C/D soils, underdrain for TSS	0.552		3.76	0.16	78.78
004317-INF-013	FRANKLYN LOT 3 (EPLAN) (MA)	11/5/2021	INFILTRATION PRACTICES LEVEL 1 (PRACTICE 8)	TR1887	0.80	0.85	0.95	CBP Established Efficiencies - Infiltration Practices w/o Sand, Veg.	0.0387	0.0346	0.50	0.05	39.19
004342-INF-025	BROOKHAVEN BLK 3 LOT 2 (EPLAN)(DR)	6/30/2022	INFILTRATION PRACTICES LEVEL 1 (PRACTICE 8)	TR2007	0.80			CBP Established Efficiencies - Infiltration Practices w/o Sand, Veg.	0.1287	0.11	1.63	0.16	125.53
004886-INF-006	FRANKLIN PARK PT BLOCK 9 (EPLAN) (DR)	9/15/2021	INFILTRATION PRACTICES LEVEL 2 (PRACTICE 8)	TR2010	0.92			VA BMP Clearinghouse for TP & TN; CBP Established Efficiencies - Infiltration Practices w/o Sand, Veg.	1.35		14.26	0.83	490.27
005134-INF-227	PIMMIT HILLS SEC 7 LOT 252 (EPLAN) (DR)	9/8/2021	BIORETENTION FILTERS LEVEL 1 WITH UNDERDRAIN	BR1183	0.64			VA BMP Clearinghouse for TP & TN; CBP Established Efficiencies - Bioretention C/D soils, underdrain for TSS	0.0205	0.0205	0.22	0.02	13.21
005134-INF-227	PIMMIT HILLS SEC 7 LOT 252 (EPLAN) (DR)	9/8/2021	BIORETENTION FILTERS LEVEL 1 WITH UNDERDRAIN	BR1184	0.64			VA BMP Clearinghouse for TP & TN; CBP Established Efficiencies - Bioretention C/D soils, underdrain for TSS	0.0164	0.0164	0.18	0.01	10.57
005134-INF-229	PIMMIT HILLS SEC 3 LOT 62 (EPLAN)(DR)	7/14/2021	BIORETENTION FILTERS LEVEL 1 WITH UNDERDRAIN	BR1063	0.64			VA BMP Clearinghouse for TP & TN; CBP Established Efficiencies - Bioretention C/D soils, underdrain for TSS	0.03		0.32	0.03	19.33
005134-INF-230	PIMMIT HILLS SEC 6 LOT 146 (EPLAN) (DR)	9/29/2021	INFILTRATION PRACTICES LEVEL 2 (PRACTICE 8)	TR1926	0.92		0.95	VA BMP Clearinghouse for TP & TN; CBP Established Efficiencies - Infiltration Practices w/o Sand, Veg.	0.091	0.0444	1.12	0.08	57.19
005134-INF-232	PIMMIT HILLS SEC 2 BLK K LOT 8 (EPLAN)(DR)	2/3/2022	INFILTRATION PRACTICES LEVEL 1 (PRACTICE 8)	TR1948	0.80			CBP Established Efficiencies - Infiltration Practices w/o Sand, Veg.	0.09		0.89	0.06	43.40
005134-INF-241	PIMMIT HILLS SEC 7 LOT 289 (EPLAN)(DR)	3/4/2022	BIORETENTION BASINS LV 1 NO UNDERGROUND SOIL INFILTRATN	BR1174	0.64			VA BMP Clearinghouse for TP & TN; CBP Established Efficiencies - Bioretention C/D soils, underdrain for TSS	0.047		0.39	0.02	15.50
005134-INF-242	PIMMIT HILLS SEC 7 LOT 196 (EPLAN)(DR)	2/24/2022	BIORETENTION FILTERS LEVEL 1 WITH UNDERDRAIN	BR1128	0.64			VA BMP Clearinghouse for TP & TN; CBP Established Efficiencies - Bioretention C/D soils, underdrain for TSS	0.0219	0.0219	0.24	0.02	14.11
005134-INF-253	PIMMIT HILLS SEC 7 LOT 232 (EPLAN) (DR)	6/15/2022	INFILTRATION PRACTICES LEVEL 1 (PRACTICE 8)	TR1985	0.80	-		CBP Established Efficiencies - Infiltration Practices w/o Sand, Veg.	0.11		1.27	0.11	84.57
005134-INF-254	PIMMIT HILLS SEC 5 LOT 58 (EPLAN)(DR)	3/4/2022	INFILTRATION PRACTICES LEVEL 2 (PRACTICE 8)	TR1950	0.92			VA BMP Clearinghouse for TP & TN; CBP Established Efficiencies - Infiltration Practices w/o Sand, Veg.	0.0471	0.0344	0.65	0.06	40.40
005134-INF-219	PIMMIT HILLS SEC 7 LOT 193 (EPLAN) (DR)	7/21/2021	BIORETENTION FILTERS LEVEL 1 WITH UNDERDRAIN	BR1064	0.64			VA BMP Clearinghouse for TP & TN; CBP Established Efficiencies - Bioretention C/D soils, underdrain for TSS	0.0493		0.53	0.04	31.76
005134-INF-245	PIMMIT HILLS SEC 7 LOT 221 (EPLAN) (DR)	9/29/2021	BIORETENTION FILTERS LEVEL 1 WITH UNDERDRAIN	BR1068	0.64			VA BMP Clearinghouse for TP & TN; CBP Established Efficiencies - Bioretention C/D soils, underdrain for TSS	0.01		0.11	0.01	6.44
005134-INF-249	PIMMIT HILLS SEC 7 LOT 153 (EPLAN)(DR)	3/4/2022	2.I. TO STORMWATER PLANTER (URBAN BIORETENTION) (SPEC #9, APPENDIX A)	BR1124	0.64			VA BMP Clearinghouse for TP & TN; CBP Established Efficiencies - Bioretention C/D soils, underdrain for TSS	0.01		0.11	0.01	6.44
005253-INF-057	SALONA VILLAGE SEC 3 LOT 6 (DR)	5/12/2022	INFILTRATION PRACTICES LEVEL 1 (PRACTICE 8)	TR1987	0.80			CBP Established Efficiencies - Infiltration Practices w/o Sand, Veg.	0.07		0.94	0.10	77.89
005253-INF-059	SALONA VILLAGE SEC 7 LOT 23 (EPLAN) (DR)	9/29/2021	INFILTRATION PRACTICES LEVEL 2 (PRACTICE 8)	TR1925	0.92			VA BMP Clearinghouse for TP & TN; CBP Established Efficiencies - Infiltration Practices w/o Sand, Veg.	0.062799	0.062799	0.97	0.09	69.88
005318-INF-002	SPRINGFIELD FOREST SEC 2 LOT 73 (EPLAN) (LE)	7/14/2021	INFILTRATION PRACTICES LEVEL 2 (PRACTICE 8)	TR1919	0.92			VA BMP Clearinghouse for TP & TN; CBP Established Efficiencies - Infiltration Practices w/o Sand, Veg.	0.17		1.95	0.13	85.14
005349-INF-006	GUM SPRINGS LOT 13A (MV)	12/29/2021	BIORETENTION BASIN	BR1036	0.42			CBP, Retrofit Curves - RR; 0.5" Runoff Depth per Fairfax County PFM	0.488		2.53	0.20	134.95
005406-INF-004	CHESTERBRK WOODS BRIGGS HOPPERS SEC 3 LOT 27(EPLAN	2/10/2022	BIORETENTION FILTERS LEVEL 1 WITH UNDERDRAIN	BR1132	0.64			VA BMP Clearinghouse for TP & TN; CBP Established Efficiencies - Bioretention C/D soils, underdrain for TSS	0.01		0.11	0.01	6.44
005735-INF-015	KENBARGAN LOT 8 (EPLAN) (DR)		INFILTRATION PRACTICES LEVEL 2 (PRACTICE 8)	TR1921	0.92			VA BMP Clearinghouse for TP & TN; CBP Established Efficiencies - Infiltration Practices w/o Sand, Veg.	0.0664	0.0664	1.03	0.10	73.89
006583-INF-002	WESTVIEW HILLS LOT 338 (EPLAN) (BR)	12/7/2021	INFILTRATION PRACTICES LEVEL 2 (PRACTICE 8)	TR1944	0.92			VA BMP Clearinghouse for TP & TN; CBP Established Efficiencies - Infiltration Practices w/o Sand, Veg.	0.05		0.78	0.08	55.64
007016-INF-006	FORESTVILLE ESTATES SEC 2 LOT 7 (EPLAN)(DR)	11/5/2021	INFILTRATION PRACTICES LEVEL 2 (PRACTICE 8)	TR1885	0.92			VA BMP Clearinghouse for TP & TN; CBP Established Efficiencies - Infiltration Practices w/o Sand, Veg.	0.33		3.74	0.25	159.15
007096-INF-035	LANGLEY FOREST SEC 5 LOT 21 (DR)	10/7/2021	INFILTRATION PRACTICES LEVEL 1 (PRACTICE 8)	TR1918	0.80			CBP Established Efficiencies - Infiltration Practices w/o Sand, Veg.	0.17		2.13	0.20	160.80
007096-INF-046	LANGLEY FOREST SEC 5 LOT 4 (DR)	4/28/2022	BIORETENTION FILTERS LEVEL 1 WITH UNDERDRAIN	BR1162	0.64	0.55	0.55	VA BMP Clearinghouse for TP & TN; CBP Established Efficiencies - Bioretention C/D soils, underdrain for TSS	0.0512	0.0271	0.45	0.03	19.79

Plan Number	Project Name	Released Date	Facility Type	SMS Asset ID		Efficiency TP	TSS	Efficiency Source	Area Treated	Impervious Area (ac)	Total P	OC Reduction	ns (lb/yr) TSS
007096-INF-046	LANGLEY FOREST SEC 5 LOT 4 (DR)	4/28/2022	BIORETENTION FILTERS LEVEL 1 WITH UNDERDRAIN	BR1163	0.64			VA BMP Clearinghouse for TP & TN; CBP Established Efficiencies - Bioretention C/D soils, underdrain for TSS	0.0537	0.0288	0.47	0.03	20.96
007268-INF-003	MACINTOSH ESTATES LOT 3 (DR)	7/27/2021	INFILTRATION PRACTICES LEVEL 2 (PRACTICE 8)	TR1903	0.92	0.93	0.95	VA BMP Clearinghouse for TP & TN; CBP Established Efficiencies - Infiltration Practices w/o Sand, Veg.	0.12	0.1	1.74	0.16	114.62
007333-INF-018	HILLSIDE MANOR LOT 14 (DR)	10/7/2021	BIORETENTION BASINS LV 1 NO UNDERGROUND SOIL INFILTRATN	BR1092	0.64	0.55	0.55	VA BMP Clearinghouse for TP & TN; CBP Established Efficiencies - Bioretention C/D soils, underdrain for TSS	0.1306	0.0538	1.08	0.07	42.09
007913-INF-006	SIMPSON & MAYS 1ST ADDN TO CHESTERBROOK WDS LOT 23	3/30/2022	INFILTRATION PRACTICES LEVEL 1 (PRACTICE 8)	TR1979	0.80	0.85	0.95	CBP Established Efficiencies - Infiltration Practices w/o Sand, Veg.	0.2061	0.134	2.39	0.21	161.15
007986-INF-003	MCLEAN MANOR SEC 1 LOT 1 (DR)	10/27/2021	INFILTRATION PRACTICES LEVEL 1 (PRACTICE 8)	TR1942	0.80	0.85	0.95	CBP Established Efficiencies - Infiltration Practices w/o Sand, Veg.	0.1	0.06	1.13	0.10	73.45
008617-INF-008	LITTLE VIENNA ESTATES SEC 1 LOT 27 (EPLAN) (HM)	4/11/2022	INFILTRATION PRACTICES LEVEL 2 (PRACTICE 8)	TR1990	0.92	0.93	0.95	VA BMP Clearinghouse for TP & TN; CBP Established Efficiencies - Infiltration Practices w/o Sand, Veg.	0.1128	0.0849	1.58	0.14	99.13
009176-INF-038	FRANKLIN PARK BLK 5 LTS 41, 42, 43 (EPLAN) (DR)	3/18/2022	INFILTRATION PRACTICES LEVEL 1 (PRACTICE 8)	TR1999	0.80	_		CBP Established Efficiencies - Infiltration Practices w/o Sand, Veg.	0.17	0.1	1.91	0.16	122.97
009176-INF-039	FRANKLIN PARK BLK 17 LOT 5 (EPLAN) (DR)	7/14/2021	INFILTRATION PRACTICES LEVEL 2 (PRACTICE 8)	TR1916	0.92	0.93		VA BMP Clearinghouse for TP & TN; CBP Established Efficiencies - Infiltration Practices w/o Sand, Veg.	0.0781	0.0781	1.21	0.12	86.91
009649-INF-043	GARFIELD PARK SEC 1A LOT 157 (EPLAN) (DR)	3/30/2022	INFILTRATION PRACTICES LEVEL 2 (PRACTICE 8)	TR1973	0.92	0.93		VA BMP Clearinghouse for TP & TN; CBP Established Efficiencies - Infiltration Practices w/o Sand, Veg.	0.11	0.06	1.39	0.11	75.12
009716-INF-028	GRASS RIDGE SEC 1 BLK 2 LT 4 (EPLAN)(DR)	5/12/2022	BIORETENTION FILTERS LEVEL 1 WITH UNDERDRAIN	BR1161	0.64	0.55	0.55	VA BMP Clearinghouse for TP & TN; CBP Established Efficiencies - Bioretention C/D soils, underdrain for TSS	0.06	0.06	0.65	0.05	38.65
012784-INF-007	BEVERLY MANOR BLK B LOTS 23 & 24 (EPLAN)(DR)	12/9/2021	2.I. TO STORMWATER PLANTER (URBAN BIORETENTION) (SPEC #9, APPENDIX A)	BR1087	0.64	0.55	0.55	VA BMP Clearinghouse for TP & TN; CBP Established Efficiencies - Bioretention C/D soils, underdrain for TSS	0.01	0.01	0.11	0.01	6.44
012784-INF-007	BEVERLY MANOR BLK B LOTS 23 & 24 (EPLAN)(DR)	12/9/2021	2.I. TO STORMWATER PLANTER (URBAN BIORETENTION) (SPEC #9, APPENDIX A)	BR1088	0.64	0.55	0.55	VA BMP Clearinghouse for TP & TN; CBP Established Efficiencies - Bioretention C/D soils, underdrain for TSS	0.01	0.01	0.11	0.01	6.44
012784-INF-008	BEVERLY MANOR BLK B LOTS 21 & 22 (EPLAN)(DR)	12/14/2021	2.I. TO STORMWATER PLANTER (URBAN BIORETENTION) (SPEC #9, APPENDIX A)	BR1089	0.64	0.55	0.55	VA BMP Clearinghouse for TP & TN; CBP Established Efficiencies - Bioretention C/D soils, underdrain for TSS	0.01	0.01	0.11	0.01	6.44
012784-INF-008	BEVERLY MANOR BLK B LOTS 21 & 22 (EPLAN)(DR)	12/14/2021	2.I. TO STORMWATER PLANTER (URBAN BIORETENTION) (SPEC #9, APPENDIX A)	BR1090	0.64	0.55	0.55	VA BMP Clearinghouse for TP & TN; CBP Established Efficiencies - Bioretention C/D soils, underdrain for TSS	0.01	0.01	0.11	0.01	6.44
013236-INF-006	EL NIDO ESTATES SEC 2 LOT 7 (EPLAN)(DR)	11/5/2021	BIORETENTION FILTERS LEVEL 1 WITH UNDERDRAIN	BR1094	0.64	0.55	0.55	VA BMP Clearinghouse for TP & TN; CBP Established Efficiencies - Bioretention C/D soils, underdrain for TSS	0.04	0.04	0.43	0.04	25.77
013308-INF-008	KENT GARDENS SEC 1 LOT 18 (EPLAN)(DR)	8/11/2021	BIORETENTION FILTERS LEVEL 1 WITH UNDERDRAIN	BR1060	0.64	0.55	0.55	VA BMP Clearinghouse for TP & TN; CBP Established Efficiencies - Bioretention C/D soils, underdrain for TSS	0.052	0.052	0.56	0.05	33.50
013857-INF-024	BROYHILL LANGLEY ESTATES SEC 1 LOT 55 (DR)	7/14/2021	BIORETENTION BASINS LV 2 NO UNDERGROUND SOIL INFILTRATN	BR1059	0.90	0.90	0.55	VA BMP Clearinghouse for TP & TN; CBP Established Efficiencies - Bioretention C/D soils, underdrain for TSS	0.1	0.04	1.15	0.08	31.57
013857-INF-026	BROYHILL LANGLEY ESTATES SEC 1 LOT 40 (EPLAN) (DR)	11/17/2021	BIORETENTION FILTERS LEVEL 1 WITH UNDERDRAIN	BR1084	0.64	0.55	0.55	VA BMP Clearinghouse for TP & TN; CBP Established Efficiencies - Bioretention C/D soils, underdrain for TSS	0.04	0.04	0.43	0.04	25.77
015014-INF-004	MARLBORO ESTATE SEC 3 LOT 38 (EPLAN(DR)	5/12/2022	INFILTRATION PRACTICES LEVEL 2 (PRACTICE 8)	TR1984	0.92	0.93	0.95	VA BMP Clearinghouse for TP & TN; CBP Established Efficiencies - Infiltration Practices w/o Sand, Veg.	0.02	0.02	0.31	0.03	22.26
020334-INF-008	POPLAR HEIGHTS SEC 4 LT 80 [PR]	5/26/2022	BIORETENTION BASINS LV 2 NO UNDERGROUND SOIL INFILTRATN	BR1155	0.90	0.90	0.55	VA BMP Clearinghouse for TP & TN; CBP Established Efficiencies - Bioretention C/D soils, underdrain for TSS	0.05	0.03	0.64	0.05	21.26
024130-INF-015	TREMONT GARDENS LOT 119 (EPLAN)(PR)	2/4/2022	BIORETENTION FILTERS LEVEL 1 WITH UNDERDRAIN	BR1115	0.64	0.55	0.55	VA BMP Clearinghouse for TP & TN; CBP Established Efficiencies - Bioretention C/D soils, underdrain for TSS	0.0361	0.0361	0.39	0.03	23.26
024130-INF-015	TREMONT GARDENS LOT 119 (EPLAN)(PR)	2/4/2022	BIORETENTION FILTERS LEVEL 1 WITH UNDERDRAIN	BR1116	0.64	0.55	0.55	VA BMP Clearinghouse for TP & TN; CBP Established Efficiencies - Bioretention C/D soils, underdrain for TSS	0.0208	0.0208	0.22	0.02	13.40
024541-INF-002	TWINMILL LOT 44 [SU]	5/26/2022	INFILTRATION PRACTICES LEVEL 1 (PRACTICE 8)	TR1988	0.80			CBP Established Efficiencies - Infiltration Practices w/o Sand, Veg.	0.08	0.08	1.08	0.11	89.02
024695-INF-002	WEST GRASS RIDGE SEC 2 BLK 5 LOT 2 (DR)	8/25/2021	MICRO-BIORETENTION (RAINGARDENS) LEVEL 2	BR1058	0.90	0.90		VA BMP Clearinghouse for TP & TN; CBP Established Efficiencies - Bioretention C/D soils, underdrain for TSS	0.07	0.06	1.00	0.09	39.62
024808-INF-011	DEVON PARK SECTION 3 LOT 28 (EPLAN)(DR)	8/25/2021	INFILTRATION PRACTICES LEVEL 1 (PRACTICE 8)	TR1914	0.80			CBP Established Efficiencies - Infiltration Practices w/o Sand, Veg.	0.18	0.064	1.80	0.13	90.59
024881-INF-009	ROSEMONT SEC 5 LOT 51 (EPLAN) (DR)	9/8/2021	INFILTRATION PRACTICES LEVEL 2 (PRACTICE 8)	TR1912	0.92			VA BMP Clearinghouse for TP & TN; CBP Established Efficiencies - Infiltration Practices w/o Sand, Veg.	0.08	0.03	0.93	0.06	41.73
024881-INF-011	ROSEMONT SEC 5 LOT 9 (EPLAN) (DR)	8/11/2021	INFILTRATION PRACTICES LEVEL 1 (PRACTICE 8)	TR1910	0.80			CBP Established Efficiencies - Infiltration Practices w/o Sand, Veg.	0.03	0.02	0.35	0.03	23.93
024881-INF-010	ROSEMONT SEC 5 LOT 37 (EPLAN) (DR)	9/8/2021	INFILTRATION PRACTICES LEVEL 2 (PRACTICE 8)	TR1911	0.92			VA BMP Clearinghouse for TP & TN; CBP Established Efficiencies - Infiltration Practices w/o Sand, Veg.	0.0717	0.0717	1.11	0.11	79.78
024999-INF-004	TIBURON SEC 1 LOT 51 (EPLAN)(HM)	7/21/2021	BIORETENTION FILTERS LEVEL 1 WITH UNDERDRAIN	BR1062	0.64			VA BMP Clearinghouse for TP & TN; CBP Established Efficiencies - Bioretention C/D soils, underdrain for TSS	0.0382	0.0382	0.41	0.03	24.61
025282-INF-003	CHESTERBROOK SEC 2 LOT 119 (EPLAN)(DR)	6/8/2022	INFILTRATION PRACTICES LEVEL 2 (PRACTICE 8)	TR1995	0.92			VA BMP Clearinghouse for TP & TN; CBP Established Efficiencies - Infiltration Practices w/o Sand, Veg.	0.0228	0.02	0.34	0.03	22.72
025318-INF-003	ADA GROVE LOT 6 (EPLAN)(DR)		INFILTRATION PRACTICES LEVEL 1 (PRACTICE 8)	TR1884	0.80			CBP Established Efficiencies - Infiltration Practices w/o Sand, Veg.	0.12	0.03	1.13	0.07	48.41
025582-INF-002	NEAR FRANKLIN PARK 11794 SF IN ARLINGTON (EPLAN)	5/12/2022	BIORETENTION FILTERS LEVEL 1 WITH UNDERDRAIN	BR1154	0.64	0.55	0.55	VA BMP Clearinghouse for TP & TN; CBP Established Efficiencies - Bioretention C/D soils, underdrain for TSS	0.1803	0.1416	1.78	0.13	94.96

Plan Number	Duginat Nama	Released	Facility Type	SMS	SMS Efficiency		,	Efficiency Source	Area	Impervious	Total PO	C Reductio	ns (lb/yr)
Plan Number	Project Name	Date		Asset ID	TN	TP	TSS		Treated	Area (ac)	TN	TP	TSS
025601-INF-007	TIBURON SEC 2 LOT 351 (EPLAN)(PR)	12/23/2021	INFILTRATION PRACTICES LEVEL 2 (PRACTICE 8)	TR1939	0.92	0.93	0.95	VA BMP Clearinghouse for TP & TN; CBP Established Efficiencies -	0.034	0.034	0.53	0.05	37.83
								Infiltration Practices w/o Sand, Veg.					
025769-INF-005	BROYHILL GLEN GARY PARK SEC 2 LOT 15 (EPLAN)(DR)	10/27/2021	BIORETENTION FILTERS LEVEL 1 WITH UNDERDRAIN	BR1081	0.64	0.55	0.55	VA BMP Clearinghouse for TP & TN; CBP Established Efficiencies -	0.02	0.02	0.22	0.02	12.88
								Bioretention C/D soils, underdrain for TSS					
025769-INF-005	BROYHILL GLEN GARY PARK SEC 2 LOT 15 (EPLAN)(DR)	10/27/2021	BIORETENTION FILTERS LEVEL 1 WITH UNDERDRAIN	BR1082	0.64	0.55	0.55	VA BMP Clearinghouse for TP & TN; CBP Established Efficiencies -	0.01	0.01	0.11	0.01	6.44
								Bioretention C/D soils, underdrain for TSS					
025850-INF-002	BEACON HILL SEC 1 LOT 7 (DR)	12/7/2021	BIORETENTION BASINS LV 2 NO UNDERGROUND SOIL	BR1086	0.90	0.90	0.55	VA BMP Clearinghouse for TP & TN; CBP Established Efficiencies -	0.1	0.07	1.33	0.11	48.00
			INFILTRATN					Bioretention C/D soils, underdrain for TSS					
025913-INF-005	POPLAR HEIGHTS SEC 7 LOT 7 (EPLAN) (PR)	12/7/2021	GRASS CHANNEL (PR 3) ALT TO CURB AND GUTTER	VS0062	0.44	0.41	0.55	VA BMP Clearinghouse for TP & TN; CBP Established Efficiencies -	0.2047	0.0833	1.16	0.08	65.40
								Vegetated Open Channels C/D soils, no underdrain					
025913-INF-005	POPLAR HEIGHTS SEC 7 LOT 7 (EPLAN) (PR)	12/7/2021	GRASS CHANNEL (PR 3) ALT TO CURB AND GUTTER	VS0063	0.44	0.41	0.55	VA BMP Clearinghouse for TP & TN; CBP Established Efficiencies -	0.0724	0.0231	0.39	0.02	19.65
								Vegetated Open Channels C/D soils, no underdrain					
025979-INF-002	DUNN LORING WOODS SEC 2 BLK Q LOT 17 (PR)	4/28/2022	INFILTRATION PRACTICES LEVEL 1 (PRACTICE 8)	TR1983	0.80	0.85	0.95	CBP Established Efficiencies - Infiltration Practices w/o Sand, Veg.	0.0985	0.0346	0.98	0.07	49.17
		•				•	•	2023 Single Family	Credit for Stru	ictural BMPs:	112.20	8.65	5,826.57
				2023	Single Fa	mily Cred	it for Nu	trient Credit Purchases (this data is being reviewed and will be reported	in the next an	nual report):	-	-	_
								Total 2023 Credi	it for Single Fai	mily < 1 acre:	112.20	8.65	5,826.57

Septic Conversions from July 1, 2022 to June 30, 2023 (or previously unreported)

List includes parcels that intersect the FY23 MS4 Service Area

PIN	Street Name			Type (Residential or Commercial)
0662 01 0017	BRADDOCK	RD	12504	R
0381 03 0012	LAUREL RIDGE	RD	2231	R
0472 04 0001	CHAIN BRIDGE	RD	2903	R

Reduction from Residential Septic Conversions:

TN Edge of Stream Loading		
(lbs/year/person):	3.5	updated per GM20-2003
Average number of people per		
household for Fairfax County (2010		
Census):	2.8	
Number of residential conversions:	3	

Residential TN reduction (lbs/year) = 29.40

Redevelopment and Oversized Facility Credit (all pollutant loads in lb/yr)
Projects identified in the July 1, 2022 to June 30, 2023 reporting period (on parcels intersecting 2023 MS4)
Calculation process based on Appendix V.E of Guidance Memo 20-2003

Data collected from VRRM spreadsheets on plans

Calculation proces	o zasca su rippena			TN Reductions, Example V.E.1,										Determine Propo	ortions of TP Re	ductions Applied to TMDL, E	Example V.E.1,	TN Credit towar	rds TMDL Reductions, Ex	ample V.E.1,	TSS Reductions	, Example V.E.1, S	teps 2 & 3	TSS Credit toward	TMDL Reductions, Exa	ample V.E.1, Step
				Step 3		Phosphorus													31ср 4							
	Plan TP	Plan TP Total		Plan TN Total	1	Load from	Phosphorus	Untreated	Untreated	Facility	Facility Turf	Facility	Phosphorus	Plan Oversized	Total TP	Redevelopment Percentage of T	P Percentage	an Oversized	Plan	Total TN	Adjusted Facility	TSS Removal	Facility TSS	Plan Oversized	Plan	Total TSS
Plan Number	Reduction	Reduction		Reduction	BMP Clearinghouse Facility Name	Upstream	Upstream	to Practice	Load to	Drainage Area	Drainage	Drainage	Load to	Facility TP	Credit ^b		Oversized ^d	Facility TN	Redevelopment	Credit ^b	Treated Depth	Efficiency	Reduction ^g	Facility TSS	Redevelopment	Credit ^b
	Required	Required		Achieved		(Impervious)	Practice (Turf)	(Impervious)	Practice (Turf)	(acres)	Area (acres) A	irea (acres)	Practice	Credit		Reductions ^c		Credit	TN Credit					Credit	TSS Credit	
000041-INF-001	0.03	0.24	0.13	1.06	6.a. Bioretention #1 or Urban Bioretention (Spec #9)	(pervious)		0.158	0.032	0.09	0.08	0.17	0.19	-	0.03	12.50%	0%	-	0.13	0.13	1.89	83.13%	74.11	-	11.21	11.21
001137-SP-002	1.00	2.55	5.40	20.07	6.a. Bioretention #1 or Urban Bioretention (Spec #9)			0.04	0	0.09	0.08	0.17	0.04	1.52	2.70	20.240/	240/	42.50	0.22	20.02	1.89	83.13%	15.60	4 062 04	700 27	- 4 772 40
001137-SP-002 001183-SP-022	1.08 2.03	3.56 9.21	5.18 9.37	39.97 62.4	Up-Flo Filter® with CPZ media, Hydro International 6.b. Bioretention #2 (Spec #9)			9.062 0.755	1.298 0.175	4.17 0.34	2.58 0.34	6.75 0.68	10.36 0.93		2.70	30.34% 22.04%	31% 2%	12.50 1.07	8.33 13.52	20.83 14.58	0.81 2.50	69.98% 85.30%	3,401.87 372.22	1,063.91 90.75	709.27 1,151.44	1,773.18 1,242.20
	2.03	3.21	3.37	02.1	6.b. Bioretention #2 (Spec #9)			0.345	0.075	0.16	0.15	0.31	0.42	0.10	2.23	22.0170	2,0	1.07	15.52	21.50	2.42	85.55%	168.59	30.73	1,151	1,2 12.20
					6.b. Bioretention #2 (Spec #9)			0.621	0.129	0.28	0.25	0.53	0.75								2.37	85.54%	301.01			
					6.b. Bioretention #2 (Spec #9)			1.373	0.277	0.62	0.54	1.16	1.65								2.34	85.49%	661.84			
					1.b. Vegetated Roof #2 (Spec #5) BayFilter™ Stormwater Cartridge System, Baysaver		+	0.17	0	0.08	0	0.08	0.17								1.10	76.70%	61.18			
					Technologies LLC			0.789	0.041	0.36	0.08	0.44	0.83								0.61	62.01%	241.50			
					BayFilter™ Stormwater Cartridge System, Baysaver																					
					Technologies LLC 3.a. Permeable Pavement #1 (Spec #7)			1.08 0.27	0.06	0.5 0.31	0.12	0.62 0.31	1.14 0.27								0.62 1.00	62.45% 74.89%	334.05 94.87			
					3.a. Permeable Pavement #1 (Spec #7)		+	0.27	0	0.31	0	0.31	0.27								1.00	74.89%	80.82			
					3.a. Permeable Pavement #1 (Spec #7)			0.57	0	0.29	0	0.29	0.57								1.00	74.89%	200.28			
					3.a. Permeable Pavement #1 (Spec #7)			0.24	0	0.16	0	0.16	0.24								1.00	74.89%	84.33			
					3.a. Permeable Pavement #1 (Spec #7)			0.18	0	0.19	0	0.19	0.18								1.00	74.89%	63.25			
					3.a. Permeable Pavement #1 (Spec #7) 3.a. Permeable Pavement #1 (Spec #7)		+	0.41 0.54	0	0.34 0.45	0	0.34 0.45	0.41 0.54								1.00 1.00	74.89% 74.89%	144.06 189.74			
					3.a. Permeable Pavement #1 (Spec #7)			0.22	0	0.43	0	0.43	0.22								1.00	74.89%	77.30	1		
					5.b. Dry Swale #2 (Spec #10)	0.72	0.03	1.06	0.81	1.99	1.04	3.03	2.62								1.67	81.92%	1,007.03			
					5.b. Dry Swale #2 (Spec #10)	0.84	0.91	0.262	1.068	0.39	1.59	1.98	3.08								2.50	85.30%	1,232.72			
001259-INF-018 001298-INF-022	0.04	0.06	0.17	1.24	7.b. Infiltration #2 (Spec #8)			0.43	0	0.08	0.03	0.11	0.43	0.11	0.15	66.67% 18.18%	65% 0%	0.80	0.29 0.14	1.09	1.51	95.00%	191.67	124.02	45.10	169.12 8.91
001298-INF-022 001327-INF-005	0.02 0.13	0.11 0.25	0.11	0.75 1.07	7.b. Infiltration #2 (Spec #8) 7.a. Infiltration #1 (Spec #8)			0.105 0.24	0.005	0.05 0.11	0.01	0.06	0.11	-	0.02	52.00%	0%	-	0.14	0.14	1.32 1.36	95.00% 95.00%	49.03 115.89	-	8.91 60.26	60.26
001337-INF-012	0.03	0.15	0.16	1.13	7.b. Infiltration #2 (Spec #8)			0.17	0	0.08	0	0.08	0.17	0.01	0.04	20.00%	6%	0.07	0.21	0.28	1.10	95.00%	75.78	4.74	14.21	18.94
001433-INF-017	0.03	0.08	0.14	0.99	6.a. Bioretention #1 or Urban Bioretention (Spec #9)			0.11	0	0.025	0	0.03	0.11	0.06	0.09	37.50%	43%	0.42	0.21	0.64	1.00	74.89%	38.65	33.13	16.56	49.69
	0.00	2.00	0.44	2.00	6.a. Bioretention #1 or Urban Bioretention (Spec #9)		-	0.11	0	0.027	0	0.03	0.11					2.12			1.00	74.89%	38.65	20.00		12.22
001433-INF-017	0.03	0.08	0.14	0.99	7.b. Infiltration #2 (Spec #8) 7.b. Infiltration #2 (Spec #8)		+	0.09	0	0.04	0	0.04	0.09		0.09	37.50%	43%	0.42	0.21	0.64	1.10 1.10	95.00% 95.00%	40.12 26.74	28.65	14.33	42.98
001521-INF-010	0.0333	0.0973	0.0982	0.6951	7.b. Infiltration #2 (Spec #8)			0.098	0.009	0.0445	0.0172	0.06	0.11		0.03	34.22%	1%	0.01	0.24	0.24	1.53	95.00%	47.69	0.44	16.17	16.61
001586-INF-003	0.034	0.1607	0.1637	1.0776	7.a. Infiltration #1 (Spec #8)			0.189	0.073	0.0842	0.14	0.22	0.26	0.00	0.04	21.16%	2%	0.02	0.22	0.24	2.50	95.00%	116.78	2.14	24.26	26.40
001891-INF-003	0.04	0.16	0.14	0.92	7.a. Infiltration #1 (Spec #8)			0.175	0.045	0.08	0.09	0.17	0.22		0.04	25.00%	0%		0.23	0.23	2.13	95.00%	98.06	-	24.52	24.52
002387-INF-005 002615-SP-011	0.03	0.16	0.15	1.09	6.b. Bioretention #2 (Spec #9)			0.138	0.032	0.06	0.06	0.12	0.17		0.03	18.75%	0% 7%	- 0.24	0.20 4.11	0.20	2.50	85.30%	68.04	- 20.24	12.76	12.76
002908-INF-024	0.66 0.02	0.66 0.06	0.71	4.42 0.52	Jellyfish® Filter, Contech Engineered Solutions LLC 7.a. Infiltration #1 (Spec #8)			1.43 0.08	0	0.66	0	0.66	1.43 0.08		0.71	100.00% 33.33%	14%	0.31		0.22	0.50 1.00	55.75% 95.00%	374.03 35.66	26.34 5.09	347.69 10.19	374.03 15.28
	3.0-				Continuous Deflective Separator® (CDS), Contech									5.52					3.20					5.00		
003505-SP-002	0.15	0.15	0.15	2.32	Engineered Solutions LLC			0.75	0	0.35	0	0.35	0.75	-	0.15	100.00%	0%	-	2.32	2.32	0.50	55.75%	196.17	-	196.17	196.17
003564-INF-003 004285-INF-037	0.04	0.18 0.08	0.19	1.36 0.65	6.b. Bioretention #2 (Spec #9) 6.b. Bioretention #2 (Spec #9)		-	0.2	0.01	0.09	0.02	0.11	0.21	0.01 0.01	0.05	22.22% 37.50%	5% 11%	0.07 0.07	0.29 0.22	0.36	1.53 1.25	81.04% 78.71%	79.85 36.93	4.20 4.10	16.81 12.31	21.01 16.41
004285-INF-043	0.03	0.06	0.09	0.83	6.a. Bioretention #1 or Urban Bioretention (Spec #9)		+	0.06	0	0.03	0	0.03	0.10		0.04	33.33%	0%	- 0.07	0.10	0.29	1.00	74.89%	21.08	4.10	7.03	7.03
004371-INF-006	0.03	0.15	0.07	0.56	5.a. Dry Swale #1 (Spec #10)			0.089	0.051	0.04	0.1	0.14	0.14		0.03	20.00%	0%	-	0.11	0.11	2.50	85.30%	56.03	-	11.21	11.21
004549-INF-002	0.0293	0.0794	0.0983	0.6472	7.a. Infiltration #1 (Spec #8)			0.09	0.068	0.0392	0.1294	0.17	0.16		0.05	36.90%	19%	0.12		0.32	2.50	95.00%	70.43	13.54	20.99	34.53
005134-INF-218 005134-INF-225	0.02	0.1 0.0625	0.06	0.48 0.5918	6.a. Bioretention #1 or Urban Bioretention (Spec #9) 7.b. Infiltration #2 (Spec #8)			0.11	0.032	0.0292	0.0607	0.03	0.11		0.02	20.00% 36.64%	0% 25%	0.15	0.10 0.16	0.10	1.00 2.50	74.89% 95.00%	38.65 40.56	10.24	7.73 11.11	7.73 21.35
005134-INF-239	0.0229	0.0623	0.08	0.5918	6.b. Bioretention #2 (Spec #9)			0.039	0.032	0.0238	0.04	0.03	0.09		0.04	28.57%	13%	0.13		0.31	2.50	85.30%	36.02	4.50	9.01	13.51
005134-INF-243	0.02	0.08	0.08	0.55	7.b. Infiltration #2 (Spec #8)			0.08	0	0.04	0	0.04	0.08		0.02	25.00%	0%	-	0.14	0.14	1.10	95.00%	35.66	-	8.91	8.91
005134-INF-247	0.02	0.07	0.03	0.24	6.a. Bioretention #1 or Urban Bioretention (Spec #9)			0.02	0	0.01	0	0.01	0.02	-	0.02	28.57%	0%		0.07	0.07	1.00	74.89%	7.03	-	4.02	4.02
					6.a. Bioretention #1 or Urban Bioretention (Spec #9)			0.02	0	0.01	0	0.01	0.02			50.001			244		1.00	74.89%	7.03			
005214-SP-002	0.3	0.47	0.86	6.05	7.b. Infiltration #2 (Spec #8) 7.b. Infiltration #2 (Spec #8)		+	0.089	0.221	0.06 0.31	0.15	0.21	0.31		0.69	63.83%	45%	2.74	2.11	4.85	2.50 1.42	95.00% 95.00%	138.18 267.44	183.95	141.50	325.44
005735-INF-016	0.04	0.09	0.06	0.39	7.b. Infiltration #2 (Spec #8)			0.09	0.01	0.04	0.02	0.06	0.10		0.04	44.44%	0%	-	0.17	0.17	1.65	95.00%	44.57	-	19.81	19.81
005770-INF-036	0.03	0.08	0.08	0.65	6.a. Bioretention #1 or Urban Bioretention (Spec #9)			0.04	0	0.02	0	0.02	0.04		0.03	37.50%	0%	-	0.24	0.24	1.00	74.89%	14.05	-	19.50	19.50
					6.a. Bioretention #1 or Urban Bioretention (Spec #9)			0.09	0.01	0.04	0.02	0.06	0.10								1.50	80.86%	37.94			
006028-PI-006	0.32	0.58	0.74	1.94	7.a. Infiltration #1 (Spec #8)			0.429	0.021	0.19	0.04	0.23	0.45	0.16	0.48	55.17%	22%	0.42	0.84	1.26	1.21	95.00%	200.58		283.35	425.02
006182-INF-010	0.04	0.15	0.15	1.03	7.a. Infiltration #1 (Spec #8) 7.b. Infiltration #2 (Spec #8)			0.94 0.16	0.08	0.47 0.073	0.04	0.51 0.07	1.02 0.16	_	0.04	26.67%	0%		0.27	0.27	1.09 1.10	95.00% 95.00%	454.65 71.32		19.02	19.02
006416-SP-002	2.23	2.77	3.21	24.38	6.b. Bioretention #2 (Spec #9)	0.32	0	0.239	0.981	0.27	1.11	1.38	1.54		2.67	80.51%	14%	3.34	16.94	20.28	2.50	85.30%	616.36		1,425.26	1,706.48
					3.a. Permeable Pavement #1 (Spec #7)			0.06	0	0.03	0	0.03	0.06								1.00	74.89%	21.08			
					5.a. Dry Swale #1 (Spec #10)			0.43	0	0.2	0	0.20	0.43								1.00	80.00%	161.40			
					8.a. ED #1 (Spec #15) Modular Wetland System Linear (MWS-Linear), Modular	0.053	0.117	1.664	2.616	1.18	2.42	3.60	4.45								2.50	60.00%	1,252.76			
006711-MSP-003	0.08	0.08	0.15	0.28	Wetland Systems, Inc.			0.09	0	0.04	0	0.04	0.09	0.07	0.15	100.00%	47%	0.13	0.15	0.28	0.50	55.75%	23.54	37.84	43.24	81.08
					Modular Wetland System Linear (MWS-Linear), Modular																					
					Wetland Systems, Inc.			0.22	0	0.1	0	0.10	0.22								0.50	55.75%	57.54			-
006834-INF-016 007096-INF-042	0.02 0.14	0.07 0.59	0.07	0.45 4.16	7.a. Infiltration #1 (Spec #8) 7.b. Infiltration #2 (Spec #8)		-	0.068 0.434	0.042	0.03	0.08	0.11	0.11		0.02	28.57% 23.73%	0% 0%	-	0.13 0.99	0.13	2.50	95.00% 95.00%	49.03	-	14.01 67.69	14.01 67.69
007096-INF-042	0.14	0.39	0.39	1.02	7.b. Infiltration #2 (Spec #8) 7.b. Infiltration #2 (Spec #8)			0.434	0.206	0.19 0.07	0.39	0.58	0.64		0.14	30.77%	7%	0.07		0.99	2.50 1.10	95.00%	285.27 71.32	5.09	20.38	25.47
007265-SP-015	1	8.43	9.98	35.81	6.a. Bioretention #1 or Urban Bioretention (Spec #9)			0.614	0.056	0.28	0.11	0.39	0.67		2.55	11.86%	16%	5.56		9.15	1.39	80.07%	251.71	478.64	308.80	787.44
					6.b. Bioretention #2 (Spec #9)			0.654	0.096	0.3	0.19	0.49	0.75				1				2.04	84.04%	295.74		l	
					6.a. Bioretention #1 or Urban Bioretention (Spec #9)			0.022	0	0.01	0	0.01	0.02				1				1.00	74.89%	7.73		l	
					6.a. Bioretention #1 or Urban Bioretention (Spec #9) 6.a. Bioretention #1 or Urban Bioretention (Spec #9)	1	+	0.11 0.044	0	0.05	0	0.05	0.11				[1.00 1.00	74.89% 74.89%	38.65 15.46			
					6.a. Bioretention #1 or Urban Bioretention (Spec #9)	1	+	0.044	0	0.02	0	0.02	0.04				[1.00	74.89%	15.46			
					6.a. Bioretention #1 or Urban Bioretention (Spec #9)			0.41	0	0.19	0	0.19	0.41				1				1.00	74.89%	144.06	j	l	
					Jellyfish® Filter, Contech Engineered Solutions LLC	0.13	0.03	2.141	0.789	1.66	0.44	2.10	3.09				1				0.63	63.05%	914.18		l	
					Jellyfish® Filter, Contach Engineered Solutions LLC	0.275	0.445	3.959	0.191	1.82	0.38	2.20	4.15				1				0.60	61.68%	1,200.95			
007465-INF-013	0.03	0.07	0.07	0.46	Jellyfish® Filter, Contech Engineered Solutions LLC 7.a. Infiltration #1 (Spec #8)	0.375	0.145	0.13 0.11	0	0.55	0.19	0.74 0.05	0.65 0.11		0.03	42.86%	0%	_	0.20	0.20	0.67 1.00	64.88% 95.00%	197.87 49.03	-	21.01	21.01
008314-INF-001	0.04	0.18	0.08	0.69	6.a. Bioretention #1 or Urban Bioretention (Spec #9)		1	0.15	0	0.03	0	0.03	0.11		0.04		0%	-	0.15		1.00	74.89%	52.71	-	23.42	
						•	•	•		•																

				TN Reductions, Example V.E.1, Step 3									Determine Prop	ortions of TP Re	eductions Applied to TMDL, Step 1	Example V.E.1,	TN Credit towar	ds TMDL Reductions, E	ample V.E.1,	TSS Reduction	ns, Example V.E.1, S	teps 2 & 3	TSS Credit towards	TMDL Reductions, Exa 4	mple V.E.1, Step
Plan Number	Plan TP Redevelopment Reduction Required	Plan TP Total Reduction Required	Plan TP Total Reduction Achieved	Plan TN Tota Reduction Achieved	I BMP Clearinghouse Facility Name	Phosphorus Load from Upstream Practice (Impervious) Phosphorus Load fr Upstream Practice (rus Untreated m Phosphorus Loa m to Practice Turf) (Impervious)	Untreated d Phosphorus Load to Practice (Turf)	Facility Impervious Drainage Area (acres)	Facility Turf Drainage Area (acres)	Facility Drainage Area (acres)		an Oversized Facility TP Credit ^a	Total TP Credit ^b	Redevelopment Percentage of Required Reductions ^c	TP Percentage Oversized ^d	Plan Oversized Facility TN Credit ^e	Plan Redevelopment TN Credit ^f	Total TN Credit ^b	Adjusted Facility Treated Depth	TSS Removal Efficiency	Facility TSS Reduction ⁸	Plan Oversized Facility TSS Credit ^e	Plan Redevelopment TSS Credit ^f	Total TSS Credit ^b
					6.a. Bioretention #1 or Urban Bioretention (Spec #9)		0.15	0	0.04	0	0.04	0.15								1.00	74.89%	52.71			-
008646-SP-004	0.62	3.91	4.17	30.47	6.b. Bioretention #2 (Spec #9)		0.762	0.338	0.7	0.31	1.01	1.10	0.26	0.88	15.86%	6%	1.90	4.53	6.43	1.80	82.64%	426.54	83.38	198.82	282.19
					6.b. Bioretention #2 (Spec #9)		0.766	0.514	0.7	0.47	1.17	1.28								2.09	84.32%	506.44			
					6.b. Bioretention #2 (Spec #9)		0.81	0.2	0.45	0.48	0.93	1.01								2.50	85.30%	404.24			
008672-SD-006	0.34	2.36	1.79	12.36	7.b. Infiltration #2 (Spec #8)		0.232	0.398	0.1	0.74	0.84	0.63	-	0.34	14.41%	0%	-	1.78	1.78	2.50		280.82	-	119.44	119.44
					7.b. Infiltration #2 (Spec #8)		0.535	0.695	0.23	1.29	1.52	1.23								2.50	95.00%	548.26			-
009219-INF-009	0.02	0.07	0.02	0.17	6.a. Bioretention #1 or Urban Bioretention (Spec #9)		0.04	0	0.02	0	0.02	0.04	-	0.02	28.57%	0%	-	0.05	0.05	1.00	74.89%	14.05	-	4.02	4.02
009279-SP-001	0.33	0.96	0.85	5.26	Jellyfish® Filter, Contech Engineered Solutions LLC		1.669	0.021	0.78	0.01	0.79	1.69	-	0.33	34.38%	0%	-	1.81	1.81	0.51	56.15%	445.24	-	153.05	153.05
009754-SP-012	1.61	1.75	3.24	10.31	13.a. Wet Pond #1 (Spec #14)		6.247	0.963	2.84	1.89	4.73	7.21	1.49		92.00%	46%	4.74	5.12	9.86	1.67	76.41%	2,584.83	1,188.70	1,284.44	2,473.14
013308-INF-010	0.0246	0.0843	0.0805	0.53	7.a. Infiltration #1 (Spec #8)		0.021	0.06	0.0338	0.0978	0.13	0.08	-	0.02	29.18%	0%	-	0.15	0.15	2.50		36.10	-	10.54	10.54
015014-INF-005	0.0249	0.079	0.0865	0.5692	7.a. Infiltration #1 (Spec #8)		0.088	0.051	0.0386	0.0963	0.13	0.14	0.01		31.52%	9%	0.05	0.16	0.21	2.50	95.00%	61.96	5.37	17.84	23.21
015414-INF-027	0.02	0.1	0.05	0.4	6.a. Bioretention #1 or Urban Bioretention (Spec #9)		0.09	0	0.04	0	0.04	0.09	-	0.02	20.00%	0%	-	0.08	0.08	1.00	74.89%	31.62	-	6.32	6.32
015585-INF-002	0.02	0.06	0.04	0.25	7.a. Infiltration #1 (Spec #8)		0.045	0.015	0.02	0.03	0.05	0.06	-	0.02	33.33%	0%	-	0.08	0.08	2.50	95.00%	26.74	-	8.91	8.91
022514-INF-002	0.04	0.07	0.07	0.49	7.a. Infiltration #1 (Spec #8)		0.085	0.035	0.04	0.07	0.11	0.12	-	0.04	57.14%	0%	-	0.28	0.28			53.49	-	30.57	30.57
024542-INF-005	0.02	0.11	0.11	0.79	6.b. Bioretention #2 (Spec #9)		0.115	0.005	0.05	0.01	0.06	0.12	-	0.02	18.18%	0%	-	0.14	0.14	1.50	80.86%	45.53	-	8.28	8.28
024720-RGP-001	0.02	0.06	0.07	0.52	7.b. Infiltration #2 (Spec #8)		0.057	0.013	0.03	0.03	0.06	0.07	0.01	0.03	33.33%	14%	0.07	0.15	0.22	2.20	95.00%	31.20	7.00	14.01	21.01
					7.b. Infiltration #2 (Spec #8)		0.024	0.016	0.01	0.03	0.04	0.04								2.50	95.00%	17.83			-
024808-INF-013	0.02	0.11	0.11	0.79	7.b. Infiltration #2 (Spec #8)		0.12	0	0.06	0	0.06	0.12	-	0.02	18.18%	0%	-	0.14	0.14	1.10	95.00%	53.49	-	9.73	9.73
024823-INF-004	0.02	0.11	0.11	0.78	7.b. Infiltration #2 (Spec #8)		0.12	0	0.06	0	0.06	0.12	-	0.02	18.18%	0%	-	0.14	0.14	1.10	95.00%	53.49	-	9.73	9.73
024835-INF-010	0.03	0.15	0.16	1.13	7.b. Infiltration #2 (Spec #8)		0.17	0	0.08	0	0.08	0.17	0.01	0.04	20.00%	6%	0.07	0.21	0.28	1.10	95.00%	75.78	4.74	14.21	18.94
024835-INF-011	0.02	0.07	0.1	0.75	6.b. Bioretention #2 (Spec #9)		0.085	0.025	0.04	0.05	0.09	0.11	0.03	0.05	28.57%	30%	0.23	0.15	0.38	2.50	85.30%	44.03	13.21	8.81	22.01
025009-INF-002	0.02	0.08	0.1	0.66	7.a. Infiltration #1 (Spec #8)		0.149	0.011	0.07	0.01	0.08	0.16	0.02	0.04	25.00%	20%	0.13	0.13	0.26	1.14	95.00%	71.32	14.26	14.26	28.53
025035-INF-007	0.03	0.05	0.07	0.48	7.a. Infiltration #1 (Spec #8)		0.093	0.027	0.04	0.05	0.09	0.12	0.02	0.05	60.00%	29%	0.14	0.21	0.34	2.25	95.00%	53.49	15.28	22.92	38.21
025351-MSP-001	0.01	0.21	0.08	0.28	11.a.Filtering Practice #1 (Spec #12)		0.114	0.016	0.05	0.03	0.08	0.13	-	0.01	4.76%	0%	-	0.01	0.01	1.60	80.00%	48.80	-	2.32	2.32
025751-SD-001	0.56	2.1	1.95	13.37	7.a. Infiltration #1 (Spec #8)		2.19	0.38	1.01	0.75	1.76	2.57	-	0.56	26.67%	0%	-	3.57	3.57	1.74	95.00%	1,145.55	-	305.48	305.48
025774-INF-003	0.02	0.08	0.02	0.2	6.a. Bioretention #1 or Urban Bioretention (Spec #9)		0.04	0	0.02	0	0.02	0.04	-	0.02	25.00%	0%	-	0.05	0.05	1.00	74.89%	14.05	-	3.51	3.51
a TP Reduction Achie		Required										Т-	otal TP Credit	19.38				Total TN Credit	113.37					Total TSS Credit	11,302.50

^a TP Reduction Achieved - TP Reduction Required

^c Redevelopment TP Required/ Total Required TP Reduction

^d Oversized Facility TP Credit/TP Credit Achieved

^e Reduction Achieved x Oversized Percentage

 $^{^{\}rm f}$ Reduction achieved - oversized reduction) x redevelopment percentage

^g Phosphorus Load to Practice * 469.2 * TSS Removal Efficiency

Fairfax County 2023 MS4 Program Plan and Annual Report

Appendix R17

TMDL Action Plan Implementation Updates Other Than Chesapeake Bay

Fairfax County Sediment TMDL Tracking Ledger

Bull Run Stream Restoration	TSS lbs/year	
Constructed	2,598,218.67	
Bull Run		
Cub Run	2,422,839.72	
Johnny Moore Creek		
Little Rocky Run		
Popes Head Creek	175,378.95	
Under Construction	-	
Bull Run		
Cub Run	-	
Johnny Moore Creek		
Little Rocky Run		
Popes Head Creek		
Total	2,598,218.67	Credit Sharing
Fairfax	2,598,218.67	100.0%
Herndon		0.0%
Vienna	-	0.0%

Bull Run Structural Retrofits	TSS lbs/year	
Constructed	280,376.12	
Bull Run	18,484.11	
Cub Run	207,226.58	
Johnny Moore Creek		
Little Rocky Run	11,629.62	
Popes Head Creek	43,035.81	
Under Construction	-	
Bull Run	-	
Cub Run	-	
Johnny Moore Creek		
Little Rocky Run		
Popes Head Creek	-	
Total	280,376.12	Credit Sharing
Fairfax	280,376.12	100.0%
Herndon	-	0.0%
Vienna	-	0.0%

Constructed 1,158.78 Bull Run 1,158.78 Cub Run 1,158.78 Johnny Moore Creek Little Rocky Run Popes Head Creek Under Construction - Bull Run Cub Run Johnny Moore Creek Little Rocky Run Popes Head Creek Total 1,158.78 Fairfax 1,158.78 Herndon - Vienna -	Bull Run Land Use Change	TSS lbs/year
Cub Run 1,158.78 Johnny Moore Creek Little Rocky Run Popes Head Creek Under Construction - Bull Run Cub Run Johnny Moore Creek Little Rocky Run Popes Head Creek Total 1,158.78 Fairfax 1,158.78 Herndon -	Constructed	1,158.78
Johnny Moore Creek Little Rocky Run Popes Head Creek Under Construction Bull Run Cub Run Johnny Moore Creek Little Rocky Run Popes Head Creek Total Fairfax Herndon Johnny Moore Creek 1,158.78	Bull Run	
Little Rocky Run Popes Head Creek Under Construction Bull Run Cub Run Johnny Moore Creek Little Rocky Run Popes Head Creek Total 1,158.78 Fairfax 1,158.78 Herndon -	Cub Run	1,158.78
Popes Head Creek Under Construction - Bull Run - Cub Run - Johnny Moore Creek - Little Rocky Run - Popes Head Creek - Total 1,158.78 Fairfax 1,158.78 Herndon -	Johnny Moore Creek	
Under Construction - Bull Run Cub Run Johnny Moore Creek Little Rocky Run Popes Head Creek 1,158.78 Fairfax 1,158.78 Herndon -	Little Rocky Run	
Bull Run Cub Run Johnny Moore Creek Little Rocky Run Popes Head Creek Total 1,158.78 Fairfax 1,158.78 Herndon -	Popes Head Creek	
Cub Run Johnny Moore Creek Little Rocky Run Popes Head Creek Total 1,158.78 Fairfax 1,158.78 Herndon -	Under Construction	-
Johnny Moore Creek Little Rocky Run Popes Head Creek Total 1,158.78 Fairfax 1,158.78 Herndon -	Bull Run	
Little Rocky Run Popes Head Creek Total 1,158.78 Fairfax 1,158.78 Herndon -	Cub Run	
Popes Head Creek Total 1,158.78 Fairfax 1,158.78 Herndon -	Johnny Moore Creek	
Total 1,158.78 Fairfax 1,158.78 Herndon -	Little Rocky Run	
Fairfax 1,158.78 Herndon -	Popes Head Creek	
Herndon -	Total	1,158.78
	Fairfax	1,158.78
Vienna -	Herndon	-
	Vienna	-

No Credit Sharing

No Credit

Sharing

Bull Run Total	TSS lbs/year	
Constructed	2,879,753.57	
Bull Run	18,484.11	
Cub Run	2,631,225.08	
Johnny Moore Creek	-	
Little Rocky Run	11,629.62	
Popes Head Creek	218,414.76	
Under Construction	-	
Bull Run	-	
Cub Run	-	
Johnny Moore Creek	-	
Little Rocky Run	-	
Popes Head Creek	-	
Total	2,879,753.57	Credit Sharing
Fairfax	2,879,753.57	100.0%
Herndon	-	0.0%
Vienna	-	0.0%

TSS lbs/year

7,452,354.35

7,452,533.41

6,364,489.68

1,088,043.73

Credit Sharing

85.4%

0.0%

14.6%

Difficult Run Total

Constructed
Under Construction
Total

Fairfax

Herndon Vienna

Difficult Run Stream Restoration	TSS lbs/year	
Constructed	7,284,276.46	
Under Construction	-	
Total	7,284,276.46	Credit Sharing
Fairfax	6,220,772.10	85.4%
Herndon	-	0.0%
Vienna	1,063,504.36	14.6%

Difficult Run Structural Retrofits	TSS lbs/year	
Constructed	168,077.89	
Under Construction	-	
Total	168,077.89	Credit Sharing
Fairfax	143,538.52	85.4%
Herndon	-	0.0%
Vienna	24,539.37	14.6%

Difficult Run Land Use Change	TSS lbs/year
Constructed	179.06
Under Construction	-
Total	179.06
Fairfax	179.06
Herndon	-
Vienna	-

Popes Head Creek Stream Restoration	TSS lbs/year	
Constructed	175,378.95	
Under Construction	0	1
Total	175,378.95	Credit Sharing
Fairfax	175,378.95	100.0%
Herndon	0.00	0.0%
Vienna	0.00	0.0%

Popes Head Creek Structural Retrofits	TSS lbs/year	
Constructed	43,035.81	
Under Construction	-	
Total	43,035.81	Credit Sharing
Fairfax	43,035.81	100.0%
Herndon	-	0.0%
Vienna	-	0.0%

Popes Head Creek Total	TSS lbs/year	
Constructed	218,414.76	
Under Construction	-	
Total	218,414.76	Credit Sharing
Fairfax	218,414.76	100.0%
Herndon	-	0.0%
Vienna	-	0.0%

NOTES

Popes Head Creek projects are included in both the Bull Run TMDL and Popes Head Creek TMDL since the TMDLs overlap.

	#								Estimated Cost (\$)		Estimated Amount o	of TSS Reduction (lbs/yr)	
PRJ_ID	Project Name	Substantial Completion	Longitude	Latitude	Type of Project or BMP	Acres Treated (Ac)		Pervious Acres Treated (Ac)		Restored Length (LF)	With Sediment Delivery Ratio	Without Sediment Delivery Ratio*	Pollutant Reduction Calculation Method Watersh
Benthic Actio	n Plan Project Completion Status - Stream R	estoration											
CU9206	2 Big Rocky Tributary	5/26/2010	-77.441575	38.849032	Urban Stream Restoration	99.95	29.21	70.74	\$191,600	336	7,307.04	40,370.40	CBP Urban Stream Restoration Expert Panel: Protocol 1 -Existing Length: 336 LF, Average Stream Bank Height: 4.5 ft, Sediment Delivery Ratio: 0.181; Protocol 2 - Average Stream Bank Width: 6.4 ft
CU9211A	4 Flatlick Confluence Stream Restoration	5/18/2011	-77.477458	38.862985	Urban Stream Restoration	5,016.42	1,938.97	3,077.45	\$633,530	1400	62,832.00	347,138.12	CBP Urban Stream Restoration Interim Approved Removal Rates; Sediment Delivery Ratio:0.181 Cub Run
CU9218A	5 Schneider Branch Stream Restoration	5/31/2011	-77.467084	38.893042	Urban Stream Restoration	1,022.20	627.48	394.72	\$631,100	1000	9,037.15	49,929.00	CBP Urban Stream Restoration Expert Panel: Protocol 1 -Existing Length: 1000 LF, Average Stream Bank Height: 1.87 ft, Sediment Delivery Ratio: 0.181; Protocol 2 - Average Stream Bank Width: 10 ft
DF9143C46	8 Government Center Stormwater Retrofit	6/29/2012	-77.353374	38.854106	Urban Stream Restoration	148.14	74.73	73.41	\$275,000	1000	22,713.69	125,490.00	CBP Urban Stream Restoration Expert Panel: Protocol 1 -Existing Length: 1000 LF, Average Stream Bank Height: 4.7 ft, Sediment Delivery Ratio: 0.181
DF82-0015	14 Wolftrap Creek	10/19/2013	-77.250652	38.902473	Urban Stream Restoration	755.57	350.97	404.60	\$1,749,434	2089	31,296.08	172,906.52	CBP Urban Stream Restoration Expert Panel: Protocol 1 -Existing Length: 2089 LF, Average Stream Bank Height: 3.1 ft, Sediment Delivery Ratio: 0.181
CU9207	20 Big Rocky Run Phase II	6/25/2014	-77.438891	38.848568	Urban Stream Restoration	4,400.40	1,809.78	2,590.63	\$2,457,798	2550	73,191.24	404,371.49	CBP Urban Stream Restoration Expert Panel: Protocol 1 -Existing Length: 2330 LF, Average Stream Bank Height: 6.5 ft, Sediment Delivery Ratio: 0.181
DF83-0002	22 Miller Heights Outfall	8/7/2014	-77.325369	38.888489	Outfall Restoration	23.83	5.34	18.49	\$209,803	233	11,728.80	64,800.00	CBP Urban Stream Restoration Expert Panel: Protocol 1 -BANCS Sediment Load Estimate: 64.8 tons/yr, Sediment Delivery Ratio: 0.181
DF82-0001	23 South Lakes Stream Restoration	10/1/2014	-77.336585	38.932076	Urban Stream Restoration	37.23	19.79	17.43	\$646,509	660	4,401.62	24,318.36	CBP Urban Stream Restoration Expert Panel: Protocol 1 -Existing Length: 660 LF, Average Stream Bank Height: 1.38 ft, Sediment Delivery Ratio: 0.181
DF9045E	25 Difficult Run Tributary at Oakton Estates (DF9045)	6/26/2015	-77.350268	38.877995	Urban Stream Restoration	55.97	10.65	45.33	\$337,000	300	6,524.14	36,045.00	CBP Urban Stream Restoration Expert Panel: Protocol 1 -Existing Length: 300 LF, Average Stream Bank Height: 4.5 ft, Sediment Delivery Ratio: 0.181
CU9214A	34 Flatlick Phase I	12/8/2016	-77.423793	38.887072	Urban Stream Restoration	2,417.60	831.78	1,585.82	\$1,725,604	1772	69,107.61	381,809.99	CBP Urban Stream Restoration Expert Panel: Protocol 1 -Existing Length: 2600 LF, Average Stream Bank Height: 5.5 ft, Sediment Delivery Ratio: 0.181
DF82-0008	38 Colvin Run Ph I	8/9/2017	-77.311688	38.965054	Urban Stream Restoration	2,776.59	947.96	1,828.63	\$3,041,000	2175	153,126.00	846,000.00	CBP Urban Stream Restoration Expert Panel: Protocol 1 -BANCS Sediment Load Estimate: 846 tons/yr, Sediment Delivery Ratio: 0.181; Protocol 2 - Average Stream Bank Width: 30.8 ft
			-77.314909	38.963992	Urban Stream Restoration					110	3,077.00	17,000.00	CBP Urban Stream Restoration Expert Panel: Protocol 1 -BANCS Sediment Load Estimate: 17 tons/yr, Sediment Delivery Ratio: 0.181; Protocol 2 - Average Stream Bank Width: 4.6 ft
			-77.313468	38.964642	Urban Stream Restoration					350	11,403.00	63,000.00	CBP Urban Stream Restoration Expert Panel: Protocol 1 -BANCS Sediment Load Estimate: 63 tons/yr, Sediment Delivery Ratio: 0.181; Protocol 2 - Average Stream Bank Width: 4 ft
	42 Wolftrap Creek Phase 2	10/18/2017	-77.246262	38.905770	Urban Stream Restoration	693.74	268.15	425.59	\$890,000	1020	45,777.60	252,914.92	CBP Urban Stream Restoration Interim Approved Removal Rates; Sediment Delivery Ratio:0.181 Difficult Run
					Subtotal:	17,447.65	6,914.80	10,532.85	\$ 12,788,378	14,995	511,522.97	2,826,093.80	

	#										Estimated Amount of	of TSS Reduction (lbs/yr)		
PRJ_ID	Project Name	Substantial Completion	Longitude	Latitude	Type of Project or BMP	Acres Treated (Ac)	Impervious Acres Treated (Ac)	Pervious Acres Treated (Ac)	Estimated Cost (\$)	Restored Length (LF)	With Sediment Delivery Ratio	Without Sediment Delivery Ratio*	Pollutant Reduction Calculation Method	Watershed
Projects Comp	pleted in Addition to Action Plan Projects													
	54 Stone Mill Court Reach 2	4/24/2018	-77.342058	38.879321	Outfall Restoration	32.96	7.76	25.20	\$360,874	262.8	5,084.00	28,088.40	CBP Urban Stream Restoration Expert Panel: Protocol 1 -Existing Length: 263 LF, Average Stream Bank Height: 4 ft, Sediment Delivery Ratio: 0.181	Difficult Run
CU-9214	55 Flatlick Ph II	4/26/2018	-77.434525	38.881297	Urban Stream Restoration	3,331.06	1,117.71	2,213.35	\$4,874,194	3560	138,323.95	764,220.72	Average Stream Bank Height: 5.5 ft, Sediment Delivery Ratio: 0.181; Protocol 2 - Average Stream Bank Width: 46 ft	Cub Run
					Urban Stream Restoration					340			CBP Urban Stream Restoration Expert Panel: Protocol 1 -Existing Length: 346 LF, Average Stream Bank Height: 5 ft, Sediment Delivery Ratio: 0.181; Protocol 2 - Average Stream Bank Width: 15 ft	
					Urban Stream Restoration					175			CBP Urban Stream Restoration Expert Panel: Protocol 1 -Existing Length: 285 LF, Average Stream Bank Height: 5.5 ft, Sediment Delivery Ratio: 0.181; Protocol 2 - Average Stream Bank Width: 14 ft	
					Urban Stream Restoration					200			CBP Urban Stream Restoration Expert Panel: Protocol 1 -Existing Length: 225 LF, Average Stream Bank Height: 5 ft, Sediment Delivery Ratio: 0.181; Protocol 2 - Average Stream Bank Width: 28 ft	
DF82-03	56 Robinson, PCL 19 @ 0723DP (DF82-03)	5/22/2018	-77.293272	38.970800	Outfall Restoration	34.33	5.08	29.25	\$395,000	260	1,256.50	6,942.00	CBP Urban Stream Restoration Expert Panel: Protocol 1 -Existing Length: 260 LF, Average Stream Bank Height: 1.0 ft, Sediment Delivery Ratio: 0.181	Difficult Run
DF82-0014	59 Lake Martin Tributaries	10/23/2018	-77.341165	38.88487	Outfall Restoration	29.48	5.24	24.24	\$1,747,968	1363	36,268.39	200,377.85	CBP Urban Stream Restoration Expert Panel: Protocol 1 -BANCS Sediment Load Estimate: 175 tons/yr, Sediment Delivery Ratio: 0.181, Protocol 4 - a RSC with 6,534 cf of runoff treated	Difficult Run
	62 Innisvale Drive Outfall Restoration	12/7/2018	-77.354019	38.803831	Outfall Restoration	17.18	3.13	14.05	\$495,616	475	7,966.71	44,014.97	CBP Urban Stream Restoration Expert Panel: Protocol 1 -Existing Length: 471 LF, Average Stream Bank Height: 3.5 ft, Sediment Delivery Ratio: 0.181	Popes Head Creek
1250DP	66 Browns Chapel Pond & Outfall Improvement	4/20/2019	-77.307614	38.96985	Outfall Restoration	91.58	22.42	69.16	\$262,518	145	5,132.33	28,355.41	CBP Urban Stream Restoration Expert Panel: Protocol 1 -Existing Length: 180 LF, Average Stream Bank Height: 5.9 ft, Sediment Delivery Ratio: 0.181	Difficult Run
DF82-0007	Difficult Run Tributary @ Brittenford Drive	3/1/2020	-77.297957	38.943905	Urban Stream Restoration	459.20	112.42	346.78	\$4,781,000	5402	631,206.73	3,487,330.00	CBP Urban Stream Restoration Expert Panel: Protocol 1 -BANCS Sediment Load Estimate: 3487.33 tons/yr, Average Stream Bank Height: 4.7 ft , Protocol 2 - Restored Length 5486 lf, Average Stream Bank Width: 3.9 ft, Sediment Delivery Ratio: 0.181	Difficult Run
400-C40101	Brevity Drive Outfall	11/27/2019	-77.30877	38.98328	Outfall Restoration	88.90	14.20	74.70	\$622,839	540	15,657.95	86,508.01	CBP Urban Stream Restoration Expert Panel: Protocol 1 -Existing Length: 540 LF, Average Stream Bank Height: 6 ft, Sediment Delivery Ratio: 0.181	Difficult Run
	Four Stairs Court & Sandy Folly Court Outfall	11/8/2019	-77.32923	38.809097	Outfall Restoration	27.60	4.80	22.80	\$572,842	1070	23,776.88	131,363.98	CBP Urban Stream Restoration Expert Panel: Protocol 1 -Existing Length: 1070 LF, Average Stream Bank Height: 4.5 ft, Sediment Delivery Ratio: 0.181	Popes Head Creek
	Flatlick PhIII	4/10/2020	-77.448606	38.878373	Urban Stream Restora	3,989.40	1,333.50	2,655.9	\$3,154,231	3,895	78,735.00	435,000.00	CBP Urban Stream Restoration Expert Panel: Protocol 1 -BANCS Sediment Load Estimate: 435 tons/yr, Average Stream Bank Height: 4.6 ft, Protocol 2 - Restored Length 3794 lf, Average Stream Bank Width: 16.2 ft, Sediment Delivery Ratio: 0.181	Cub Run

	#										Estimated Amount o	f TSS Reduction (lbs/yr)		
PRJ_ID	Project Name	Substantial Completion	Longitude	Latitude	Type of Project or BMP	Acres Treated (Ac)	Impervious Acres Treated (Ac)	Pervious Acres Treated (Ac)	Estimated Cost (\$)	Restored Length (LF)	With Sediment Delivery Ratio	Without Sediment Delivery Ratio*	Pollutant Reduction Calculation Method	Watershed
Projects Comp	oleted in Addition to Action Plan Projects			_										
DF82-0005	73 Old Courthouse Spring Branch - Phase I @ Gosnell Road	1/29/2021	-77.247156	38.925587	Urban Stream Restora	369.25	259.69	109.6	\$7,022,060	3,236	82,333.00		CBP Urban Stream Restoration Expert Panel: Protocol 1 -BANCS Sediment Load Estimate: 454.88 tons/yr, Sediment Delivery Ratio: 0.181	Difficult Run
	Snakeden Branch Tributary @ Lake Audubon	1/15/2021	-77.335564	38.929434	Urban Stream Restora	46.76	22.44	24.3	\$1,860,000	863	21,344.00	117,922.65	CBP Urban Stream Restoration Expert Panel: Protocol 1 -BANCS Sediment Load Estimate: 117.92 tons/yr, Sediment Delivery Ratio: 0.181	Difficult Run
	Miller Heights Outfall	3/11/2021	-77.32549	38.888567	Outfall Restoration	31.00	5.89	25.1	\$272,345	403	9,251.00	·	CBP Urban Stream Restoration Expert Panel: Protocol 1 -Existing Length: 403 LF, Average Stream Bank Height: 4.75 ft, Sediment Delivery Ratio: 0.181	Difficult Run
	Rockport Road	11/11/2020	-77.27333	38.913687	Outfall Restoration	39.70	13.10	26.6	\$441,909	378	14,614.00	80,740.33	CBP Urban Stream Restoration Expert Panel: Protocol 1 -Existing Length: 378 LF, Average Stream Bank Height: 8 ft, Sediment Delivery Ratio: 0.181	Difficult Run
	Brooktrail Court	6/10/2021	-77.28009	38.928154	Outfall Restoration	39.11	7.04	32.1	\$310,026	300	5,799.00		CBP Urban Stream Restoration Expert Panel: Protocol 1 -Existing Length: 300 LF, Average Stream Bank Height: 4 ft, Sediment Delivery Ratio: 0.181	Difficult Run
	Piney Branch	3/25/2021	-77.111759	38.814183	Urban Stream Restora	688.50	249.80	438.7	\$1,600,000	1,525	104,039.00	574,801.10	CBP Urban Stream Restoration Expert Panel: Protocol 1 -BANCS Sediment Load Estimate: 574.81 tons/yr, Sediment Delivery Ratio: 0.181	Difficult Run
	Leigh Meadow & Towlston	10/29/2021	-77.27115	38.95121	Urban Stream Restora	117.87	41.42	76.5	\$2,034,202	1,687	83,958.66	463,860.00	CBP Urban Stream Restoration Expert Panel: Protocol 1 -BANCS Sediment Load Estimate: 463.86 tons/yr, Average Stream Bank Height: 6.2 ft, Sediment Delivery Ratio: 0.181	Difficult Run
	Leigh Meadow & Towlston	10/29/2021	-77.27115	38.95121	Outfall Restoration	9.55	2.73	6.8	\$757,460	187	3,732.68	20,622.54	CBP Urban Stream Restoration Expert Panel: Protocol 4 -Proposed treatment volume: 26,764 cf, Sediment Delivery Ratio: 0.181	Difficult Run
	Chestnut Burr Court	10/17/2021	-77.34433	38.930976	Outfall Restoration	10.70	4.60	6.1	\$371,461	654	8,728.86	48,225.75	CBP Urban Stream Restoration Expert Panel: Protocol 1 -Existing Length: 654 LF, Average Stream Bank Height: 3 ft, Sediment Delivery Ratio: 0.181	Difficult Run
	Shouse Village	3/11/2022	-77.27026	38.944231	Outfall Restoration	117.93	37.69	80.2	\$1,040,846	1,035	22,508		CBP Urban Stream Restoration Expert Panel: Protocol 1 -Existing Length: 1035 LF, Average Stream Bank Height: 4.5 ft, Sediment Delivery Ratio: 0.181	Difficult Run
	Piney Run @ Lake Wereowance	1/23/2023	-77.2864	38.983	Urban Stream Restora	2,601.60	520.32	2,081.3	\$4,212,584	3,267	199,420.37		CBP Urban Stream Restoration Expert Panel: Protocol 1 -BANCS Sediment Load Estimate: 708.53 tons/yr, Sediment Delivery Ratio: 0.181, Protocol 2 - Restored Length 3267 lf, Average Stream Bank Width: 8.8 ft	Difficult Run
					Subtotal:	12,173.66	3,790.97	8,382.72	\$37,189,975	31,223.00	1,499,137.31	8,282,526.58		

^{*} Sediment delivery ratio does not apply to local TMDLs

QA/QC Corrections - Some projects included Bay baseline adustments which were removed to keep reporting consistent
Project completed during the reporting period

With Sediment Delivery Ratio	Without Sediment Delivery Ratio*
438,533.99	2,422,839.72
-	-
-	-
-	-
438,533.99	2,422,839.72
1,318,454.03	7,284,276.46
-	-
1,318,454.03	7,284,276.46
31,743.59	175,378.95
-	-
31,743.59	175,378.95
	Delivery Ratio 438,533.99

PRJ_ID	#	Project Name	Substantial Completion	Longitude	Latitude	Type of Project or BMP	Acres Treated (Ac)	Impervious Acres Treated (Ac)	Pervious Acres Treated (Ac)	Estimated Cost (\$)	Estimated Total TSS Reduction (lbs/yr)*	Pollutant Reduction Calculation Method	Watershed
Benthic TMDL	Action I	Plan Project Completion Status - Stormwater Re	etrofits										
CU9124	1	Willoughby's Ridge Pond Retrofit(0944DP)	9/4/2009	-77.429377	38.845618	Extended Detention Pond	7.82	9.21	\$277,100	5,389.42	CBP Established Efficiency, Dry Extended Detention Ponds	Cub Run	
CU9125	2	Englewood Mews Pond Retrofit(1396DP)	9/4/2009	-77.428622	38.846256	Extended Detention Pond	46.42	21.63	24.79	\$297,300	14,846.87	CBP Established Efficiency, Dry Extended Detention Ponds	Cub Run
CU9143	5	Fair Ridge Richmond American Pond	12/15/2009	-77.374687	38.871101	Constructed Wetland	41.50	31.22	10.28	\$390,400	18,053.73	CBP Retrofits Expert Panel, ST, 0.42 inches of runoff treated	Cub Run
CU9193	6	Foxfield Pond D	12/15/2009	-77.405292	38.89487	Extended Detention Pond	111.00	22.77	88.23	\$271,800	21,090.90	CBP Established Efficiency, Dry Extended Detention Ponds	Cub Run
CU9142	7	Fair Ridge Pond A	12/15/2009	-77.370964	38.870001	Constructed Wetland	65.04	53.08	11.96	\$366,800	32,138.12	CBP Established Efficiency, Wet Ponds and Wetlands	Cub Run
PH9890	16	University Square	12/22/2010	-77.323737	38.838279	Extended Detention Pond	18.40	5.80	12.60	\$178,100	4,504.37	CBP Established Efficiency, Dry Extended Detention Ponds	Popes Head Creek
BN9105	21	Springhill Rec Center	7/15/2011	-77.227473	38.940809	Filtering Practices	0.10	0.10	-	\$39,000	93.71	CBP Established Efficiency, Filtering Practices	Bullneck Run
				-77.22833554	38.9406501	Permeable Pavement	0.40	0.40	-	\$76,100	345.80	CBP Retrofits Expert Panel, RR, 0.95 inches of runoff treated	Bullneck Run
				-77.227463	38.942894	Extended Detention Pond	14.10	8.04	6.06	\$56,200	5,239.89	CBP Established Efficiency, Dry Extended Detention Ponds	Bullneck Run
CU81-0003	22	Sequoia Section 2 Pond 1	8/1/2011	-77.440837	38.850177	Extended Detention Pond	92.25	30.00	62.25	\$486,264	23,041.58	CBP Established Efficiency, Dry Extended Detention Ponds	Cub Run
PH81-0001	25	Barton Place Pond Retrofit (DEL 2011)	12/13/2011	-77.33245	38.806626	Wet Pond	65.92	24.39	41.53	\$192,000	18,946.16	CBP Retrofits Expert Panel, ST, 0.51 inches of runoff treated	Popes Head Creek
DF9143C46	29	Government Center Stormwater Retrofit	6/29/2012	-77.353366	38.853269	Constructed Wetland	4.28	3.12	1.16	\$50,000	3,071.89	CBP Retrofits Expert Panel, ST, 2.5 inches of runoff treated	Difficult Run
				-77.355078	38.852334	Constructed Wetland	45.35	25.85	19.50	\$275,000	25,193.45	CBP Retrofits Expert Panel, ST, 1.39 inches of runoff treated	Difficult Run
DF87-0003	32	Great Falls Nike Park #4	11/1/2012	-77.324875	38.992132	Infiltration	0.95	0.90	0.05	\$41,954	1,009.83	CBP Established Efficiency, Infiltration Practices w/o Sand, Veg.	Difficult Run
						Dry Swale	0.40	0.09	0.31	\$37,495	133.07	CBP Retrofits Expert Panel, RR, 2 inches of runoff treated	Difficult Run
						Infiltration	1.89	1.79	0.10	\$190,736	2,008.53	CBP Established Efficiency, Infiltration Practices w/o Sand, Veg.	Difficult Run
PH9190	33	Marymead Section 1 & 2	12/14/2012	-77.362382	38.84276	Constructed Wetland	50.20	6.53	43.67	\$427,000	9,723.70	CBP Retrofits Expert Panel, ST, 0.75 inches of runoff treated	Popes Head Creek
DF9143D47	34	Fairfax County Landbay C, Pond #4	3/20/2013	-77.355287	38.852875	Constructed Wetland	16.99	9.25	7.74	\$110,000	9,722.55	CBP Retrofits Expert Panel, ST, 2.31 inches of runoff treated	Difficult Run
CU9138	35	Fair Woods, Section 9, Pond 2	4/10/2013	-77.38609	38.877209	Extended Detention Pond	26.99	14.91	12.08	\$401,550	9,794.02	CBP Established Efficiency, Dry Extended Detention Ponds	Cub Run
PH9180B	36	Brentwood West	6/19/2013	-77.365386	38.837887	Extended Detention Pond	35.27	9.52	25.75	\$345,158	7,838.91	CBP Established Efficiency, Dry Extended Detention Ponds	Popes Head Creek
DF9031A7	38	Regional SWM Pond D-31	6/24/2013	-77.314594	38.892094	Extended Detention Pond	331.11	116.20	214.91	\$655,815	86,944.28	CBP Established Efficiency, Dry Extended Detention Ponds	Difficult Run
DF81-0006	45	Towlston Meadow (0371DP)	4/4/2014	-77.265751	38.949846	Constructed Wetland	26.00	8.00	18.00	\$266,751	6,267.48	CBP Established Efficiency, Wet Ponds and Wetlands	Difficult Run
DF87-0006	48	Oak Marr Rec Center Stormwater	8/1/2014	-77.316279	38.874842	Bioretention	0.95	0.75	0.20	\$128,366	441.28	CBP Retrofits Expert Panel, RR, 0.4 inches of runoff treated	Difficult Run
DF87-0001	51	Oakton Library	9/15/2014	-77.302299	-77.302299	Permeable Pavement	0.37	0.25	0.12	\$239,841	267.78	CBP Retrofits Expert Panel, RR, 2.5 inches of runoff treated	Difficult Run
		, i		-77.30182	38.883805	Bioretention	0.91	0.67	0.24	\$67,545	454.84	CBP Established Efficiency, Bioretention C/D soils, underdrain	Difficult Run
				-77.301959	38.883783	Infiltration	0.50	0.42	0.08	\$37,113	480.72	CBP Established Efficiency, Infiltration Practices w/o Sand, Veg.	Difficult Run
CU87-0002	53	Fire and Rescue Training Academy II	9/27/2014	-77.37489023	38.8545573	Permeable Pavement	0.82	0.65	0.17	\$89,210	660.28	CBP Retrofits Expert Panel, RR, 1.94 inches of runoff treated	Cub Run
CU9186	55	Armfield Sec 5	11/15/2014	-77.418565	38.895334	Constructed Wetland	78.79	27.43	51.36	\$317,413	19,507.74	CBP Retrofits Expert Panel, ST, 0.43 inches of runoff treated	Cub Run
DF9045A6	62	Oakton Swim and Racquet Club (DF9045A6)	5/22/2015	-77.350396	-77.350396	Bioretention	22.70	3.74	18.96	\$90,120	4,242.65	CBP Established Efficiency, Bioretention C/D soils, underdrain	Difficult Run
				-77.350679	-77.350679	Bioretention	18.87	2.47	16.40	\$90,120	3,176.95	CBP Established Efficiency, Bioretention C/D soils, underdrain	Difficult Run
				-77.350653	-77.350653	Bioretention	5.32	2.18	3.14	\$90,120	1,708.02	CBP Established Efficiency, Bioretention C/D soils, underdrain	Difficult Run
DF9045F	66	Penderbrook (DF9045/0691DP)	3/8/2016	-77.362336	38.87771	Constructed Wetland	22.53	2.60	19.93	\$105,021	4,239.05	CBP Retrofits Expert Panel, ST, 0.79 inches of runoff treated	Difficult Run
CU9214A	69	Flatlick Phase I	12/8/2016	-77.422712	38.887882	Constructed Wetland	8.39	3.59	4.80	\$325,765	3,912.75	CBP Retrofits Expert Panel, ST, 1.87 inches of runoff treated	Cub Run
	-	•			•	Subtotal:	1,171.74	446.16	725.58	\$ 7,013,155	344,490.32	•	

Structural Retrofits

PRJ_ID	#	Project Name	Substantial Completion	Longitude	Latitude	Type of Project or BMP	Acres Treated (Ac)	Impervious Acres Treated (Ac)	Pervious Acres Treated (Ac)	Estimated Cost (\$)	Estimated Total TSS Reduction (lbs/yr)*	Pollutant Reduction Calculation Method	Watershed
	eted in	Addition to Action Plan Projects											
CU9711	3	Franklin Middle School	9/14/2009	-77.422277	38.90754	Constructed Wetland	54.40	10.10	44.30	\$556,479		CBP Retrofits Expert Panel, ST, 0.62 inches of runoff treated	Cub Run
				-77.422277	38.90754	Bioretention	1.41	1.09	0.32	\$72,000		CBP Retrofits Expert Panel, RR, 1.05 inches of runoff treated	Cub Run
DF87-0004B	31	Waples Mill ES Phase II	8/8/2012	-77.345172	-77.345172	Permeable Pavement	0.82	0.71	0.11	\$250,000	708.85	CBP Retrofits Expert Panel, RR, 1.92 inches of runoff treated	Difficult Run
DF	67	Terraset ES	12/15/2015	-77.343127	38.937057	Permeable Pavement	1.28	0.84	0.44	\$461,857	905.27	CBP Retrofits Expert Panel RR, 2.5 inches of runoff treated	Difficult Run
DF	67	Terraset ES	12/15/2015	-77.343622	38.935493	Permeable Pavement	0.69	0.35	0.34		400.69	CBP Retrofits Expert Panel RR, 2.5 inches of runoff treated	Difficult Run
BR8001-BR001	14	Weltman Estates	10/4/2010	-77.491502	38.83826	Extended Detention Pond	47.82	28.69	19.13	\$345,000	18,484.11	CBP Established Efficiency, Dry Extended Detention Ponds	Bull Run
DF87-0005	74	Sunrise Valley ES	9/1/2015	-77.3213	38.941291	Permeable Pavement	0.21	0.14	0.07	\$532,290	150.38	CBP Retrofits Expert Panel, RR, 2.5 inches of runoff treated	Difficult Run
				-77.320802	38.941418	Permeable Pavement	0.55	0.39	0.16		413.66	CBP Retrofits Expert Panel, RR, 2.5 inches of runoff treated	Difficult Run
				-77.319947	38.941094	Dry Swale	0.33	0.19	0.14		197.73	CBP Established Efficiency, Bioswale	Difficult Run
				-77.318977	38.939997	Infiltration	2.72	1.43	1.29		1,797.22	CBP Established Efficiency, Infiltration Practices w/o Sand, Veg.	Difficult Run
CU9807	76	Stringfellow Road - Park & Ride Stormwater	5/11/2016	-77.40506	38.853782	Permeable Pavement	0.83	0.75	0.08	\$612,337	760.96	CBP Retrofits Expert Panel RR, 2.5 inches of runoff treated	Cub Run
		Enhancements		-77.404792	38.854064	Permeable Pavement	0.32	0.29	0.03		292.55	CBP Retrofits Expert Panel RR, 2.5 inches of runoff treated	Cub Run
				-77.405645	38.853421	Permeable Pavement	0.97	0.83	0.15		847.34	CBP Retrofits Expert Panel RR, 2.5 inches of runoff treated	Cub Run
				-77.405548	38.854177	Permeable Pavement	0.41	0.36	0.05		370.04	CBP Retrofits Expert Panel RR, 2.5 inches of runoff treated	Cub Run
				-77.405226	38.854651	Permeable Pavement	0.46	0.44	0.02		444.48	CBP Retrofits Expert Panel RR, 2.5 inches of runoff treated	Cub Run
				-77.40434	38.853796	Filtering Practices	0.03	0.03	0.00		23.73	CBP Retrofits Expert Panel RR, 2.5 inches of runoff treated	Cub Run
				-77.404202	38.853338	Filtering Practices	0.03	0.03	0.00		28.40	CBP Retrofits Expert Panel RR, 2.5 inches of runoff treated	Cub Run
CU87-0001	81	West Ox Bus Operations Center Expansion	7/21/2017	-77.377953	38.84816	Permeable Pavement	0.08	0.08	-	\$5,501	73.26	CBP Retrofits Expert Panel RR, 1.21 inches of runoff treated	Cub Run
		(CU87-0001)				Permeable Pavement	0.42	0.42	-	\$83,249	380.46	CBP Retrofits Expert Panel RR, 1.17 inches of runoff treated	Cub Run
	88	Public Safety Headquarters Building	8/30/2017	-77.362589	38.857386	Dry Swale	3.10	2.54	0.56	\$264,636	2,458.08	CBP Established Efficiency, Bioswale	Difficult Run
		Stormwater Enhancements				Dry Swale	0.26	0.20	0.06	\$22,195	194.26	CBP Established Efficiency, Bioswale	Difficult Run
						Permeable Pavement	0.24	0.24	-	\$91,300	210.59	CBP Retrofits Expert Panel RR, 1.0 inches of runoff treated	Difficult Run
						Vegetated Roof	0.53	0.53	-	\$315,147	465.05	CBP Retrofits Expert Panel, RR, 1.0 inches of runoff treated	Difficult Run
						Rainwater Harvesting	0.61	0.61	-	\$366,143	582.95	CBP Retrofits Expert Panel, RR, 1.51 inches of runoff treated	Difficult Run
						Biofilter # 1	0.09		0.07	\$50,503	25.01	CBP Retrofits Expert Panel, ST, 1.0 inches of runoff treated	Difficult Run
						Biofilter # 2	0.26	0.15	0.11	\$145,897	136.36	CBP Retrofits Expert Panel, ST, 1.0 inches of runoff treated	Difficult Run
DF9143H51		Herrity Pond Retrofit	8/8/2018	-77.361313	38.857138	Wet Pond	33.9	17.43	16.47	\$820,000	412.29	CBP Retrofits Expert Panel RR, 0.48 inches of runoff treated	Difficult Run
LR81-0001	91	Centreville Greene Pond 1 (LR81-0001)	2/4/2019	-77.413883	38.83876	Constructed Wetland	57.52	24.22	33.29	\$384,937	4,289.40	CBP Retrofits Expert Panel, ST, 0.09 inches of runoff treated	Little Rocky Run
LR81-0002		Centreville Greene Pond 2 (LR81-0002)	2/4/2019	-77.416088	38.836768	Constructed Wetland	27.96	16.43	11.53	\$361,107	4,574.42	CBP Retrofits Expert Panel ST, 0.15 inches of runoff treated	Little Rocky Run
1250DP		Browns Chapel Pond & Outfall Improvement	4/20/2019	-77.308138	38.970711	Extended Detention Pond	81.66	20.07	61.59	\$262,518	2,693.90	CBP Retrofits Expert Panel, ST curve (wet ponds) for forebay only, 0.14 inches of runoff treated	Difficult Run
		La contra di Calcania	6/20/2022	77 220200	20.024725	La filhandi a a		4.0	2.1	4224.222	2 122 22		D:ff: It D
		Langston Hughes MS		-77.338308	38.934725	Infiltration	2	1.9	0.1	\$294,000		CBEE Infiltration w/o sand	Difficult Run
		Willow Springs ES	8/16/2019	J-//.3/839	38.831059	Filtering Practices	7.36	1.24	6.12	\$534,000	2,022.67	CBEE Filtering Practices	Popes Head Creek

Structural Retrofits

PRJ_ID	#	Project Name	Substantial Completion	Longitude	Latitude	Type of Project or BMP	Acres Treated (Ac)	Impervious Acres Treated (Ac)	Pervious Acres Treated (Ac)	Estimated Cost (\$)	Estimated Total TSS Reduction (lbs/yr)*	Pollutant Reduction Calculation Method	Watershed
Projects Comp	leted in A	Addition to Action Plan Projects											
		Herrity Concrete Fountain Replacement	1/29/2021	-77.3625	38.8565	Rainwater Harvesting	2.2	1.87	0.33	\$321,750	697.00	VA Rainwater Harvesting Spreadsheet	Difficult Run
		Herrity Concrete Fountain Replacement	1/29/2021	-77.3625	38.8565	Bioretention	0.1	0.08	0.02	\$321,750	53.67	CBEE Bioretention C/D soils, underdrain	Difficult Run
		Foulger and Boldog	1/15/2021	-77.390302	38.847329	Wet Pond	51.3	14.56	41.85	\$72,000	2,765.80	CBP Retrofits Expert Panel, ST curve, for 0.67 inches of runoff w/	Little Rocky Run
												forebay	
		Leigh Meadow & Towlston	10/29/2021	-77.269100	38.951740	Filtering Practices	19.42	6.73	12.69	\$407,202	4,081.63	CBEE Filtering Practices	Difficult Run
		Sully Basins	4/19/2022	-77.457500	38.846900	Constructed Wetland	40.35	15.03	25.32	\$1,333,613	7,785.31	CBP Retrofits Expert Panel, ST curve, for 0.3 inches of runoff	Cub Run
		Sully Basins	4/19/2022	-77.458200	38.847500	Constructed Wetland	59.48	30.70	28.78	\$1,345,572	11,473.79	CBP Retrofits Expert Panel, ST curve, for 0.2 inches of runoff	Cub Run
		Sully Basins	4/19/2022	-77.459400	38.847500	Constructed Wetland	7.49	3.04	4.45	\$546,437	1,961.24	CBP Retrofits Expert Panel, ST curve, for 0.4 inches of runoff	Cub Run
		Centre Ridge Bason Retrofit	1/20/2023	-77.445937	38.821486	Constructed Wetland	52.37	21.42	30.95	\$1,672,941	23,885.04	CBT Retrofits Expert Panel, ST curve, for 2.0 inches of runoff	Cub Run
	-					Subtotal:	561.99	226.16	340.93	12,852,360.26	111,604.33		

^{*} Adjustments for baseline do not apply to local TMDLs

Originally identified in Difficult Run in TMDL Action Plan not included on tracking ledger Added FCPS Projects

Corrected watershed

Project completed during the reporting period or previously unreported

Total Credit Summary by Watershed	Estimated TSS Reduction (lb/yr)*
Bull Run Complete	18,484.11
Bull Run Under Construction	-
Total Bull Run	18,484.11
Cub Run Complete	207,226.58
Cub Run Under Construction	ı
Total Cub Run	207,226.58
Little Rocky Run Complete	11,629.62
Little Rocky Run Under Construction	ı
Total Little Rocky Run	11,629.62
Difficult Run Complete	168,077.89
Difficult Run Under Construction	•
Total Difficult Run	168,077.89
Popes Head Creek Complete	43,035.81
Popes Head Creek Under Construction	-
Total Popes Head Creek	43,035.81
· · · · · · · · · · · · · · · · · · ·	-

Fairfax County 2023 MS4 Program Plan and Annual Report

Appendix R18 Summary of Program Effectiveness

VSMP Permit Number VA0088587 9-29-2023

Fairfax County 2023 MS4 Program Plan and Annual Report Appendix R18

The purpose of this table is to illustrate how each permit element is assessing the effectiveness of the programs put in place to ensure compliance. Evaluation of program elements for effectiveness is a continuous process as implementation occurs. Staff meets on an annual basis to review and evaluate the effectiveness of the MS4 program.

MS4 Action ID	Permit Element	Description of Assessment	Outcome
A.2.	Permittee Responsibilities	The county reviews the roles and responsibilities section of the MS4 Program Plan annually to verify that it is accurate.	Complete
A.3.	Legal Authority	The county reviews its ordinances annually to determine if any changes are needed to implement the MS4 Program Plan.	Complete
A.4.	MS4 Program Resources	The county reviews its budget annually to ensure that it has adequate resources to implement the MS4 Program Plan.	Complete – MS4 Program Plan budget is adequate.
A.5	Permit Maintenance Fees		Complete – submitted annually.
A.6.	MS4 Program Plan		Complete – the county maintains its MS4 Program Plan on its website.
A.7.	MS4 Program Review and Updates	The county reviews the MS4 Program Plan annually as required.	Complete – minor modifications to the Program Plan are documented in the annual report.
B.1.	Planning		Complete – the summary of potential projects was submitted as required.
B.2.a.	Construction Site Runoff and Post Construction Runoff from Areas of New Development and Development on Prior Developed Lands	The county transitioned into a system to streamline and manage processes.	Fairfax County developed a system to streamline the management of site-related construction complaints. The system enables managers, inspectors, administrative staff, and the general public to seamlessly process and resolve complaints efficiently.

MS4 Action ID	Permit Element	Description of Assessment	Outcome
B.2.b.	Retrofitting on Prior Developed Lands	This permit element is assessed by ensuring the county has completed 30 of the projects that were submitted in compliance with Part.I.B.1 of the permit.	Complete – 30 projects constructed.
B.2.c.	Roadways	An annual review of the required SOPs is conducted to assess accuracy. Also, the county maintains an updated list of roadways, parking lots, and streets that are treated and not treated. This list is refreshed annually.	Complete – the annual review resulted in revisions to the SOPs to resolve overlaps and to ensure consistency with the county facility SWPPPs. The updated SOPs are included as a Program Plan appendix. The county also improved the process in which staff were receiving the SOPs to ensure full implementation of the SOPs at county facilities.
B.2.d.	Pesticide, Herbicide, and Fertilizer Application	The county annually reviews the guideline SOP, as well as the status of implementation of NMPs.	Complete –The county improved the process to incorporate FCPA NMP GIS data into the County's larger MS4 tracking system.
B.2.e.	Illicit Discharges and Improper Disposal	The program is pro-active and works to ensure county processes facilitate enforcement of the stormwater ordinance. The program is evaluated based on satisfactory closeout of reported cases in timely manner by follow-up inspections.	Staff continued to implement the multiple-agency MOU to ensure the plan review process identifies cooling towers and ensures proper permitting. As a preventive measure, staff conducted follow up inspections for a forth year of commercial lots where road salt had been improperly stored that were originally identified in FY2019. Based on corrective action notices, there have been less issued since this effort took place.

Fairfax County 2023 MS4 Program Plan and Annual Report Appendix R18

MS4 Action ID	Permit Element	Description of Assessment	Outcome
B.2.f.	Spill Prevention and Response	The county evaluates incidents occurring over the reporting period to determine if program changes are needed or if additional training on spill response is required.	Complete – no changes to program.
B.2.g.	Industrial & High Risk Runoff	The program is evaluated annually against performance goals (number of inspections, updated inventory of potential IHRR facilities) documented in SOPs.	The county made updates to the SOP to help identify potential polluters.

MS4 Action	Permit Element	Description of Assessment	Outcome
B.2.h.	Stormwater Infrastructure Management	The county reviews its Post Construction Stormwater Inspection and Maintenance Policies and Procedures for stormwater management facilities and Best Management Practices annually and assesses the following performance metrics: Percentage of Public Facility Inventory inspections completed Percentage of Private Facility Inventory inspections completed Number of Enforcement Actions brought against the Inspection Program from regulators (EPA or DEQ) The county assesses the conveyance piece of the permit element by tracking the identification and elimination of "unauthorized intrusions" into the MS4, by tracking responses to drainage complaints, and annually assessing progress toward the program goal of inspecting 15% of the MS4. On an annual basis, the MS4 service area is reviewed and updated based on infrastructure additions and comments by field staff (monitoring programs and IDID)	Stormwater facility and conveyance system inspections are on track to meet the inspection schedule specified in the MS4 Program Plan with appropriate follow-up. The county has invested in a modernized asset management system and is in the process of updating and improving the way that infrastructure inspections and maintenance are implemented, tracked, and reported. The county is implementing a stream restoration inspection SOP and is in the process of enhancing our GIS assets to facilitate and track inspection and maintenance details. Elimination of "unauthorized intrusions" and response to drainage complaints continue to be performed in a timely fashion. The MS4 system GIS data layers were updated based on new infrastructure information and comments provided by Stormwater staff.
		to improve accuracy of stormwater assets in GIS.	

Fairfax County 2023 MS4 Program Plan and Annual Report Appendix R18

MS4 Action ID	Permit Element	Description of Assessment	Outcome
B.2.i.	County Facilities	The SWPPP Program manager conducts an annual inspection to ensure SWPPP documents are up to date and that inspections and trainings are conducted as specified. The Stormdrain Marking Inspection SOP was updated to ensure storm drain labels are assessed and installed at HPMF facilities and on permittee properties with greater than 2-acres of impervious surface.	Site managers at several facilities have started using Work Order Management (WOM) systems to trigger quarterly inspections and inform upper management on completion of assignment. The remainder of HPMF facilities are in the process of implementing similar procedures. The project team is in the process of implementing the site selection process to identify facilities to inspect in FY24.

MS4	Permit Element	Description of Assessment	Outcome
Action ID			
B.2.j.	Public Education/Participation	The county's MS4 public education team meets annually to assess the status of outreach for target audiences and to determine if additional resources are needed to complete MS4 Program Plan outreach activities. The county continues to coordinate with Clean Water Partners to assess trends in stormwater knowledge and behavior and preferences for receiving information.	The MS4 Public Education and Participation Team developed new categories and units for engagements, so that the information could be better summarized and understood. In coordination with the DPWES website development team, Stormwater Management made significant revisions to its web content to facilitate reporting of stormwater management and pollution issues, streamline and organize educational topics, and provide better search results. Stormwater updated web content related to the illicit discharge and improper disposal program, car washing, swimming pool discharges, cooling tower discharges, and salt storage. Stormwater also created new publications including a fact sheet for food service vendors. Complete: The Clean Water Partner survey results have been provided as an appendix with a summary of the results. The county developed the Fairfax Environmental Educators Team (FEET) to establish a platform for educators within the county and externally to collaborate and learn from one another. Meetings are held on a monthly basis.

MS4 Action	Permit Element	Description of Assessment	Outcome
ID			
B.2.k.	Training	Trainings are evaluated annually to ensure they are still relevant, that the appropriate staff are trained as required, and to amend content based on feedback from attendees.	Complete: Fairfax County's Site Code Academy provides training classes on a variety of topics, such as stormwater management, site inspections for BMPs and E&S controls, and associated regulatory requirements for inspectors, plan reviewers and other technical staff. The intent is to provide contact hours that can be applied to certifications and professional licenses and to enhance the county's customer service efforts. Classes are developed based on the needs assessment and repeated throughout the year on an as- needed basis.
			Training assignments were developed in the County's online training platform and automated reminders implemented to ensure staff is held accountable. The county has voluntarily incorporated Northern Virginia Salt Management Strategy recommendations into trainings for Winter Operations staff and management.

MS4 Action ID	Permit Element	Description of Assessment	Outcome
B.2.I.	Water Quality Screening Programs	The dry weather screening program SOP is assessed annually to confirm that outfall selection and screening procedures are effective in locating illicit discharges. The sampling staff also assess the coordination process with the IDID program to ensure illicit discharges are eliminated. The wet weather screening program SOP is evaluated annually for potential improvements to procedures and results are reviewed to identify and mitigate potential sources of pollution. The County began piloting changes to the wet weather screening program in October, 2020 with an updated, improved SOP.	The dry weather screening program continues to be successful in locating illicit discharges that are eliminated in coordination with the IDID program. The screening program is working with the infrastructure inspection team and evaluating potential process improvements to inform outfalls to improve track downs of illicit connections to the storm sewer. Complete – Starting in October 2020, Fairfax County began piloting an updated, improved wet weather screening SOP at two new sites, which modifies our selection protocol, adds new constituents, and begins using more actionable criteria for our inspectors. The County will monitor these new sites for five years to better quantify seasonal and interannual magnitudes and variability of pollutants entering the MS4. Samples were collected under both the old and updated SOP through June, 2021. The program fully transitioned to the updated wet weather screening SOP in July, 2021.
B.2.m.	Infrastructure Coordination	The county evaluates coordination with VDOT during the annual meeting. A focus of the meeting is how the county and VDOT can work together more effectively.	The county is exploring partnership projects to meet TMDL requirements. These meetings are held on a regional level, which allows for multiple jurisdictions to coordinate and communicate.

MS4 Action	Permit Element	Description of Assessment	Outcome
C.1	Biological Stream Monitoring	The county evaluates the program annually with a goal of assessing long term trends in the benthic macroinvertebrate community.	The county continues to gather data in compliance with the permit but does not yet have enough data to evaluate longterm trends at this time.
C.2.	In-Stream Monitoring	The county evaluates the program annually with a goal of assessing long term trends in stream water quality.	The county continues to gather data in compliance with the permit but does not have enough data to evaluate longterm trends at this time.
C.3.	Floatables Monitoring	The county evaluates the program annually with a goal of determining a loading rate of floatables from the MS4 to streams in the county.	The Floatables Monitoring Program SOP was updated to include a methodology to identify additional sites to be monitored, with the goal of improving the confidence in observations made at the compliance sites currently being monitored.
C.4.	Structural and Source Controls Compliance Monitoring and Tracking	The county will annually evaluate its process for updating the asset management system and make improvements as needed.	Complete The county has selected a new Asset Management System and is in the process of implementing the IT solution. Until the new system is fully tested and approve, the County will continue to use our existing work order management system.
D.1.	Chesapeake Bay Special Condition	The county implements and tracks projects to reduce nitrogen, phosphorus, and total suspended sediments. Pollutant reduction progress is evaluated against TMDL reduction goals.	Complete – the county has met the reduction goals in the Chesapeake Bay Special Condition. The county continues to implement and track projects to document progress towards meeting future Chesapeake Bay permit requirements and also complete project verification requirements.

Fairfax County 2023 MS4 Program Plan and Annual Report Appendix R18

MS4 Action ID	Permit Element	Description of Assessment	Outcome
D.2.	TMDL Action Plans other than the Chesapeake Bay TMDL	Each of the Local TMDL Action Plans contains a section on assessment of effectiveness.	Bacteria: The county conducts dog park assessments to evaluate effectiveness of controls – controls appeared to be effective in the reporting period. Public education effectiveness is assessed through the Clean Water Partners survey. Benthic: Progress towards meeting sediment reduction goals is tracked and reported in the annual report. PCB: Complete - Educational
			outreach materials appropriate for industrial and high-risk runoff facilities were developed in partnership with NVRC and distributed to facilities. The county has been actively participating and voluntarily implementing components of
			the Northern Virginia Salt Management Strategy. The county will develop a Chloride TMDL Action Plan in accordance revised/reissued permit language.