Sunset Hills Road Drainage Improvement Project

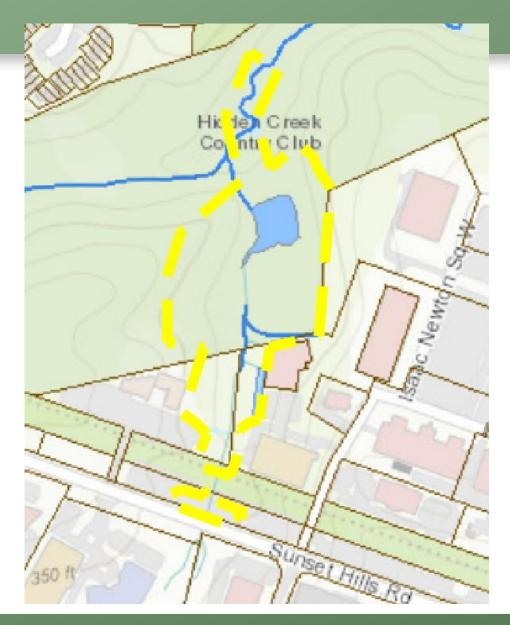
Flood Mitigation Project

Department of Public Works and Environmental Services Working for You!



Agenda

- Introduction to design process
- Project Goals
- Existing Conditions
- Proposed Design
- Next Steps
- Contact Information



Stormwater Program Drivers

- Municipal Separate Storm Sewer System Permit (MS-4)
- Chesapeake Bay Total Maximum Daily Loads (TMDL)
 - Regulates amount of pollutants in waterways (Nitrogen, Phosphorus and Total Suspended Solids)
- Local TMDLs (sediment, bacteria and PCBs)
- Dam Safety Regulations
- Maintenance of Existing Facilities and public infrastructure
- Public Safety and Emergency Response



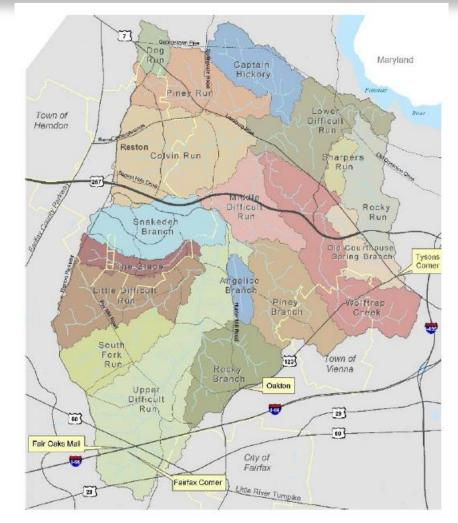
Project Goals

- Mitigate the frequent flooding on Sunset Hills Road
- Relieve the pressure on the W&OD trail embankment
- Provide water quality benefits



Difficult Run Watershed

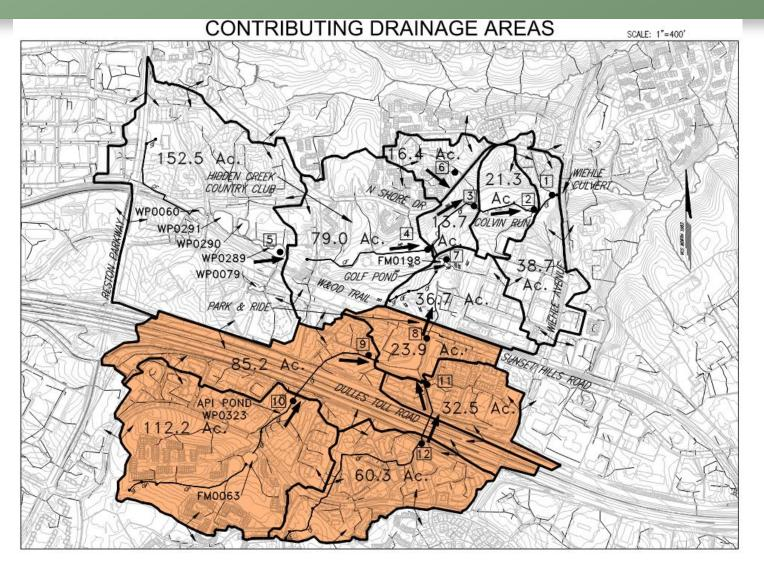
- 58 mi² in Fairfax County
 - 18% impervious
 - 18 subwatersheds
- Discharges into Potomac River
- Middle Difficult Run 2.69 mi² (1,721 Acres)
 - 14% impervious



Difficult Run Watershed Management Plan

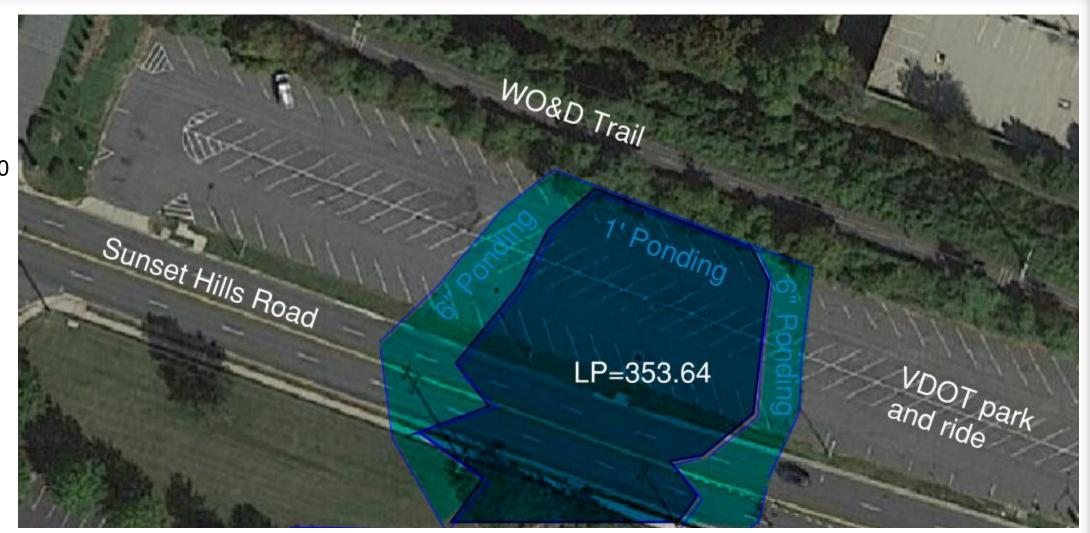
Project Watershed

- 314 acres drain to VDOT park and ride lot
 - 48% Impervious
 - Includes area south of the toll road



Existing Conditions – Flooding Elevations


- 1yr = 348.99
- 2yr = 350.34
- 10yr = 354.86
- 25yr = 357.72
- 50yr = 359.52
- 100yr = 361.10





Park and ride flooding Tropical Storm Lee 2011



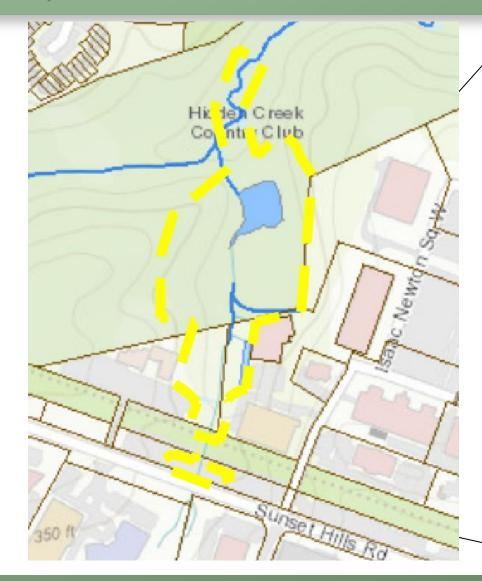


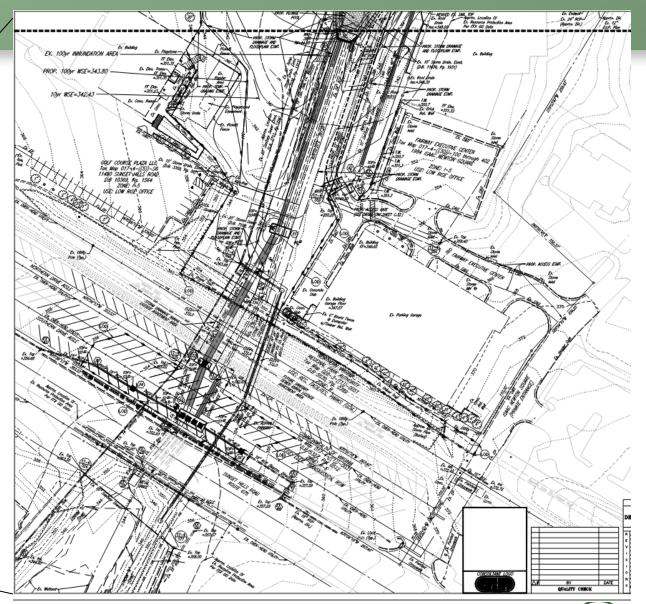
Flooding at Kaiser Permanente Building

```
Distance: 0.0
MML: Mater Level
Clock from:
dimension1
Dimensioni
Remarks: THIS IS A STONE SQUARE PIPE
45X45 INCHES
STML0174010175
```

Culvert under WO&D trail built approximately 1850s

Proposed Conditions









Existing Golf Course Pond

Comparison Renderings



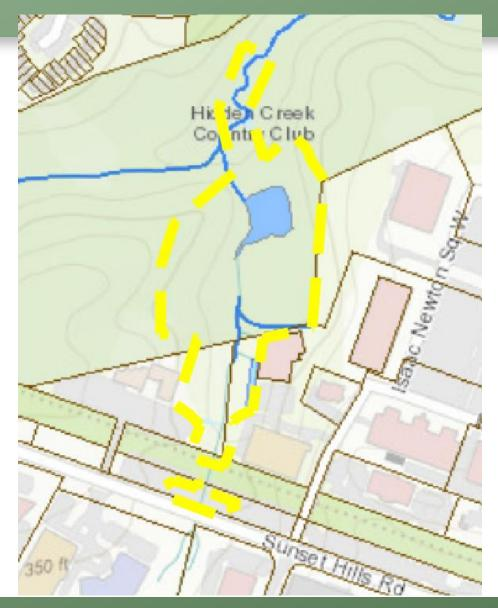


Proposed Conditions



What's Next?

- Secure Land Rights
- Final Design
- Design Complete/Permitting
- Construction



Contact Information

Shannon Bell – Project Manager

703-324-5802

Shannon.bell@fairfaxcounty.gov

Fairfax County Stormwater Planning Division

703-324-5500 TTY 711

12000 Government Center Parkway

Fairfax, Virginia 22035

www.fairfaxcounty.gov/public works/stormwater

To request this information in an alternate format call 703-324-5500, TTY 711

Online Resources

Stormwater Planning Division Website

http://www.fairfaxcounty.gov/publicworks/stormwater/

Fairfax County Watershed Planning

http://www.fairfaxcounty.gov/nvswcd/newsletter/planning.htm

Difficult Run Watershed Plan

https://www.fairfaxcounty.gov/publicworks/stormwater/difficult-run-watershed

EPA Water Quality Laws & Regulations

https://www.epa.gov/wqs-tech/federal-water-quality-standards-requirements

