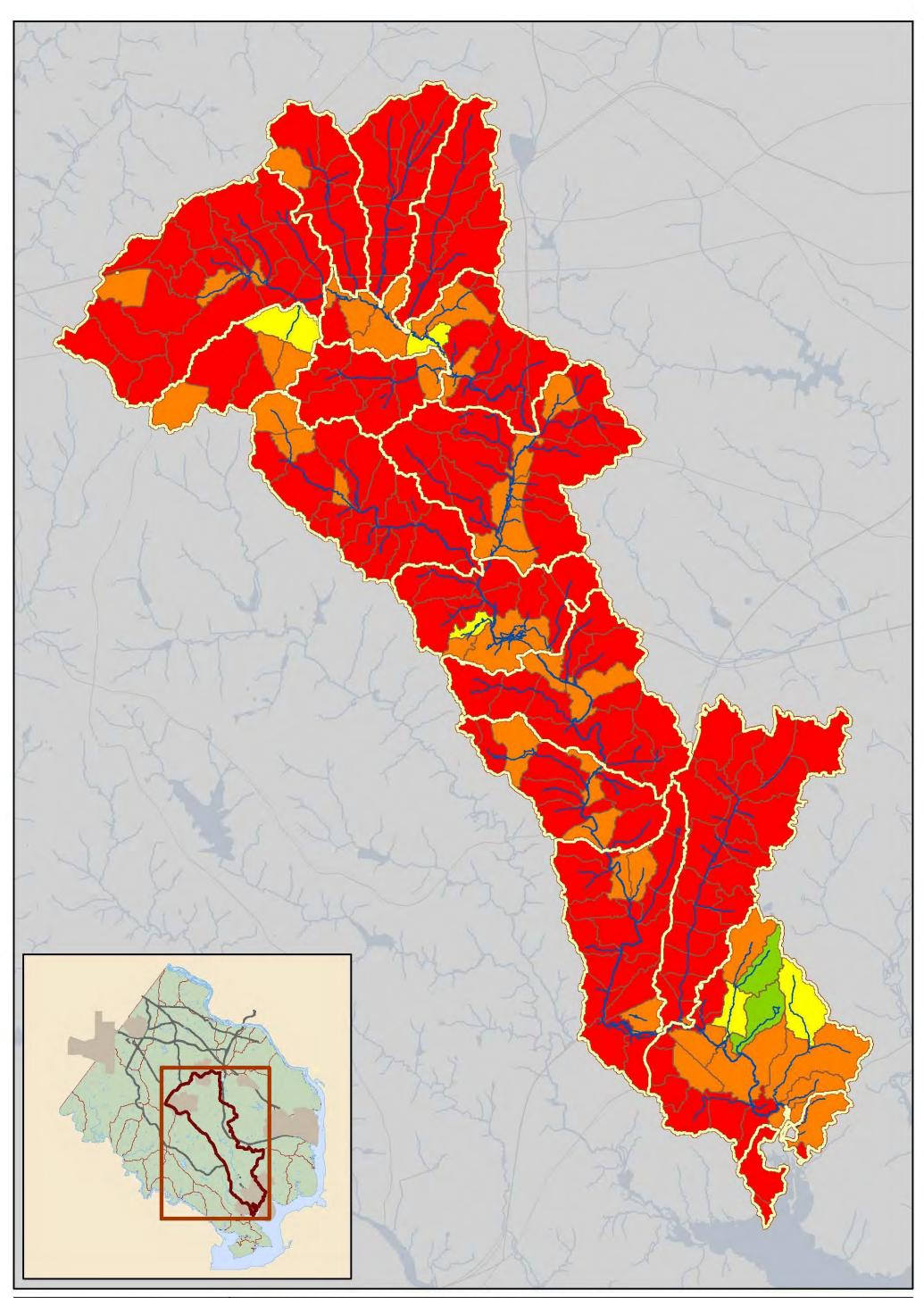
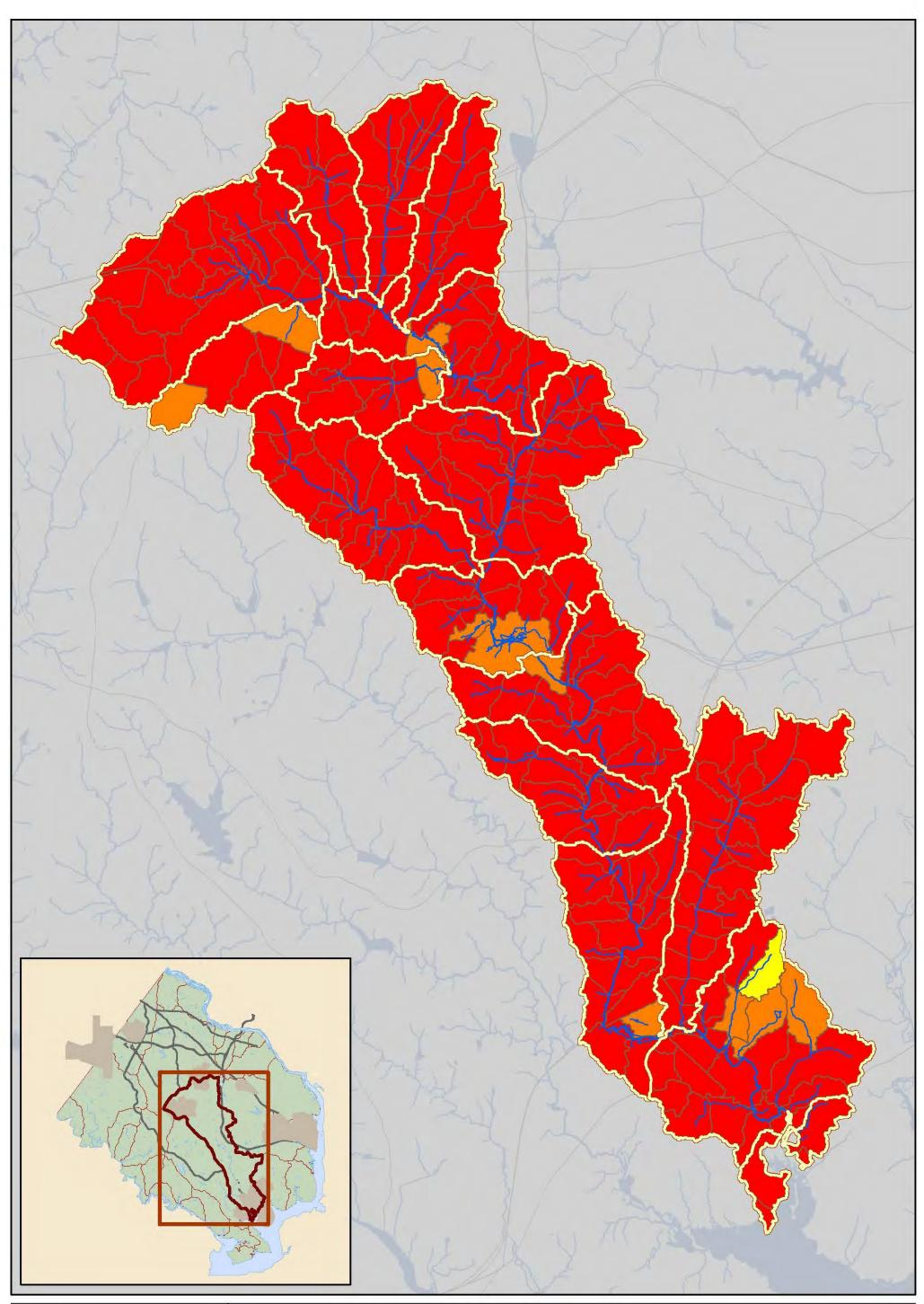
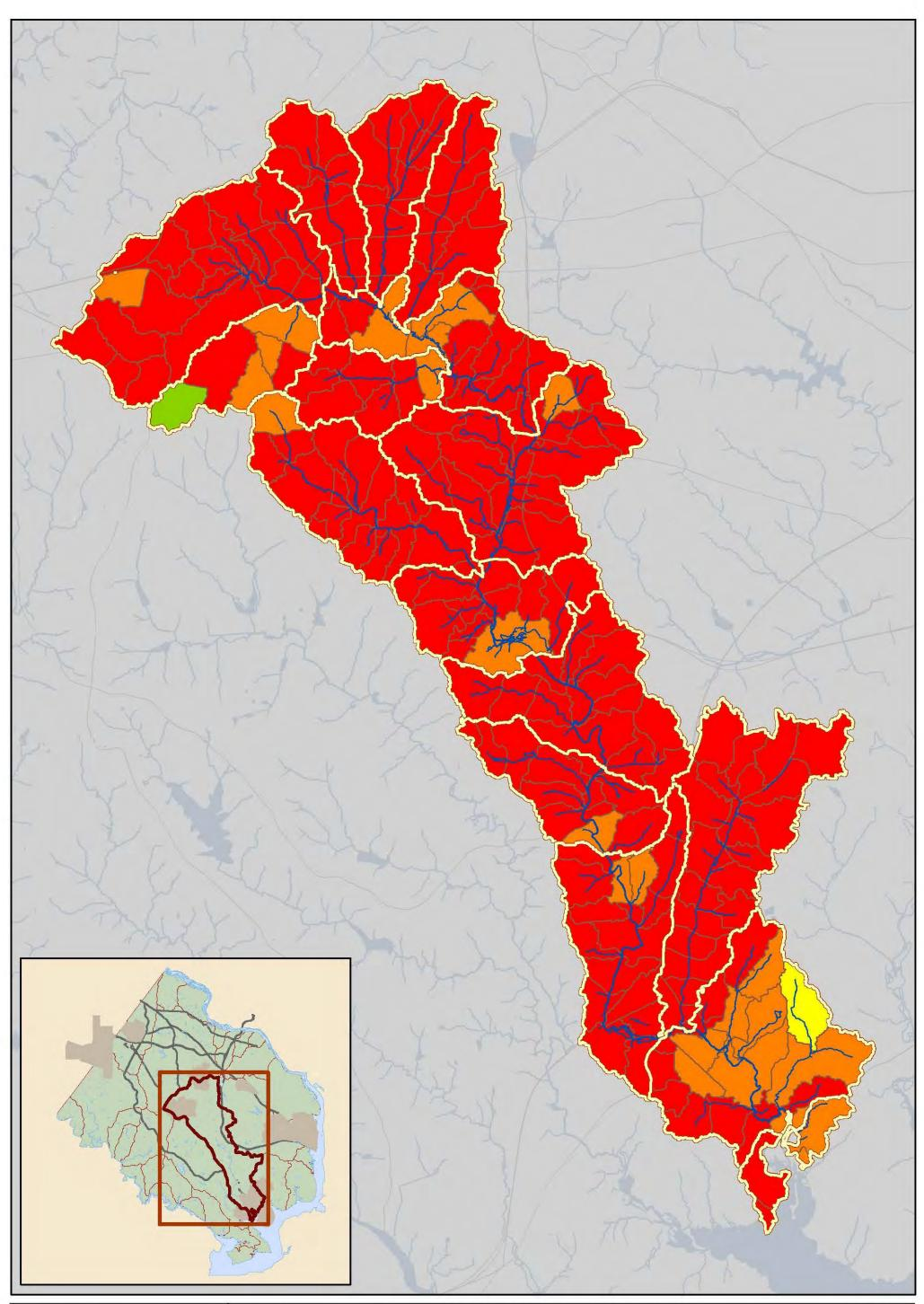
APPENDIX



SUL OF PARTY	1.0	~	Watershed Boundary	Existing Total Nitrogen Load	Мар 2-1
1742	(Subwatershed Boundary	No Data High	TN Loading Map Accotink Creek Watershed
	0 0.5		Lakes and Ponds	Low Very High	
CRCINIA		Miles	Streams	Moderate	



1742 Trans	Θ			Watershed Boundary	Existing Total Phosphorus Load		Map 2-2
				Subwatershed Boundary	No Data High		TP Loading Map
	0	0 0.5	Miles	Lakes and Ponds	Low Very High Moderate	very High	Accotink Creek Watershed



ST OF EAL	Watershed Boundary	Existing Total Suspended Solids Load	Map 2-3 TSS Loading Map Accotink Creek Watershed
0 0.5 1 Miles	Subwatershed Boundary Lakes and Ponds Streams	No Data High Low Very High Moderate	

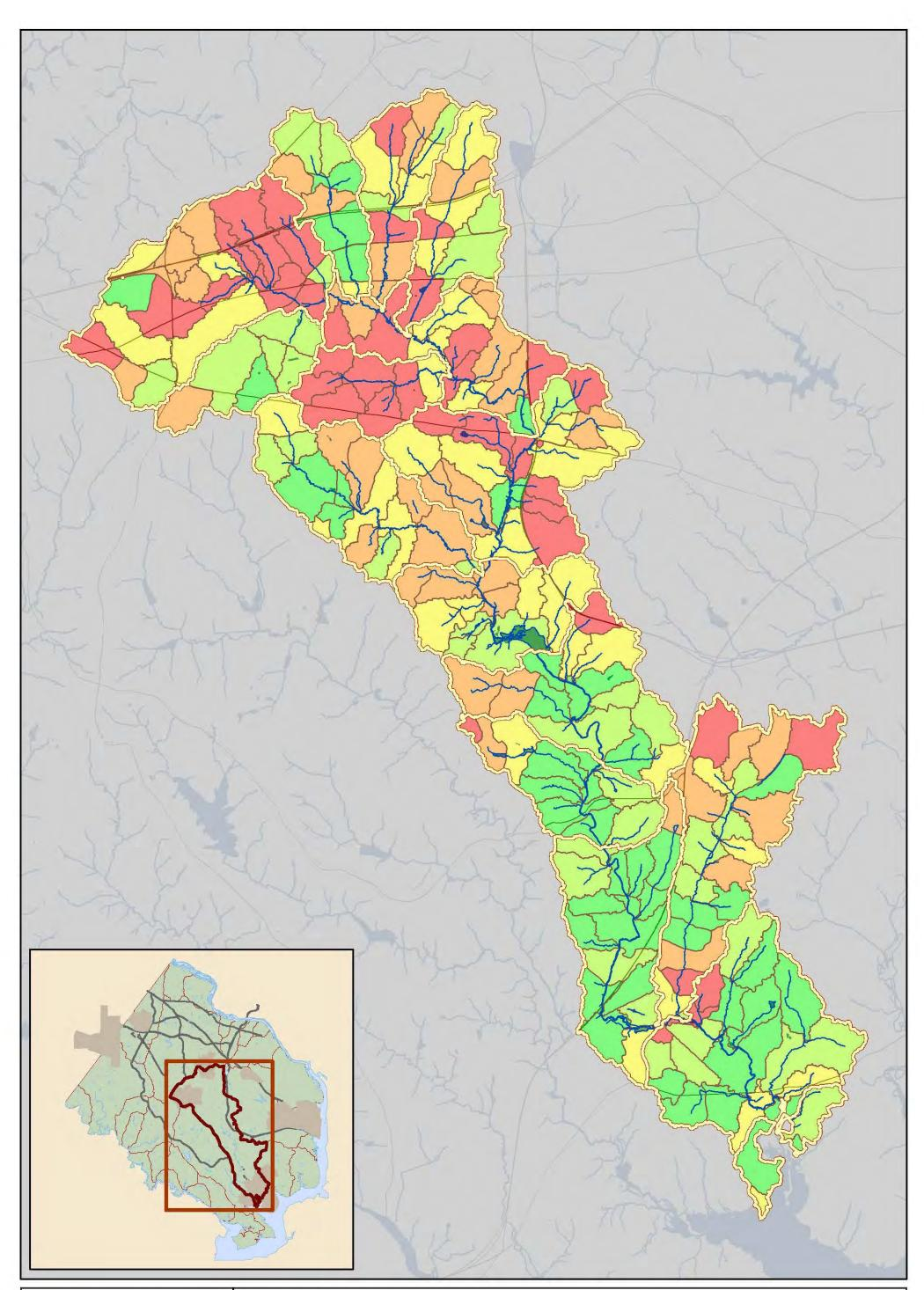




Figure 2-4 Subwatershed Ranking Accotink Creek Watershed

