TYSONS URBAN DESIGN GUIDELINES









Contact Information

Fairfax County Office of Community Revitalization (OCR) 12055 Government Center Parkway, Suite 1048
Fairfax, VA 22035
http://www.fcrevite.org



A Fairfax County, Virginia publication



Fairfax County is committed to a policy of nondiscrimination in all County programs, services, and activities and will provide reasonable accommodations upon request. To request this information in an alternate format, call 703-324-9300 or TTY 711.

ACKNOWLEDGEMENTS

The Office of Community Revitalization (OCR) and Fairfax County would like to thank the many people and groups who provided their time, insight, and comments in preparing these Guidelines. In particular, OCR would like to thank the members of the Urban Design Guidelines Advisory Group who contributed their significant expertise in creating the original guidelines in 2012, as well as the focus group of design experts whose feedback helped inform the 2017 Amendment.

Urban Design Guidelines Advisory Group:

William C. Caldwell, AIA, AICP, LEED AP
Dennis Carmichael, FASLA
Bruno Carvalho, ASLA, AICP
Suzette Goldstein, AICP, LEED AP
Michael Hickok, AIA
David Kitchens, AIA
Jay Klug
Brenda Krieger
Elisabeth Lardner, ASLA, AICP

2016 Design Focus Group Members:

Dan Avrit
Elizabeth Baker
Bob Cochran
Khristine Giangrandi
Stephanie Pankiewicz, ASLA, PLA
Merrill St. Leger, AICP, LEED AP

Cover Images:

Eleven Times Square, Architect: FXFOWLE, Image: www.fxfowle.com

Highline, New York City, Image: robinandrose, www.flickr.com

Buildings in Nature, Image: babaoflia, www.flickr.com

TABLE OF CONTENTS

1		NTRODUCTION · · · · · 1-8
	1.1	What is Urban Design?1-9
		Intent and Purpose of the Urban Design Guidelines······ 1-10
	1.3	Organization of the Guidelines · · · · 1-11
	1.4	Using the Urban Design Guidelines · · · · 1-12
	1.5	Location and Context · · · 1-15
	1.6	History of Development in Tysons · · · · 1-16
2	CTD	EETSCAPE GUIDELINES, The Framework ······2-4
۷.		Block Size and Pattern2-4
		Streetscape Types and Zones···············2-6
		2.2A General Streetscape Design Guidelines ······ 2-12
		2.2B Boulevard Streetscape Design · · · · 2-14
		2.2C Avenue/Collector Streetscape Design2-16
		2.2D Local Street Streetscape Design ····· 2-18
		2.2E Service Street Streetscape Design2-20
	2.3	Street Crossing Design2-22
		2.3A Local Street / Local Street Intersection Crossing Design $\cdots\cdots$ 2-24
		2.3B Local Street / Collector Intersection Crossing Design $\cdots\cdots$ 2-25
		2.3C Boulevard / Avenue Intersection Crossing Design 2-26
		2.3D Mid-Block Crossing and Loading Entrance Design · · · · · 2-27
	2.4	Pedestrian Hierarchy 2-28

3.	STR	EETS (CAPE GUIDELINES, The Details ······	3-
	3.1	Detai	ling the Streetscape ······	3-
	3.2		scape Design ·····	
			Seat Walls and Raised Planters ·····	
			Water Features ·····	
			Paving ·····	
		3.2D	Paving - Primary Pedestrian Corridors ·····	3-1
		3.2E	Paving - Secondary & Tertiary Pedestrian Corridors ········	3-1
			Paving - Service Streets·····	
			Paving - Product Information ·····	
	3.3		ng ·····	
		3.3A	Streetscape Lighting ·····	3-3
			Preferred Streetscape Lights - Product Information	
			Building-Mounted and Site Lighting	
	3.4		tscape Furnishings ·····	
			Transit Shelters·····	
			Traffic Signal Poles ·····	
		3.4C	Parking Stations·····	3-4
		3.4D	Bicycle Racks and Facilities ·····	3-4
		3.4E	Streetscape Furnishings by Subdistrict ·····	3-4
		3.4F	Streetscape Furnishings / Tysons East & East Side · · · · · · · · ·	3-5
		3.4G	Streetscape Furnishings /	
			Tysons Central 123 & North Central ·····	3-5
		3.4H	Streetscape Furnishings /	
			Tysons Central 7 & Old Courthouse ·····	3-5
		3.4J	Tysons West & West Side ······	
	3.5	Public	c Art·····	3-5

3.6	Plar	nting Design·····3-58
		3.6A Tree Space Design ······3-59
		3.6B Street Trees3-72
		3.6C Ornamental Planting ·······3-74
		3.6D Free-Standing Planters······3-76
		3.6E Vertical Planting ······3-78
		3.6F Stormwater Planting Design······3-80
		3.6G Planting for Green Roofs in the Public Realm ······3-82
		3.6H Plant Selection and Recommended Plant Lists3-84
4	SITF	E AND BUILDING DESIGN GUIDELINES ······-4-4
٦.	4.1	Site Design
		4.1A Build-To Lines
		4.1B Sustainable Site Design·····-4-10
	4.2	Building Massing ······4-12
		4.2A Building Massing - Base ······4-14
		4.2B Building Massing - Tower4-16
	4.3	Building Articulation4-18
	4.4	Parking Design ······4-20
	4.5	Safety and Security Design ······4-24
	4.6	Topography and Building Design ······4-26
	4.7	Signature Sites ······4-28
5.	SIG	NAGE AND WAYFINDING ·····················-5-4
		Signage and Wayfinding Elements5-6
		Building Identity Signs 5-7
		Pedestrian-Oriented Signs ····· 5-8
	5.4	Wayfinding Elements ·····5-12

6.	URBAN PARKS ······	
	6.1 Urban Parks ·····	
	6.2 Pocket Park	6-
	6.3 Common Green ·····	6-1
	6.4 Civic Plaza ·····	6-1
	6.5 Recreation-Focused Park	6-1
	6.6 The Elements of an Urban Park	6-2
	6.7 Integrating Existing Parkland into the Urban Park Network ··	6-2
	6.8 Tysons Recreational Trail Loop	
	6.9 Metro Silver Line Green Artery ·····	
7.	INTERIM CONDITIONS	7-
	7.1 Interim Pedestrian Connectivity	7-
	7.2 Interim Building Design ······	7-
	7.3 Interim Streetscape Design	
	7.4 Interim Park Design ······	
	7.5 Interim Stormwater Facilities · · · · · · · · · · · · · · · · · · ·	
	7.6 Construction Sites ······	······ 7-1
8.	RESOURCES ·····	8-
9.	GLOSSARY	9-
10). APPENDIX ······	
	Appendix A: Urban Park Evaluation Checklist·····	
	Appendix B: Urban Design Checklist ······	10-1



1

Introduction

1. INTRODUCTION

In June 2010, the Fairfax County Board of Supervisors (the Board) amended the Fairfax County Comprehensive Plan (the Plan) for the Tysons Corner Urban Center. The 2010 amendment incorporated significant changes to the Plan intended to encourage and guide the continuing growth of one of Fairfax County's key communities. In concert with changes to the Plan, the county's Zoning Ordinance was amended to create a new zoning district, the Planned Tysons Urban District (PTC), as a means to assist in implementing the Plan. These actions build upon the economic success of Tysons evidenced in its transformation into a vast suburban center from its agricultural origins in the 1960s.

On March 14, 2017, the Board approved an amendment to the Plan that reconciled the Tysons plan text and maps with the studies and planning activities completed since 2010. Included in these editorial updates was updating the text in order to reflect the official name change from "Tysons Corner" to "Tysons" that was approved in 2016 through the U.S. Board of Geographic Names, the nation's official geographic names repository. As a result of the updates to the Plan, the Tysons Urban Design Guidelines were also amended in order to further articulate and clarify the guidelines based on the aforementioned changes, as well as lessons learned through the development review process.

The twenty-first century brings with it the challenge of providing space for a growing population and economic base. Fairfax County's proximity to Washington DC, and the County's many desirable amenities, including an excellent school system and a highly educated and trained work force, combine to make it a highly desirable place to live, work, and play. As the economic engine for Fairfax County, Tysons is the ideal place to apply smart growth principles to new development so that the County can sustainably accommodate future growth. For Tysons to grow successfully and responsibly, under-utilized and impervious land area will need to be reused, optimized, and enhanced in a sustainable way. New elements such as complete streets, urban parks, and innovative architecture will also be created.

The new vision for Tysons calls for future development to follow Transit Oriented Development (TOD) principles, particularly around the four new Metro Rail stations. TOD principles prescribe establishing the areas of highest density closest to the transit stations, in concert with encouraging mixed use development in order to achieve greater sustainability and balance between land use and transportation. Focusing greater density in the TOD areas, establishing rigorous urban design standards, and environmental stewardship recommendations, while adhering to proven land use principles, will transform Tysons into a new vibrant and sustainable urban center for Fairfax County.



1.1 What is Urban Design?

Urban design is the discipline that guides the appearance, arrangement, and function of elements in the physical environment, with particular emphasis on public spaces. An urban environment is comprised of many components including streets, blocks, open spaces, pedestrian areas and buildings.

Urban infill development and redevelopment present different design challenges than those experienced by rural or suburban "green field" development. Transforming a highly functioning suburban development into a more efficient, sustainable, pedestrian focused and transit-oriented city will be a great urban design challenge. Higher population and building densities, increased building heights, varied adjacent land uses and limited open space require thoughtful building placement, architectural definition, and articulation of the public realm.

The urban design concepts and principles as set forth in the following chapters provide guidance for the evolving built environment in Tysons, and how it will shape the public domain.





Opposite: Tysons skyline today and tomorrow, Image: Tysons Partnership

Top Right: Highline, New York City, Image: robinandrose, flickr.com

Bottom Right: New York City skyline, Image: www.fxfowle.com

1.2 Intent and Purpose of the Urban Design Guidelines

The purpose of the Tysons Urban Design Guidelines (the Guidelines) is to elaborate on the Urban Design Recommendations set forth in the Comprehensive Plan. These Guidelines adhere to the following Urban Design Principles:

- Enhance Regional Identity
- Establish a Sense of Place
- Improve Connectivity
- Design Sustainable Environments
- Respect Surrounding Neighborhoods
- Create a New Destination for the Arts

The following chapters provide detailed information regarding the urban design elements mentioned in the Comprehensive Plan such as streetscape layout, hardscape elements, planting strategies, building mass and architectural form.

As the home to several Fortune 500 headquarters and many other high profile companies, Tysons has gained a national and international reputation for excellence. The Urban Design Recommendations set forth in the Comprehensive Plan and the following Guidelines call for the built environment to be designed as a reflection of the above mentioned principles. It is the intent of the Guidelines to encourage outstanding, creative, and innovative design for the urban form in Tysons.

Because there is little historic or iconic architectural precedent to draw from for the new urban form in Tysons, it is expected that Tysons' identity will emerge over time. For this reason, the Guidelines emphasize high quality urban design concepts while allowing for flexibility. This flexibility

is intended to encourage distinct character in each district and neighborhood. Additionally, as Tysons continues to develop, the Guidelines will be revised as needed to reflect the changing circumstances.

These Guidelines do not regulate or dictate a particular architectural style for Tysons. Rather, it is envisioned that designers, planners, developers, and the community will create a place of the highest quality where each building and public space will be a reflection of the community in which it is located. The Guidelines offer general direction and reinforce continuity from which a diversity of design will emerge.

The Guidelines are intended to provide flexibility in their implementation. Alternative, but comparable, design strategies may be considered if such design solutions result from the unique circumstances of a particular site. The Guidelines recognize that a wide variety of conditions exist in Tysons and flexibility is necessary, so long as the outcome furthers the implementation of the vision set forth in the Comprehensive Plan.



1.3 Organization of the Guidelines

Organization of the Guidelines

Chapters 2 and 3 of the Guidelines follow the format of the Urban Design section of the Tysons Comprehensive Plan by focusing on the Pedestrian Realm. Chapter 2 elaborates on the Pedestrian Realm Framework described in the Comprehensive Plan and introduces the Pedestrian Plan Hierarchy. Chapter 3 focuses on the details within the pedestrian realm, describes design concepts, and provides specific suggestions for streetscape furnishing, signage, and public art.

Chapter 4 provides details regarding Building and Site Design. These include recommendations regarding building massing, parking design and signature sites.

Chapter 5 provides recommendations regarding signage in Tysons.

Chapter 6 elaborates on the urban design elements related to Urban Parks in Tysons.

Chapter 7 focuses on interim conditions and the 'in between' spaces that may occur as Tysons redevelops. The emphasis is on maintaining design continuity and connectivity as the built form is under transition.

Chapters 8, 9, and 10 provide supplemental information to assist in the design process. Section 8 contains a listing of Resources, Section 9, a Glossary, and Section 10 two appendices which provide the Urban Park Evaluation Checklist and the Urban Design Checklist.

Updating the Guidelines

As Tysons and its neighborhoods continue to develop and change, the Guidelines should be amended as needed to respond to changing conditions. At the same time, new technologies and other innovations may provide opportunities which should be reflected in updated versions of the Guidelines.

Future amendments to these Guidelines are expected to be an administrative process, undertaken by County staff in consultation with a wide range of stakeholders. More significant policy changes, however, may require additional consideration, including input from the Planning Commission and Board of Supervisors.



Opposite: Citygarden, St. Louis, MO. Designer: Nelson, Byrd, Woltz, Image: Hedrich Blessing Photographers

Right: View east from Spring Hill Metro Station

1.4 Using the Urban Design Guidelines

How to Use this Document:

This document should be used by citizens, developers, designers, Fairfax County staff, the Fairfax County Planning Commission and the Board of Supervisors when either proposing, designing or reviewing development in Tysons.

The Guidelines apply to all properties within Tysons that are seeking to develop in accordance with the redevelopment options in the Comprehensive Plan and should be referred to when preparing zoning and site plan submissions. As a result, the Guidelines will be implemented in differing ways based upon the property's status.

The Guidelines are intended to offer direction, but are not a substitute for the codes and ordinance provisions associated with the permitting and entitlement processes. All applicable requirements and regulations established by the proffers, Zoning Ordinance, the Building Code, the Public Facilities Manual, as well as all applicable state or federal statutes must be satisfied.

It is important to recognize that the Comprehensive Plan sets out very specific goals for properties seeking redevelopment to PTC. These goals include, but are not limited to: stormwater management retention, urban parks and tree canopy. In order to achieve the Plan goals, the demonstration of certain commitments will be necessary at the time of rezoning. Building in flexibility ensures that developments can meet the Plan goals and allow for future innovation.



Recommended Initial Steps with the Development Review Process:

- 1. Use the Comprehensive Plan and the Zoning Ordinance to clarify what type and scale of development is appropriate in a given area.
- Schedule an appointment with the Department of Planning and Zoning (DPZ) staff to discuss the application and receive preliminary information about how to proceed.
- Use the Comprehensive Plan and the <u>Transportation Design Standards for Tysons Corner Urban Center</u> (see Chapter 8, Resources) from the Fairfax County Department of Transportation to understand the design standards for Tysons.
- Use these Guidelines to understand specific urban design recommendations for the pedestrian realm and site and building design.
- Early in the schematic design stage, make an appointment with DPZ staff for a pre-application meeting to receive preliminary comments on roadway design, site layout and vision.
- Begin the design process and development of the Conceptual Development Plan (CDP) by incorporating guidance from the Comprehensive Plan, the Zoning Ordinance, and these Guidelines to create an urban street grid, appropriately dimensioned and designed streetscape, and well-located, high-functioning parks and open spaces.
- 7. Create a pedestrian hierarchy plan based on the recommendations in these Guidelines and existing conditions. Use the grid and block layout to determine the pedestrian hierarchy, keeping in mind how people will move through and around the site to access metro.

- 8. Site buildings according to the height guidance in the Comprehensive Plan and the Site Design and Building Massing recommendations in these Guidelines and the Comprehensive Plan.
- 9. Develop a conceptual utility strategy which addresses the placement of service lines and vaults without compromising the functionality and aesthetics of the public realm. At the same time, consider sustainable development strategies which address energy use, stormwater, and other resources, consistent with the guidance in the Comprehensive Plan. Integrate site design and building design to accommodate these elements.
- Create building articulation, fenestration, and other details based on the guidance in Chapter 4 of these Guidelines that will create an inviting, dynamic pedestrian realm.
- 11. Address and incorporate other site specific issues, such as public facilities and art.

Opposite: Streetscape, Washington, DC

1.4 Using the Urban Design Guidelines

The Urban Design Guidelines should be referred to at all stages of the development review process. Below is a list of the important elements that should be considered at each stage in order to set the development up for future constructability and to avoid major rework or road blocks later in the process.

At time of Pre-Application:

Grid and Vision level elements, such as:

Street network

Block Size

Building Height and Massing

Park locations

Pedestrian Hierarchy

Land Use Diagram, including first floor uses

Loading and Parking access

Streetscape Dimensions, including tree space design

At Time of Conceptual Development Plan (CDP):

All of the pre-application elements, plus:

Tree space layout

Vault location and access

Parking Design

Building Design

Build-to lines

Park functions and elements

Streetscape furnishings (location)

Lighting for roadways and pedestrians

Transit shelter locations

Phasing and Interim Conditions

At time of Final Development Plan (FDP):

All of the rezoning elements, plus:

Tree space layout overlaid with conceptual utility plans

Building articulation

Streetscape furnishings (selection)

Detailed park design

Potential sign locations, wayfinding

Paving concepts

Outdoor dining locations



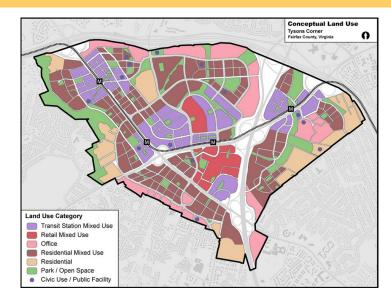
Above: Cross-Section from the approved Westpark Plaza CDP (RZ 2013-PR-009)

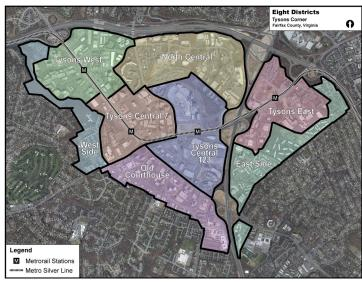
1.5 Location and Context

Tysons is located in northeastern Fairfax County and encompasses approximately 2,100 acres. Tysons is located halfway between downtown Washington D.C. and Dulles International Airport at the confluence of Interstate 495 (the Capital Beltway), the Dulles Airport Access and Toll Road, Route 7, and Route 123. It is bounded on the southeastern side by Magarity Road, on the southwestern side by commercial development along Gallows and Old Courthouse Roads and by Old Courthouse Stream Branch. It is bounded on the north by the Dulles Airport Access and Toll Road.

Tysons has the highest topographic elevations in Fairfax County and lies in the watershed for the Chesapeake Bay. Local riparian areas include Scotts Run and the Old Courthouse Spring Branch. Currently, it is estimated that there is 20 percent tree canopy cover in Tysons, most of which is in the existing Scotts Run and Old Courthouse Stream Valleys.

Tysons' neighbors include the residential communities of McLean, Vienna and Falls Church.






Above Top: Conceptual Land Use, Fairfax County Comprehensive Plan

Above Bottom: Eight Districts from the Fairfax County Comprehensive Plan

1.6 History of Development in Tysons

The last 60 years have witnessed remarkable growth and change throughout the Tysons area. In 1950, Tysons was the site of a general store at the crossroads of Routes 123 and 7, and much of the surrounding area consisted of dairy farms. In the 1960s, suburban office and retail development boomed in Tysons following the construction of the Capital Beltway and the Dulles Airport Access Road. The Tysons of 2011 increased in land area and density to accommodate one quarter of Fairfax County's office space, and has since moved towards creating a more diverse land use mix.






Above Left: Tysons Corner, Image: Fairfax County Library Archives **Above Right:** Silver Line under construction, Image: Washington Post

1.6 History of Development in Tysons

Major planning studies and Comprehensive Plan amendments in 1975, 1978, 1990, and 1994 sought to evolve planning guidance for the continued growth in Tysons. With the certainty of four new Metrorail stations under construction in Tysons and a subsequent influx of development proposals in 2004, the Board established the Tysons Land Use Task Force for the purpose of recommending updates to the 1994 Comprehensive Plan. In 2008, after extensive study and public outreach, the Task Force presented its recommendations to the Board of Supervisors. County staff and the Planning Commission were tasked with drafting the amendments to the Comprehensive Plan and Zoning Ordinance to achieve the Task Force's vision for Tysons.

The future vision for Tysons is that of a high-density city that has dynamic walkable streets, an iconic skyline and quality public spaces. The Tysons Urban Design Guidelines is a document that builds on the Comprehensive Plan recommendations to guide developers, staff and the Board towards implementing the urban form for Tysons.



Above: Capital One site under construction, Image: InTysons Blog